

Proposed Coastal Plan for Taranaki

Track changes version

Council's decisions



Working with people | caring for Taranaki

# Notes on using this document

This document identifies the various changes that have been recommended as a result of submissions on the notified Proposed Coastal Plan for Taranaki.

Changes as a result of submissions are identified in red with new text being <u>underlined</u> and removed text being struck through.

The submitters number is identified following the correction (e.g. <sup>(53)</sup> shows the changes were at the request of Taranaki Regional Council). Using this number the submitters request as well as officers recommendations can be identified when referenced against the appropriate provision in the *Section 42A report*. Consequential amendments to other areas of the Plan may occur to ensure consistency throughout, when this has occurred the submitter number who originally requested the amendment has been referenced, however, cross referencing within the Officers report may be more complicated as the requested change may be from a different area of the Plan.

Some minor and inconsequential changes have occurred. These have been identified in blue with new text being underlined and removed text being struck through.

Minor and inconsequential amendments have been identified for the convenience of readers and have only occurred where necessary to improve the readability of Plan provisions, align language within the Plan, or to better express the intent of a provision. These changes do not change the policy intent of any Plan provisions.

(This page is intentionally blank)

# Submitters

Submitter number and name		Submitter number and name		Submitter number and name	
1.	Tom P Waite	22.	Lyndon De Vantier	43.	Royal Forest and Bird Protection Society
2.	Federated Farmers	23.	New Plymouth District Council	44.	Nga Motu Marine Reserve Society Inc
3.	Roger Maxwell	24.	Paora Aneti 17 & 18 Māori Reservation Trustees	45.	Powerco
4.	Allen Pidwell	25.	New Zealand Petroleum and Minerals	46.	Z Energy Ltd, BP Oil Ltd and Mobil Oil NZ Ltd
5.	Point Board Riders Inc	26.	Transpower NZ Ltd	47.	Fonterra
6.	Trans-Tasman Resources Ltd	27.	Taranaki Chamber of Commerce	48.	Taranaki District Health Board
7.	Waikato Regional Council	28.	Grant Knuckey	49.	Cam Twigley
8.	Silver Fern Farms Management Ltd	29.	Department of Conservation	50.	Te Kāhui o Taranaki Trust
9.	Karen Pratt	30.	First Gas Ltd	51.	Taranaki Energy Watch Inc
10.	South Taranaki Underwater Club	31.	Komene 13B Māori Reservation Trustees	52.	Emily Bailey
11.	Bruce Boyd	32.	Port Taranaki Ltd	53.	Taranaki Regional Council
12.	Chorus New Zealand Ltd	33.	New Zealand Defence Force	54.	Maritime New Zealand
13.	Spark New Zealand Trading Ltd	34.	Fay Mulligan and Carol Koha	55.	Kiwis Against Seabed Mining
14.	Vodafone New Zealand Ltd	35.	Radio New Zealand Ltd	56.	Greenpeace
15.	Surfbreak Protection Society	36.	Todd Energy	57.	Heritage New Zealand
16.	Ministry for Primary Industries	37.	Petroleum Exploration and Production Association of NZ	58.	Te Atiawa
17.	David Pearce	38.	Nigel Cliffe	59.	KiwiRail
18.	Surfing Taranaki	39.	Maniapoto Māori Trust Board	60.	Te Kaahui o Rauru
19.	South Taranaki District Council	40.	Te Rūnanga o Ngāti Mutunga	61.	Te Rūnanga o Ngāti Ruanui Trust
20.	Meridian Energy Ltd	41.	Te Korowai o Ngāruahine Trust		
21.	Climate Justice Taranaki Inc	42.	Ngati Rahiri <b>Hapū</b>		

(This page is intentionally blank)

# Vision

# Taranaki tangata tūtahi ki te uru

## Taranaki people standing as one on the west

#### Broader understanding of the statement:

In this vision statement, 'Taranaki' refers to the people, the mountain, the land and the region. The word 'tūtahi' refers to standing together, as one people, cohesively for a specific purpose, to achieve a united goal for the benefit of our region.

The concepts of sustainability and protection of the region's resources are central to community aspirations and remain integral to the well-being and vibrancy of the region. It is pivotal to the entire region of Taranaki, from Parininihi to Waitōtara, that all physical and natural resources are maintained and protected.

Working together, the eight Taranaki iwi, the Taranaki Regional Council, and the wider community seek a unified approach toward maintaining, promoting, developing and protecting the natural and physical resources of the region for future generations. This vision recognises the roles and responsibilities shared by all people in Taranaki to ensure the sustainable and focused protection of fresh water air, land (soil), water <sup>(61)</sup> and coastal environments for economic, social, cultural and recreational purposes.

# Guiding principles for the management of the coast

The sustainable management of coastal resources has always been central to the relationship between iwi o Taranaki and the Taranaki coastline. The following five principles summarise key elements of this relationship.

(a) Mai te maunga Taranaki ki te Tai a Kupe: (interconnectiveness) (another way of expressing this is Ki uta ki tai).

The domain of Tangaroa extends from the source of the rivers on Mount Taranaki to the moana (sea). Each awa (river) is linked and together form an entity that includes its source, and the moana.

Managing natural and physical resources in a holistic manner, recognising they are interconnected and reliant upon one another.

(b) Whakapapa: (*identity*) is the foundation of the approach to Maori environmental management. This is determined by the shared descent from Papatuanuku and Ranginui (through Tane Mahuta) and the genealogical connection between people, plants, birds and insects.

It involves the recognition and respect for mouri and the intrinsic values of natural and physical features, and including the connections between natural processes and human cultures.

(c) Kaitiakitanga: ((guardianship) is an inherited responsibility of those who hold mana moana to ensure that the mouri of the natural resources of their takiwa is healthy and strong. and the life-supporting capacity of these ecosystems is preserved.

Recognition that we all have a part to play as guardians to maintain and enhance our natural and physical resources for current and future generations.

(d) Manaakitanga: (good management) protection and preservation to ensure good health and well-being.

Recognition that our actions will be considered and justified by using the best available information and good judgement to ensure good environmental outcomes.

(e) Whanaungatanga: (partnership) maintaining and growing relationships with all stakeholders.

Partnership between the Taranaki Regional Council and iwi and the community, based on a commitment to active engagement, good faith and a commonality of purpose. (40) (58)

## How the Plan works

### Coastal management matters (section 3)

- The matters of interest or concern requiring action, to promote the purpose of the RMA relating to the sustainable management of the coastal environment in the Taranaki region.
- The matters generally relate to potential conflicts between different values or uses of resources, the allocation of resources, or effects on the environment.

### **Objectives** (section 4)

• The objectives in the Plan identify the resource management outcomes or goals desired by the community for the coastal marine area and the wider coastal environment in the Taranaki region. The objectives seek to achieve the purpose of the RMA, by addressing the issues identified in the Plan and promoting positive outcomes.

## Policies (section 5)

- The policies are the course of action to be followed to achieve or implement the Plan's objectives.
- The Plan contains two forms of policy:
- > section 5.1 lists general (overarching) policies that apply to all activities addressed within the Plan. These key policies provide an overall direction for achieving integrated (i.e. coordinated and consistent) management of the coastal marine area and the outcomes sought for some significant values and matters; and
- > section 5.2 lists more specific policies which apply to activities involving the coastal marine area. These policies provide direction for the use, development or protection of resources, and how particular activities should be managed.

### Methods

- The methods are the way the policies are implemented.
- The methods in the Plan are either regulatory (rules) or non-regulatory (other methods).

### Rules (sections 7 and 8)

- The rules (along with other methods) in the Plan implement the policies.
- The rules have the force and effect of regulations, which means they are legally binding.
- The rules determine whether a person needs to apply for a resource consent or whether the proposed activity can be undertaken without a resource consent (known as permitted activities).
- The rules classify different activities, depending on the effects of those activities and the environmental outcomes sought by the policies and objectives (see the definitions for descriptions of these classifications):
  - > Permitted activities.
- > Controlled activities.
- > Restricted discretionary activities.
- > Discretionary activities.
- > Non-complying activities.
- > Prohibited activities.

#### Other methods (section 6)

- The methods in the Plan (along with the rules) implement the policies.
- The methods are significant courses of action that the Taranaki Regional Council is committed to and are generally operational programmes (e.g. funding or grant schemes, technical assistance) or economic instruments (e.g. financial contribution policies).

# Table of contents

Visio	n		i
How	the Plan	works	vii
Table	of cont	ents	ix
List o	f figures	5	x
1	Intro	duction	1
	1.1	Title	1
	1.2	Purpose	1
	1.3	Operative date and review	1
	1.4	Application	1
	1.5	The Taranaki coastline	4
	1.6	Mana whenua	5
	1.7	Coastal management areas	6
	1.8	Plan structure	6
2	Statu	utory and planning framework	9
	2.1	Resource Management Act	9
	2.2	New Zealand Coastal Policy Statement	
	2.3	Marine and Coastal Area (Takutai Moana) Act 2011	10
	2.4	Resource Management (Marine Pollution) Regulations 1998	11
	2.5	Other legislation	
3	Coas	tal management	13
	3.1	Taranaki coastal environment	13
	3.2	Managing the Taranaki coastal environment	15
4	Obje	ctives	17
5	Polic	ies	19

- 65

5.1	General policies	20
5.2	Activity-based policies	28
Metho	ds of implementation	37
6.1	General	37
6.2	Management of the coastal environment	37
6.3	Use and development of resources	38
6.4	Natural heritage	38
6.5	Historic heritage	38
6.6	Public use and enjoyment	39
6.7	Coastal hazards and public health and safety	39
6.8	Coastal water and air quality	40
6.9	Coastal structures and occupation, disturbance, and reclamation	40
6.10	Noise	41
Reade	r's guide to the rules	43
7.1	Arrangement of rules	43
7.2	How the rules table are formatted	43
7.3	Guide to the rules table	44
7.4	Guide for consent applicants	45
Regio	nal rules	49
8.1	Discharges	53
8.2	Structures and occupation	68
8.3	Disturbance, deposition and extraction	107
8.4	Reclamation or drainage	116
8.5	Taking or use	118

6

7

8

	8.6	General standards	.119
9	Financ	ial contributions	121
	9.1	Purpose	.122
	9.2	Determining a financial contribution	.123
10	Monit	oring and review of the Plan	125
	10.1	Monitoring the efficiency and effectiveness of the Plan	125
	10.2	Review of the Plan	.125
Definitio	ons and	acronyms	127

# List of schedules

Schedule 1 – Coastal management areas	141
Schedule 2 – Coastal areas of outstanding value	143
Schedule 3 – Coastal water quality	167
Schedule 4 – Significant indigenous biodiversity	169
Schedule 4C – Coastal taonga species	178
Schedule 5 – Historic heritage	181
Schedule 6 - Coastal sites with significant amenity values	233
Schedule 7 – Significant surf breaks and significant surfing area	237
Schedule 8 – Port air zone	243
Schedule 8AA – Hazardous substance thresholds	245
Schedule 9 – Documents incorporated by reference	247

1.65

# List of appendices

Appendix 1 – Agreed river mouths and landward boundary of the coastal marine area	a 248
Appendix 2 – Statutory acknowledgements	249
Appendix 3 – New Plymouth airport flight path protection surfaces	331
Appendix 4 – Port Taranaki and its approaches	334
Appendix 5 – Resource Management (Marine Pollution) Regulations 1998	335
Appendix 6 – New Plymouth District Council port noise control boundaries	336

# List of figures

Figure 1: The coastal marine area	2
Figure 2: Area where the Plan applies	3
Figure 3: Agencies that have a role in management of the coast	4
Figure 4: lwi boundary map	5
Figure 5: Guide for consent applicants	46

# 1 Introduction

This section outlines the purpose, scope and structure of the Plan.

## 1.1 Title

This proposed regional plan may be cited as the *Proposed Coastal Plan for Taranaki* (the Plan). It has been prepared by the Taranaki Regional Council.

## 1.2 Purpose

The purpose of the Plan is to assist the Taranaki Regional Council to carry out its functions under the *Resource Management Act 1991* (RMA) to promote the sustainable management of the coastal environment, including the coastal marine area, in the Taranaki region.

## 1.3 Operative date and review

The Plan is a 10-year plan and will become operative on the date that the Taranaki Regional Council's special resolution adopting the Plan is publicly notified.

The Plan was prepared following the review of the *Regional Coastal Plan for Taranaki* (1997) under section 79 of the RMA.

The Plan will remain in force until a future replacement plan is made operative (see section 10.2 of the Plan).

## 1.4 Application

The provisions of the Plan have legal force under the RMA. Regional rules have the force and effect of a regulation under the RMA. For the purposes of this Plan, rules only apply to activities in the coastal marine area. <sup>(26)</sup>

### 1.4.1 Geographic extent

The Plan has effect over the coastal marine area of the Taranaki region and the coastal environment. The coastal marine area is defined in section 2 of the RMA and shown on SO Plan 13043 deposited with the Chief Surveyor of the Taranaki Land District.

The landward boundary of the coastal marine area is the line of mean high water springs, except where that line crosses a river.

The boundary of the coastal marine area at rivers pursuant to section 2 of the RMA, (refer to Appendix 1 of this Plan), is as described below:

(a) In the case of any river referred to below, the boundary of the coastal marine area is as described in Appendix 1:

Mōhakatino River	Huatoki Stream
Tongaporutu River	Oākura River
Mimi River	Kaūpokonui Stream
Urenui River	Tāngāhoe River
Onaero River	Manawapou River
Waitara River	Pātea River
Waiongana River	Whenuakura River
Waiwhakaiho River	Waitōtara River.
Te Hēnui Stream	

(b) In the case of any river not referred to in (a), the river mouth is at the continuation of the mean high water springs line of the coast, across the river. The boundary of the coastal marine area is then a distance upstream of that line, equal to the lesser of: one kilometre, or five times the width of the river mouth.

The seaward boundary of the coastal marine area is the outer limit of the territorial sea which is approximately 12 nautical miles or just over 22 kilometres from the low water mark<sup>1</sup>.

<sup>1</sup> Except as otherwise provided in section 6 or section 6A of the Territorial Sea, Contiguous Zone, and Exclusive Economic Zone Act 1977.



Figure 1: The coastal marine area

While the rules in this Plan apply only to activities in the coastal marine area, nevertheless they include activities that can have an adverse effect on values and uses outside of the coastal marine area. <sup>(43)</sup> For the purposes of integrated management, Plan objectives, general policies and methods (excluding rules) address not only the coastal marine area but the wider coastal environment. The wider coastal environment comprises the coastal marine area, together with land dominated by the coast where coastal processes, influences or gualities predominate.

### 1.4.2 The coastal environment

The RMA requires the Taranaki Regional Council to prepare a regional plan for the coastal marine area defined above, which is effectively the 'wet' part of the coast. However, important values and issues for the coastal marine area such as cultural values, public access and water quality cannot be effectively managed in isolation from the land component of the coastal environment. The landward extent of the coastal environment has been identified and is shown in the maps that accompany this Plan. <sup>(2) (2) (3) (4) (4) (4)</sup>

The RMA empowers regional councils to develop objectives, policies and methods to achieve the integrated management of natural or physical resources in accordance with the Taranaki Regional Council's functions under the RMA. In order to recognise the integrated nature of the wider coastal environment and the effect activities undertaken on land could have on the coastal marine area, this Plan includes objectives, general policies and methods that apply across the coastal environment as a whole, including the landward and seaward extent of the coast, as shown in Figure 2.

The Taranaki Regional Council cannot make rules that apply on land to provide for public access or historic heritage. These matters are regulated by district plans. Section 30(ga) of the RMA does allow the Regional Council to make rules to protect indigenous biodiversity on land. However, the *Regional Policy Statement for Taranaki* states that the three territorial authorities of the region will be responsible for specifying the objectives, policies and methods for controlling land use to maintain indigenous biodiversity (except in the coastal marine area and the beds of river, lakes and other waterbodies). The Taranaki Regional Council can also make rules relating to soil conservation and control of discharges on land. However, these are regulated by other regional plans. Therefore, the rules of this Plan apply only in the coastal marine area, but the Plan does include other methods with regard to the landward part of the coastal environment. The many agencies that have a role in management of the coast are shown in Figure 3.

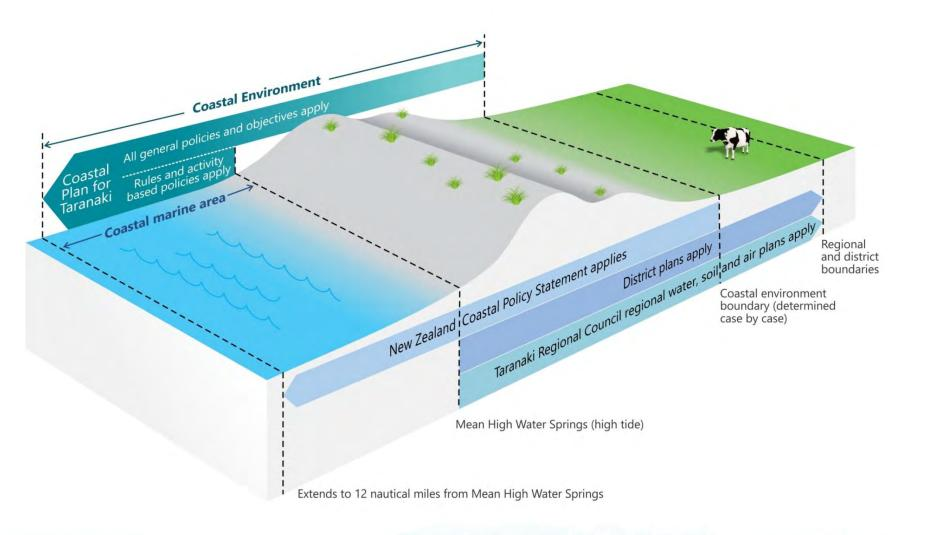
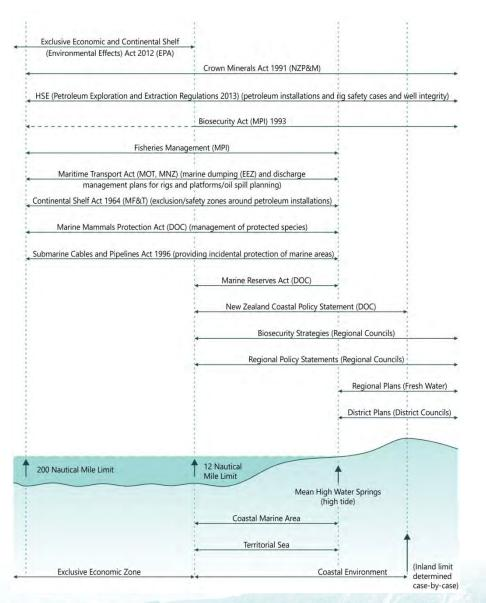


Figure 2: Area where the Plan applies

COASTAL PLAN FOR TARANAKI

Introduction



## 1.5 The Taranaki coastline

The Taranaki coastline extends 295 kilometres from Waihī Stream in the north, to Waiinu in the south. Along the coastline there are two distinctive types of geology – the laharic coast of the volcanic ring plain terrace and the sedimentary coast of the uplifted marine terraces, both north and south of the ring plain.

The high energy environment of the Tasman Sea and the exposure to frequent storm generated swells has resulted in erosion, with around 90% of the coastline now comprised of cliffs. Erosion is greatest along the marine terraced coastline where the sedimentary rock is softer than the laharic material of the ring plain coast.

There are a number of small estuaries at the mouths of Taranaki's larger rivers. These estuaries are well flushed, with little diversity in the way of intertidal and subtidal habitats. Sedimentation has a major influence on the region's estuaries, the factors behind which include rain fall and modified land use. The large number of rivers and the erosion of Mount Taranaki generally bring a lot of sediment to the coast. However, the high energy coastline means this sediment supply does not settle long enough to greatly assist with the beach building process.

Active dunelands exist at some of the larger river mouths and dominate the low-lying coast from Pātea Beach to the southern extent of the region. Cliff-top dunes are also a unique feature of the Taranaki coastline.

The coastline is noted for high quality surf breaks. This is particularly evident along the stretch of coast from Kaihihi Road to Stent Road, where finger like lahar deposits form offshore reef systems, creating a high concentration of quality surf breaks.

Figure 3: Agencies that have a role in management of the coast

## 1.6 Mana whenua

The resources of Tangaroa have has <sup>(60)</sup> provided for and nourished the iwi o Taranaki for generations. These resources were It is integral to the lives of the people who occupyied the settlements adjoining the coastline. Tangaroa providesed for these people materially, acted as a highway for travel, was is a source of mahinga kai (food and resource), rongoa (medicine), aidsed their well-being and providesed spiritual sustenance. <sup>(61)</sup>

The coastal environment was highly valued. It contained kāinga (villages), pā (fortified villages), and pūkāwa (reefs) for gathering mātaitai (seafood), as well as tauranga waka or awa waka (boat channels, tauranga ika (fishing grounds) and mouri kohatu (stone imbued with spiritual significance). The importance of these areas and the role of iwi <u>and hapū</u><sup>(60)</sup> as kaitiaki (guardians) in protecting these areas and their associated values is as important to whānau (family) today as it was to their tupuna (ancestors).

The cultural and spiritual importance of the coastline and the marine area continues to be embodied in waiata (song), pepeha (sayings) and traditions.

There are eight recognised iwi within the boundaries of the Taranaki Regional Council (Figure 4), seven of which have Treaty of Waitangi settlements. They are Ngāti Tama (Settlement Act 2003), Ngāti Mutunga (Settlement Act 2006), Te Atiawa (Settlement Act 2016), Taranaki (Settlement Act 2015), Ngāruahine (Settlement Act 2016), Ngāti Ruanui (Settlement Act 2003), and Ngaa Rauru Kiitahi (Settlement Act 2005). Ngāti Maru is progressing towards a mandate that will enable preliminary settlement discussions to take place with the Crown.

The settlements illustrate the relationship the iwi o Taranaki have with the coast. All eight Taranaki iwi and their hapū<sup>(60)</sup> have traditions that demonstrate an ancestral, cultural, historical and spiritual connection to the coastal environment. Sustainable coastal management, through <u>K</u>kaitiakitanga and tikanga, are at the heart of the relationship between the iwi o Taranaki and the coastal environment. This Plan has integrated the values of Taranaki iwi throughout Plan provisions.<sup>(60)</sup>

Schedule 5B identifies known sites of significance to Māori and their associated values. The identification and on-going protection of these sites provides a continuous connection from the past to the present.

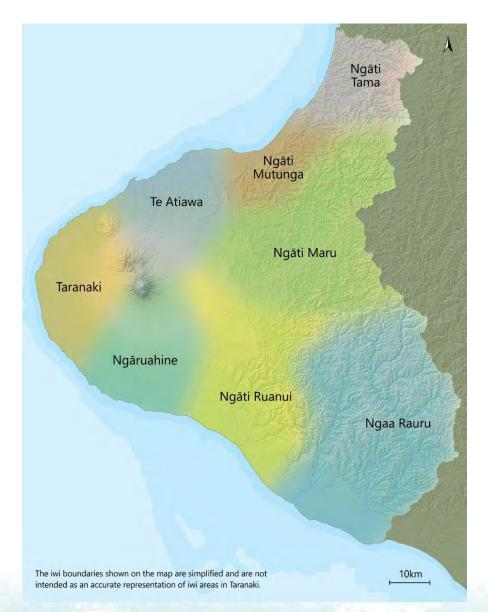


Figure 4: Iwi boundary map

## 1.7 Coastal management areas

The coastal marine area has been divided into five <u>coastal</u> management areas <u>or zones</u>. This division recognises that some areas <del>have values, characteristics or uses that are more vulnerable or sensitive to the effects of some activities, or</del> have different management needs than other areas. These areas have been mapped in Schedule 1 and <u>specific rules</u> <u>apply. The coastal management areas</u> are as follows: <sup>(43)</sup>

### 1.7.1 Outstanding Value

These are the coastal areas of outstanding value identified in Schedule 1. They include areas that have outstanding natural character and areas identified as having outstanding natural features and landscapes.

These areas contain values and attributes considered exceptional based on their characteristics, including landforms, land cover, cultural and historic heritage associations and visual qualities.

### 1.7.2 Estuaries Unmodified

These are estuaries <u>identified in Schedule 1</u> that have not been significantly modified, are surrounded by minimal urban development and exist in generally unmodified environments. These estuaries have significantly different and more complex natural processes than the open coast. They provide important habitats for marine and bird life and, in many cases, have significant indigenous biodiversity value and high amenity value.

### 1.7.3 Estuaries Modified

The Pātea, Waiwhakaiho and Waitara estuaries are highly modified and are surrounded by urban and extensively modified environments. Although modified, these estuaries still contain significant habitats and may have significant indigenous biodiversity value. They are also areas with high amenity value.

### 1.7.4 Port

This area is a highly modified environment containing Port Taranaki, which has nationally and regionally important infrastructure providing for the community's economic well-

being. Although highly modified, the area does provide some natural habitat and is valued for recreation.

## 1.7.5 Open Coast

This is the area of the coastal marine area not covered by the other management areas. The open coast is subject to a high energy westerly wave environment and the coastal land behind the foreshore is generally eroding. This area contains significant sites and places, including sensitive benthic habitats, reef systems that are valued by Māori for mahinga kai, and fisheries that are recreationally, culturally and commercially valuable. The area has high natural character and contains large tracts of coastline that are under no significant pressure for use or development. The area also contains nationally and regionally important infrastructure and has many areas with high amenity value, including beaches and surf breaks.

## 1.8 Plan structure

The structure of this Plan is based upon the requirements for a regional plan as set out in section 67(1) of the RMA. There are ten sections:

**Section 1** introduces the Plan, including its title, purpose, operative and review dates, application and structure, and its Taranaki context, including drivers for change.

**Section 2** outlines the statutory and planning context for the Plan, including the RMA and *New Zealand Coastal Policy Statement* (NZCPS) requirements.

**Section 3** provides an overview of the Taranaki coastal environment, including the resource management matters being addressed in the Plan.

**Section 4** sets out the objectives or narrative outcomes the Plan seeks to achieve for the coastal environment.

**Section 5** sets out the policies for implementing the Plan's objectives for the coastal environment. This section includes both general (over-arching) policies related to the coastal environment as a whole and applied across all activities, and activity-specific policies related to the coastal marine area only.

**Section 6** sets out the methods (other than rules) to address the matters identified for the coastal environment as a whole.

**Section 7** presents a guide to resource users on applying the rules, including an explanation of the rules tables.

**Section 8** sets out the rules of the Plan, including standards, terms and conditions. The rules apply to the coastal marine area only and regulate:

- (a) the discharge of water or contaminants into water, into air or onto land;
- (b) the erection, placement, repair, alteration, extension, removal and replacement or removal/demolition of any structure fixed in, on, under or over the foreshore or seabed;
- (c) the occupation of space within the common marine and coastal area;
- (d) the disturbance, destruction or damage of the foreshore or seabed;
- (e) the depositing of any material in, on or under any foreshore or seabed;
- (f) the extraction of materials;
- (g) the reclamation or drainage of the foreshore or seabed; and
- (h) the taking or use of coastal water, or taking or use of heat or energy from coastal water.

**Section 9** sets out the circumstances where a financial contribution may be required, the method for calculating the amount of that contribution and the general purposes for which the contribution may be used.

**Section 10** presents Taranaki Regional Council's procedures for monitoring the effectiveness of the Plan, and the review of the Plan.

**Definitions** of terms and acronyms used in the Plan are set out at the back of the document.

**Schedules** and **Appendices** providing supporting information to assist in the application of the policies and rules are presented immediately following the body of the Plan. The **Schedules** identify:

- 1. Coastal management areas
- 2. Coastal areas of outstanding value
- 3. Coastal water quality
- 4. Significant indigenous biodiversity
- 5. Historic heritage
- 6. Coastal sites with significant amenity values
- 7. Significant surf breaks and the Significant Surfing Area
- 8. Port air zone
- 8AA.Hazardous substances and threshold values for stormwater discharges from industrial and trade premises <sup>(53)</sup>
- 9. Documents incorporated by reference.

#### The **Appendices** include:

- 1. Agreed river mouths and coastal marine area boundaries
- 2. Statutory acknowledgements
- 3. New Plymouth airport flight path protection surfaces
- 4. Port Taranaki and its approaches
- 5. Resource Management (Marine Pollution) Regulations 1998
- 6. New Plymouth District Council port noise control boundaries.

COASTAL PLAN FOR TARANAKI

Introduction

# 2 Statutory and planning framework

This section outlines the statutory and planning context for the Plan.

## 2.1 Resource Management Act

The RMA has a single purpose, set out in section 5(1) of the Act, which is "...to promote the sustainable management of natural and physical resources."

This Plan addresses the sustainable management of the coastal environment in the Taranaki region. It assists the Taranaki Regional Council in carrying out its RMA functions relating to the coast.

When providing for the sustainable management of the coastal environment, the Taranaki Regional Council will manage the use, development and protection of natural and physical resources in a way that enables people and communities to provide for their social, economic, and cultural well-being and for their health and safety while:

- sustaining the potential of natural and physical resources to meet the reasonably foreseeable needs of future generations;
- safeguarding the life-supporting capacity of air, water, soil and ecosystems; and
- avoiding, remedying or mitigating any adverse effects of activities on the environment.

### 2.1.1 Statutory restrictions on activities

Part 3 of the RMA sets out a number of restrictions to control the adverse effects of certain activities on the environment. The following statutory restrictions apply in relation to this Plan:

- (a) restrictions on use of the coastal marine area (section 12) including:
  - (i) reclamation or drainage of the foreshore or seabed;
  - erection, reconstruction (repair), placement, alteration, extension, removal or demolition of any structure;
  - (iii) destruction, damage or disturbance of the foreshore or seabed;

- (iv) depositing any material in a manner that is likely to have an adverse effect on the foreshore or seabed;
- (v) introduction of exotic or introduced plants;
- (vi) occupation of the common marine and coastal area; and
- (vii) removal of any sand, shingle, shell or other natural material from the common marine and coastal area;
- (b) restrictions relating to the taking, use, damming or diversion of water (section 14);
- (c) restrictions relating to the discharge of harmful substances, contaminants, water, waste or other matter into water, onto or into land, or into air (sections 15, 15A and 15B); and
- (d) duty to avoid unreasonable noise (section 16).

Activities covered by sections 12, 14, 15, 15A and 15B may not be undertaken within the coastal marine area unless expressly allowed by a national environmental standard, a rule in a regional plan, or a resource consent. The national environmental standard, plan or resource consent may prescribe the noise standards for those activities (section 16).

### 2.1.2 National policy statements and environmental standards

Section 67 of the RMA specifies that regional plans must give effect to:

- any national policy statement,
- any New Zealand coastal policy statement, and
- any regional policy statement.

National policy statements (NPS) are instruments issued by the Government under sections 45 and 46 of the RMA. They state objectives and policies for matters of national significance that are relevant to achieving the purpose of the RMA, to which regional plans must give effect to ensure national consistency on their subject matter. There are currently four national policy statements that relate to the coastal environment:

 New Zealand Coastal Policy Statement 2010, which sets out objectives and policies for managing the coastal environment (refer section 2.2 below);

- National Policy Statement on Urban Development Capacity 2016, which sets out the objectives and policies for providing for urban development capacity;
- National Policy Statement for Renewable Electricity Generation 2011, which sets out objectives and policies for managing renewable energy generation; and
- *National Policy Statement on Electricity Transmission 2008*, which sets out objectives and policies for managing the electricity transmission network.

National environmental standards (NES) are Government regulations issued under section 43 and 44 of the RMA. They can prescribe national technical standards, methods, or requirements for environmental matters. The RMA stipulates that a regional plan must not conflict with the provisions of an NES. There are currently six national environmental standards:

- National Environmental Standards for Air Quality;
- National Environmental Standard for Sources of Drinking Water;
- National Environmental Standards for Telecommunication Facilities;
- National Environmental Standards for Plantation Forestry;
- National Environmental Standard for Electricity Transmission Activities; and
- National Environmental Standards for Assessing and Managing Contaminants in Soil to Protect Human Health.

## 2.2 New Zealand Coastal Policy Statement

The *New Zealand Coastal Policy Statement 2010* (NZCPS) contains objectives and policies to address key national matters facing the coastal environment and to achieve the purpose of the RMA.

Policies within the NZCPS address matters including:

- the extent and characteristics of the coastal environment;
- the Treaty of Waitangi, tangata whenua and Māori heritage;
- adopting a precautionary approach where there is uncertainty;
- providing for the integrated management of natural and physical resources;

- consideration of effects on land or water in the coastal environment that is managed under other Acts;
- development and other activities, and;
- reclamation and de-reclamation;
- protection of <sup>(43)</sup> indigenous biological diversity;
- harmful aquatic organisms;
- preservation and restoration of natural character;
- protection of natural features and natural landscapes (including seascapes) of the coastal environment;
- protection of surf breaks of national significance;
- protection of historic heritage;
- allowing for public open space, walking access and control of vehicles;
- enhancement of water quality and control of sedimentation;
- management of discharges of contaminants; and
- identification and management of coastal hazards.

## 2.3 Marine and Coastal Area (Takutai Moana) Act 2011

The *Marine and Coastal Area (Takutai Moana) Act 2011* acknowledges the importance of the marine and coastal area to all New Zealanders and provides for the recognition of the customary rights of iwi, hapū and whānau in the common marine and coastal area.

Under the Act, neither the Crown nor any other person owns the common marine and coastal area. However, an iwi, hapū or whānau group may have their customary rights in the marine and coastal area acknowledged by negotiating a recognition agreement with the Crown, or by applying for a recognition order from the High Court. Groups can apply for protected customary rights and/or customary marine title.

• A **protected customary right** is a right that has continued to be exercised since 1840 and includes things like collecting hangi stones or launching waka. When the High

Court grants a protected customary rights order or a recognition agreement is negotiated with the Crown, the iwi, hapū or whānau group has the ability to exercise their protected customary rights without need for a resource consent and without paying occupation charges or royalties.

• **Customary marine title** exists when an applicant group has held a specified area in accordance with tikanga and has exclusively used and occupied the area from 1840 to the present day without substantial interruption, or has since1840, received an area through customary transfer. When an iwi, hapū or whānau group is granted customary marine title they are given certain permission rights relating to resource management and conservation in the area. One of the rights is an RMA permission right giving the group the ability to give or withhold permission for a new consented activity (with some exceptions).

Iwi of Taranaki currently have claims before the Crown for both customary marine title and protected customary right. <sup>(41) (58) (60)</sup>

## 2.4 Resource Management (Marine Pollution) Regulations 1998

The *Resource Management (Marine Pollution) Regulations 1998* (Appendix 5), made pursuant to section 360(1) of the RMA, control the following:

- dumping of waste or other matter in the coastal marine area from any ship, aircraft or offshore installation;
- discharges from ships or offshore installations in the coastal marine area; and
- incineration of waste or other matter in any marine incineration facility in the coastal marine area.

The regulations set out assessment criteria for a consent authority that is considering an application to dump waste in accordance with regulation 4(2).

## 2.4A lwi management plans

Iwi environmental management plans are planning document recognised by an iwi authority (the authority that represents an iwi and that is recognised by that iwi as having authority to do so). Pursuant to Section 66 of the RMA the Council, when preparing or changing a regional plan, must take into account any relevant planning document recognised by an iwi authority.

At the time of writing there were three iwi planning documents that have been submitted to Council. They are the:

- Ngaa Rauru Kiitahi Puutaiao Management Plan;
- Ngati Ruanui Environmental Management Plan 2012; and
- Taiao, Taiora: An Iwi Management Plan for the Taranaki Iwi Rohe. (40)

## 2.5 Other legislation

All persons responsible for activities in the coastal environment should ensure that they comply with all relevant legislation, regulations and bylaws.

Other legislation relating to the coastal marine area includes:

- Crown Minerals Act 1991
- Biosecurity Act 1993
- Marine Reserves Act 1971
- Submarine Cables and Pipelines Act 1996
- Marine Mammals Protection Act 1978
- Continental Shelf Act 1964
- Maritime Transport Act 1994
- Wildlife Act 1952
- Heritage New Zealand Pouhere Taonga Act 2014
- Fisheries Act 1996
- Hazardous Substances and New Organisms Act 1996
- Local Government Act 1974
- Local Government Act 2002
- Conservation Act 1987

 Treaty settlement legislation – at the time of writing, includes the Ngāti Tama Settlement Act 2003, Ngāti Mutunga Claims Settlement Act 2006, Te Atiawa Claims Settlement Act 2016, Taranaki Iwi Claims Settlement Act 2016, Ngāruahine Claims Settlement Act 2016, Ngāti Ruanui Claims Settlement Act 2003, and Ngaa Rauru Kiitahi Claims Settlement Act 2005. (40) (58) (60)

# 3 Coastal management

This section provides an overview of the Taranaki coastal environment, including the resource management matters being addressed in the Plan.

## 3.1 Taranaki coastal environment

The coastal environment comprises the coastal marine area together with land dominated by the coast and where coastal processes, influences or qualities predominate.

As provided in section 1.4 of this Plan, the Taranaki Regional Council manages the coastal marine area, and some activities landward of mean high water springs relating to river and lake beds, and soil, freshwater and air quality, through its regional plans. The territorial authorities control land use activities above mean high water springs through their district plans.

There is a relatively low demand for activities in Taranaki's coastal marine area. As at June 2016, there were only 254 current coastal permits, comprising 5% of all resource consents administered by the Taranaki Regional Council. Furthermore, the number of coastal permits has reduced over time for some activities e.g. there are now only four major community or industrial discharges to coastal waters, compared with some 25 major discharges 30 years ago. Notwithstanding generally low use and development, it remains important that adverse effects of use and development continue to be avoided, remedied or mitigated and that, as far as is practicable, take into account the wider coastal environment. <sup>(43)</sup>

#### Integrated management

Although few pressures exist in Taranaki's coastal marine area, <u>demand for activities and</u> <u>the effects of subdivision, use and development on land in the coastal environment can</u> <u>be high.</u> Lit <sup>(43)</sup> is important to recognise that natural and physical resources and the wider environment consist of interconnected systems. Changes to one part of a system may affect other systems. Thus, activities in the coastal marine area, or on land above mean high water springs, can cause changes across the divide of land and sea. Because of the interconnected nature of biophysical systems, resource management must recognise the wider effects of using, developing and protecting resources on all other natural and physical resources. It also needs to take into account the large number of different agencies with resource management roles, and the often competing or conflicting interests of the community and resource users. It is essential that the interconnected nature of the coastal environment is recognised through an integrated management approach (refer 1 below).

#### **Coastal water quality**

Taranaki generally has high quality coastal water, mainly as a result of the region's exposed coastal environment and low development pressures. However, a degradationdeterioration of coastal water quality can sometimes occur in discrete areas, such as near river mouths and in close proximity to wastewater discharges. At river mouths, water quality can be reduced as a result of contaminants from land use and development (e.g. farming, earthworks, urban centres, industrial sites) entering waterways, particularly during or following heavy rainfall events. Accidental discharges of largely untreated wastewater can have temporary adverse effects on coastal water quality. Wastewater discharges from large population bases can occasionally render shellfish in the area unsuitable for consumption.

Water quality can also be impacted on a short-term or on an ongoing basis by discharges to coastal waters or other activities undertaken in the coastal marine area. Coastal water quality is integral to supporting healthy and functioning ecosystems, traditional uses and practices, and other community uses. In maintaining and enhancing Taranaki's generally high coastal water quality<sup>2</sup>, the effects of discharges in the coastal marine area and on land, including cumulative effects, need to be managed (refer 2 below).

Coastal management

<sup>2</sup> Additional to human-induced impacts, it is also worth noting that natural variations in Taranaki's coastal water quality can also occur e.g. as a result of waterfowl, naturally eroding soils and iron oxide pans in soils.

COASTAL PLAN FOR TARANAKI

13

#### Appropriate uUse and development (43)

Some activities rely upon a location in or near the coastal marine area, or are dependent on the use of coastal resources <u>due to a technical need or operational need</u>. <sup>(26)</sup>

Taranaki's coastal resources and developments play a crucial role in both the regional and national economy. As an example, Taranaki is one of the most important mineral producing regions in New Zealand and as at 2017, contains the country's only commercially producing oil and gas fields, including offshore fields.

Port Taranaki, New Zealand's only deep water seaport on the west coast, supports a wide range of regionally and nationally significant activities and contributes to the national transport system.

Other activities, such as the placement of structures in the coastal marine area, can create public benefit, e.g. providing public access, public safety or recreational opportunities. Coastal management will recognise and provide for appropriate resource use and development, and its contribution to enabling people and communities to provide for their social, economic and cultural well-being (refer 3 below).

#### Natural and historic heritage

Taranaki's distinctive natural and historic heritage is integral to the identity of the region and its people. This heritage is important for its <u>intrinsic</u>, <sup>(43)</sup> cultural, amenity, biodiversity and tourism values and its contribution to the region's economic, social and cultural wellbeing.

While some areas represent a typical Taranaki coastal environment, others are iconic or contain values and attributes that are of special significance in relation to natural character, natural features and landscapes, historic heritage associations and indigenous biodiversity. In some areas nature predominates and man-made influences are absent or subservient in the context of the natural environment. In other areas it may be the uniqueness or memorability of a landscape or feature, the presence of a rare or threatened species or habitat, or the historical associations inherent in a site or landscape that are of special significance.

Significant natural and historic heritage values in the coastal environment need to be protected to allow healthy and functioning ecosystems to continue, and to provide for the economic, social and cultural well-being of present and future generations (refer 4 below).

Management agencies generally recognise but may have limited and/or incomplete knowledge of historic heritage values present in the coastal environment. <sup>(57)</sup>

#### Tangata whenua values and relationships

Tangata whenua have a special relationship with natural and physical resources through whakapapa. Inherent in this relationship is kaitiakitanga, which seeks to maintain the māuri of natural and physical resources, while allowing their use and development for social, cultural and economic well-being.

Wāhi tapu, sites, or places of cultural significance, <u>including tauranga waka landing sites</u>, <sup>(41)</sup> taonga, and customary resources, are integral to the identity, well-being and cultural integrity of tangata whenua. The coastal environment and associated resources comprise some of the most important taonga to tangata whenua. As kaitiaki of their traditional fishing grounds and reefs, tangata whenua have a responsibility to nurture and safeguard these resources for future benefit. This stewardship ethic is reflected in customary practices and rules such as rotational or seasonal harvesting, collection techniques aimed at preserving the natural state of fishing reefs, the use of rahui (prohibition) on seafood gathered to prevent exploitation, restrictions on gutting and shelling seafood below the high tide mark and avoiding contamination of the coastal habitat by human and animal waste.

It is important that the relationship of tangata whenua with the coastal environment is recognised and provided for (refer 5 below). <u>That includes rivers and tributaries and land</u> areas identified in Appendix 2 [Statutory acknowledgements] that lie landward of the coastal marine area boundary.<sup>(41)</sup>

#### Public amenity and enjoyment

The coastal environment is an important and valued part of Taranaki's environment and the quality of life offered by the region. The coastal marine area in particular is an extensive area of public space available for people to use and enjoy. It is where we play, gather food, undertake traditional practices, or relax. Many coastal resources and activities contribute to the economic, social and cultural well-being of communities.

The Taranaki region boasts numerous surf breaks of national and regional significance that draw local and overseas visitors alike and host local, national and international surf competitions. The Taranaki coastal marine area, with its extensive rocky reefs and outcrops and plankton-rich waters, supports diving, fishing and food gathering activities. Taranaki is also famous for its distinctive black sand beaches. Community surveys show that passive activities including walking, swimming and relaxing are the most popular activities undertaken at the coast. It is important that people can continue to access, use and enjoy the Taranaki coast (refer 6 below).

#### **Coastal hazards**

The coastal environment is at high risk of coastal hazards area. Risks include tornados, coastal erosion, tsunami, storm surges, and cliff rock falls and slumps<sup>3</sup>. The risk of, or and vulnerability to, coastal hazards may will <sup>(21)</sup> increase over time, for instance <sup>(46)</sup> due to climate change and sea level rise.

Although most natural processes that cause coastal hazards originate at sea, the major effects of these processes are nearly always felt on land. The Taranaki coastline is continually influenced by the natural forces of wind and waves. This, coupled with the soft geology found in some localities around the coastline, means that the most significant coastal hazard in Taranaki is coastal erosion. Although coastal erosion and other hazards are generally a natural phenomenon, human activity in the coastal marine area may influence the susceptibility of people, property and the environment to loss or damage on account of coastal hazards. It is important that use and development of the coastal marine area does not increase coastal hazard risk to people or property to unacceptable levels.<sup>(46)</sup>

Similarly, activities in the coastal marine area may also impact on the health or safety of people or property, including aircraft or navigational safety. It is important that <u>these</u> activities do not use and development of the coastal marine area does not increase coastal hazard risk or <sup>(46)</sup> pose a threat to the health and safety of people or property (refer 7 below).

## 3.2 Managing the Taranaki coastal environment

With reference to the former discussion, the following matters are addressed in the objectives, policies, rules and methods that follow:

- 1. Recognising the interconnected nature of the coastal environment through an integrated management approach.
- 2. Managing the effects of discharges in the coastal marine area and on land in the coastal environment to maintain and enhance Taranaki's generally high coastal water quality.
- Recognising and providing for the role of appropriate use and development of natural resources in the coastal environment and its contribution to the social, economic and cultural well-being, and health and safety of people and communities.
- 4. Ensuring significant natural and historic heritage and natural processes in the coastal environment are protected for the continuation of healthy and functioning ecosystems, and the social, cultural and economic well-being of present and future generations.
- Ensuring the relationship of tangata whenua Māori and their cultural and traditions with their ancestral lands, water, sites, wāhi tapu, and other taonga, including their traditions, social and cultural values are recognised and provided for in the management of Taranaki's coastal environment.
- 6. Ensuring people can continue to access, use and enjoy the Taranaki coast, where and when it is appropriate to do so. <sup>(40) (58)</sup>
- Ensuring use and development of the coastal marine area does not increase coastal hazard risk to unacceptable levels <sup>(46)</sup> or pose a threat to the health and safety of people or property.

Coastal management

3 Based on Civil Defence Emergency Management Group Plan for Taranaki 2012 and National Hazardscape Report 2007.

COASTAL PLAN FOR TARANAKI

15



# 4 Objectives

*This section presents the thirteen objectives for managing Taranaki's coastal environment: <u>All objectives are relevant to managing Taranaki's coastal</u> <u>environment and no objective should be viewed in isolation.</u><sup>(61)</sup>* 

#### **Objective 1: Integrated management**

Management of the coastal environment, including the effects of <u>subdivision</u>, <sup>(20) (43)</sup> use and development on land, air and fresh water, is carried out in an integrated manner.

#### Objective 2: <u>Appropriate Uuse</u> and development <sup>(43)</sup>

Natural and physical resources of the coastal environment are used efficiently, and activities <u>that have a functional need or an operational need</u>, that depend on the use and development of these resources\_are provided for in appropriate locations. <sup>(26)</sup> <sup>(32)</sup>

#### Objective 3: Reverse sensitivity Impacts on established operations and activities (26)

The use and ongoing operation of nationally and regionally important infrastructure and other existing lawfully established activities is protected from new or inappropriateincompatible subdivision, <sup>(20)</sup> use and development occurring in proximity to the infrastructure or activity <sup>(47)</sup> in the coastal environment.

#### **Objective 4: Life-supporting capacity and mouri**

The life-supporting capacity and mouri of coastal water, land and air are safeguarded from the adverse effects, including cumulative effects, of use and development of the coastal environment.

#### **Objective 5: Coastal water quality**

Water quality in the coastal environment is maintained <u>where it is good</u>, and enhanced <u>where it is degraded</u>. <sup>(29) (47)</sup>

#### **Objective 6: Natural character**

The natural character of the coastal environment is preserved and protected from inappropriate <u>subdivision</u>, <sup>(20) (43)</sup> use and development and is restored where appropriate.

#### **Objective 7: Natural features and landscapes**

The natural features and landscapes of the coastal environment are protected from inappropriate <u>subdivision</u>, <sup>(20) (43)</sup> use and development.

#### **Objective 8: Indigenous biodiversity**

Indigenous biodiversity in the coastal environment is maintained and enhanced and areas of significant indigenous biodiversity in the coastal environment are protected.

#### Objective 9: Relationship of tangata whenua with the coastal environment

Traditional and continuing relationships of tangata whenua and their cultures and traditions <u>with their ancestral lands</u>, <u>water</u>, <u>sites</u>, <u>wāhi tapu and other taonga</u> <sup>(57)</sup> in the coastal environment, including the role of tangata whenua as kaitiaki, are recognised and provided for.

#### **Objective 10: Treaty of Waitangi**

The principles of the Treaty of Waitangi, including the principles of <u>mai te maunga</u> <u>Taranaki kite tai a Kupe, whakapapa, kaitiakitanga, manaakitanga, whanaungatanga,</u> <u>kawanatanga, and rangatiratanga</u> <u>kawanatanga, rangatiratanga, partnership, active</u> <u>participation, resource development and spiritual recognition</u> <sup>(41)</sup>, are taken into account in the management of the coastal environment.

#### Objective 11: Cultural and Hhistoric heritage <sup>(61)</sup>

<u>Cultural and Hh</u>istoric heritage in the coastal environment is protected from inappropriate <u>subdivision</u>, <sup>(20)</sup> use and development. <sup>(61)</sup>

#### **Objective 12: Public use and enjoyment**

People's The public's <sup>(29)</sup> use and enjoyment of the coastal environment, including amenity values, traditional practices and <u>appropriate</u> <sup>(40)</sup> <sup>(41)</sup> <sup>(47)</sup> <sup>(58)</sup> <sup>(59)</sup> public access to and within the coastal environment, is maintained and enhanced.

17

### Objective 13: Coastal hazard risk and public health and safety

The risk of social, cultural, environmental, and economic harm <u>in the coastal environment</u> <sup>(20) (43)</sup> from coastal hazards is not increased and public health, safety and property is not compromised by use and development of the coastal marine area.



# 5 Policies

#### This section includes the policies that implement the Plan objectives.

#### When assessing an activity, regard will be had to all relevant general and activitybased policies and no individual policy viewed in isolation.

Section 5.1 contains general or overarching policies applicable to the wider **coastal environment**, including the coastal marine area, for the purposes of achieving integrated management and which relate to:

- 5.1.1 management of the coastal environment
- 5.1.2 use and development of resources
- 5.1.3 natural <u>character</u> form and functioning
- 5.1.3A indigenous biodiversity
- 5.1.3B historic heritage
- 5.1.3C tangata whenua culture, values and traditions (57)
- 5.1.4 public use and enjoyment
- 5.1.5 coastal hazards and public health and safety.

Section 5.2 contains policies specific to activities in the **coastal marine area** and which relate to:

- 5.2.1 discharges
- 5.2.2 coastal structures and occupation of space
- 5.2.3 disturbance, deposition and extraction
- 5.2.4 reclamation and drainage
- 5.2.5 taking, use, damming or diversion of coastal water, or taking or use of heat or energy from coastal water
- <u>5.2.6</u> noise.

The same activity-based categories are also used in the Rules section of the Plan.



#### General policies 5.1

This section provides the overall direction for achieving integrated management of significant values and matters in the coastal environment (i.e. both the coastal marine area and areas landward where coastal processes, influences or qualities are significant and as indicatively shown on the planning maps <sup>(43)</sup>) in order to achieve the objectives of this Plan.

The policies apply to all activities in the coastal environment. The policies set out a coastal management framework, provide for use and development, protect, maintain and enhance significant and outstanding values, and manage coastal hazards and risks to public health and safety, regardless of which coastal management area the activity may fall within (coastal management areas are identified in Schedule 1 and their characteristics are described in Policy 1). (43)

### 5.1.1 Management of the coastal environment

#### Policy 1: Coastal management areas

Manage the coastal marine area environment <sup>(20)</sup> in a way that recognises that some areas have values, characteristics or uses that are more vulnerable or sensitive to the effects of some activities, or that have different management needs than other areas.

In managing the use, development and protection of resources in the coastal marine area <sup>(20)</sup> under the Plan, recognition will be given to the following coastal management areas (identified in Schedule 1) and their distinguishing values, characteristics and uses:

- Outstanding Value: Coastal areas of outstanding value (identified in Schedule (a) 2) refers to those areas listed in Schedule 1(a) and are identified as having outstanding natural character and/or outstanding natural features or landscape values. These areas that characteristically: (43)
  - are areas of outstanding natural character and/or outstanding natural (i) features or landscapes: (43)
  - contain values and attributes that are exceptional, including in relation to (ii) landforms, land cover, biodiversity, cultural and heritage associations, and visual gualities identified in Schedule 2 (refer corresponding Policy 78);
  - (iii) contain marine areas with legal protection, including Parininihi Marine Reserve, Ngā Motu/Sugar Loaf Islands Marine Protected Area and Tapuae Marine Reserve (identified in Schedule 1); and

- (iv) are iconic to the region's identity and sense of place.
- Estuaries Unmodified: refers to those estuaries, not identified in (a) or (c) of (b) this policy, that are permanently open to tidal movements and listed in Schedule 1(b). These areas do not include estuaries identified in (a) or (c) of this policy and characteristically: (43)
  - have high natural character, <sup>(29) (43)</sup> provide a natural focal point for human (i) activity, but are generally not significantly modified and are surrounded by minimal urban development and unmodified environments;
  - have significantly different and more complex natural processes than the (ii) open coast; and
  - provide important habitats, migration paths, breeding areas and nursery (iii) areas for marine and bird life; and
  - are valued by Māori for taonga species, and cultural, spiritual, historical (iv) and traditional associations. (40) (58) (61)
  - Estuaries Modified: refers to the Pātea, Waiwhakaiho and Waitara estuaries that are permanently open to tidal movements and listed in Schedule 1(c). These areas characteristically: (43)
    - have been modified by flood protection works and placement of (i) structures:
    - are surrounded by urban, extensively modified environments; (ii)

(c)

20

- have significantly different and more complex natural processes than the (iii) open coast; and
- provide important habitats, migration paths, breeding areas and nursery (iv) areas for marine and bird life; and
- are valued by Māori for taonga species, and cultural, spiritual, historical (v) and traditional associations. (40) (58) (61)
- Open Coast: refers to remaining areas of the coastal marine area Areas of the (d) open coast <sup>(43)</sup> not identified in (a), (b), (c) and (e) of this Policy that characteristically:
  - are subject to a high energy westerly wave environment and the coastal (i) land behind the foreshore is generally naturally eroding;
  - include marinereef systems that provide and habitat to marine life, (ii) including migration paths, breeding areas and nursery areas for marine mammals and seabirds; (29)

- (iiA) include marine systems and marine lifeand are<sup>(29)</sup> valued by Māori for mahinga kai;
- (iii) include nationally and regionally important surf breaks identified in Schedule 7 (refer corresponding Policy 19); and
- (iv) contain fisheries that are recreationally, culturally and commercially valuable.
- (e) **Port**: refers to the operational management area of Port Taranaki. The area is a highly modified environment that characteristically: <sup>(43)</sup>
  - (i) enables people and communities to provide for their economic wellbeing;
  - (ii) contains nationally and regionally important infrastructure;
  - (iii) contains port related activities that are accepted as appropriate uses of this coastal management area; <u>and</u>
  - (iv) has a low level of natural character, although is located adjacent to an area of outstanding value; and
  - (v) can have significant effects on areas outside of the Port, including contributing to coastal erosion along the New Plymouth foreshore. <sup>(32)</sup>

#### Policy 2: Integrated management

Provide for the integrated management of the coastal environment by:

- (aa) recognising ki uta ki tai by taking into account the interconnected nature of resources and natural processes in the management of adverse effects across air, land, freshwater bodies and the coastal environment; <sup>(20) (29) (43)</sup>
- (a) implementing Plan provisions in managing the effects of activities (positive and negativeadverse) <sup>(40) (50) (58)</sup> by having regard to the location, form and limits of the activity <sup>(43)</sup> undertaken in the coastal marine area on significant values and characteristics of the wider coastal environment;
- (b) implementing policies, methods and rules in other regional plans <u>for Taranaki</u> <sup>(20)</sup> in relation to managing adverse effects associated with diffuse and direct discharges to freshwater and air, and soil disturbance;
- (c) taking into account the potential for cross-media effects and the connections between freshwater bodies and coastal water; <sup>(20) (29) (43)</sup>
- (d) considering the effects of activities undertaken in the coastal marine area on land or waters held or managed under other statutes, and the purposes of those

statutes, including marine areas with legal protection identified in Schedule 1 and statutory acknowledgements identified in Appendix 2;

- (e) considering the effects of activities in the coastal marine area on outstanding natural features and landscapes or areas of outstanding natural character <u>or</u> <u>significant indigenous biodiversity</u> <sup>(43)</sup> identified in other regional or district plans for the Taranaki region; <sup>(20)</sup>
- (f) managing natural and physical coastal.<sup>(45)</sup> resources in a manner that has regard to recognises and provides for <sup>(26)</sup> the social, economic and cultural objectives and well-being of the community and the functional needs and/or operational needs <sup>(26) (45) (46)</sup> and/or location constraints of nationally or regionally important infrastructure and industry; <sup>(45) (46) (47)</sup> and
- (g) working collaboratively with government departments, territorial authorities, <u>district health boards</u>, <sup>(48)</sup> other agencies, and tangata whenua in accordance with Policy <u>1516</u>, <sup>(19)</sup> <sup>(43)</sup> that have roles and responsibilities that contribute to, and impact on, the management of coastal resources, including where activities in the Taranaki coastal marine area may result in adverse effects, or associated <u>subdivision</u>, <sup>(20)</sup> use and development beyond the coastal marine area.

#### Policy 3: Precautionary approach

Adopt a precautionary approach, which may include using an adaptive management approach, <sup>(43)</sup> where the effects of any activity on the coastal environment are uncertain, unknown, or little understood, but potentially significantly adverse.

#### Policy 4: Extent and characteristics of the coastal environment

Determine the inland extent of the coastal environment for the purposes of policies under Section 5.1 of the Plan on a case by case basis by having regard to:

- (a) <u>having particular regard to areas identified in a district plan or proposed district</u> plan as being the coastal environment or equivalent (map link); and
- (b) on a case by case basis recognising:
  - areas landward of the coastal environment line where coastal processes, influences or qualities are significant, including areas at risk from coastal hazards; coastal vegetation and coastal habitat of indigenous species; elements and features of natural character, landscapes, visual qualities or amenity values; inter-related coastal marine and terrestrial systems; and may include items of cultural and historic heritage and physical resources and built facilities, coastal

lakes, lagoons, tidal estuaries, saltmarshes, coastal wetlands and the margins of these areas;

(ii) and the geographic extent to which activities within the coastal marine area may cause adverse effects on significant values and characteristics landward of the coastal marine area. <sup>(2)</sup> (29) (35) (43) (45) (46)

### 5.1.2 Use and development of resources

#### Policy 5: Appropriate use and development of the coastal environment

<u>ConsiderDetermine</u><sup>(43)</sup> whether <u>subdivision and</u> <sup>(20)</sup> use and development of the coastal environment is in an appropriate <u>place location</u> <sup>(43)</sup> and form, and within appropriate limits, by having regard to <u>(but not limited to) the following</u><sup>(43)</sup>

- (a) the functional need <u>or operational need</u> <sup>(26)</sup> <sup>(47)</sup> for the activity to be located in the coastal marine area. <del>Conversely, a</del><u>A</u>ctivities <sup>(45)</sup> <sup>(46)</sup> that do not have a functional need <u>or operational need</u> <sup>(26)</sup> <sup>(47)</sup> to be located in the coastal marine area generally should not be located there (unless the non-marine related activity complements the intended use and function of the area);
- (aa) whether the activity relates to the use, operation, maintenance and alteration of regionally important infrastructure; <sup>(26)</sup>
- (b) the benefits to be derived from the <u>other</u> activitiesy at a local, regional and national level, including <u>the existing and potential contribution of agriculture</u>, <u>petroleum and mineral resources</u>, and the potential contribution of aquaculture and renewable energy resources; <sup>(6)</sup> (<sup>25)</sup> (<sup>47)</sup>
- (c) the appropriateness of the proposed design, methodology, whether it is the best practicable option, location or route of the activity in the context of the receiving environment and any possible alternatives, including best practicable options for preventing or minimising adverse effects on the environment; <sup>(6)</sup>
- (d) the degree to which the activity will recognise and provide for the relationships, uses and practices of Māori and their culture and traditions with their lands, water, sites, wāhi tapu, and other taonga in the coastal environment such as mahinga kai, tauranga waka (canoe landing sites), nga toka (rocks) and tauranga ika (fishing grounds);
- (e) the degree to which the activity will be threatened by, or contribute to, subject to unacceptable risks or exacerbate (46) coastal hazards risk, or pose a threat to public health and safety with particular reference to Policy 20;

- (f) the degree to which the activity contributes to the <u>maintenance</u>, <sup>(6)</sup> enhancement or restoration of natural or historic heritage including by buffering areas and sites of historical heritage value;
- (g) the degree to which the activity contributes to the <u>maintenance</u>, <sup>(6)</sup> enhancement or restoration of <u>appropriate</u> <sup>(32)</sup> public access or public use of the coast including for recreation;
- (h) whether any landward component, development or use of land-based infrastructure or facilities associated with the activity can be appropriately provided for;
- (i) whether the activity is for scientific investigation or educational study or research; and
- (j) the degree and significance of actual or potential adverse effects of the activity on the environment, including consideration of:
  - (i) cumulative effects of otherwise minor activities;
  - (ii) the sensitivity of the environment with particular reference to Policy 1 <sup>(43)</sup>; and
  - (iii) the efficacy of measures to avoid, remedy or mitigate such effects, or provide environmental compensation where effects cannot be remedied or mitigated.

# Policy 6: Activities important to the well-being of people and communitiesBenefits of regionally important infrastructure <sup>(26)</sup>

Recognise and provide forthe benefits of new and existing infrastructure of regionally importantee infrastructure or of significance to the social, economic and cultural well-being of people and communities in Taranaki, and provide for the safe and efficient operation of regionally important infrastructure <sup>(26)</sup> <sup>(32)</sup> <sup>(43)</sup> <sup>(45)</sup> <sup>(46)</sup> subject to the appropriate management avoidance, remediation or mitigation <sup>(43)</sup> of adverse environmental effects.

#### Policy 6A: Management of adverse effects of the National Grid (26) (43)

Where the National Grid has a functional need or operational need to locate in the coastal environment, manage the adverse effects arising from their activities by:

- (a) recognising there may be some areas in the coastal environment where avoidance of adverse effects is required to protect the identified special values of those areas;
- (b) seeking to avoid adverse effects on:

- (i) <u>areas of outstanding value;</u>
- (ii) significant indigenous biodiversity;
- (iii) historic heritage as identified in schedules 5A and 5B; and
- (iv) <u>nationally or regionally significant surf breaks as identified in Schedule 7A</u> and B;
- (c) where it is not practicable to avoid adverse effects on the values of the areas listed in (b) above because of the functional needs or operational needs of the National Grid, remedy or mitigate adverse effects on those values; and
- (d) avoiding, remedying or mitigating other adverse effects. (26)

#### Policy 7: Impacts on <u>lawfully</u> established activities

Avoid, remedy or mitigate the adverse effects of activities, including reverse sensitivity impacts, on Protect existing lawfully established activities from reverse sensitivity effects that may arise from the establishment of new activities or the intensification of other existing activities by:

- (a) <u>avoiding significant adverse effects on regionally important infrastructure;</u>
- (b) <u>avoiding, remedying or mitigating other adverse effects on regionally important</u> infrastructure and other activities. <sup>(45) (46) (47)</sup>

# 5.1.3 Protection, maintenance or enhancement of natural and historic heritage Natural character form and functioning

#### Policy 8: Areas of outstanding value

COASTAL PLAN FOR TARANAKI

Protect the visual quality and the physical, ecological and cultural integrity of coastal areas of outstanding value identified in Schedule **1** 2 <sup>(29)</sup> from inappropriate <u>subdivision</u>, <sup>(20) (43)</sup> use and development by:

- (a) avoiding adverse effects of activities on the values and characteristics <u>including</u> those <sup>(43)</sup> identified in Schedule 2 that contribute to areas:
  - (i) having outstanding natural character; and/or
  - (ii) being outstanding natural features and landscape;

within or adjoining coastal management area – Outstanding Value; and

and the second sec

23

(b) maintaining significant seascapes and visual corridors associated with outstanding natural features and landscapes, including views from within the landscapes or features, and views of the landscapes and features.

#### Policy 9: Natural character and natural features and landscapes

Protect <del>all other areas of <u>the natural character</u>, features and <u>landscapes of</u> the coastal environment not <u>addressed in Policy 8identified in Schedule 2</u> <sup>(29)</sup> by<del>:</del></del>

- (a) avoiding significant adverse effects, and avoiding, remedying and mitigating other adverse effects on natural character and natural features and landscapes by having regard to the extent to which the activity:
  - (i) <u>maintains</u>, <sup>(20)</sup> <del>contributes to the</del> enhance<u>sment</u> or restores<del>ation of</del>.<sup>(37)</sup> natural character;
  - (ii) is compatible with the existing level of modification to the environment, including by having particular regard to Policy 1;
  - (iii) is appropriate for the context of the area <sup>(37)</sup> within the surrounding landscape, its representativeness and ability to accommodate change;
  - (iv) is of an appropriate form, scale and design to be sympathetic to minimise adverse effects on values of <sup>(37)</sup> the existing landforms, features and vegetation (excluding high visibility markers required for safety or conservation purposes) or is of a temporary nature and any adverse effects are of a short duration and are reversible;
  - (v) maintains the integrity of significant areas of indigenous vegetation protects significant indigenous biodiversity and maintains or enhances indigenous biodiversity; <sup>(43)</sup>
  - (vi) maintains the integrity of historic and cultural <sup>(40) (58)</sup> heritage;
  - (vii) maintains physical, visual (including seascapes) and experiential attributes that significantly contribute to the scenic, wild or other aesthetic values of the area; and
  - (viii) alters the integrity of landforms and features, or disrupts the natural processes and ecosystems; and
  - (ix) in areas of high natural character in the coastal marine area, minimises to the extent practicable, seabed and foreshore disturbance and modifications, placement of structures, and discharges of contaminants. (43)

#### Policy 10: Restoration of natural character

Promote the restoration of natural character of the coastal environment particularly in relation to dunes, estuaries, coastal wetlands, coastal indigenous vegetation cover and habitats, ecological corridors, coastal water quality, and land stability where human-induced soil or coastal erosion is an issue.

#### Policy 11: Coastal water quality

Maintain <u>coastal water quality where it is good</u> <sup>(47)</sup> and <u>or</u> <sup>(6)</sup> enhance coastal water quality <u>where it is degraded</u> <sup>(47)</sup> by avoiding, remedying and mitigating the adverse effects of activities on:

- (a) the life-supporting capacity of coastal water;
- (b) the mouri and wairua of coastal water;
- (c) the integrity and functioning of natural coastal processes; and
- (d) the ability of coastal water to provide for existing and anticipated future use by the community.

#### Policy 12: Restoration of coastal water quality

Promote the restoration of coastal water quality where <u>deterioration\_degradation</u><sup>(43)</sup> is having a significant adverse effect on ecosystems, natural habitats or water based recreational activities, or is restricting existing uses such as shellfish gathering and cultural activities, as identified in Schedule 3.

#### Policy 13: Coastal air quality

Maintain or enhance coastal air quality by avoiding, remedying and mitigating the adverse effects of activities on the life-supporting capacity of coastal air.

### 5.1.3A Indigenous biodiversity

COASTAL PLAN FOR TARANAKI

#### Policy 14: Significant lindigenous biodiversity

Protect <del>areas of</del> <sup>(29)</sup> significant indigenous biodiversity in the coastal environment <del>and</del> <del>maintain and enhance indigenous biodiversity</del> <sup>(43)</sup> by:

- (a) avoiding adverse effects of activities on:
  - (i) indigenous taxa that are nationally threatened or at risk, or regionally distinctive, including those identified in Schedule 4A;

- (ii) taxa that are internationally threatened including those identified in Schedule 4A;
- (iii) indigenous ecosystems and vegetation types that are threatened in the coastal environment, or are naturally rare, as identified in Schedule 4A;
- (iv) habitats of indigenous species where the species are at the limit of their natural range, or are naturally rare;
- (v) areas containing nationally significant examples of indigenous community types; and
- (vi) areas set aside for full or partial protection of indigenous biological diversity under other legislation; and
- (b) avoiding significant adverse effects and avoiding, remedying and mitigating other adverse effects of activities on:
  - (i) areas of predominantly indigenous vegetation in the coastal environment;
  - (ii) habitats in the coastal environment that are important during the vulnerable life stage of indigenous species including:
    - i. estuaries;

    - iii. areas that provide passage for diadromous species;
    - iv. marine mammal resting, feeding and breeding areas; and
    - v. bird roosting and nesting areas;
  - (iii) indigenous ecosystems and habitats found only in the coastal environment and which are particularly vulnerable to modification including estuaries, lagoons, coastal wetlands, dunelands, intertidal zones, rocky reef systems, eelgrass, saltmarsh, and sensitive marine benthic habitats as identified in Schedule 4B;
  - habitats of indigenous species in the coastal environment that are important for recreational, commercial, traditional or cultural purposes;
  - (v) habitats, including areas and routes, that are important to migratory species; and
  - ecological corridors and areas important for linking or maintaining biological values identified under this policy; <u>and</u>

7 180

at the trans or the first

avoiding, remedying or mitigating the adverse effects of activities in significant (c) marine animal and seabird areas consistent with (a) and (b) above. (43)

#### Policy 14A: Indigenous biodiversity

Maintain or enhance indigenous biodiversity generally in the coastal environment by:

- (a) avoiding, remedying and mitigating the adverse effects of activities on indigenous biodiversity; and
- (b) when assessing adverse effects on indigenous biodiversity, having regard to the extent of effects, including consideration of:
  - the association of the ecological site and values with other interrelated, (i) but not necessarily contiguous, ecological sites and values;
  - (ii) the nature, location, extent and design of the proposed development and the effects of these factors on indigenous biodiversity;
  - (iii) the degree to which indigenous biodiversity values will be lost, damaged, destroyed, or enhanced, recognising that;
    - i. the scale of the effect of an activity is proportional to the size and sensitivity of the ecological area and associated indigenous biodiversity values;
    - discrete, localised or otherwise minor effects not impacting on the ii. ecological area may be acceptable; and
    - iii. activities with transitory effects may be acceptable, where they can demonstrate the effects are not long-term and/or irreversible.<sup>(43)</sup>

#### **Policy 14B: Taonga species**

COASTAL PLAN FOR TARANAKI

Maintain or enhance taonga species as identified in Schedule 4C by:

- avoiding significant adverse effects of activities on the habitat of taonga species, (a) mahinga kai, tāiapure or mataitai and customary uses and values unless: the activity is necessary for the provision of regionally important infrastructure, avoidance of adverse effects is not practicable and adverse effects are remedied or mitigated to the extent practicable; and
- avoiding, remedying or mitigating other adverse effects of activities on taonga (b) species habitat, mahinga kai, tāiapure or mataitai. (40) (41) (42) (58) (60) (61)

### 5.1.3B Historic heritage

#### Policy 15: Historic heritage

Protect historic heritage in the coastal environment from inappropriate subdivision, <sup>(20)</sup> use and development by:

- (a) avoiding adverse effects on the values associated with Category A archaeological sites of significance and historic areas identified in Schedule 5A;
- avoiding significant adverse effects, and avoiding, remedying and mitigating (b) other adverse effects on the values associated with sites of significance to Māori identified in Schedules 5A and 5B:
- avoiding, remedying or mitigating adverse effects on the values associated with (c) all other historic heritage sites, including those identified in Schedule 5 and those identified by New Zealand Archaeological Association's ArchSite (Archaeological Site Recording Scheme);
- when assessing adverse effects on historic heritage, giving regard to the extent (d) of effects, including consideration of:
  - the association of the site with other interrelated, but not necessarily (i) contiguous, historic heritage sites and their collective significance in the context of historic landscapes and areas;
  - (ii) the degree to which historic heritage values will be lost, damaged, destroyed, or enhanced;
  - the nature, location, extent, design and appearance of the proposed (iii) development and the effects of these factors on historic heritage values;
  - the classification given to the historic heritage, as set out in Schedule 5A (iv) and the reasons for which it has been scheduled:
  - the extent to which the historic heritage has been damaged by natural (v) events, weather, or environmental factors and any subsequent risk to public safety;
  - (vi) the importance (if any) of land surrounding the historic heritage;
  - (vii) the degree of compliance with Heritage New Zealand's Pohere Taonga Archaeological requirements;
  - (viii) any investigation and documentation of the site to provide a historical record; and

- (ix) the outcome of any consultation with any relevant body or individual, such as Heritage New Zealand Pohere Taonga, the Department of Conservation, or local iwi and/or hapū; and
- (e) allowing the maintenance, repair or restoration of identified historic heritage where it is based on a clear understanding of the heritage values of the place, and undertaken in accordance with good practice conservation principles and methods.

### 5.1.3C Tangata whenua culture, values and traditions (57)

### Policy 16: Relationship of tangata whenua

Recognise and provide for the relationship of tangata whenua culture, values and traditions with the coastal environment<u>, including the role of tangata whenua as kaitiaki</u>, and take into account the principles of the Treaty of Waitangi<del>, and kaitiakitanga</del>. <sup>(40) (41) (58)</sup> <sup>(61)</sup>

The Taranaki Regional Council will provide opportunities for <u>working in partnership with</u> <sup>(48)</sup> tangata whenua to actively participate in the resource management process where decisions are being made on issues of significance to tangata whenua by:

- (a) taking into account any relevant iwi planning document, including but not limited to environmental plans, management plans, kaitiaki plans and marine spatial plans recognised by an iwi authority; <sup>(41)</sup>
- (b) taking into account any relevant memorandum of understanding <u>or kaitiaki</u> <u>agreement with</u> <del>between the Taranaki Regional Council and</del> <sup>(40) (57)</sup>the iwi authoriti<u>es</u>y; <sup>(57)</sup>
- implementing the relevant legal requirements of Treaty settlements, including representation on Council committees; and taking into account other aspects of Treaty settlements including, statements of association, protection principles and statutory acknowledgements;
- (d) responding to requests for give effect to Mana Whakahono a Rohe to enhance the opportunities for collaboration with that provide agreements about how iwi may contribute to resource management processes; <sup>(41) (61)</sup>

and the past with the

7 193

26

(e) providing for tikanga Māori and interpretation services for the use of Māori language in presenting evidence;

(f) providing for marae-based pre-hearing meetings and hearings where appropriate;

A THE A VERY AND A STATE

- (g) providing for the appointment of a person(<u>s</u>) <sup>(41)</sup> with recognised expertise in tikanga Māori to any hearing committee where a resource consent application raises significant issues for tangata whenua, in consultation with the relevant iwi authority: <sup>(60)</sup>
- (h) recognising the importance of mātauranga Māori, customary, traditional and intergenerational knowledge;
- requiring that resource consent applications or plan change applications provide cultural impact assessments and/or archaeological assessments where appropriate; and
- (j) involving tangata whenua in the development of consent conditions, compliance monitoring plans and/or enforcement procedures where appropriate; <u>and</u>
- (k) <u>considering consent conditions that incorporate the use of mātauranga Māori</u> <u>based methods or cultural indicators that recognise and express Māori values to</u> <u>monitor the effects of the activity on the mouri of the natural and physical</u> <u>resources of the coastal environment.</u> <sup>(40) (41) (58) (60)</sup>

## 5.1.4 Public use and enjoyment

### Policy 17: Public access

Maintain and enhance public access to, along and adjacent to the coastal environment marine area <sup>(2) (20)</sup> by:

- (a) avoiding, remedying or mitigating any adverse effects of activities on public access;
- (b) promoting the enhancement or restoration of public access, where a demand exists,<sup>(2)</sup> including for the connection of areas of public open space, access to mahinga kai, access to sites of historical and/or cultural importance, <sup>(40)</sup> (41) (42) (58)</sub> improving outdoor recreation opportunities, access to surf breaks and providing access for people with disabilities; and
- (c) only <sup>(2)</sup> imposing a restriction on public access, including vehicles, where such a restriction is necessary to:
  - (i) protect significant natural or historic heritage values;
  - (ii) protect dunes, estuaries and other sensitive natural areas or habitats;
  - (iii) protect sites and activities of cultural value to Māori;

- (iv) protect threatened or at risk indigenous species and rare and uncommon ecosystem types as identified in Schedule 4A;
- protect public health or safety, including where the safety of other coastal (v)or beach users is threatened by inappropriate use of vehicles on beaches and vessels offshore:
- (vi) provide for defence purposes in accordance with the *Defence Act 1990* or port or airport purposes;
- (vii) avoid or reduce conflict between public uses of the coastal marine area and its margins;
- (viii) provide for temporary activities or special events;
- (ix) ensure a level of security for lawfully established activities <sup>(2) (52)</sup> consistent with the activity, including protection of equipment; or
- provide for other exceptional circumstances where restriction to public (x) access is justifiable;

and alternative access routes for the public have been considered and provided where practicable.

### Policy 18: Amenity values

Maintain and enhance significant amenity values by avoiding, remedying or mitigating adverse effects on those qualities and characteristics that contribute to amenity values in:

- (a) coastal areas of outstanding value identified in Schedules 1 and <sup>(61)</sup> 2;
- coastal sites with significant amenity values identified in Schedule 6 including: (b)
  - (i) beaches:
  - (ii) reefs; and
  - estuaries and river mouths: (iii)
- surf breaks identified in Schedule 7: and (c)

COASTAL PLAN FOR TARANAKI

- coastal sites with significant indigenous biodiversity identified in Schedule 4, (d) taonga species identified in Schedule 4C, or historic heritage sites including those-identified in Schedule 5A and B and Appendix 2 (41) (43) (58) (61)
- (e) other areas of the coastal environment with significant amenity values not identified in the Schedules referred to in (a), (b), (c) and (d). (29)

### Policy 19: Surf breaks and Significant Surfing Area

Protect surf breaks and their use and enjoyment from the adverse effects of other activities by:

- avoiding adverse effects on: (a)
  - all-nationally significant surf breaks as identified in Schedule 7; and (i)
  - all-surf breaks within the designated Significant Surfing Area as identified (ii) in Schedule 7:
- (b) avoiding significant adverse effects on all regionally significant surf breaks, identified in Schedule 7, that are outside of the Significant Surfing Area unless the activity is necessary for the provision of regionally important infrastructure, avoidance of effects is not possible and effects are remedied or mitigate: (26) (32)
- avoiding, remedying or mitigating adverse effects on all locally significant surf (c) breaks listed in Schedule 7;
- within the Significant Surfing Area, avoiding significant adverse effects and (d) avoiding, remedying or mitigating other adverse effects on seascape, including development which would have an adverse effect on the remote feel of the area; and (49)
- in managing adverse effects in accordance with clauses (a), (b) and (c), having (e) regard to:
  - effects on the quality or consistency of the surf break by considering the (i) extent to which the activity may: change or interrupt coastal sediment dynamics; change or interrupt swell within the swell corridor including through the reflection, refraction or diffraction of wave energy; or change the morphology of the foreshore or seabed; and
  - the effects on access to surf breaks and other qualities and characteristics (ii) that contribute to use and enjoyment of surf breaks, including natural character, water quality, and amenity values. <sup>(2) (19) (41) (58)</sup>

al da ten martin y arts

27

Policies

## 5.1.5 Coastal hazards and public health and safety

### Policy 20: Avoidance of increasing coastal hazard or public safety risks

Avoid increasing the risk of social, environmental and economic harm from coastal hazards or posing a threat and avoid increased risks <sup>(6) (46)</sup> to public health and safety, or aircraft or navigation safety including by:

(a) for coastal hazard risk, ensuring:

COASTAL PLAN FOR TARANAKI

- where appropriate, the design, placement, and long-term efficiency and use of structures, reclamations or works take into account dynamic coastal processes, including the expected effects of tsunami, climate change and sea level rise, assessed over at least a 100 year time frame;
- activities that involve disturbance, deposition or extraction do not remove or interact with such quantities of sediment from the onshore-offshore or longshore drift systems as to materially increase the rate of coastal erosion; and
- structures and reclamations are designed and managed to avoid or remedy erosion and scour as a consequence of the structure, including by reflection, refraction or diffraction of wave energy, and the interaction or interception of sediment; and
- (b) for aircraft or navigation safety, and general public health and safety:
  - (i) ensuring activities allow the free and safe passage of vessels to and from lawful launching, mooring or berthing areas;
  - (ii) separating conflicting recreational and commercial activities;
  - (iii) ensuring activities do not adversely affect the functioning of navigation aids;
  - (iv) ensuring discharges to air are not hazardous to human health or restrict visibility in accordance with Policy 30;
  - (v) requiring structures to be maintained to an appropriate standard;
  - (vi) requiring structures to be appropriately located and lit whilst avoiding light emissions that could affect the safe navigation of vessels and aircraft; and
  - (vii) enabling the removal of structures in accordance with Policy 38, where they are no longer functional or required, or have been abandoned.

### Policy 21: Natural hazard defences

Protect, restore and enhance the ability of natural features and systems, including beaches, estuaries, wetlands, intertidal areas, reef systems, coastal vegetation, dunes, coastal cliffs, peninsulas and barrier islands, to provide a natural defence from coastal hazards.

## 5.2 Activity-based policies

This section contains policies specific to particular activities or uses in the coastal marine area. The policies provide direction for the use, development or protection of resources, and how the particular activities should be managed.

The activity-based policies must be considered alongside the general policies and never in isolation. Where a policy in this section is inconsistent with a general policy in 5.1, the general policy takes precedence. (57)

#### Discharges to the coastal marine area 5.2.1

### Policy 22: Discharge of water or contaminants to coastal waters

Discharges of water or contaminants to water in the coastal marine area will must: (40) (48)

be of an acceptable quality with regard to: (a)

COASTAL PLAN FOR TARANAKI

- (i) the sensitivity of the receiving environment and associated uses and values: (60)
- (ii) the nature and concentration of the contaminants to be discharged and the efficacy of waste (46) reduction, treatment and disposal measures;
- (iii) the capacity of the receiving environment to assimilate the contaminants and achieve the required water quality, taking into account the potential for cumulative or synergetic effects;
- avoid the accumulation of persistent toxic contaminants in the environment; (b)
- adopt the best practicable option for the treatment and discharge (47) to prevent (c) or minimise adverse effects on the environment, having consideration to:
  - (i) discharging contaminants onto or into land above mean high water springs as an alternative to discharging contaminants into coastal waters;
  - the use of constructed wetlands or other land-based treatment systems as (ii) an alternative to discharging directly to water unless there is no other practicable option;
  - (iii) the nature of the discharge and sensitivity of the receiving environment;
  - (iv) the capital, operating and maintenance costs of alternative technical options to reduce the effects of the discharge, the effectiveness and reliability of each option, and the relative benefits to the receiving environment offered by each option; and

- the weighting of costs in proportion to any benefits to the receiving (v) environment offered by each option;
- be required, where appropriate, to reduce adverse environmental effects (d) through a defined programme of works, over an appropriate timeframe, (47) set out as a condition of consent for either new resource consents or during a renewal or review process for existing resource consents;
- use the smallest mixing zone necessary to achieve the required water quality in (e) the receiving environment and minimise as far as practicable the adverse effects on the life supporting capacity of water (47) within the mixing zone; and
- (f) avoid, remedy or mitigate adverse effects, after reasonable mixing.

### Policy 23: Discharge of untreated human sewage

Discharges of untreated human sewage to coastal water are not allowed.

### Policy 24: Existing dDischarge of treated wastewater containing human sewage

Existing lawfully established dDischarges of treated wastewater containing human sewage to coastal water will only occur where: (41)

- an adequate consideration of alternative methods, disposal locations and routes (a) for the discharge has been undertaken, including land disposal and wetland treatment:
- adequate consultation with tangata whenua has been undertaken so that their (b) values and the effects on those values are understood; and
- (c) there has been consultation with the general community.

### Policy 25: New discharges of wastewater containing human sewage

New discharges of treated wastewater containing human sewage are not allowed will not occur in the coastal management areas: Outstanding Value, Estuaries Upmodified Estuaries Modified and Port (40) (41) (43)

### Policy 26: Improving existing wastewater discharges

Adverse effects of existing wastewater discharges to coastal water will be minimised, and:

in the case of existing discharges from wastewater treatment plants, the best (a) practicable option will be used to improve water quality and reduce the quantity of discharges; and

(b) in the case of existing consented wastewater overflows that contain untreated human sewage, including those occurring during or following extreme rainfall events, the frequency and/or volume of discharges should be progressively reduced and eliminated over the course of the existing consent as, in accordance with Policy 23, no further consents will be granted.

### Policy 27: Discharge of stormwater

Discharges of stormwater to the coastal marine area <u>mustwill</u> <sup>(40)</sup> <sup>(48)</sup> <sup>(58)</sup> be appropriately managed by:

(a) adequate consideration of:

COASTAL PLAN FOR TARANAKI

- (i) the nature of the activities undertaken, and substances stored or used, within the contributing catchment;
- (ii) the use of source controls to avoid the contamination of stormwater;
- (iii) the use of measures (which may includeing treatment) <sup>(41)</sup> <sup>(58)</sup> to prevent or minimise contamination of the receiving environment;
- (iiiA) the location of the discharge in relation to avoiding, remedying or mitigating any adverse environmental effects; <sup>(40) (41) (58)</sup>
- (iv) the use of design options to reduce the overall volume of stormwater requiring disposal to the coastal marine area, including discharging into or onto land; and
- (v) integrated management of whole stormwater catchments and stormwater networks where appropriate;
- (b) avoiding, where practicable, and otherwise remedying cross contamination of sewage and stormwater systems; and
- (c) ensuring discharge rates and volumes, and outlet structures are designed and managed to avoid, remedy or mitigate erosion and scour<u>; and</u>
- (d) the adoption of the best practicable option for the treatment and discharge of stormwater to the coastal marine area to minimise adverse effects. <sup>(47)</sup>

### Policy 28: Harmful aquatic organisms

The following activities in the coastal marine area <u>mustwill</u> <sup>(40)</sup> <sup>(48)</sup> <sup>(58)</sup> be managed in a way that minimises the risk of introduction or spread of harmful aquatic organisms:

- (a) maintenance (including hull cleaning and scraping) <sup>(29)</sup> of structures, movable objects and ships;
- (b) introduction or placement of a structure or installation;
- (c) relocation of equipment or machinery; and
- (d) relocation of stock in the case of aquaculture.

### Policy 29: Impacts from offshore petroleum <sup>(6)</sup> drilling and production

Activities associated with petroleum <sup>(6)</sup> drilling and production in the coastal marine area must be managed to avoid, remedy or mitigate adverse environmental effects associated with accidental any <sup>(40)</sup> (<sup>41)</sup> (<sup>58)</sup> discharges by ensuring:

- (a) <u>ensuring</u> use of industry best practice drilling, construction and maintenance methods, including the type of mud systems and maintenance and construction materials;
- (aa) in relation to offshore production activities, adopting adequate separation distances having regard to the values and sensitivity of the environment; <sup>(51)</sup>
- (b) <u>ensuring</u> discharges of fluids from any well do not occur unless specifically authorised;
- (c) <u>ensuring</u> compliance with relevant recognised standards, codes of practice, or regulations; and
- (d) <u>ensuring it</u> is undertaken in an appropriate manner and location having regard to the values and sensitivity of the environment potentially affected and the degree and significance of effects.

### Policy 30: Discharge of contaminants to air

Discharges of contaminants to air in the coastal marine area must:

- not occur at a volume, concentration or rate, or in such a manner that causes or is likely to cause a hazardous, noxious, dangerous, toxic, offensive or objectionable effect on the environment including human or animal health or the significant restriction of visibility or soiling of property;
- (b) not cause odours that are offensive or objectionable to people on private property or public places of assembly or on their use and enjoyment of the coast; and
- (c) adopt the best practicable option to prevent or minimise adverse effects on the environment by giving consideration to the following:
  - (i) the nature of the discharge;
  - (ii) the sensitivity of the receiving environment;
  - (iii) the capital, operating and maintenance costs of relative technical options to reduce the effects of the discharge, the effectiveness and reliability of each option, and the relative benefits to the receiving environment offered by each option; and
  - (iv) the weighting of costs in proportion to any benefits to the receiving environment offered by each option.

# 5.2.2 Coastal structures and occupation of space in the coastal marine area

# Policy 31: Structures that support safe public access and use, or public or environmental benefit

<u>Allow S</u>tructures in appropriate locations will be allowed for, <sup>(26)</sup> subject to the appropriate management of adverse effects, where the structure is to provide for:

- public access and use of the coastal marine area, including for traditional uses and cultural or recreational activities (excluding whitebait stands);
- (b) public health and safety, including navigational aids;
- (c) scientific or educational study or research; and
- (d) the efficient operation of nationally and regionally important infrastructure.

the test water a set

31

### Policy 32: Placement of structures

Structures placed in the coastal marine area:

- (a) must generally be limited to those that have a functional need <u>or operational</u> <u>need</u> <sup>(26) (47)</sup> to be located in the coastal marine area and that do not cause duplication of a function for which existing structures or facilities are adequate;
- (b) must not be located in Parininihi Marine Reserve, Ngā Motu/Sugar Loaf Islands Marine Protected Area and Tapuae Marine Reserve identified in Schedule 1 apart from boundary marker buoys or temporary structures associated with scientific or educational study or research;
- (c) should be placed in an appropriate location with consideration given to the sensitivity of the environment;
- (d) must be designed, located and managed so as to avoid, remedy or mitigate:
  - any increase in coastal hazard risk including increased rates of erosion or accretion;
  - (ii) settlement or loss of foundation material;
  - (iii) movement or dislodgement of individual structural elements; and
  - (iv) adverse effects on the environment and associated uses and values, including cumulative effects;
- (e) should be made available for public or multiple use where it will not conflict with operational or safety requirements; and
- (f) where appropriate, should be made of, or finished with, materials that are visually and aesthetically compatible with minimise effects on the natural character and visual amenity of <sup>(37)</sup> the adjoining coast.

### Policy 33: Hard protection structures in coastal areas of outstanding value

Hard protection structures located within the coastal management area – Outstanding Value (identified in Schedule 2) must not have an adverse effect on the values and characteristics identified in Schedule 2 that contribute to an area having outstanding value, in accordance with Policy 8.

COASTAL PLAN FOR TARANAKI

Policies

### Policy 34: Appropriateness of hard protection structures

Hard protection structures are discouraged and the use of alternatives promoted, whilst recognising that hard protection structures may be the only practical means to protect existing nationally and regionally important infrastructure. <sup>(47)</sup>

Appropriateness of hard protection structures must be assessed by the provision of evidence that demonstrates:

- (a) an adequate consideration of alternative methods to hard protection structures including non-intervention, natural defences in accordance with Policy 21, 'soft' protection options such as beach re-nourishment and planting, and the relocation or removal of existing development or structures at risk;
- (b) the levels of risk and any likely increase in disaster or risk potential over at least a 100 year time frame;
- (c) the national and regional importance of existing infrastructure, use or value at threat;
- (d) the costs and benefits to people and the community;
- that hard protection structures to protect private assets are not located on public land unless there is a significant public or environmental benefit from doing so;
- (f) the <u>structure hasworks have</u> been designed by a suitably qualified and experienced professional; and
- (g) the degree and significance of actual or potential adverse effects on the environment including consideration of:
  - (i) cumulative effects;
  - (ii) the sensitivity of the environment; and
  - (iii) the efficacy of measures to avoid, remedy or mitigate such effects.

### Policy 35: Temporary hard protection structures

Temporary hard protection structures with a duration of less than five years may be allowed provided that:

- (a) the protection is temporary in order to provide time to prepare and implement a plan to remove or reduce coastal hazard risk through approaches that do not involve a further hard protection structure;
- (b) the proposed structure is removable; and

COASTAL PLAN FOR TARANAKI

and the second second

(c) no permanent any adverse effects on the environment will result resulting from the placement, use and removal of the structure, will be less than minor and transitional. <sup>(60)</sup>

### Policy 36: Maintenance<del>, repair, replacement and</del> minor alteration <u>or minor</u> <u>extension</u> of existing structures

Maintenance, repair, replacement and minor alteration or minor extension of existing lawful structures and reclamations will be allowed in order to:

- (a) <u>in order to:</u> (43)
  - (i) enable compliance with applicable standards and codes;
  - (ii) ensure structural integrity;
  - (iii) maintain or improve efficiency; or
  - (iv) address health and safety or navigational safety issues; and
- (b) where it does not increase the scale or intensity of the adverse effects of the activity or structure; and

subject to the appropriate <u>avoidance, remediation or mitigation</u>management of adverse effects. <sup>(43)</sup>

### Policy 37: Major alteration or extension of existing structures

Major alteration or extension of existing lawful structures will be allowed in locations where the activity will not have significant adverse effects on other <u>lawfully established</u> <u>structures or</u><sup>(43)</sup> uses and values and must:

- (a) result in greater, more efficient, or multiple use of the structure for marine activities; or
- (b) reduce the need for a new structure elsewhere.

### Policy 38: Removal of coastal structures

Decommissioning and removal of any new structure will must <sup>(58)</sup> be considered planned for <sup>(32)</sup> as part of the initial design and installation and removal will generally be required.

Structures will be removed from the coastal marine area at the expiry of their authorisations or at the end of their useful lives, unless When assessing the appropriateness of allowing a structure, a part of a structure, or material associated with a structure to be left in situ or elsewhere in the coastal marine area, at least one of the following must apply-one or more of the following applies: <sup>(37)</sup>

- (a) removal of the structure would cause greater adverse effects on the environment than leaving it in place;
- (b) the structure is an integral part of an historic heritage site or landscape; or
- (c) <u>the structure, or part of the structure, is permanent <sup>(32)</sup> or has reuse value that is</u> <u>considered appropriate in accordance with Policy 5;</u>
- (d) the removal of the structure is technically unfeasible; or
- (e) the removal of the structure poses unreasonable risk on human health and safety. <sup>(25) (37)</sup>

### **Policy 39: Occupation**

Structures and activities occupying space within the common marine and coastal area should be established and operated in a manner that does not unreasonably restrict or prevent other users of the coastal marine area.

Occupation should be avoided in areas where it will have significant adverse effects on public use.

### 5.2.3 Disturbance, deposition and extraction

# Policy 40: Disturbance, deposition <u>orand</u> extraction in marine areas with legal protection

Disturbance of, or deposition on, the foreshore or seabed or the extraction of natural material must not occur in <u>areas managed or held under other Acts for statutory</u> protection (including <sup>(41)</sup> Parininihi Marine Reserve, Ngā Motu/Sugar Loaf Islands Marine Protected Area and Tapuae Marine Reserve identified in Schedule 1) apart from that associated with:

- (a) recreational activities including boating and anchoring;
- (b) scientific or educational study or research; and
- (c) the placement and maintenance of boundary marker buoys.

# Policy 41: Disturbance, deposition or extraction activities that provide public or environmental benefit

<u>Allow d</u>Disturbance, deposition or extraction that is necessary to protect, or maintain the safe and efficient operation of nationally and regionally important infrastructure or provide for public or environmental benefit, including protecting or maintaining the safe and efficient operation of regionally important infrastructure, <sup>(26)</sup> will be allowed, subject

to appropriate <u>avoidance, remediation or mitigation</u>management <sup>(43)</sup> of adverse effects, including:

- (a) maintaining existing navigation channels and access to structures, including maintaining safe navigational depth within Port Taranaki;
- (b) clearing, cutting or realigning stream or river mouths for flood or erosion control purposes;
- (c) restoring, enhancing or protecting natural or historic heritage values;
- (d) deposition of material, including dredging spoil, for beach replenishment;
- (e) clearing the outlet of any lawful stormwater outfall or pipe;
- (f) removal or control of harmful aquatic organisms, pest plants or other exotic plants;
- (g) operating, maintaining, repairing, <u>altering or extending</u> or upgrading <sup>(26)</sup> lawful structures or infrastructure;
- (h) removing hazards to navigation or public health and safety, or installing navigational aids;
- (i) recreational activities, scientific or educational study, or research; and
- (j) small scale extraction that results in a less than minor level of disturbance.

### Policy 42: Disturbance of the foreshore or seabed

Activities that cause disturbance of the foreshore or seabed must:

- (a) be managed with regard to the sensitivity of the site specific values present;
- (b) avoid significant adverse effects caused by the release of contaminants;
- (c) avoid, remedy or mitigate other adverse effects; and
- (d) ensure that the foreshore or seabed is, as far as practicable, reinstated in a manner that is consistent with the natural character and visual amenity of the area.

### Policy 43: Port dredging

Maintenance and capital dredging activities for Port Taranaki, including spoil disposal, must be managed in order that:

 (a) uncontaminated sand is deposited in inshore areas in a manner that mitigates the effects of Port Taranaki facilities on natural littoral sediment processes;

and the trans and the

- (b) fine particle sediment (silt) and any contaminated sediment is deposited in appropriate offshore spoil disposal areas locations; (43)
- best practicable methods and procedures for dredging and depositing (c) contaminated sediments, or dredging in the zone of natural oil seeps, are used so that sediment or contaminant mobilisation and dispersal is minimised as far as practicable; and
- adverse environmental effects are avoided, remedied or mitigated. (d)

### Policy 44: Extraction or deposition of material

COASTAL PLAN FOR TARANAKI

Extraction of sand, shingle, shell and other natural material from the foreshore or seabed, or deposition of material on the foreshore or seabed, not provided for by Policies <del>39,</del> 40, 41 and 42 43 should must: (43)

- (a) be undertaken in an appropriate manner and location by having regard to the values and sensitivity of the environment potentially affected and the degree and significance of effects;
- (b) generally not occur in coastal management areas – Outstanding Value, Estuaries Unmodified and Estuaries Modified:

#### not occur close to moderate or high relief offshore reefs; <sup>(9)</sup> (ba)

- have regard to the surface area and volumes of material to be extracted or (c) deposited over the duration of the activity, composition of the material and method of extraction or deposition, and the resulting effects on water quality, sediment quality and ecology;
- (d) where applicable, have regard to the volumes of material to be extracted over the duration of the activity and where appropriate:
  - the natural rate of sediment being deposited over sediment lost from the (i) area where extraction is proposed; and
  - the interaction of sediment within the extraction site with the nearshore (ii) littoral system;
- (e) use methods and engineering controls to minimise adverse effects on the form of the foreshore or seabed, and benthic communities adjacent to the area of extraction or deposition;
- (f) where applicable and appropriate, ensure that the deposited material is of a similar size, sorting and parent material as the receiving sediments; and

(q) not be for the purpose of disposing spoil from land-based activities unless significant environmental benefit can be demonstrated.

### 5.2.4 Reclamation and drainage

### Policy 45: Appropriateness of reclamation or drainage

Consider rReclamation or drainage of land in the coastal marine area will not be allowed unlessonly in circumstances where: (26) (43)

- land outside the coastal marine area is not available for the proposed activity; (a)
- the activity which requires reclamation or drainage can only occur there is a (b) functional need or operational need for the activity to be located <sup>(43)</sup> in or adjacent to the coastal marine area;
- there are no practicable alternative methods of providing for the activity; and (c)
- (d) the activity provides significant public benefit with particular regard to the extent to which the reclamation or drainage and intended purpose would provide for the efficient operation of nationally and regionally important infrastructure including, but not limited to, ports, airports, coastal roads, pipelines, electricity transmission, railways, marinas and electricity generation.

### Policy 46: Design of reclamation

Subject to Policy 45, the design and form of any reclamation of land in the coastal marine area must:

- (a) take into account the potential effects of climate change, including sea level rise, over 100 years;
- as far as reasonably practicable, provide public access to and maintain (b) connectivity along the coastal marine area at high tide, unless a restriction on public access is appropriate in accordance with Policy 17(c); and
- be undertaken in an appropriate manner and location by having regard to the (c) values and sensitivity of the environment potentially affected and the degree and significance of effects.

and the second 34

# 5.2.5 Taking, use, damming and diversion of coastal water, or taking or use of heat or energy from coastal water

# Policy 47: Taking and use of coastal water or taking of heat or energy from coastal water

Allow the Ftaking and use of coastal water and any taking of heat or energy from coastal water will be allowed provided subject to it is not being taken in a quantity or at a rate and in a manner that avoids, remedies or mitigates that would cause adverse environmental effects. <sup>(33)</sup>

### Policy 48: Damming or diversion of coastal water

Damming or diversion of coastal water should not cause adverse environmental effects.

### 5.2.6 Noise

### Policy 49: Noise and vibration

Noise and vibration from activities undertaken in the coastal marine area, including underwater activities, will be managed to minimise avoid, remedy or mitigate <sup>(43)(60)</sup> adverse environmental effects.

COASTAL PLAN FOR TARANAKI

35

Policies

COASTAL PLAN FOR TARANAKI 36 Policies

## 6 Methods of implementation

This section contains the methods, in addition to the rules contained in section 8 that will be used to implement the policies of the Plan. Unless the context indicates otherwise, the methods of implementation apply to the coastal environment.

## 6.1 General

- 1. Provide **advice and information**, including guidelines to coastal users, consent holders and the public:
  - a) to generally promote awareness of the need for the protection of the natural character of the coastal environment and the importance and values of coastal areas of outstanding value and other coastal areas of value;
  - aa) to promote awareness of the need to consult with any persons likely to be affected by coastal activities, including tangata whenua if their interests are affected, prior to lodging any resource consent application;<sup>(41)</sup>
  - ab) to promote awareness of the natural, cultural, historic, and amenity attributes and values of the coastal environment, including the cultural significance and importance of the coastal and marine environments to Māori and iwi/hapū;<sup>(41)</sup> (49)
  - b) to encourage the adoption of practices that avoid or mitigate adverse effects on the coastal environment;
  - c) to encourage the use of industry recognised guidelines or codes of practice that avoid or mitigate adverse effects on the coastal environment;
  - d) to encourage appropriate coastal use, development and protection practices to maintain or enhance coastal values, including public use and enjoyment;
  - e) on siting, design, installation, operation and maintenance systems;
  - f) on procedures to avoid or mitigate adverse effects on the coastal environment; and
  - g) on responsibilities and processes under other legislation, for example, *Fisheries* Act 1996, *Biosecurity Act* 1993, *Reserves Act* 1977, and *Heritage New Zealand Pouhere Taonga Act* 2014, the Marine Mammal Protection Act 1978, Wildlife Act

### <u>1953 and Exclusive Economic Zone and Continental Shelf (Environmental Effects)</u> <u>Act 2012</u>. <sup>(43)</sup>

- Consider the use of other economic instruments such as financial contributions, environmental enhancement grant funding and rates relief to maintain or enhance coastal values, including biodiversity values, historical and cultural values, public use and enjoyment, surf breaks <u>(including the Significant Surfing Area)</u>, <sup>(49)</sup> and natural hazard management.
- Consider undertaking works and services to maintain or enhance coastal values, including biodiversity values, historical and cultural values, recreational use and enjoyment, surf breaks <u>(including the Significant Surfing Area)</u>, <sup>(49)</sup> and natural hazard management.
- 4. Maintain a **state of the environment monitoring** programme to monitor the state, trends and pressures relating to the coastal environment and where possible, make this available in easily accessible electronic forms.
- 5. **Gather or collate information** on the resources and values of the coastal environment of Taranaki.
- 5A Develop and implement **spatial planning** to achieve integrated management of the coastal environment, including the identification of sites and places with significant values, and, where appropriate, make this publicly available. <sup>(28) (55) (56) (61)</sup>
- 6. Develop and implement a monitoring, review and reporting programme to assess the **effectiveness and efficiency of the Plan**, including whether the objectives have been achieved.
- 7. Support, as and when appropriate, **research and investigation** into coastal management.

## 6.2 Management of the coastal environment

- 8. **Implement Plan** objectives, policies and methods of implementation that recognise different coastal processes, values, and uses, and which allow, regulate or prohibit activities in the following coastal management areas:
  - a) Outstanding Value
  - b) Estuaries Unmodified

c) Estuaries Modified

d) Open Coast

- e) Port.
- 8A **Implement Plan** objectives, policies and methods of implementation that allow, regulate or prohibit activities in locations, areas or places with significant values in a manner that avoids, remedies or mitigates adverse effects on:
  - a) infrastructure of regional importance:
  - b) natural character and natural features and landscapes;
  - c) <u>indigenous biodiversity;</u>
  - d) historic heritage, including sites of significance to Māori; and
  - e) <u>amenity values, including surf breaks.</u> (43)
- <u>8B</u> **Review** and, if necessary, **amend** the *Regional Policy Statement for Taranaki* to <u>set out criteria for assessing the significance of natural character, natural features</u> <u>and landscapes and indigenous biodiversity.</u> <sup>(29) (43)</sup>
- 9. **Advocate** to and liaise with territorial authorities to promote alignment and consistency, where appropriate, between the Plan and district plans.
- 10. **Advocate** to relevant sector and industry groups, territorial authorities, and government departments and agencies for the adoption of policies, strategies or programmes to assist in the implementation of the objectives, policies and methods of the Plan.
- 11. Consider in accordance with section 33 of the RMA the **transfer of functions** that other agencies could carry out more efficiently, effectively and appropriately.

## 6.3 Use and development of resources

12. Implement Plan objectives, policies and methods of implementation that **recognise** and provide for appropriate use and development in the coastal environment.

## 6.4 Natural heritage

13. **Participate** as appropriate, in central government planning for a network of marine protected areas around New Zealand.

- 14. **Advocate** when appropriate, to relevant agencies, <u>to protect significant indigenous</u> <u>biodiversity</u>, <u>including</u> <sup>(29)</sup> the establishment of marine protected areas <u>andincluding</u> marine reserves to preserve the natural character of the coastal environment.
- 15. Assist, when appropriate, with the **integrated management** of marine protected areas.
- 16. Maintain and update GIS **databases** of all known coastal sites with regionally significant values that identify their values, including the presence of any threatened or regionally distinctive species and sites of high cultural, spiritual and historical significance.
- 17. Prepare **biodiversity plans** for coastal sites with regionally significant indigenous biodiversity values and work with landowners, tangata whenua and care groups to implement these plans.
- Provide environmental enhancement grants and general advice to support the active protection of biodiversity in Taranaki, including coastal habitats for threatened or regionally distinctive native flora and fauna.
- Promote active restoration of sand dunes and coastal herb fields, wetlands and forests through working with landowners and <u>tangata whenua</u> <sup>(60)</sup> and providing advice and funding for planting, weed and pest control and other related matters.
- 20. Encourage **legal protection** of sand dunes and coastal herb fields, wetlands and forests with significant indigenous biodiversity values.

## 6.5 Historic <u>and cultural</u> <sup>(61)</sup> heritage

- 21. Advocate to:
  - a) Heritage New Zealand, New Zealand Archaeological Association, Department of Conservation, local territorial authorities, and iwi to maintain and regularly update databases and records of historic heritage; and
  - b) relevant agencies the use of other legislation (such as the *Conservation Act* 1987, *National Parks Act* 1980, *Reserves Act* 1977, *Queen Elizabeth II National Trust Act* 1977 and the *Heritage New Zealand Pouhere Taonga Act* 2014), for the purpose of identifying and protecting the region's historic heritage values.
- 22. Actively support, as and when appropriate, **surveys**, **research and investigation** into identifying historic heritage in the region.

- 23. Protect, through both the Plan and **resource consent processes**, spiritual and cultural values, traditional uses and practices, and economic well-being of tangata whenua.
- 24. **Support and assist** iwi as appropriate, with their to identify sites and places of special cultural and traditional value associated with the coastal environment, including the <sup>(41)</sup> identification of wāhi tapu, wāhi taonga <sup>(42)</sup> and other taonga through the development of electronic wāhi tapu inventories, registers or 'silent files'.
- 25. Consider iwi involvement or partnerships in Taranaki Regional Council resource investigations and projects, including developing iwi and Council databases and records that identify sites and places of special cultural and traditional value <sup>(41)</sup> associated with the coastal environment.
- 26. Provide **technical assistance and advice** in preparing iwi planning documents and consider financial or other support for preparing such documents.
- 27. Provide advice and information to generally **promote awareness** of wāhi tapu<u>, wāhi</u> taonga <sup>(42)</sup> and other taonga and the importance and values of such sites and values.
- 28. Through both the Plan and resource consent processes, have regard to statutory acknowledgements, take into account any relevant planning document recognised by an iwi authority and lodged with the Council, and recognise and provide for foreshore and seabed reserve management plans in preparing regional policies and plans.
- 29. Protect **sensitive information** about the location and nature of wāhi tapu in the consent and hearing process through public exclusion and restrictions on the release of this information.
- 30. Work with iwi authorities to develop memoranda of understanding that establish and maintain an effective working relationship between the Taranaki Regional Council and iwi.
- 31. Provide opportunities for **tangata whenua to be represented** on the Taranaki Regional Council's Policy and Planning Committee, the Consents and Regulatory Committee and other committees arising out of Treaty of Waitangi settlements.

## 6.6 Public use and enjoyment

- As appropriate, require new or renewed resource consents for the use or development of the coastal marine area to include a condition addressing public access.
- 33. **Advocate** to territorial authorities the establishment of public access to and along the coast, through esplanade reserves, esplanade strips or access strips following subdivision, or through other means, as appropriate.
- Investigate Eestablishing a working group that includes relevant agencies, landowners, iwi and interest groups to protect and enhance the recreational values of the Significant Surfing Area as described in Schedule 7B. <sup>(50)</sup>
- 35. **Promote** the enhancement of public access to and along the coast through agreements or covenants with landowners under the *Walking Access Act 2008*, the *Reserves Act 1977*, *the Queen Elizabeth the Second National Trust Act 1977*, <sup>(42)</sup> or through the voluntary creation of esplanade strips under the RMA.
- 36. Provide **information and technical assistance** to persons and communities wishing to carry out activities to enhance public access to and along the coastal environment.

## 6.7 Coastal hazards and public health and safety

- 37. Develop and maintain **hazard information**, including coastal hazards, in partnership with territorial authorities.
- 38. Provide advice and information to resource users and the public on:
  - a) natural coastal processes and hazards;
  - b) the possibility of sea level rise; and
  - c) ways in which individuals and communities can prepare or make adjustments to reduce their susceptibility to natural coastal hazard events.
- 39. Encourage and support moves by territorial authorities to **restrict vehicle access** in coastal areas where the safety of other beach users is threatened by inappropriate use of vehicles on beaches.

- 40. Set speed and **navigation safety** controls under the *Navigation Bylaws for Port Taranaki and its Approaches 2009*, and any subsequent bylaws, to promote the safety of all users of the coastal marine area within the gazetted harbour limits of Port Taranaki.
- 41. Apply **height restrictions** to give effect to New Plymouth Airport flight path protection surfaces in Section 8.6.1 and Appendix 3 of this Plan. In particular:
  - a) controlled activities for placement of structures will not breach the airport flight path protection surfaces; and
  - b) no application to carry out a discretionary activity will be granted if that activity involves a structure that would breach the airport flight path protection surfaces.
- 42. **Notify** Maritime New Zealand and the Hydrographic Office of the Royal New Zealand Navy-Land Information New Zealand when a coastal permit is granted for a new structure or other harbour work and when that structure or work is completed.

## 6.8 Coastal water and air quality

- 43. **Promote** industrial, domestic, and agricultural discharge and treatment systems, siting, design, installation, operation and maintenance procedures to avoid or mitigate adverse effects on coastal water or air quality.
- 44. Provide technical advice and information on:
  - a) discharge and treatment system design and their efficient application;
  - b) urban development activities and the development and re-contouring of land; and
  - c) sustainable land management practices that avoid or reduce contamination of coastal water.
- 45. Undertake **compliance monitoring** of authorised industrial, domestic, and agricultural discharges to water and air in the coastal marine area.
- 46. Through the **Taranaki Riparian Management Programme**, support rural landowners to reduce diffuse source discharges of contaminants to water by:
  - a) preparing riparian plans;
  - b) providing native plants for riparian management purposes at the lowest possible cost; and
  - c) providing ongoing advice and support to plan holders.

- 47. Notify the Medical Officer of Health for Taranaki and the relevant territorial authority if water quality shows that coastal water is unfit for contact recreation or gathering of shellfish for human consumption. <u>The Taranaki Regional Council will</u> also conduct an investigation to determine the cause of the poor water quality if it is practicable. <sup>(48)</sup>
- 48. Advocate or encourage, as appropriate:
  - a) the provision of facilities for the collection of litter and on-board waste by operators of launching, mooring and berthing facilities;
  - b) the provision of areas on dry land, by operators of launching, mooring and berthing facilities, for the maintenance and cleaning of vessels so that waste does not escape into coastal water;
  - c) the undertaking of activities by ship operators and owners of offshore installation in a manner that will avoid or mitigate the effects of discharges of contaminants to water or air the coastal marine area;
  - d) the following of Ministry of Primary Industries' border protection guidelines on the exchange of ballast water to avoid the release of harmful marine organisms into New Zealand waters by ship operators; and
  - e) the uptake of the *Australia and New Zealand Anti-fouling and In-water Cleaning Guidelines 2013* on the in-water cleaning and anti-fouling of vessels and moveable structures to avoid the release of harmful marine organisms into New Zealand waters.

# 6.9 Coastal structures and occupation, disturbance, and reclamation

- Prepare and implement the Waitara and Lower Waiwhakaiho flood protection schemes, works and activities within the coastal environment to minimise the risk of flooding.
- 50. Maintain the **Regional Marine Oil Spill Response Plan** under the *Maritime Transport Act 1994* and provide adequate resources and training for emergency responders to ensure an effective response to an oil spill in the coastal marine area.

COASTAL PLAN FOR TARANAKI


40

Methods of implementation

## 6.10 Noise

- 51. **Consideration** of the general standards in this Plan, and of *New Zealand Standards* NZS 6802:2008 *Acoustics - Environmental noise* and NZS 6803: 1999 *Acoustics – Construction Noise* when:
  - a) considering applications for coastal permits; or
  - b) determining whether noise levels are excessive in breach <sup>(43)</sup> for the purpose of enforcement action under Part 126 of the RMA.





# 7 Reader's guide to the rules

This section provides a reader's guide explaining how the rules (in section 8) are formatted and arranged in the Plan, including an explanation to assist in rule interpretation and application.

## 7.1 Arrangement of rules

The regional rules are broadly grouped into five categories that reflect the use of the coastal marine area. The five categories are:

- Discharges to the coastal marine area
- Coastal structures and occupation of space in the coastal marine area
- Disturbance, deposition and extraction
- Reclamation or drainage
- Taking or use of water, heat or energy.

## 7.2 How the rules table are formatted

The rules in the Plan are arranged in tables. Each table has seven columns headed:

- Activity
- Rule
- Coastal management area
- Classification
- Standards/terms/conditions
- Matters of cControl/discretionnotification (32) (61)
- Policy reference.

The table below provides an explanation of the matters covered in the columns of a rules table.

Definitions for many of the terms used in the rules are provided at the back of the Plan.

Note: The rules within this Plan do not address activities that are regulated by the *Resource Management (Marine Pollution) Regulations 1998* (Appendix 5).



## 7.3 Guide to the rules table

Activity	Rule	Coastal management area	Classification	Standards/terms/conditions	Matters of c <u>C</u> ontrol/ <u>discretion</u> notification <sup>(32)</sup> (61)	Policy reference
This column specifies the activity or activities covered by the rule. It also includes associated activities that are incidental to the main activity as well as activities excluded by the gateway.	This column contains the rule number, for reference purposes.	This column identifies which coastal management area(s) the rule applies to.	This column contains the classification of the activity – i.e. permitted, controlled, <u>restricted</u> <u>discretionary</u> , (32) discretionary, non-complying or prohibited.	This column contains conditions, standards and terms for permitted activities, and controlled activities. The conditions, standards and terms are ongoing requirements that must be met for as long as the activity is undertaken. Failure to comply with these conditions, standards and terms is a breach of the rule. Note <u>all</u> conditions, standards and terms in this column must be met to comply with the rule.	<ul> <li>This column is relevant to controlled and restricted discretionary activities only.</li> <li>For controlled activities, this column contains the matters over which the Taranaki Regional Council has reserved its control.</li> <li>For restricted discretionary activities, this column contains the matters over which the Taranaki Regional Council has reserved its discretion. <sup>(32)</sup></li> <li>If the column is blank, one of three situations applies: <ul> <li>a) the activity is a permitted activity, and by definition no control or discretion can be reserved;</li> </ul> </li> <li>b) the activity is a prohibited activity, and by definition no control or discretion can be reserved; or</li> <li>c) the activity is a discretionary or non-complying activity over which the Taranaki Regional Council has retained full discretion, which will be exercised in accordance with the objectives and policies of the Plan and the matters to be considered in section 104 of the Act.</li> <li>This column also includes any statements about notification. If the column is 'silent' on notification, the default provisions of the RMA apply in terms of whether notification is, or is not, required.</li> </ul>	This column provides a cross- reference to the key policies in Section 5 of the Plan that the rule implements. All general policies plus the relevant activity specific policies will be considered by the Council when deciding on a resource consent application and the conditions that may be placed on the consent if granted.

### Note:

- 1. If an activity is covered by more than one rule, then the rule that applies is the rule that is more specific for the relevant activity, area or resource, rather than the more general rule.
- 2. Permission may also be required from the relevant territorial council.
- 3. Notes and cross-references are included for information purposes only and do not form part of the rules. Nor should they be considered a complete list.
- Note the default provisions of the RMA apply in terms of whether notification is, or is not, required in relation to any resource consent application. (32) (61)

## 7.4 Guide for consent applicants

The steps below set out how to find out whether or not an activity is regulated by the Plan, and if so, whether a resource consent is needed from the Taranaki Regional Council. The rules referred to can be found in section 8 of the Plan on pages 48 to 88.

The Taranaki Regional Council encourages early engagement with iwi prior to lodging a consent application. Early engagement can contribute to the effective and efficient processing of consents, reduce delays and encourage good will between parties.

Step One: Determine whether the activity involves:

- discharges to the coastal marine area (rules 1–17)
- coastal structures and occupation of space in the coastal marine area (rules 18–50)
- disturbance, deposition and extraction (rules 51–61)
- reclamation or drainage (refer to rules 62–64)
- taking or use of water, heat or energy (rules 65-66).

**Step Two:** If so, further determine where the activity occurs. The activity will be located within one or more of the five coastal management areas mapped in Schedule 1. Rules only apply to the coastal management areas listed.

**Step Three:** Having identified the relevant rule(s) based upon activity and location, refer to the classification of the activity under that rule. (Note: if the 'activity' is made up of several parts, several rules and classifications may apply):

- if it is permitted, the activity can be carried out without obtaining a resource consent, provided the permitted activity standards are met
- if it is controlled, a resource consent is needed and the Taranaki Regional Council will grant the consent if the controlled activity standards and terms are met
- if it is restricted discretionary, a resource consent is needed, and the Council will decide whether or not to grant the consent. However, in deciding whether or not to grant the consent, the Council's exercising of discretion is restricted to the list of matters specified in the 'discretion/notification' column of the rule

if it is discretionary, a resource consent is needed, and the Council will decide whether or not to grant the consent having regard to the relevant matters in section 104 of the RMA

- if it is non-complying, a resource consent is needed. The Council cannot grant a consent unless the effects of the activity are minor or the activity will not be contrary to the objectives and policies of the Plan. Even if this test is satisfied, the Council retains discretion to grant or refuse a consent for the activity, having regard to the relevant matters in section 104 of the RMA
- if it is prohibited, the activity cannot proceed, and no resource consent can be applied for.

Figure 5 on the following page shows a simplified version of how the activity classifications work. Neither this diagram nor this discussion can be treated as a substitute for the provisions of the RMA.

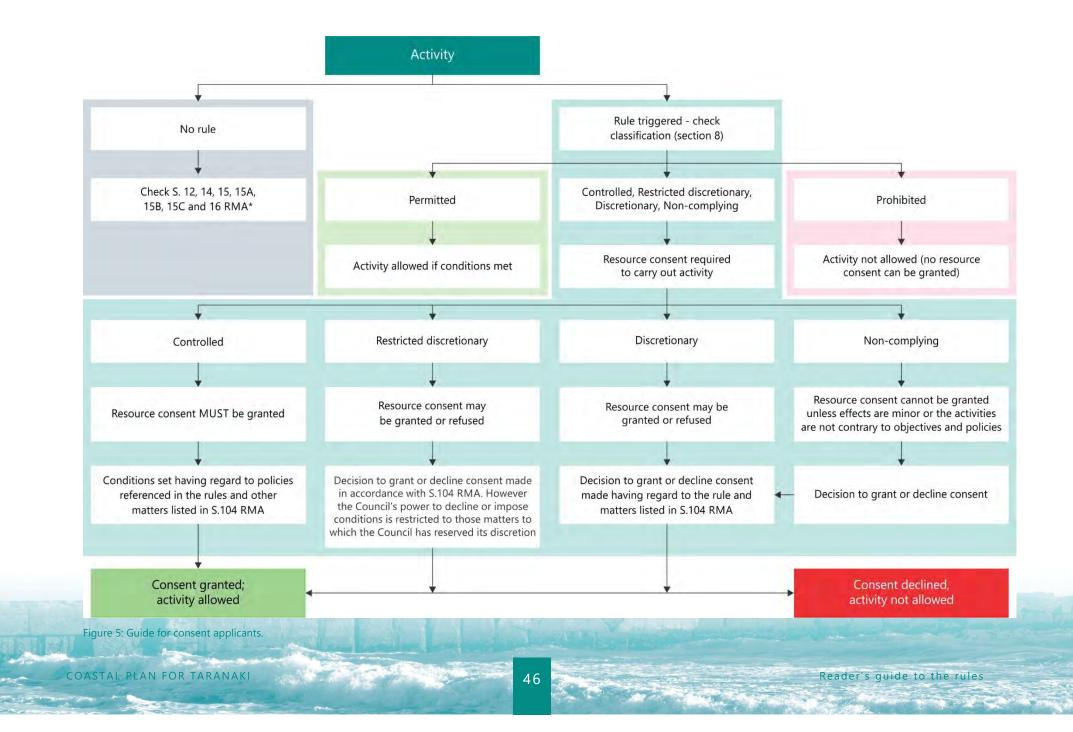
Step Four: If any part or parts of the activity require a resource consent:

- check the policies referenced in the Rule Tables to find out which effects are of concern; and
- prepare a document that describes the assessment of effects on the environment; and
- make your resource consent application(s) to the Taranaki Regional Council, and include the assessment of effects on the environment and any other information required.

You are encouraged to consult with any persons likely to be affected by your activity, including tangata whenua if their interests are affected, prior to lodging your resource consent application.

**Step Five**: If in doubt, particularly regarding the information requirements of Step Four above, or the classification of your activity, telephone the Consents Section of the Taranaki Regional Council on (06) 765 7127.

Reader's guide to the rules







# 8 Regional rules

## This section sets out the rules for the Plan.

### Index to rules

The table below provides an index of activities covered in the rules – including reference to the relevant rule number and hyperlink to the rule.

Activity		Rule number and hyperlink
Discharges	Water and sStormwater discharges (33)	<u>1A - 3</u>
	Petroleum dispersant use (54)	4
	Discharges of uUntreated human sewage discharges	<u>5</u>
	Wastewater treatment plant discharges	<u>6 - 8</u>
	Sampling and Celeaning biofouling (16)	<u>9 - 10</u>
	Abrasive blasting discharges	<u>11</u>
	Seismic surveying and Bbathymetric testinganalysis (40) (41) (42) (43) (44) (51)	<u>12</u>
	Seismic surveying (40) (41) (42) (43) (44) (51)	<u>12A</u>
	Other discharges to water or land not provided for in Rules $\frac{19}{2} - 12\underline{A}$	<u>13 - 14</u>
	Discharges of contaminants from the sStorage or transfer of cargo materials within the Port Air Zone	<u>15 - 16</u>
	Other discharges to air not provided for in Rules 15 and 16	<u>17</u>
Structures and occupation	Placement or erection of a oOutfall structure placement	<u>18</u>
	Placement or erection of a mMooring structure placement	<u> 19 - 20</u>
	Placement or erection of a nNavigation aid erection or placement	<u>21</u>
	Placement or erection of a nNetwork utility structure erection or placement	<u>22</u>

COASTAL PLAN FOR TARANAKI

Activity	Rule number and hyperlink
Placement or erection of a Port launching, mooring or berthing structure erection or placementin the Port	<u>23</u>
Placement or erection of a sStructure used for whitebaiting	<u>24</u>
Placement or erection of a hHard protection structure erection or placement	<u>25</u>
Drilling or a geotechnical bore hole (32)	<u>25A</u>
Drilling of an eExploration or appraisal well_drilling	<u>26 - 28</u>
Placement or erection of a pPetroleum production installation erection or placement	<u>29 - 30</u>
Temporary military training <u>activities</u> (33)	<u>31 - 32</u>
Other <u>drilling</u> _structure <u>placement</u> erection, <u>or placement</u> not provided for in Rules 18 32	3 to <u>33 - 34</u>
Structure maintenance, repair or minor alteration or minor extension (32) (43)	<u>35</u>
Hard protection structure repair, alteration, extension or removal and replacement. <sup>(32)</sup> <sup>(59)</sup>	) (43) <del>36</del>
Maintenance, alteration or extension of a nNetwork utility structure repair, alteration or extension	₩ <u>37</u>
Structure removal and replacement (21) (43)	<u>38</u>
Port wharves or breakwaters and attached structure, maintenance, repair or alteration	n <sup>(32)</sup> <del>39 40</del>
Maintenance, alteration or extension of Port Structures. <sup>(32)</sup>	<u>40 - 41</u>
Port launching mooring or berthing structure repair, alteration or extension. <sup>(32)</sup>	<u>41</u>
Other structure <u>maintenance, repair</u> , alteration, <u>or</u> extension or removal and replacem not provided for in Rules $35 - 41$ <sup>(32)</sup>	<del>ient</del> <u>42 - 43</u>
Removal and demolition of a sStructure removal or demolition	<u>44 - 46</u>
Community, recreational or sporting activity	<u>47</u>

Activity		Rule number and hyperlink
	Continued occupation	<u>48 - 49</u>
	Other occupation that is not provided for in Rules 47 to 49	<u>50</u>
Disturbance, deposition and extraction	Clearance of outfalls, culverts and intake structures	<u>51</u>
	Collection of benthic grab samples	<u>52</u>
	Minor disturbance and removal	<u>53</u>
	Burial of dead animals	<u>54</u>
	Dredging and spoil disposal	<u>55 - 56</u>
	Beach replenishment	<u>57</u>
	Introduction or planting of exotic plants	<u>58 - 59</u>
	Other disturbance, damage, destruction, removal or deposition that is not provided for in Rules $51\ -\ 59$	<u>60 - 61</u>
Reclamation or drainage	Reclamation or drainage for eErosion control or flood control involving reclamation and draining within areas of outstanding coastal value and unmodified estuaries	<u>62</u>
	Other reclamation or drainage that is not provided for in Rule 62	<u>63 - 64</u>
Taking or use	Taking or use of coastal water, heat or energy	<u>65 - 66</u>



## 8.1 Discharges

## Temporary water discharges (33)

Activity	<u>Rule</u>	<u>Coastal</u> <u>management area</u>	<u>Classification</u>	Standards/terms/conditions	Matters of control/discretion	Policy reference
Temporary discharge of water and minor contaminants on the foreshore, seabed or into waters of the coastal marine area and any associated disturbance of the foreshore or seabed. Note: If the activity does not come within or meet the standards, terms and conditions in this Rule refer to Rule 2 or Rule 3 depending on the coastal management area involved.	<u>1A</u>	Outstanding Value Estuaries Unmodified Estuaries Modified Open Coast Port	<u>Permitted</u>	<ul> <li>(a) <u>The activity does not cause any scouring or erosion beyond the point of discharge:</u></li> <li>(b) <u>after reasonable mixing, the activity does not cause:</u> <ul> <li>(i) <u>any conspicuous oil or grease films, scums or foams, or floatable or suspended materials:</u></li> <li>(ii) <u>any conspicuous change of colour or visual clarity:</u></li> <li>(iii) <u>any emission of objectionable odour:</u></li> <li>(iv) <u>any significant change to salinity:</u></li> <li>(v) <u>any change in the temperature of the receiving environment by more than 3°C: or</u></li> <li>(vi) <u>any significant change the turbidity:</u></li> </ul> </li> <li>(c) <u>the activity does not have an adverse effect on significant indigenous biodiversity!</u></li> <li>(d) <u>the activity does not have a significant adverse effect on the values associated with taonga species identified in Schedule 4C ITaonga species!</u></li> <li>(e) <u>the activity does not have a significant adverse effect on aquatic life; and</u></li> <li>(f) <u>the activity does not have a significant adverse effect on aquatic life; and</u></li> </ul>		



### Stormwater discharges

Activity	Rule	Coastal management area	Classification	Standards/terms/conditions	Matters of <u>c</u> Control/ <u>discretion</u> notification <sup>(32) (61)</sup>	Policy reference
<ul> <li>StormwaterDdischarge of stormwater into water or onto land in the coastal marine area that either:</li> <li>(a) does not convey stormwater from any industrial or trade premises, or</li> <li>(b) conveys stormwater from industrial or trade premises that: <ul> <li>(i) cover a total area of 2 ha or less; and</li> <li>(ii) do not use or store hazardous substances in quantities or of a type that exceed any of the hazardous property threshold values identified in Schedule BAA <sup>(63)</sup></li> </ul> </li> <li>and any associated disturbance of the foreshore or seabed.</li> <li>Note (1): Discharge of stormwater into a district council managed stormwater system is a discharge to land outside the CMA and an assessment for consent requirement should be made under the Freshwater Plan not this Rule.</li> <li>Note (2): If the activity does not come within or meet the standards, terms and conditions in this Rule refer to Rule 2 or Rule 3 depending on the coastal management area involved.</li> </ul>	1	Outstanding Value Estuaries Unmodified Dpen Coast	Permitted	<ul> <li>(a) The <u>activitydischarge</u> does not cause any scouring or erosion beyond the point of discharge;</li> <li>(b) the discharge does not contain wastewater;</li> <li>(c) the discharge does not contain stormwater from the Port;</li> <li>(d) the <u>activitydischarge</u> does not have an adverse effect on any <u>significant indigenous biodiversity</u>. threatened or at risk, or regionally distinctive species, or any rare and uncommon ecosystem type including those identified in Schedule 4A [Significant indigenous biodiversityspecies and ecosystems]; <sup>(29)</sup></li> <li>(e) the <u>activitydischarge</u> does not have an adverse effect on the values associated with historic heritage identified in Schedule 5A and B <sup>(50)</sup> [Historic heritage]:</li> <li>(ee) the activity does not have a significant adverse effect on the values associated with haonga species identified in Schedule 4C [Taonga species]; <sup>(61)</sup></li> <li>(f) after reasonable mixing, the activity does not cause: <ul> <li>(i) any conspicuous oil or grease films, scums or foams, or floatable or suspended materials;</li> <li>(ii) any emission of objectionable odour;</li> <li>the discharge does not result in the production of conspicuous oil or grease films or result in change in colour or visual clarity within the receiving environment after reasonable mixing;</li> <li>(g) the <u>activitydischarge</u> does not adversely affect the suitability of the receiving water for bathing after reasonable mixing;</li> <li>(h) the <u>activitydischarge</u> does not render marine organisms unsultable for human consumption within recognised mataitai reefs/resources; <sup>(40)</sup> <sup>(60)</sup></li> <li>(i) the <u>activity does not cause anyre are no</u> undesirable biological growths as a result of the discharge; and</li> </ul></li></ul>		
				million and a second		

COASTAL PLAN FOR TARANAKI

Activity	Rule	Coastal management area	Classification	Standards/terms/conditions     Matters of <u>c</u> Control/ <u>discretion</u> notification <sup>(32) (61)</sup>	Policy reference
				<ul> <li>(i) the <u>activity</u>discharge does not <u>changecause</u> the <u>natural</u> temperature <u>of the receiving environment</u> to be changed by more than three degrees<u>3</u><sup>*</sup>C at the time of discharge from normal seasonal water temperature fluctuations, after reasonable mixing.</li> </ul>	
Stormwater Delischarge of water or stormwater into water or onto land in the coastal marine area that does not come within or comply with Rule 1 and any associated disturbance of the foreshore or seabed that does not come within or comply with Rules 1A or 1. Note (1): Discharge of stormwater into a district council managed stormwater system is a discharge to land outside the CMA and an assessment for consent requirement should be made under the Freshwater Plan not this Rule. Note (2): Discharge of stormwater network into water or onto land in the CMA that does not comply with Rule 1 requires a coastal permit under either this Rule or Rule 3 depending on the coastal management area involved.	2	Open Coast Port	Discretionary		General Policies 1 to 21 and Activity-based policies 22, 27
Stormwater Delischarge of water stormwater into water or onto land in the coastal marine area that does not come within or comply with Rules 1A or 1, and any associated disturbance of the foreshore or seabed that does not come within or comply with Rules 1A or 1. Note (1): Discharge of stormwater into a district council managed stormwater system is a discharge to land outside the CMA and an assessment for consent requirement should be made under the Freshwater Plan not this Rule.	3	Outstanding Value Estuaries Unmodified Estuaries Modified	Non-complying		General Policies 1 to 21 and Activity-based Policies 22,27

onal

Activity	Rule	Coastal management area	Classification	Standards/terms/conditions	Matters of <u>cControl/discretionnotification (32) (61)</u>	Policy reference
Note (2): Discharge of stormwater from a district council managed stormwater network into water or onto land in the CMA that does not comply with Rule 1 requires a coastal permit under either this Rule or Rule 2 depending on the coastal management area involved.						



### Petroleum dispersant use (54)

Activity	Rule	Coastal management area	Classification	Standards/terms/conditions	Control/notification	Policy reference
Petroleum dispersant discharge into water or onto land in the coastal marine area in the event of a natural marine oil seep resulting from capital dredging. Note: Excludes dispersant use regulated by the Resource Management (Marine Pollution) Regulations 1998 (Appendix 5).	4	Port	Permitted	<ul> <li>(a) discharge is of a petroleum dispersant approved for use in marine oil spills by Maritime New Zealand;</li> <li>(b) dispersant is applied at the rates and by the methods recommended by the manufacturer; and</li> <li>(c) Taranaki Regional Council is informed of dispersant use within 24 hours by entering details of the activity at www.trc.govt.nz/informcouncil. <sup>(54)</sup></li> </ul>		

### Discharge of uUntreated human sewage discharges

Activity	Rule	Coastal management area	Classification	Standards/terms/conditions	Matters of c <u>C</u> ontrol/ <u>discretion</u> notification <sup>(32) (61)</sup>	Policy reference
Discharge of uUntreated human sewage discharge into water or onto land in the coastal marine area; excluding sewage discharges regulated by the <i>Resource Management (Marine Pollution) Regulations 1998</i> (Appendix 5). Note: this rule does not apply to discharges from ships.	5	Outstanding Value Estuaries Unmodified Estuaries Modified Open Coast Port	Prohibited			

### Wastewater treatment plant discharges

Activity	Rule	Coastal management area	Classification	Standards/terms/conditions	Matters of cControl/discretionnotification (32) (61)	Policy reference
Continuation of an existing <u>lawfully</u> <u>established</u> <sup>(40)</sup> wastewater discharge that contains treated human sewage, into water or onto land in the coastal marine area after its consent expires: excluding sewage discharges regulated by the <i>Resource Management (Marine Pollution) Regulations 1998</i> (Appendix 5). Note: At the time this Plan was drafted there were three existing lawfully authorised wastewater discharges containing treated human sewage, the New Plymouth discharge through the outfall at Waiwhakaiho, the Pätea discharge into the Pätea estuary and the Häwera treatment plant discharge to the coastal outfall near Häwera.	6	Estuaries Modified Open Coast	Discretionary			General Policies 1 to 21 And Activity-based Policies 22, 24, 26,
New wastewater discharge that contains treated-human sewage, into water or onto land in the coastal marine area; excluding sewage discharges regulated by the Resource Management (Marine Pollution) Regulations 1998 -(Appendix 5): (21) (40) (41) (58) Note: For a new wastewater discharge that does not contain human sewage refer to Rule 13.	7	<del>Open Coast</del>	<b>Discretionary</b>			General Policies 1 to 21 And Activity-based Policies 22, 25

COASTAL PLAN FOR TARANAKI

Activity	Rule	Coastal management area	Classification	Standards/terms/conditions	<u>Matters of c</u> Control/ <u>discretion</u> notification (32) (61)	Policy reference
New <u>discharge of</u> wastewater <u>discharge</u> that contains treated human sewage, into water or onto land in the coastal marine area; excluding sewage discharges regulated by the <i>Resource Management (Marine</i> <i>Pollution) Regulations 1998</i> (Appendix 5).	8	Outstanding Value Estuaries Unmodified Estuaries Modified <u>Open coast</u> <sup>(21) (40) (41)</sup> <sup>(58)</sup> Port	Prohibited			
Note: For a new wastewater discharge that does not contain human sewage refer to either Rule 1 <del>23</del> or Rule 1 <del>34</del> depending on the Coastal Management Area involved.						



### Sampling and <sup>(16)</sup> Celeaning of biofouling

Activity	Rule	Coastal management area	Classification	Standards/terms/conditions	Matters of <u>c</u> Control/ <u>discretion</u> notification <sup>(32) (61)</sup>	Policy reference
<ul> <li>Sampling, scraping and/or cleaning of biofouling Discharge of contaminants from the <u>c</u>-leaning of biofouling from the part of a ship, moveable object or navigation aid that is normally below the water surface, involving the discharge of a substance into water in the coastal marine area <sup>(16)</sup> and any associated:</li> <li>(a) deposition on the foreshore or seabed.</li> <li>Note <u>(1)</u> If the activity does not come within or meet the standards, terms and conditions in this Rule refer to Rule 13.</li> <li>Note (2) For the purposes of this rule, further quidance is provided in the Anti—fouling and In-water Cleaning Guidelines (June 2013).</li> <li>Note (3) International vessels arriving into New Zealand waters have additional obligations under the Craft Risk Management Standard: Biofouling on Vessels Arriving to New Zealand (May 2014).<sup>(10)</sup></li> </ul>	9	Port	Permitted	<ul> <li>(a) The anti-foul coating on the <u>ship, moveable object or</u> <u>navigation aidvessel</u> has not exceeded its planned service life, as specified by the manufacturer, and the cleaning method is <u>undertaken in accordance with the manufacturer's</u> recommendations;</li> <li>(b) where the ship, moveable object or navigation aid has travelled outside of the Taranaki coastal marine area since it was last cleaned, the cleaning or treatment method captures any biological material greater than 50µm in diameter that is released into the water column and this material is disposed of on land; and</li> <li>(c) the <u>activity does not involve any species designated as</u> <u>unwanted organisms or pest species under the <i>Biosecurity Act</i> <u>1993.</u> <sup>4</sup>Ministry for Primary Industries, or subsequent replacement Ministry, is advised immediately if a suspected invasive or non-indigenous aquatic species is encountered<sup>(16)</sup> (3)</u></li> <li>(d) <u>macrofouling (other than goose barnacles) coverage on the</u> ship, moveable structure or navigational aid is less than or equal to 2 on the Level of Fouling rank (<i>Floerl et al</i> (2005)):<sup>5</sup> and</li> <li>(e) <u>all biological material that cannot pass through a 50 micron</u> <u>sieve that is dislodged during cleaning (other than goose</u> <u>barnacles) is captured and disposed of at an approved landfill</u> (microfouling and goose barnacles may be cleaned without <u>capture).</u><sup>(16)</sup></li> </ul>		

<sup>4</sup> If any person undertaking or responsible for the cleaning suspects that harmful or unusual aquatic species are present, that person should cease the activity immediately and notify the Ministry for Primary Industries without unreasonable delay. Cleaning should not recommence until notified by the Ministry for Primary Industries.<sup>(16)</sup>

<sup>5</sup> Defined in Floerl et al (2005) A Risk-based Predictive Tool to Prevent Accidental introductions of Nonindigenous Marine Species as: Light Fouling - 1—5% of visible surface covered by very patchy macrofouling. Remaining area often covered in

microfouling.<sup>(16)</sup>

Activity	Rule	Coastal management area	Classification	Standards/terms/conditions	Matters of <u>c</u> Control/ <u>discretionnotification</u> <sup>(32) (61)</sup>	Policy reference
Sampling, scraping and/or cleaning of biofouling Discharge of contaminants from the cleaning of biofouling from <sup>(16)</sup> the part of a ship, moveable object or navigation aid that is normally below the water surface, involving the discharge of a substance <sup>(16)</sup> <sup>(29)</sup> into water in the coastal marine area and any associated: (a) deposition on the foreshore or seabed.	10	Outstanding Value Estuaries Unmodified Estuaries Modified Open Coast	Non-complying			General Policies 1 to 21 And Activity-based Policies 22, 28

### Abrasive blasting discharges

Activity	Rule	Coastal management area	Classification	Standards/terms/conditions	<u>Matters of c</u> Control/ <u>discretion</u> notification (32) (61)	Policy reference
<ul> <li>Abrasive blasting involving Delischarge of contaminants into water, into air or onto land from abrasive blasting in the coastal marine area and any associated:</li> <li>(a) deposition on the foreshore or seabed</li> <li>excluding activities regulated by the Resource Management (National Environmental Standards for Electricity Transmission Activities) Regulations 2009 (Appendix 6). <sup>(26)</sup></li> </ul>	11	Outstanding Value Estuaries Unmodified Estuaries Modified Open Coast Port	Discretionary			General Policies 1 to 21 and Activity-based Policies 22, 30, 39, 40, 41



## Seismic surveying and <u>Bb</u>athymetric testinganalysis (40)

Activity	Rule	Coastal management area	Classification	Standards/terms/conditions	Matters of <u>c</u> Control/ <u>discretion</u> notification <sup>(32) (61)</sup>	Policy reference
Seismic surveying or <u>Discharge of</u> <u>energy for the purpose of</u> bathymetric testing <u>analysis</u> involving discharge of energy into water in the coastal marine area and any associated noise. Note: If the activity involves seismic surveying <u>is</u> not covered by this Rule or does not meet the standards, terms and conditions in this Rule refer to Rule 13 or Rule 14 depending on the Coastal Management Area involved.	12	Outstanding Value Estuaries Unmodified Estuaries Modified Open Coast Port	Permitted	<ul> <li>with regards to seismic testing:</li> <li>(a) survey complies with 2013 Code of Conduct for Minimising Acoustic Disturbance to Marine Mammals from Seismic Survey Operations or any subsequent applicable Code of Conduct.<sup>440</sup> and</li> <li>(b) Taranaki Regional Council is informed of the activity at least five working days before commencement by entering details of the activity at <u>www.trc.govt.nz/informcouncil</u></li> <li>with regards to bathymetric testing:</li> <li>activity does not have an adverse effect on marine mammals.</li> <li>(c) the activity does not have an adverse effect on significant indigenous biodiversity, including those identified in Schedule 4 [Significant indigenous biodiversity]: and <sup>(40)</sup></li> <li>(d) the activity does not have a significant adverse effect on the values associated with taonga species identified in Schedule 4C [Taonga species].<sup>(40) (61)</sup></li> </ul>		

COASTAL PLAN FOR TARANAKI

# Seismic surveying (37) (40) (41) (42) (43) (44) (51)

Activity	<u>Rule</u>	<u>Coastal</u> management area	<u>Classification</u>	Standards/terms/conditions	Matters of control/discretion	Policy reference
Discharge of energy for the purpose of seismic surveying into water in the coastal marine area and any associated: (a) placement of monitoring equipment: and (b) noise. Note: If the activity is not covered by this Rule or does not meet the standards, terms and conditions in this Rule refer to Rule 13 or Rule 14 depending on the Coastal Management Area involved.	<u>12A</u>	Outstanding Value Estuaries Unmodified Estuaries Modified Open Coast Port	<u>Controlled</u>	<ul> <li>(a) <u>The activity complies with 2013 Code of Conduct for Minimising Acoustic Disturbance to Marine Mammals from Seismic Survey Operations:</u></li> <li>(b) <u>the activity does not have an adverse effect on significant indigenous biodiversity, including those identified in Schedule 4 [Significant indigenous biodiversity]:</u></li> <li>(c) <u>the activity does not have a significant adverse effect on the values associated with taonga species identified in Schedule 4C [Taonga species]; and</u></li> <li>(d) <u>the activity complies with the general standards in Section 8.6.</u></li> </ul>	Control is reserved over:(a)location, method, timing and notification of works;(b)effects on other authorised structures or activities;(c)effects on indigenous biodiversity values;(d)effects on cultural and historic; heritage values;(e)effects on navigation;(f)effects of noise and light;(g)monitoring and information requirements;(h)duration of consent; and(i)review of consent conditions,	General Policies <u>1 to 21</u> and Activity-based Policy 49

COASTAL PLAN FOR TARANAKI

#### Other discharges to water or land not provided for in Rules 19 to 12A

Activity	Rule	Coastal management area	Classification	Standards/terms/conditions	<u>Matters of c</u> Control/ <u>discretion</u> notification (32) (61)	Policy reference
Discharge of energywater or	13	Open Coast	Discretionary			General
contaminants into water or onto land in		Port				Policies
the coastal marine area and the						1 to 21
discharge does not come within or comply with Rules 19 to 12 <u>A</u> , any other						and
Rule in this Plan						Activity-based
						Policies
excluding discharges regulated by the Resource Management (Marine						22 to 30
Pollution) Regulations 1998 (Appendix						
5) <del>or the Resource Management</del>						
(National Environmental Standards for						
Electricity Transmission Activities)						
Regulations 2009 (Appendix 6). (26)						
Note: A discharge into a district council						
managed stormwater system is a discharge to land outside the coastal marine area and an						
assessment for consent requirement should be						
<u>made under the Freshwater Plan not this rule.</u> <sup>(46)</sup>						

Activity	Rule	Coastal management area	Classification	Standards/terms/conditions	<u>Matters of c</u> Control/ <u>discretion</u> notification (32) (61)	Policy reference
Discharge of <u>energywater</u> or contaminants into water or onto land in the coastal marine area and the discharge does not come within or comply with Rules <u>19</u> to 12 <u>A</u> , any other Rule in this Plan <u>excluding discharges regulated by</u> the <i>Resource Management (Marine Pollution) Regulations 1998</i> (Appendix 5) or the <i>Resource Management (National Environmental Standards for Electricity Transmission Activities)</i> <i>Regulations 2009</i> (Appendix <u>6)</u> , <sup>(26)</sup>	14	Outstanding Value Estuaries Unmodified Estuaries Modified	Non-complying			General Policies 1 to 21 and Activity-based Policies 22 to 30
<u>Note: A discharge into a district council</u> managed stormwater system is a discharge to land outside the coastal marine area and an assessment for consent requirement should be made under the Freshwater Plan not this rule. (46)						

#### Discharge of contaminants from the sStorage or transfer of cargo materials within the Port Air Zone

Activity	Rule	Coastal management area	Classification	Standards/terms/conditions           Matters of c         Control/discretion           (32) (61)         (32) (61)	Policy reference
Discharge of contaminants to air and water <sup>(22)</sup> during the sStorage or transfer of cargo materials within the Port Air Zone involving discharge of contaminants to air. Note (1): Map showing the Port Air Zone is included as Schedule 8. Note (2): If the activity is not covered by this Rule or does not meet the standards, terms and conditions in this Rule refer to Rule 16.	15	Port	Permitted	<ul> <li>(a) <u>The activitydischarge</u> does not result in offensive or objectionable odour or dust at or beyond the boundary of the Port Air Zone;</li> <li>(b) <u>the activitydischarge</u> does not result in noxious or toxic levels of airborne contaminants at or beyond the boundary of the Port Air Zone;</li> <li>(c) <u>the activitydischarge</u> does not result in dangerous levels of airborne contaminants at or beyond the boundary of the Port Air Zone; including, but not limited to, any risk of fire or explosion;</li> <li>(d) <u>the activity does not have a significant adverse effect on aquatic life; and</u></li> <li>(e) <u>after reasonable mixing, the activity does not cause:</u> <ul> <li>(i) <u>any conspicuous oil or grease films, scums or foams, or floatable or suspended materials;</u></li> <li>(ii) <u>any conspicuous change of colour or visual clarity: or</u></li> <li>(iii) <u>any emission of objectionable odour.</u> <sup>(32)</sup></li> </ul> </li> </ul>	
Discharge of contaminants to air and water <sup>(32)</sup> during the sStorage or transfer of cargo materials within the Port Air Zone involving discharge of contaminants to airthat does not come within or comply with Rule 15. Note: Map showing the Port Air Zone is included as Schedule 8.	16	Port	Discretionary		General Policies 1 to 21 and Activity-based Policies 22, 30



#### Other discharges to air not provided for in Rules 15 and 16

Activity	Rule	Coastal management area	Classification	Standards/terms/conditions	<u>Matters of c</u> Control/ <u>discretion</u> notification (32) (61)	Policy reference
Discharge of contaminants to air from any industrial or trade premises in the coastal marine area which is restricted by Section 15(1) of the RMA and which does not come within <del>or comply with</del> Rules 15 or 16 <del>or any other Rule in this</del> <del>Plan</del> includingexcluding discharges regulatedcovered by the <i>Resource</i> <i>Management (Marine Pollution)</i> <i>Regulations 1998</i> (Appendix 5).	17	Outstanding Value Estuaries Unmodified Estuaries Modified Open Coast Port	Discretionary			General Policies 1 to 21 and Activity-based Policies 2 <u>2</u> 9, 29, 30



# 8.2 Structures and occupation

#### Placement or erection of a oOutfall structure-placement

Activity	Rule	Coastal management area	Classification	Standards/terms/conditions           Matters of cControl/discretion           (32) (61)	Policy reference
<ul> <li>Placement or erection of an oQutfall structure placement and any associated:</li> <li>(a) occupation of space in the common marine and coastal area;</li> <li>(b) disturbance of the foreshore or seabed;</li> <li>(c) deposition in, on or under the foreshore or seabed; and</li> <li>(d) discharge of sediment.</li> </ul> Note: (1) If the activity does not come within or meet the standards, terms and conditions in this Rule refer to Rule 22 for a network utility structure or Rule 33 or Rule 34 for other outfalls depending on the coastal management area involved. Note (2): this rule does not authorise a discharge rules are Rules 1A to 3 and 5 to 8. (4) Note (3): Iwi authorities that have requested to be informed of this activity will be advised by the Council.	18	Outstanding Value Estuaries Unmodified Open Coast Port	Permitted	<ul> <li>(a) Structure has a maximum internal diameter of 150300 mm <sup>(2)</sup> and extends a maximum of 0.5 m seaward of the line of mean high water springs:</li> <li>(b) the activity does not cause erosion or scour results from placement of the structure;</li> <li>(c) the extent of disturbance of the foreshore and seabed is limited to the minimum required to undertake the activity;</li> <li>(d) the structure is not placed <u>or erected</u> in any Marine Reserve or Marine Protected Area:</li> <li>(e) the activityplacement of the structure does not have an adverse effect on the values associated with historic heritage identified in Schedule 5A and B <sup>(50)</sup> [Historic heritage];</li> <li>(f) the activityplacement of the structure does not have an adverse effect on significant indigenous biodiversity, any threatened or at risk, or regionally distinctive species, or any rare and uncommon ecosystem type including those identified in Schedule 4A [Significant indigenous biodiversityspecies and ecosystems]; <sup>(9)</sup></li> <li>(fa) the activity does not have a significant adverse effect on the values associated with taonga species identified in Schedule 4C [Taonga species]; <sup>(6)</sup> and</li> <li>(g) Taranaki Regional Council is informed of the activity at least one working day before commencement by entering details of the activity at www.trc.govt.nz/informcouncil.</li> </ul>	

#### Placement or erection of a mMooring structure-placement

Activity	Rule	Coastal management area	Classification	Standards/terms/conditions     Matters of cControl/discretionnotification       (32) (61)	Policy reference
<ul> <li>Placement or erection of a mMooring structure placement that does not require mechanical excavation of the foreshore or seabed and any associated:</li> <li>(a) occupation of space in the common marine and coastal area;</li> <li>(b) disturbance of the foreshore or seabed;</li> <li>(c) deposition in, on or under the foreshore or seabed; and</li> <li>(d) discharge of sediment.</li> </ul> Note (1): If the activity does not <u>come within or meet the standards, terms and conditions in this Rule refer to Rule 23.</u>	19	Port	Permitted	<ul> <li>(a) Mooring structure is placed, secured and maintained in accordance with the instructions of the Taranaki Regional Council Harbourmaster;</li> <li>(b) at least one working day before placement or erection, the Harbourmaster is notified that placement or erection is to occur.</li> <li>(c) if the mooring structure is placed or erected within the breakwaters, it is placed to secure a ship that is moored to a wharf or that is moored within an area that extends 400 m from the landward side of the Lee Breakwater;</li> <li>(d) the activityplacement of the mooring structure does not have an adverse effect on the values associated with historic heritage identified in Schedule5<u>A and B</u><sup>(41)</sup> [Historic heritage];</li> <li>(e) the activityplacement of the mooring structure does not have an adverse effect on significant indigenous biodiversity, any threatened or at risk, or regionally distinctive species, or any rare and uncommon ecosystem type including those identified in Schedule 4A [Significant indigenous biodiversityspecies and ecosystems]; <sup>(29)</sup> and</li> <li>(da) the activity does not have a significant adverse effect on the values associated with an aspecies identified in Schedule 4C. [Taonga species]; <sup>(61)</sup></li> </ul>	

Activity	Rule	Coastal management area	Classification	Standards/terms/conditions	<u>Matters of c</u> Control/ <u>discretion</u> notification (32) (61)	Policy reference
<ul> <li>Placement or erection of a mtMooring structure placement for monitoring or sampling equipment that does not require mechanical excavation of the foreshore or seabed and any associated:</li> <li>(a) occupation of space in the common marine and coastal area;</li> <li>(b) disturbance of the foreshore or seabed;</li> <li>(c) deposition in, on or under the foreshore or seabed; and discharge of sediment.</li> <li>Note (1): Iwi authorities that have requested to be informed of this activity will be advised by the Council.</li> <li>Note (2): If the activity does not come within or meet the standards, terms and conditions in this Rule refer to Rule 23, 33 or 34 depending on the coastal management area involved.</li> </ul>	20	Outstanding Value Estuaries Unmodified Estuaries Modified Open Coast Port	Permitted	<ul> <li>(a) Taranaki Regional Council is informed of the scale and location of the structure and the timing of construction and removal at least <u>5five</u> working days before work commences by entering details of the activity at <u>www.trc.govt.nz/informcouncil</u>:</li> <li>(b) <u>the activityplacement of the mooring structure</u> does not have an adverse effect on the values associated with historic heritage identified in Schedule 5<u>A and B</u> <sup>(41)</sup> [Historic heritage];</li> <li>(c) <u>the activityplacement of the mooring structure</u> does not have an adverse effect on <u>significant indigenous biodiversity</u> any threatened or at risk, or regionally distinctive species, or any rare and uncommon ecosystem type including those identified in Schedule 4A [Significant indigenous biodiversity.species and ecosystems]; <sup>(29)</sup> and</li> <li>(ca) the activity does not have a significant adverse effect on the values associated with taonga species identified in Schedule 4C [Taonga species]; <sup>(61)</sup> and</li> <li>(d) the mooring structure and the monitoring or sampling equipment does not occupy an area exceeding 5 m<sup>2</sup> of the coastal marine area.</li> </ul>		



#### Placement or erection of a nNavigation aid erection or placement

Activity	Rule Coastal management area	Rule	Classification	Standards/terms/conditions	Matters of <u>c</u> Control/discretionnotification <sup>(32) (61)</sup>	Policy reference
<ul> <li>Maritime navigation aid <u>placement or</u> erection or <u>placement</u> that does not require <u>mechanical</u> excavation of the oreshore or seabed</li> <li>and any associated: <ul> <li>(a) occupation of space (including renewal of occupation) in the common marine and coastal area;</li> <li>(b) disturbance of the foreshore or seabed;</li> <li>(c) deposition in, on or under the foreshore or seabed; and</li> <li>(d) discharge of sediment.</li> </ul> </li> <li>Vote (1): Iwi authorities that have requested to be informed of this activity will be advised by Council.</li> <li>Note (2): If the activity does not meet the standards, terms and conditions in this Rule refer to Rule 33 or Rule 34 depending on the Coastal Management Area involved.</li> </ul>	21 Outstanding Value Estuaries Unmodified Estuaries Modified Open Coast Port		Permitted d	<ul> <li>(aa) The activity is undertaken by: <ul> <li>(i) Taranaki Regional Council or its agents: or</li> <li>(ii) Port Taranaki or its agents (within Port Taranaki and its approaches): or</li> <li>(iii) Maritime New Zealand or its agents; <sup>(29)</sup></li> </ul> </li> <li>(a) The structure does not interfere with the New Plymouth Airport Flight Path Protection Surfaces shown in Appendix 3;</li> <li>(b) the structurenavigation aid does not occupy an area exceeding 5 m<sup>2</sup> of the coastal marine area;</li> <li>(c) Taranaki Regional Council is informed of the scale and location of the structure and the timing of construction and removal at least five working days before work commences by entering details of the activity at www.trc.govt.nz/informcouncil;</li> <li>(d) written notice detailing the scale and location of the structure and the timing of construction and removal is given at least five working days before work commences to: <ul> <li>(i) Maritime New Zealand;</li> <li>(ii) Land Information New Zealand; and</li> <li>(iii) the Taranaki Regional Council Harbourmaster for Port Taranaki (for activities within the Port);</li> </ul> </li> <li>(e) navigation aid erection or placement does not have an adverse effect on the values associated with historic heritage identified in Schedule 5<u>A and B</u> <sup>(4)</sup> [Historic heritage]; and</li> <li>(ea) the activity does not have an adverse effect on the values associated with an adverse effect on the values and verse effect on the values associated with historic heritage identified in Schedule 4A [Significant indigenous biodiversity,any threatened or at risk, or regionally distinctive species, or any rare and uncommon ecosystem type including those identified in Schedule 4A [Significant indigenous biodiversity,species and ecosystem]. <sup>(29)</sup></li> </ul>		

71

onal

COASTAL PLAN FOR TARANAKI

#### Placement or erection of a nNetwork utility structure erection or placement

Activity	Rule	Coastal management area	Classification	Standards/terms/conditions	Matters of <u>c</u> Control/ <u>discretionnotification</u> <sup>(32) (61)</sup>	Policy reference
<ul> <li>Placement or erection of a nNetwork utility structure erection or placement where the structure is:</li> <li>(a) a pipeline that is buried or attached to a bridge, wharf (46) or access structure;</li> <li>(b) an outfall structure which does not come within or comply with Rule 18;</li> <li>(c) an intake structure;</li> <li>(d) a communication or electricity cable or line that is buried or attached to a bridge, access structure or pole (12) (13) (14); or</li> <li>(e) marine communications equipment and any associated:</li> <li>(a) occupation of space in the common marine and coastal area;</li> <li>(b) disturbance of the foreshore or seabed;</li> <li>(c) deposition in, on or under the foreshore or seabed; and</li> <li>(d) discharge of sediment</li> <li>excluding activities regulated by the Resource Management (National Environmental Standards for Electricity Transmission Activities) ) Regulations 2009 (Appendix 6): <sup>(26)</sup></li> </ul>	22	Estuaries Unmodified Open Coast Port	Controlled	<ul> <li>(a) the activity does not cause no erosion or scour results from eroction or placement of the structure;</li> <li>(b) the activity eroction or placement of the structure does not have an adverse effect on the values associated with historic heritage identified in Schedule 5<u>A and B</u> <sup>(41)</sup> [Historic heritage];</li> <li>(c) the activity eroction or placement of the structure does not have an adverse effect on significant indigenous biodiversity, any threatened or at risk, or regionally distinctive species, or any rare and uncommon ecosystem type including those identified in Schedule 4A [Significant indigenous biodiversity species and ecosystems]; <sup>(29)</sup> and</li> <li>(ca) the activity does not have a significant adverse effect on the values associated with taonga species identified in Schedule 4C [Taonga species]; and <sup>(61)</sup></li> <li>(d) the structure does not adversely affect access to or use of the area surrounding the structure.</li> </ul>	<ul> <li>Control is reserved over:</li> <li>(a) location, method, timing and notification of works;</li> <li>(b) design, construction, maintenance and decommissioning of structure;</li> <li>(c) effects on other authorised structures or activities;</li> <li>(d) sediment movement and erosion;</li> <li>(e) effects on water quality;</li> <li>(f) effects on ecological natural character, features and landscapes values;</li> <li>(f) effects on indigenous biodiversity <sup>(43)</sup> values;</li> <li>(g) effects on <u>cultural and historic, cultural and amenity heritage</u> values;</li> <li>(h) effects on amenity values, including surf breaks;</li> <li>(i) effects on navigation;</li> <li>(k) effects on navigation;</li> <li>(k) effects on formation requirements;</li> <li>(m) duration of consent; and</li> <li>(n) review of consent conditions.</li> <li>Resource consent applications under this Rule will not be publicly notified but may be limited notified. <sup>(32) (61)</sup></li> </ul>	General Policies 1 to 21 and Activity-based Policies 22, 31, 32, 39, 40, 41, 42, 49
			144	14133		

#### (29) (30) (43)

Activity	Rule	Coastal management area	Classification	Standards/terms/conditions	<u>Matt</u>	ers of control/ <u>discretion</u>	Policy reference
<ul> <li>Placement or erection of a network utility structure where the structure is:</li> <li>(f) a pipeline that is buried or attached to a bridge, wharf or access structure:</li> <li>(g) an outfall structure which does not come within or comply with Rule 18;</li> <li>(h) an intake structure;</li> <li>(i) a communication or electricity cable or line; or</li> <li>(j) marine communications equipment and any associated:</li> <li>(e) occupation of space in the common marine and coastal area;</li> <li>(f) disturbance of the foreshore or seabed;</li> <li>(g) deposition in, on or under the foreshore or seabed;</li> <li>(h) discharge of sediment</li> <li>and does not come within or comply with Rule 22</li> <li>Note: If the activity does not come within this Rule refer to Rule 33 or Rule 34 depending on the coastal management area involved.</li> </ul>	22A	Estuaries Unmodified Estuaries Modified Open Coast Port Outstanding value	Restricted discretionary		(a) (b) (c) (d) (f) (g) (h) (i) (i) (i) (k) (l) (m) (n) (o) (p)	Discretion is reserved over:         location, method, timing and         notification of works:         design, construction, maintenance         and decommissioning of structure:         effects on other authorised structures         or activities:         sediment movement and erosion;         effects on natural character, features         and landscapes values;         effects on indigenous biodiversity         values;         effects on cultural and historic,         cultural heritage values;         effects of occupation on public         access;         effects of noise and light;         monitoring and information         requirements;         duration of consent; and	General Policies 1 to 21 and Activity-based Policies 22, 31, 32, 39, 40, 41, 42, 49



#### <u>Placement or erection of a Port-launching, mooring or berthing structure erection or placement in the Port</u>

Activity	Rule	Coastal management area	Classification	Standards/terms/conditions	Matters of cControl/discretionnotification (32) (61)	Policy reference
<ul> <li>Placement or erection of a IL-aunching, mooring or berthing structure erection or placement excluding:</li> <li>a) placement or erection of any structure seaward of the Main Breakwater or Lee Breakwater; or within 200 m perpendicular from mean high water springs of Ngāmotu Beach;</li> <li>(b) any structure with a horizontal projection of 50 m or more; and</li> <li>(c) any structure that interferes with the New Plymouth Airport Flight Path Protection Surfaces shown in Appendix 3</li> <li>and any associated:</li> <li>(a) occupation of space (including renewal of occupation) in the common marine and coastal area;</li> <li>(b) disturbance of the foreshore or seabed;</li> <li>(c) deposition in, on or under the foreshore or seabed; and does not come within or comply with Rule 19 and 20.</li> </ul>	23	Port	Controlled	<ul> <li>(a) Structure does not present a hazard to navigation and shipping:</li> <li>(b) the activitystructure does not have an adverse effect on the values associated with historic heritage identified in Schedule 5A and B <sup>(4)</sup> [Historic heritage];-and</li> <li>(c) the activitystructure does not have an adverse effect on significant indigenous biodiversity any threatened or at risk, or regionally distinctive species, or any rare and uncommon ecosystem type including those identified in Schedule 4A [Significant indigenous biodiversityspecies and ecosystems]; <sup>(29)</sup> and</li> <li>(d) the activity does not have a significant adverse effect on the values associated with taonga species identified in Schedule 4C. ITaonga species]. <sup>(61)</sup></li> </ul>	<ul> <li>Control is reserved over:</li> <li>(a) location, method, timing and notification of works;</li> <li>(b) design, construction, maintenance and methods available for decommissioning of structure;</li> <li>(c) effects on other authorised structures or activities;</li> <li>(d) sediment movement and erosion;</li> <li>(e) effects on water quality;</li> <li>(f) effects on ecological natural character, features and landscapes values (43)</li> <li>(qa) effects on indigenous biodiversity (43) values;</li> <li>(g) effects on cultural and historic, cultural and amonity heritage values;</li> <li>(h) effects of occupation on public access;</li> <li>(i) effects of noise and light;</li> <li>(j) effects on navigation;</li> <li>(k) effects of noise and light;</li> <li>(l) monitoring and information requirements;</li> <li>(m) duration of consent; and</li> <li>(n) review of consent conditions.</li> </ul>	General Policies 1 to 21 and Activity-based Policies 22, 31, 32, 39, 40, 41, 42, 49

#### **<u>Placement or erection of a s</u>Structure used for whitebaiting**

Activity	Rule	Coastal management area	Classification	Standards/terms/conditions	<u>Matters of c</u> Control/ <u>discretion</u> notification (32) (61)	Policy reference
<ul> <li>Erection or <u>P</u>placement<u>or erection of</u> a structure used for whitebaiting <u>and any associated:</u></li> <li>(a) <u>occupation of space in the coastal</u> marine area and coastal area.</li> </ul>	24	Outstanding Value Estuaries Unmodified Estuaries Modified Open Coast Port	Prohibited			

#### Placement or erection of a hHard protection structure erection or placement

Activity	Rule	Coastal management area	Classification	Standards/terms/conditions	<u>Matters of c</u> Control/ <u>discretion</u> notification (32) (61)	Policy reference
Placement or erection of a hHard protection structure erection or placement for the purpose of erosion control	25	Outstanding Value Estuaries Unmodified Estuaries Modified	Discretionary			General Policies 1 to 21
<ul> <li>and any associated:</li> <li>(a) occupation of space (including renewal of occupation) in the common marine and coastal area;</li> </ul>		Open Coast Port				and Activity-based Policies 22, 31, 32, 33, 34, 35, 39, 40,
<ul> <li>(b) disturbance of the foreshore or seabed;</li> </ul>						41, 42, 44, 45, 46, 49
(c) deposition in, on or under the foreshore or seabed; and						
(d) discharge of sediment.						





#### Drilling of an eExploration or appraisal well drilling

well drilling by an offshore installation or drilling ship, or directional drilling by a land based drilling rig, and placement of a well structure in, on, under or over the foreshore or seabed       Port       (i) within 2,000 m of any sitesea bed location where drilling has occurred in the previous five years; or (ii) from multiple wells originating from a single well head: (37) (51)       (h) comp and r integr relatin hazar provise (ii) from multiple wells originating from a single well head: (37) (51)       (h) comp and r integr relatin hazar provise document of any sensitive marine benthic habitat identified in Schedule 4B or reef system;         (a) repair, alteration, extension and abandonment of the well structure fixed in, on, under or over any foreshore or seabed;       (b) the activitydrilling is not undertaken within any site identified in Schedule 5 <u>A or B</u> (47) [Historic heritage];       (i) well in abandon or prefix alteration, extension and abandonment of the well structure fixed in, on, under or over any foreshore or seabed;       (c) the activitydrilling is not undertaken within any site identified in Schedule 5 <u>A or B</u> (47) [Historic heritage];       (i) any ir (b) the activitydrilling does not have an adverse effect on significant	rol is reserved over: compliance with relevant legislation	General
and coastal area:       indigenous biodiversity any threatened or at risk, or regionally distinctive species, or any rare and uncommon ecosystem type including those identified in Schedule 4A [Significant indigenous biodiversity species and ecosystems]; (%)       (I) effect or accomposition in a composition in the presence of the activity does not have a significant adverse effect on the two as species identified in Schedule 4A [Significant indigenous biodiversity species and ecosystems]; (%)       (II) effect or accomposition in a composition in the presence of the activity does not have a significant adverse effect on the twatues associated with taonga species identified in Schedule 4C [Taonga species]; (%)       (III) effect or accomposition in the presence of the activity deserves and ecosystems in the presence or seabed, or into air; and       (III) effect or accomposition in a composition in the boundary of the activity derives and ecosystem and the transment area - Outstanding Value;       (IIII) effect or accomposition in the boundary of coastal management area - Outstanding Value;       (IIIIIIIIIIIIIIIIIIIIIIIIIIIIIIIIIIII	compliance with relevant legislation and regulations <sup>1</sup> managing well integrily and discharges (including relating to the management of hazardous substances), and provision of relevant supporting documentation <sup>2</sup> ; well integrity, maintenance and abandonment; any incidental discharges; location, method, timing and notification of works; effects on other authorised structures or activities; sediment movement and erosion; effects on water quality; effects on ecological natural character, features and landscapes values <sup>(43)</sup> effects on indigenous biodiversity <sup>(43)</sup> values; effects on <u>amenity values</u> , including surf breaks; effects of occupation on public access; effects on navigation; effects on navigation;	Policies 1 to 21 and Activity-based Policies 22, 28, 29, 30, 31, 32, 36, 37, 38, 39, 40, 41, 42, 44, 47, 49

Activity	Rule	Coastal management area	Classification	Standards/terms/conditions	Matters of <u>c</u> Control/discretionnotification <sup>(32) (61)</sup>	Policy reference
Note(2): If the activity does not <u>come within or</u> meet the standards, terms and conditions in this Rule refer to Rule 27.					<ul> <li>(u) monitoring and information requirements;</li> <li>(v) duration of consent; and</li> <li>(w) review of consent conditions.</li> <li>Resource consent applications under this Rule will not be publicly notified but may be limited notified. <sup>(32)</sup> (<sup>61)</sup></li> </ul>	

<sup>1</sup> Current examples include:

- Part 6 Well Operations provisions of the Health and Safety in Employment (Petroleum Exploration and Extraction) Regulations 2013 whereby there is considerable overlap between Health and Safety in Employment and environmental considerations.
- Maritime Transport Act 1994 and associated Marine Protection Rules
- Resource Management (Marine Pollution) Regulations 1998.

<sup>2</sup> Current examples include:

- Well examiners verification of the well examination scheme under Part 6 Well Operations provisions of the Health and Safety in Employment (Petroleum Exploration and Extraction) Regulations 2013
- Valid International Oil Pollution Prevention Certificate applicable to the offshore installation being used, as required under Part 200 of the Marine Protection Rules (note as above).
- Approved Discharge Management Plan as required under Part 200 of the Marine Protection Rules (soon to become Marine Oil Spill Contingency Plan under Part 131 of the Marine Protection Rules).



Activity	Rule	Coastal management area	Classification	Standards/terms/conditions	Matters of <u>c</u> Control/ <u>discretion</u> notification <sup>(32) (61)</sup>	Policy reference
Drilling of an eExploration or appraisal well drilling by an offshore installation or	27	Open Coast Port	Discretionary			General Policies
drilling ship, or directional drilling by a land based drilling rig, and placement of		T OIL				1 to 21
a well structure in, on, under or over the						and Activity-based
foreshore or seabed and any associated:						Policies
(a) repair, alteration, extension and abandonment of the well structure fixed in, on, under or over any foreshore or seabed;						22, 28, 29, 30, 31, 32, 36, 37, 38, 39, 40, 41, 42, 44, 47, 49
<ul> <li>(b) temporary exclusive occupation of space in the common marine and coastal area;</li> </ul>						
<ul> <li>disturbance of the foreshore or seabed;</li> </ul>						
<ul> <li>(d) deposition in, on or under the foreshore or seabed;</li> </ul>						
<ul> <li>discharge of contaminants into water, into, on or under the foreshore or seabed, or into air; and</li> </ul>						
(f) taking of water and heat incidental to the drilling process						
excluding discharges regulated by the Resource Management (Marine Pollution) Regulations 1998 (Appendix 5)						
and does not come within or comply with Rule $25A_{-}$ or 26.						

COASTAL PLAN FOR TARANAKI

Activity	Rule	Coastal management area	Classification	Standards/terms/conditions	Matters of <u>c</u> Control/ <u>discretion</u> notification <sup>(32) (61)</sup>	Policy reference
Drilling of an eExploration or appraisal well drilling by an offshore installation or	28	Outstanding Value Estuaries Unmodified	Non-complying			General Policies
drilling ship, or directional drilling by a land based drilling rig, and placement of a well structure in, on, under or over the		Estuaries Modified				1 to 21 and
foreshore or seabed						Activity-based Policies
and any associated: (a) repair, alteration, extension and abandonment of the well structure fixed in, on, under or over any foreshore or seabed;						22, 28, 29, 30, 31, 32, 36, 37, 38, 39, 40, 41, 42, 44, 47, 49
<ul> <li>(b) temporary exclusive occupation of space in the common marine and coastal area;</li> </ul>						
<ul> <li>(c) disturbance of the foreshore or seabed;</li> </ul>						
<ul> <li>(d) deposition in, on or under the foreshore or seabed;</li> </ul>						
<ul> <li>discharge of contaminants into water, into, on or under the foreshore or seabed, or into air; and</li> </ul>						
<ul> <li>(f) taking of water and heat incidental to the drilling process;</li> </ul>						
excluding discharges regulated by the Resource Management (Marine Pollution) Regulations 1998 (Appendix 5)						
and does not come within or comply with Rule $25A6$ or 26.						

COASTAL PLAN FOR TARANAKI

#### <u>Placement or erection of a p</u>Petroleum production installation erection or placement

Activity	Rule	Coastal management area	Classification	Standards/terms/conditions	Matters of cControl/discretionnotification (32) (61)	Policy reference
Placement or erection of a pPetroleum production installation erection or placement, including drilling of any production wells and placement of any associated pipelines, in, on, under or over the foreshore or seabed	29	Open Coast Port	Discretionary			General Policies 1 to 21 and Activity-based
<ul> <li>and any associated:</li> <li>(a) repair, alteration, extension and abandonment of the well structure fixed in, on, under or over any foreshore or seabed;</li> </ul>						Policies 22, 28, 29, 30, 31, 32, 36, 37, 38, 39, 40, 41, 42, 44, 47, 49
<ul> <li>(b) occupation of space in the common marine and coastal area by an offshore installation, pipeline or drilling ship;</li> </ul>						
<ul><li>(c) disturbance of the foreshore or seabed;</li><li>(d) deposition in, on or under the foreshore or seabed;</li></ul>						
<ul> <li>discharge of contaminants into water, into, on or under the foreshore or seabed, or into air; and</li> </ul>						
<ul> <li>(f) taking of water and heat incidental to the drilling process and the taking of heat and produced water;</li> </ul>						
excluding discharges regulated by the Resource Management (Marine Pollution) Regulations 1998 (Appendix 5).						

Activity	Rule	Coastal management area	Classification	Standards/terms/conditions	<u>Matters of c</u> Control/ <u>discretion</u> notification (32) (61)	Policy reference
Placement or erection of a pPetroleum production installation erection or placement, including drilling of any production wells and placement of any associated pipelines, in, on, under or over the foreshore or seabed	30	Outstanding Coastal Estuaries Unmodified Estuaries Modified	Non-complying			General Policies 1 to 21 and Activity-based
and any associated: (a) repair, alteration, extension, removal and abandonment of a well and other structures fixed in, on, under, or over any foreshore or seabed;						Policies 22, 28, 29, 30, 31, 32, 36, 37, 38, 39, 40, 41, 42, 44, 47, 49
<ul> <li>(b) occupation of space in the common marine and coastal area by an offshore installation or drilling ship;</li> </ul>						
<ul> <li>disturbance of the foreshore or seabed;</li> </ul>						
<ul><li>(d) deposition in, on or under the foreshore or seabed;</li></ul>						
<ul> <li>discharge of contaminants into water, into, on or under the foreshore or seabed, or into air; and</li> </ul>						
(f) taking of water and heat incidental to the drilling process and the taking of heat and produced water						
excluding discharges regulated by the <i>Resource Management (Marine Pollution) Regulations 1998</i> (Appendix 5).						

## Temporary military training activities (33)

Activity	Rule	Coastal management area	Classification	Standards/terms/conditions	<u>Matters of c</u> Control/ <u>discretion</u> notification (32) (61)	Policy reference
Temporary military training activities that do not involve <u>mechanical</u> excavation or use of explosives ( <u>except for the firing of</u> <u>blank rounds which are not excluded)</u> , including placement of temporary structures and temporary exclusive occupation of the common marine and coastal area and any associated: ( <u>aa)</u> occupation of space in the <u>common marine and coastal area</u> ; ( <u>ab)</u> placement of temporary structures; ( <sup>33)</sup> (a) noise; (b) disturbance of the foreshore or seabed; (c) deposition in, on or under the foreshore as eached, and	31	Estuaries Unmodified Estuaries Modified Open Coast Port	Permitted	<ul> <li>(a) <u>The duration of the activity occurs on no more than 30 days over a 12 month period occupation is for a period of no more than three consecutive weeks;</u> <sup>(33)</sup></li> <li>(b) the activity does not involve construction of permanent structures;</li> <li>(c) Taranaki Regional Council is informed of the activity at least five working days prior to commencement by entering details of the activity at <u>www.trc.govt.nz/informcouncil</u>;</li> <li>(d) written notice is given to the adjacent territorial authority at least five working days prior to the activity commencing: <sup>(33)</sup></li> <li>(e) signs are located at the site of the activity notifying the public of the details of the activity, any restrictions imposed on the use of the area and contact information of the organiser at least seven working days prior to the activity commencing;</li> <li>(f) the details of the activity, along with any restrictions imposed on the use of the area, are published in a newspaper circulating in the entire area likely to be affected by the activity at least 14 working days prior to the activity commencing;</li> </ul>		
foreshore or seabed; and (d) discharge of sediment. Note (1): lwi authorities that have requested to be informed of this activity will be advised by Council.				<ul> <li>(g) the activity complies with the general standards specified in Section 8.6 of this Plan;</li> <li>(h) the activity does not exclude, or effectively exclude, public access from areas of the coastal marine area over 10 ha or from more than 320 m along the length of the foreshore;</li> </ul>		
Note (2): If the activity does not <u>come within or</u> meet the standards, terms and conditions in this Rule refer to Rule 32.				<ul> <li>the activity does not hinder the operational requirements of emergency services including the coastguard, police and surf lifesaving;</li> </ul>		
				<ul> <li>(j) the activity does not have an adverse effect on the values associated with historic heritage identified in Schedule 5<u>A and B</u></li> <li>(41) [Historic heritage]; and</li> </ul>		
				(k) the activity does not have an adverse effect on <u>significant</u> <u>indigenous biodiversity</u> , any threatened or at risk, or regionally distinctive species, or any rare and uncommon ecosystem type including those identified in Schedule 4A [Significant <u>indigenous</u> <u>biodiversity</u> species and ecosystems] <u>and</u>		

Activity	Rule	Coastal management area	Classification	Standards/terms/conditions	Matters of cControl/discretionnotification (32) (61)	Policy reference
Activity Temporary military training <u>activities</u> involving placement of temporary structures and temporary exclusive occupation of the common marine and coastal area and any associated (aa) occupation of space in the <u>common marine and coastal area</u> ; (ab) placement of temporary structures;	32	management area Estuaries Unmodified Estuaries Modified Open Coast Port	Controlled	<ul> <li>(I) the activity does not have a significant adverse effect on the values associated with taonga species identified in Schedule 4C [Taonga species]. <sup>(61)</sup></li> <li>(a) The activity does not exclude, or effectively exclude, public access from areas of the coastal marine area over 10 ha or from more than 320 m along the length of the foreshore:</li> <li>(b) the activity does not have an adverse effect on the values associated with historic heritage identified in Schedule 5<u>A and B</u> (<sup>41)</sup> [Historic heritage]; and</li> <li>(c) the activity does not have an adverse effect on significant indigenous biodiversity, any threatened or at risk, or regionally distinctive species, or any rare and uncommon ecosystem type</li> </ul>	<ul> <li>Control is reserved over:</li> <li>(a) location, method, timing and notification of works;</li> <li>(b) design, construction and decommissioning of structures;</li> <li>(c) effects on other authorised structures or activities;</li> <li>(d) sediment movement and erosion;</li> </ul>	General           Policies           1 to 21           and           Activity-based           Policies           22, 28, 30, 31,           32, 38, 39, 40,           41, 42, 47, 49
<ul> <li>(a) pracement of temporary structures;</li> <li>(a) noise;</li> <li>(b) disturbance of the foreshore or seabed;</li> <li>(c) deposition in, on or under the foreshore or seabed; and</li> <li>(d) discharge of sediment and does not come within or comply with Rule 31.</li> </ul>				<ul> <li>including those identified in Schedule 4A [Significant indigenous biodiversityspecies and ecosystems]; <sup>(29)</sup> and</li> <li>(d) the activity does not have a significant adverse effect on the values associated with taonga species identified in Schedule 4C [Taonga species]. <sup>(61)</sup></li> </ul>	<ul> <li>(e) effects on water quality;</li> <li>(f) effects on ecological natural character, features and landscapes values (43)</li> <li>(fa) effects on indigenous biodiversity (43) values;</li> <li>(g) effects on <u>cultural and historic, cultural and amenity heritage</u> values;</li> <li>(h) effects on <u>amenity values, including surf breaks;</u></li> <li>(i) effects of accupation on public.</li> </ul>	41, 42, 47, 49
Note: If the activity does not <u>come within or</u> meet the standards, terms and conditions in this Rule refer to Rule <u>32 or Rule</u> 33 or <u>Rule</u> <u>34</u> <sup>(29)</sup> depending on the coastal management area involved.					<ul> <li>(i) effects of occupation on public access;</li> <li>(j) effects on navigation;</li> <li>(k) effects of noise and light;</li> <li>(l) monitoring and information requirements;</li> <li>(m) duration of consent; and</li> <li>(n) review of consent conditions.</li> <li>Resource consent applications under this Rule will not be publicly notified but may be limited notified. <sup>(32)</sup> (<sup>61)</sup></li> </ul>	

ona

#### Other drilling, structure placement or erection or placement or temporary military training activities (29) not provided for in Rules 18 to 32

Activity	Rule	Coastal management area	Classification	Standards/terms/conditions	Matters of cControl/discretionnotification (32) (61)	Policy reference
Other drilling, sStructure placement or erection or placement temporary military training activities (29)         and any associated:         (a) occupation of space in the common marine and coastal area         (b) noise:         (c) disturbance of the foreshore or seabed:         (d) deposition in, on or under the foreshore or seabed:         (d) deposition in, on or under the foreshore or seabed:         (e) discharge of sediment (29)         and does not come within or comply with Rules 18 to 32, or any other Rule in this Plan or the Resource Management (National Environmental Standards for Electricity Transmission Activities)         Regulations 2009 (Appendix 6). (26)	33	Estuaries Modified Open Coast Port	Discretionary			General Policies 1 to 21 and Activity-based Policies 31, 32, 33, 34, 35, 39, 49
Other drilling, sStructure placement, erection, or placement temporary military training activities (29)         and any associated:         (a)       occupation of space in the common marine and coastal area         (b)       noise:         (c)       disturbance of the foreshore or seabed;         (d)       deposition in, on or under the foreshore or seabed; and         (e)       discharge of sediment (29)         and does not come within or comply with Rules 18 to 32 <del>, any other Rule in this Plan or the Resource Management</del>	34	Outstanding Value Estuaries Unmodified	Non-complying			General Policies 1 to 21 and Activity-based Policies 31, 32, 33, 34, 35, 39, 49

Activity	Rule	Coastal management area	Classification	Standards/terms/conditions	<u>Matters of c</u> Control/ <u>discretion</u> notification (32) (61)	Policy reference
(National Environmental Standards for Electricity Transmission Activities) Regulations 2009 (Appendix 6). <sup>(26)</sup>						



#### Structure maintenance, repair or minor alteration or minor extension (32) (43)

Activity	Rule	Coastal management area	Classification	Standards/terms/conditions	Matters of cControl/discretionnotification (32) (61)	Policy reference
<ul> <li>Aaintenance, minor alteration or minor extension of an e Existing lawfully istabilished structure maintenance, epair or minor alteration (21) (32) (43) (45) (46) and any associated:</li> <li>a) occupation of space in the common marine and coastal area;</li> <li>b) disturbance of the foreshore or seabed;</li> <li>c) deposition in, on or under the foreshore or seabed;</li> <li>c) deposition in, on or under the foreshore or seabed;</li> <li>d) discharge of sediment excluding activities regulated by the Resource Management (National Environmental Standards for Electricity Transmission Activities) Regulations (2009 (Appendix 6). (26)</li> <li>kole (1): If the activity does not come within or meet the standards, terms and conditions in his Rule refer to Rule 37 for network utility structures, Rule 40 for Port structures, and Rule 42 or Rule 43 for other structures and environment area involved.</li> </ul>	35	Outstanding Value Estuaries Unmodified Open Coast Port <sup>(32)</sup> <sup>(46)</sup>	Permitted	<ul> <li>(a) size of Minor extensions are incidental to maintenance or alteration activities and the structure, including length, width and height, does not increase beyond <u>5% of</u> the original size; <sup>(32)</sup></li> <li>(aa) except for existing communications cables, or electricity transmission or distribution lines where these activityles does not result cause in an increase in the design voltage <u>above 33kV</u> <sup>(46)</sup> and the new or altered cables or lines are not lower in height above the foreshore or seabed;</li> <li>(b) materials used match the existing materials in form and appearance;</li> <li>(c) for structures identified in Schedule 5<u>A and B</u> <sup>(41)</sup> [Historic heritage]: <ul> <li>(i) there are no changes to the existing surface treatment of fabric, painting of any previously unpainted surface, or the rendering of any previously unrendered surface;</li> <li>(ii) there are no changes to the design, texture, or form of the fabric; and</li> <li>(iii) there is no abrasive or high-pressure cleaning method, such as sand or water blasting, used;</li> <li>(d) after reasonable mixing, any discharge does not give rise to: <ul> <li>(i) any conspicuous change of colour or visual clarity; or</li> <li>(ii) any emission of objectionable odour;</li> </ul> </li> <li>(e) the extent of disturbance of the foreshore and seabed is limited to the minimum required to undertake the activity and is restored to its previous state 48 hours following the completion of the activity (29)</li> <li>(f) the activity complies with general standards in Section 8.6;</li> <li>(g) the activity does not have an adverse effect on <u>significant indigenous biodiversity, any threatened or at risk, or regionally distinctive species, or any rare and uncommon ecosystem type</u></li> </ul></li></ul>		

Activity	Rule	Coastal management area	Classification	Standards/terms/conditions	<u>Matters of c</u> Control/ <u>discretion</u> notification (32) (61)	Policy reference
				<ul> <li>including those identified in Schedule 4A [Significant indigenous biodiversityspecies and ecosystems]; (29); and</li> <li>(ga) the activity does not have a significant adverse effect on the values associated with taonga species identified in Schedule 4C [Taonga species]; and (61)</li> <li>(h) Taranaki Regional Council is informed of the activity at least five working days before commencement by entering details of the activity at <u>www.trc.govt.nz/informcouncil</u>.</li> </ul>		

# Hard-protection structure repair, alteration, extension or removal and replacement (32) (43) (59)

Activity	Rule	Coastal management area	<b>Classification</b>	Standards/terms/conditions	Control/notification	Policy reference
Existing lawfully established hard protection structure repair, alteration, extension or removal and replacement and any associated: occupation of space in the common marine and coastal area; disturbance of the foreshore or seabed; deposition in, on or under the foreshore or seabed; and discharge of sediment	<del>36</del>	Outstanding Value Estuaries Unmodified Estuaries Modified Open Coast Port	<del>Discretionary</del>			General Policies 1-to-21 and Activity based Policies 22, 31, 32, 33, 34, 35, 36, 37, 38, 39, 40, 41, 42, 44, 45, 46, 49



#### Maintenance, (45) (46) alteration or extension of a nNetwork utility structure repair, alteration or extension

Management         State         Estuates benoted         Controlled         (a)         In additive fucures to enable the safe and effect cardition of unity operations: (a)         Controller segmend of unity operations: (b)         Controller segmend of unity operations: (b)         Controller segmend of unity operations: (b)         Controller segmend of unity operations: (c)         Controller segmend
Resource Management (National

Activity	Rule	Coastal management area	Classification	Standards/terms/conditions	Matters of cControl/discretionnotification (32) (61)	Policy reference
Environmental Standards for Electricity Transmission Activities) ) Regulations 2009 (Appendix 6). <sup>(26)</sup> Note: If the activity does not <u>come within or</u> meet the standards, terms and conditions in this Rule refer to <u>Rule 37A if the activity relates</u> <u>to a network utility structure. or</u> Rule 42 or Rule 43 depending on the coastal management area involved.						
<ul> <li>Maintenance, alteration or extension of a lawfully established network utility structure</li> <li>and any associated:</li> <li>(a) occupation of space in the common marine and coastal area;</li> <li>(b) disturbance of the foreshore or seabed;</li> <li>(c) deposition in, on or under the foreshore or seabed; and</li> <li>(d) discharge of sediment</li> <li>and does not come within or comply with Rules 35 or 37. (40) (32)</li> </ul>	<u>37A</u>	Outstanding Value Estuaries Unmodified Estuaries Modified Open Coast	<u>Restricted</u> <u>discretionary</u>		Discretion is reserved over:(a)location, method, timing and notification of works:(b)design, construction, maintenance and decommissioning of structure:(c)effects on other authorised structures or activities:(d)sediment movement and erosion:(e)effects on water quality:(f)effects on natural character, features and landscapes values(fa)effects on indigenous biodiversity values:(g)effects on cultural and historic,-heritage values:(h)effects on amenity values, including surf breaks:(i)effects of occupation on public access:(j)effects on navigation: (k)(k)effects of noise and light;(l)monitoring and information requirements;(m)duration of consent; and	<u>General</u> <u>Policies</u> <u>1 to 21</u> <u>and</u> <u>Activity-based</u> <u>Policies</u> <u>22, 31, 32, 36,</u> <u>34, 37, 39, 40,</u> <u>41, 42, 44, 49</u>
		AND A	8.000	Miles 48		

ional ru

Activity	Rule	Coastal management area	Classification	Standards/terms/conditions	<u>Matters of c</u> Control/ <u>discretion</u> notification (32) (61)	Policy reference
					(n) review of consent conditions.	



# Structure removal and replacement <sup>(21) (43)</sup>

Activity	Rule	Coastal management area	Classification	Standards/terms/conditions Control/notification	Policy reference
<ul> <li>Existing lawfully established structure removal and replacement excluding:</li> <li>(a) Waitara and Pătea River control arms;</li> <li>(b) Main Breakwater or Lee Breakwater:</li> <li>(c) petroleum production installations and pipelines;</li> <li>(d) hard protection structures; and</li> <li>(e) bridges</li> <li>and any associated:</li> <li>(a) occupation of space in the common marine and coastal area;</li> <li>(b) disturbance of the foreshore or seabed;</li> <li>(c) deposition in, on or under the foreshore or seabed; and</li> <li>(d) discharge of sediment</li> <li>excluding activities regulated by the Resource Management (National Environmental Standards for Electricity Transmission Activities) Regulations 2009 (Appendix 6).</li> <li>Note (1): Iwi authorities that have requested to be informed of this activity will be advised by the Council.</li> </ul>	38	Outstanding Value Estuaries Unmodified Estuaries Modified Open Coast Port	Permitted	<ul> <li>(a) the replacement structure has a functional need or operational requirement to be located in the coastal marine area:</li> <li>(b) the activity does not require the use of explosives:</li> <li>(c) the extent of disturbance of the foreshore and seabed is limited to the minimum required to undertake the activity.</li> <li>(d) replacement structure maintains the form of the original structure with no increase in length, width or height, or increase in adverse effects:</li> <li>(e) materials used match the existing materials in form and appearance and have comparable effects:</li> <li>(f) the replacement structure is built in the same location as the original structure.</li> <li>(g) the existing structure is removed completely with no waste being placed into the coastal marine area.</li> <li>(h) the activity complies with the general standards in Section 8.6:</li> <li>(i) structure is not located within any historic heritage site identified in Schedule 5-[Historic heritage] or any other archaeological site.</li> <li>(j) structure is not located at any site identified in Schedules 5-[Sites of geological significance];</li> <li>(k) the activity does not have an adverse effect on any threatened or at risk, or regionally distinctive species, or any rare and uncommon ecosystem type including those Identified in Schedule 4A [Significan species and accosystems];</li> <li>(i) Taranaki Regional Council is informed of the activity at twww.trc.govt.nz/inform.council.</li> </ul>	

COASTAL PLAN FOR TARANAKI

#### Port wharves or breakwaters and attached structures, maintenance, repair or alteration <sup>(32)</sup>

Activity	Rule	Coastal management area	Classification	Standards/terms/conditions	Control/notification	Policy reference
<ul> <li>Existing lawfully established structure maintenance, repair or alteration where the activity relates to that part of the wharves or breakwaters that is normally above the water surface including any attached structures, and relates directly to port company operations and any associated:</li> <li>(a) – occupation of space in the common marine and coastal area:</li> <li>(b) – deposition in, on or under the foreshore or seabed: and</li> <li>(c) – discharge of contaminants and does not come within or comply with Rule 35.</li> <li>Note: If the activity does not meet the standards, terms and conditions in this Rule refer to Rule 40.</li> </ul>	<del>39</del>	Port	Permitted	<ul> <li>(a) size of the structure does not increase beyond original size:</li> <li>(b) activity complies with the general standards of Section 8.6;</li> <li>(c) after reasonable mixing any discharge does not give rise to: <ul> <li>(i) any conspicuous oil or grease films, scums or foams, or floatable or suspended materials;</li> <li>(ii) any conspicuous change of colour or visual clarity; or</li> <li>(iii) any emission of objectionable odour;</li> </ul> </li> <li>(d) activity does not have an adverse effect on any threatened or at risk, or regionally distinctive species, or any rare and uncommon ecosystem type including those identified in Schedule 4A [Significant species and ecosystems];</li> <li>(e) Taranaki Regional Council is informed of the activity at least five working days before commencement by entering details of the activity at <u>www.trc.govt.nz/informcouncil.</u></li> </ul>		

## Maintenance, alteration or extension of Port structures (32)

Activity	Rule	Coastal management area	Classification	Standards/terms/conditions     Matters of cControl/discretionnotification (32) (61)	Policy reference
<ul> <li>Maintenance, alteration or extension of an eExisting <sup>(46)</sup> lawfully established structure maintenance, repair or alteration within the Port <sup>(21)</sup> <sup>(22)</sup> <sup>(43)</sup> <sup>(45)</sup> where the activity relates to that part of the wharves or breakwaters that is normally above the water surface including any attached structures <u>excluding</u></li> <li>(a) any seaward extension of the Main Breakwater or Lee Breakwater;</li> <li>(b) extension of any structure seaward of the Main Breakwater or Lee Breakwater; or within 200 m perpendicular from mean high water springs of Ngāmotu Beach; <sup>(32)</sup></li> <li>and any associated:</li> <li>(a) occupation of space in the common marine and coastal area;</li> <li>(b) disturbance of the foreshore or seabed;</li> <li>(c) deposition in, on or under the foreshore or seabed; and</li> <li>(d) discharge of sedimentscontaminants and activity does not come within or comply with Rule 3<u>5</u>9. <sup>(21)</sup> <sup>(22)</sup> <sup>(43)</sup> <sup>(45)</sup> <sup>(46)</sup></li> <li>Note: If the activity does not meet the standards, terms and conditions in this Rule refer to Rule 420A.</li> </ul>	40	Port	Controlled	<ul> <li>than 50m, or, for other port structures, the structure envelope, including length, width and height, does not increase beyond 10% of the original size within a five year periodisze of the structure does not increase beyond original size; and <sup>(29)</sup></li> <li>(a) the activity does not have an adverse effect on significant indigenous biodiversity, any threatened or at risk, or regionally distinctive species, or any rare and uncommon ecosystem type including those identified in Schedule 4A [Significant indigenous</li> <li>(d) effects on water quality;</li> </ul>	General Policies 1 to 21 and ctivity-based Policies 2, 31, <u>34,</u> <sup>(32)</sup> 5, 37, 39, 40, 1, 42, 44, 49
Maintenance, alteration or extension of an existing lawfully established structure within the Port	<u>40A</u>	<u>Port</u>	Restricted discretionary	Discretion is reserved over:	<u>General</u> <u>Policies</u>

Activity	Rule	Coastal management area	Classification	Standards/terms/conditions	<u>Matters of</u> <u>cControl/discretionnotification (32) (61)</u>	Policy reference
and any associated:         (a)       occupation of space in the common marine and coastal area;         (b)       disturbance of the foreshore or seabed;         (c)       deposition in, on or under the foreshore or seabed; and         (d)       discharge of sediment         and does not come within or comply with Rules 35 or 40. (32)					<ul> <li>(a) location, method, timing and notification of works:</li> <li>(b) design, construction, maintenance and methods available for decommissioning of structure;</li> <li>(c) effects on other authorised structures or activities;</li> <li>(d) sediment movement and erosion;</li> <li>(e) effects on natural character, features and landscapes values</li> <li>(g) effects on indigenous biodiversity values;</li> <li>(h) effects on cultural and historic, heritage values;</li> <li>(i) effects of occupation on public access;</li> <li>(k) effects of noise and light;</li> <li>(m) monitoring and information requirements;</li> <li>(n) duration of consent; and</li> <li>(o) review of consent conditions.</li> </ul>	<u>1 to 21</u> and <u>Activity-based</u> <u>Policies</u> 22, 31, 32, 33, 34, 35, 36, 37, 38, 39, 40, 41, 42, 44, 45, 46, <u>49</u>



## Port launching mooring or berthing structure repair, alteration or extension <sup>(32)</sup>

Activity	Rule	Coastal management area	Classification	Standards/terms/conditions	Control/notification	Policy reference
<ul> <li>Existing lawfully established launching, nooring or berthing structure repair, itteration or extension excluding:</li> <li>a) any seaward extension of the Main Breakwater or Lee Breakwater;</li> <li>b) extension of any structure seaward of the Main Breakwater or Lee Breakwater or Lee Breakwater; or within 200 m perpendicular from mean high water springs of Ngāmotu Beach;</li> <li>c) extension of any structure 50 m or more in a horizontal projection; and</li> <li>d) any structure that interferes with the New Plymouth Airport Flight Path Protection Surfaces shown in Appendix 3</li> <li>and any associated:</li> <li>a) occupation of space in the common marine and coastal area;</li> <li>b) disturbance of the foreshore or seabed;</li> <li>c) deposition in, on or under the foreshore or seabed; and</li> <li>d) discharge of sediment ind activity does not come within or comply with Rules 36, 37, 38, 39 or 40.</li> </ul>	41	Port	Controlled	<ul> <li>(a) activity does not have an adverse effect on any threatened or at risk, or regionally distinctive species, or any rare and uncommon ecosystem type including those identified in Schedule 4A [Significant indigenous biodiversity];</li> <li>(b) structure does not have an adverse effect on the values associated with historic heritage identified in Schedule 5 [Historic heritage]; and</li> <li>(c) structure, when completed, does not prevent reasonable navigation between any existing launching, mooring or berthing facility and the Port entrance.</li> </ul>	<ul> <li>Control is reserved over:</li> <li>(a) location, method, timing and notification of works:</li> <li>(b) design, construction, maintenance and decommissioning of structure:</li> <li>(c) effects on other authorised structures or activities:</li> <li>(d) sediment movement and erosion;</li> <li>(e) effects on water quality;</li> <li>(f) effects on ecological values;</li> <li>(g) effects on historic and amenity values;</li> <li>(h) effects on surf breaks;</li> <li>(i) effects of occupation on public access;</li> <li>(j) effects of noise and light;</li> <li>(l) monitoring and information requirements;</li> <li>(m) duration of consent; and</li> <li>(n) review of consent conditions.</li> <li>Resource consent applications under this Rule will not be publicly notified but may be limited notified.</li> </ul>	General Policies 1 to 21 and Activity based Policies 22, 31, 36, 37, 39, 40, 41, 42, 44, 49

# Other structure maintenance, repair, alteration, or extension or removal and replacement not provided for in Rules 35 to 41 (21) (32) (43)

Activity	Rule	Coastal management area	Classification	Standards/terms/conditions	<u>Matters of</u> <u>c</u> Control/ <u>discretion</u> notification <sup>(32) (61)</sup>	Policy reference
<ul> <li>Structure maintenance, repair, <sup>(45)</sup> <sup>(46)</sup></li> <li>alteration, extension or removal and replacement <sup>(21)</sup> <sup>(43)</sup> and any related occupation of the common marine and coastal area</li> <li>and any associated:</li> <li>(a) occupation of space in the common marine and coastal area;</li> <li>(b) disturbance of the foreshore or seabed;</li> <li>(c) deposition in, on or under the foreshore or seabed; and</li> <li>(d) discharge of sediment</li> <li>and the activity or structure does not come within or comply with any of Rules 35 to 41 or the Resource Management (National Environmental Standards for Electricity Transmission Activities) Regulations 2009 (Appendix 6). <sup>(26)</sup></li> </ul>	42	Estuaries Modified Open Coast Port	Discretionary			General Policies 1 to 21 and Activity-based Policies 36, 37, 38
<ul> <li>Structure maintenance, repair, <sup>(45)</sup> (<sup>46)</sup> alteration, extension or removal and replacement.<sup>(21)</sup> (<sup>43)</sup> and any related occupation of the common marine and coastal area and any associated:</li> <li>(a) occupation of space in the common marine and coastal area;</li> <li>(b) disturbance of the foreshore or seabed;</li> <li>(c) deposition in, on or under the foreshore or seabed; and</li> </ul>	43	Outstanding Value Estuaries Unmodified	Non-complying			General Policies 1 to 21 and Activity-based Policies 36, 37, 38

(d) discharge of sediment

Activity	Rule	Coastal management area	Classification	Standards/terms/conditions	<u>Matters of</u> <u>c</u> Control/ <u>discretion</u> notification <sup>(32) (61)</sup>	Policy reference
and the activity or structure does not come within or comply with any of Rules 35 to 41 or the Resource Management (National Environmental Standards for Electricity Transmission Activities) Regulations 2009 (Appendix 6). <sup>(26)</sup>						



# Removal and demolition of a sStructure removal and demolition

Activity	Rule	Coastal management area	Classification	Standards/terms/conditions	Matters of cControl/discretionnotification (32) (61)	Policy reference
<ul> <li>Removal and demolition of a <u>s</u>Structure emoval and demolition that does not involve the use of explosives, excluding:</li> <li>a) Waitara and Pātea river control arms;</li> <li>b) Main Breakwater or Lee Breakwater;</li> <li>c) petroleum production installations and <u>associated pipelines;</u></li> <li>d) hard protection structures; and</li> <li>e) bridges</li> <li>and any associated:</li> <li>f) occupation of space in the common marine and coastal area;</li> <li>g) disturbance of the foreshore or seabed;</li> <li>h) deposition in, on or under the foreshore or seabed;</li> <li>h) deposition in, on or under the sculuding activities regulated by the Resource Management (National Environmental Standards for Electricity Fransmission Activities) Regulations 2009 (Appendix 6), <sup>(26)</sup></li> <li>Note (1): If the activity does not <u>come within or meet the standards, terms and conditions in his Rule refer to Rule 45</u>.</li> </ul>	44	Outstanding Value Estuaries Unmodified Open Coast Port	Permitted	<ul> <li>(a) the extent of Delisturbance of the foreshore and seabed is limited to the minimum required to undertake the activity and is restored to its previous state 48 hours following the completion of the activity: <sup>(27)</sup></li> <li>(b) the structure to be removed is removed completely with no waste remnant material being placed into the coastal marine area:</li> <li>(c) the activityremoval or demolition of structure does not significantly affect sediment movement or lead to increased erosion or scour;</li> <li>(d) the activity complies with the general standards in Section 8.6:</li> <li>(e) the activity does not have an adverse effect on significant indigenous biodiversity, any threatened or at risk, or regionally distinctive species, or any rare and uncommon ecosystem type including those identified in Schedule 4A [Significant indigenous biodiversity species and occeystems]; <sup>(29)</sup> and</li> <li>(f) the activity does not have a significant adverse effect on the values associated with tanga species identified in Schedule 4A [Significant indigenous biodiversity species and occeystems]; <sup>(29)</sup> and</li> <li>(fa) the activity does not have a significant adverse effect on the values associated with tanga species identified in Schedule 4C [Taonqa species<sup>(61)</sup>]</li> <li>(g) Taranaki Regional Council is informed of the activity at least five working days before commencement by entering details of the activity at <u>www.trc.govt.nz/informcouncil</u>.</li> </ul>		

1 - A -

ona

Activity	Rule	Coastal management area	Classification	Standards/terms/conditions	Matters of cControl/discretionnotification (32) (61)	Policy reference
<ul> <li>Structure <u>R</u>removal and demolition <u>of a structure</u> excluding:</li> <li>(a) Waitara and Pâtea River control arms;</li> <li>(b) Main Breakwater or Lee Breakwater; and</li> <li>(c) petroleum production installations and <u>associated</u> pipelines;</li> <li>and any associated:</li> <li>(a) occupation of space in the common marine and coastal area;</li> <li>(b) disturbance of the foreshore or seabed;</li> <li>(c) deposition in, on or under the foreshore or seabed; and</li> <li>(d) discharge of contaminants</li> <li>and the activity does not come within or comply with Rule 4<u>4</u>5 <sup>(29)</sup> <sup>(32)</sup> or the Resource Management (National Environmental Standards for Electricity Transmission Activities) Regulations 1998 (Appendix 5). <sup>(26)</sup></li> <li>Note: If the activity does not come within or meet the standards, terms and conditions in this Rule refer to Rule 46.</li> </ul>	45	Outstanding Value Estuaries Unmodified Open Coast Port	Controlled	<ul> <li>(aa) The activity does not have an adverse effect on significant indigenous biodiversity, including those identified in Schedule 4. [Significant indigenous biodiversity]: <sup>(29)</sup> <sup>(43)</sup></li> <li>(ab) activity does not have a significant adverse effect on the values associated with taonga species identified in Schedule 4C. ITaonga species]: <sup>(61)</sup> and</li> <li>(a) the activitystructure is not located within any historic heritage site identified in Schedule 5<u>A and B</u> <sup>(41)</sup> [Historic heritage] or any other archaeological site.</li> </ul>	Control is reserved over: (a) location, method, timing and notification of works; (b) effects on other authorised structures or activities; (c) sediment movement and erosion; (d) effects on water quality; (e) effects on ecological natural character, features and landscapes values <sup>(43)</sup> (e) effects on indigenous biodiversity <sup>(43)</sup> values; (f) effects on <u>cultural and</u> historic, <u>cultural</u> and amenity heritage values; (g) effects on <u>amenity values</u> , including surf breaks; (h) effects on cocupation on public access; (i) effects on navigation; (j) effects on navigation; (j) effects of noise and light; (k) monitoring and information requirements; (l) duration of consent; and (m) review of consent conditions. Resource consent applications under this Rule will not be publicly notified but may be limited notified. <sup>(22) (61)</sup>	General Policies 1 to 21 and Activity-based Policies 22, 38, 40, 41, 42, 44, 49



Activity	Rule	Coastal management area	Classification	Standards/terms/conditions	<u>Matters of c</u> Control/ <u>discretion</u> notification (32) (61)	Policy reference
<ul> <li>Structure-Rremoval and demolition of a structure and any associated:</li> <li>(a) occupation of space in the common marine and coastal area;</li> <li>(b) disturbance of the foreshore or seabed;</li> <li>(c) deposition in, on or under the foreshore or seabed; and</li> <li>(d) discharge of contaminants and the activity does not come within or comply with Rules 44, or 45 or the Resource Management (National Environmental Standards for Electricity Transmission Activities) Regulations 1998 (Appendix 5). <sup>(26)</sup></li> </ul>	46	Outstanding Value Estuaries Unmodified Estuaries Modified Open Coast Port	Discretionary			General Policies 1 to 21 and Activity-based Policies 22, 38, 40, 41, 42, 44, 49



# Community, recreational or sporting activity

Activity	Rule	Coastal management area	Classification	Standards/terms/conditions	<u>Matters of c</u> Control/ <u>discretion</u> notification (32) (61)	Policy reference
Temporary occupation of the common marine area for the purpose of a geommunity, recreational or sporting activity involving temporary occupation of the common marine and coastal area and any associated: (a) disturbance of the foreshore or seabed. Note (1): If the activity does not come within or meet the standards, terms and conditions in this Rule refer to Rule 50. <sup>(43)</sup> Note (2): Wi authorities that have requested to be informed of this activity will be advised by the Council. <sup>(41)</sup>	47	Outstanding Value Estuaries Unmodified Open Coast Port	Permitted	<ul> <li>(a) The activity does not have an adverse effect on significant indigenous biodiversity, any threatened or at risk, or regionally distinctive species, or any rare and uncommon ecosystem type including those identified in Schedule 4A [Significant indigenous biodiversityspecies and ecosystems]; <sup>(9)</sup></li> <li>(aa) The activity does not have a significant adverse effect on the values associated with taonga species identified in Schedule 4C [Taonga species; <sup>(61)</sup></li> <li>(b) the activity does not have an adverse effect on the values associated with historic heritage identified in Schedule <u>5A and B</u> <sup>(41)</sup> [Historic heritage];</li> <li>(c) the activity does not present a hazard to navigation and shipping;</li> <li>(d) the activity does not involve disturbance of the foreshore or seabed or other works that will have an effect that lasts longer than four high tides after the conclusion of the event;</li> <li>(f) the details of the activity, along with any restrictions imposed on the use of the area, are published in a newspaper circulating in the entire area likely to be affected by the activity at least 14 days prior to the event;</li> <li>(g) Taranaki Regional Council is informed of the activity at least five working days prior to the activity commencing;</li> <li>(i) signs are located at the site of the activity notifying the public of the details of the activity, any restrictions imposed on the use of the area and contact information of the organiser for at least the seven working days prior to the activity commencing;</li> <li>(j) the activity does not restrict public access or exclude the public for a period of longer than four consecutive days;</li> </ul>		

COASTAL PLAN FOR TARANAKI

Activity	Rule	Coastal management area	Classification	Standards/terms/conditions	<u>Matters of c</u> Control/ <u>discretion</u> notification (32) (61)	Policy reference
				<ul> <li>(k) all litter and other refuse attributable to the activity is removed from the area of the activity on a daily basis;</li> <li>(l) activity occupies an area extending seaward that runs no more than 300 m along or parallel to the line of mean high water spring at any time; and</li> <li>(m) activity does not hinder the operational requirements of emergency services including the coastguard, police and surf lifesaving.</li> </ul>		



# **Continued occupation**

Activity	Rule	Coastal management area	Classification	Standards/terms/conditions     Matters of <u>c</u> Control/discretionnotification <sup>(32) (61)</sup>	Policy reference
Continued occupation of the common marine and coastal area, with an existing lawfully established structure, where the occupation was a permitted activity at the time of placement or erection.	48	Outstanding Value Estuaries Unmodified Estuaries Modified Open Coast Port	Permitted	<ul> <li>(a) The structure is being used for its originally permitted <sup>(43)</sup> purpose;</li> <li>(b) the structure does not cause erosion or scour;</li> <li>(c) the structure does not have an adverse effect on significant indigenous biodiversity, including those identified in Schedule 4 [Significant indigenous biodiversity]: and</li> <li>(d) the structure does not have a significant adverse effect on the values associated with taonga species identified in Schedule 4C [Taonga species]. <sup>(40)</sup> <sup>(41)</sup></li> </ul>	



Activity	Rule	Coastal management area	Classification	Standards/terms/conditions	Matters of <u>c</u> Control/ <u>discretion</u> notification <sup>(32) (61)</sup>	Policy reference
Continued occupation of the common marine and coastal area with an existing lawfully established structure after its consent expires, where the occupation was a controlled activity at the time of placement or erection.	49	Outstanding Value Estuaries Unmodified Open Coast Port	Controlled	(a) The structure is being used for its originally consented purpose.	<ul> <li>(a) maintenance and decommissioning of structure;</li> <li>(b) effects on other authorised structures or activities;</li> <li>(c) sediment movement and erosion;</li> <li>(d) effects on water quality;</li> <li>(e) effects on ecological natural character, features and landscapes values <sup>(43)</sup></li> <li>(ee) effects on indigenous biodiversity <sup>(43)</sup> values;</li> <li>(f) effects on cultural and historic, cultural and amenity heritage values;</li> <li>(g) effects on amenity values, including surf breaks;</li> <li>(h) effects of occupation on public access;</li> <li>(i) effects of noise and light;</li> <li>(k) monitoring and information requirements;</li> <li>(l) duration of consent; and</li> <li>(m) review of consent conditions.</li> <li>Resource consent applications under this Rule will not be publicly notified but may be limited notified, <sup>(22) (61)</sup></li> </ul>	General Policies 1 to 21 and Activity-based Policies 22, 29, 30, 31, 32, 39, 49



# Other occupation that is not provided for in Rules 47 to 49

Activity	Rule	Coastal management area	Classification	Standards/terms/conditions	<u>Matters of c</u> Control/ <u>discretion</u> nolification (32) (61)	Policy reference
Occupation of the common marine and coastal area and the activity does not come within or comply with Rules 47 to 50 <u>49</u> <sup>(29)</sup> <sup>(32)</sup> or any other Rule in this Plan or the Resource Management (National Environmental Standards for Electricity Transmission Activities) Regulations 1998 (Appendix 5). <sup>(26)</sup>	50	Outstanding Value Estuaries Unmodified Estuaries Modified Open Coast Port	Discretionary			General Policies 1 to 21 and Activity-based Policies 31, 32, 39



# 8.3 Disturbance, deposition and extraction

# Clearance of outfalls, culverts and intake structures

Activity	Rule	Coastal management area	Classification	Standards/terms/conditions	<u>Matters of c</u> Control/ <u>discretion</u> notification (32) (61)	Policy reference
<ul> <li>Disturbance and deposition of material on the foreshore or seabed for the purpose of celearance of lawfully established <sup>(43)</sup> outfalls, culverts and intake structures or boat ramp involving disturbance of the foreshore or seabed and deposition of materials onto the foreshore or seabed and any associated:</li> <li>(a) occupation of space in the common marine and coastal area; and</li> <li>(b) discharge of sediment contaminants.</li> </ul> Note: If the activity does not <u>come within or</u> meet the standards, terms and conditions in this Rule refer to Rule 60 or Rule 61 depending on the coastal management area involved.	51	Outstanding Value Estuaries Unmodified Estuaries Modified Open Coast Port	Permitted	<ul> <li>(a) <u>The activitydisturbance</u> is for the purpose of removing accumulated sediment that is adversely affecting the use and performance of a culvert, outfall or intake structure;</li> <li>(aa) the activity does not have an adverse effect on significant indigenous biodiversity, including those identified in Schedule 4 [Significant indigenous biodiversity]. <sup>(40)</sup> <sup>(43)</sup> <sup>(58)</sup> <sup>(61)</sup></li> <li>(ab) the activity does not have a significant adverse effect on the values associated with taonga species identified in Schedule 4C [Taonga species]. <sup>(40)</sup> <sup>(61)</sup></li> <li>(ac) the activity does not have an adverse effect on the values associated with historic heritage identified in Schedule 5A and B [Historic heritage]; <sup>(40)</sup> <sup>(61)</sup> <sup>(61)</sup></li> <li>(b) amount of material removed is the minimum necessary to allow reasonable use of the structure;</li> <li>(c) material removed is placed on foreshore or seabed that consists of the same type of material;</li> <li>(d) the activity complies with the general standards in Section 8.6; and</li> <li>(e) the activity is completed in the minimum time and extent necessary, and does not restrict public access for more than 2472 hours <sup>(47)</sup>.</li> </ul>		



# Collection of benthic grab samples Disturbance for sampling or monitoring

Activity	Rule	Coastal management area	Classification	Standards/terms/conditions	<u>Matters of</u> <u>c</u> Control/ <u>discretion</u> notification <sup>(32) (61)</sup>	Policy reference
<ul> <li>Disturbance drilling and removal of naterial in, on, under or over the preshore or seabed for the purpose of Collection of benthic grab samples for scientific or monitoring purposes involving disturbance of the foreshore or seabed and removal of natural material from the foreshore or seabed and any associated:</li> <li>a) deposition of materials onto the foreshore or seabed;</li> <li>b) occupation of space in the common marine and coastal area; and</li> <li>c) discharge of sediment;</li> <li>d) taking of water incidental to the drilling process; and</li> <li>e) noise. (4) (32)</li> </ul> Note (1): If the activity does not come within or neet the standards, terms and conditions in this Rule refor to Rule 4925A or Rule 4125B Repending on the coastal management area anvolved.	52	Outstanding Value         Estuaries Unmodified         Estuaries Modified         Open Coast         Port	Permitted	<ul> <li>(a) <u>DisturbanceSampling</u> is confined to <u>unconsolidated</u> mud, silt, sand, gravel and other fine sediments <u>and associated biota</u>:</li> <li>(b) <u>except for a duplicate sample for verification purposes</u>;</li> <li>(i) spacing between sampling locations is not less than 0.5 km; <u>and</u></li> <li>(ii) (e) recurrent sampling at the same location does not occur more frequently than once every two months;</li> <li>(d) the volume of material removed from a sampling location does not exceed 0.3 m<sup>3</sup>;</li> <li>(e) the area of seabed disturbed at a sampling location does not exceed 3 m<sup>2</sup>;</li> <li>(ea) for drilling;</li> <li>(i) in the Open Coast and Port coastal management areas, the drill hole does not exceed 150 mm in diameter and 20 m in depth; and</li> <li>(ii) in Outstanding Value, Estuaries Unmodified and Estuaries Modified coasal management areas, the drill hole does not exceed 100mm in diameter and 5 m in depth;</li> <li>(eb) for drilling, only water based drilling fluids and muds are used;</li> <li>(ec) the activity complies with general standards in Section 8.6 of this Plan;</li> <li>(f) the activitysampling does not have an adverse effect on the values associated with historic heritage identified in Schedule 5<u>A</u> and <u>B</u> <sup>(es)</sup> [Historic heritage];</li> <li>(g) the activitysampling does not have an adverse effect on significant indigenous biodiversity any threatened or at risk, or regionally distinctive species, or any rare and uncommon ecosystem type, or any sensitive marine benthic habitat <sup>(29)</sup> including those identified in Schedule 4 [Significant indigenous biodiversity] or any reef system; and</li> <li>(ca) the activity does not have a significant adverse effect on the values associated with laonga species identified in Schedule 4C [Taonga species]; and <sup>(en)</sup></li> </ul>		

onal ru

Activity	Rule	Coastal management area	Classification	Standards/terms/conditions	Matters of <u>c</u> Control/ <u>discretion</u> notification <sup>(32) (61)</sup>	Policy reference
Activity          Disturbance, drilling, coring and removal of material in, on, under or over the foreshore or seabed for the purpose of scientific research or monitoring and any associated: <ul> <li>(a) deposition in, on or under the foreshore or seabed:</li> <li>(b) discharge of contaminants into water, into, on or under the foreshore or seabed;</li> <li>(b) discharge of contaminants into water, into, on or under the foreshore or seabed, or into air;</li> <li>(c) taking of water and heat incidental to the drilling process;</li> <li>(d) placement or erection of a casing structure; and</li> <li>(e) noise</li> <li>and does not come within or comply with Rule 52.</li> </ul>	Rule		Classification	Standards/terms/conditions         (h)       Taranaki Regional Council is informed of the scale, location and timing of the activity at least five working days before work commences by entering details of the activity at www.trc.govt.nz/informcouncil.         (a)       Drill hole does not exceed 150 mm in diameter or 50 m in depth:         (b)       except for a duplicate sample for verification purposes, spacing between sampling locations is not less than 0.5km;         (c)       only water-based or synthetic drilling fluids and muds are used;         (d)       the activity complies with the general standards in Section 8.6 of this Plan;         (e)       the activity is not undertaken within any site identified in Schedule 5A and B [Historic heritage];         (f)       the activity does not have an adverse effect on significant indigenous biodiversity; including those identified in Schedule 4 [Significant indigenous biodiversity]: and         (c)       the activity does not have a significant adverse effect on the values associated with taonga species identified in Schedule 4 [C [Taonga species].		
Note (1): this rule does not apply to drilling for exploration or appraisal of hydrocarbons. Refer to Rules 26, 27 and 28 for this activity. Note (2): If the activity does not come within or meet the standards, terms and conditions in this Rule refer to Rule 2587.					<ul> <li>surf breaks:</li> <li>effects of occupation on public access:</li> <li>effects on navigation:</li> <li>effects on navigation:</li> <li>effects of noise and light:</li> <li>monitoring and information requirements:</li> <li>duration of consent: and</li> <li>review of consent conditions.</li> </ul>	

Activity	Rule	Coastal management area	Classification	Standards/terms/conditions	<u>Matters of</u> <u>c</u> Control/ <u>discretion</u> notification <sup>(32) (61)</sup>	Policy reference
Disturbance, drilling, coring and removal of material in, on, under or over the foreshore or seabed for the purpose of scientific research or monitoring         and any associated:         (a)       deposition in, on or under the foreshore or seabed;         (b)       discharge of contaminants into water, into, on or under the foreshore or seabed; or into air; and         (c)       taking of water and heat incidental to the drilling process;         (d)       placement or erection of a casing structure.         Note (1): this rule does not apply to drilling for exploration or appraisal of hydrocarbons.         Refer to Rules 26, 27 and 28 for this activity.         Note (2): If the activity does not come within or meet the standards, terms and conditions in this Rule refer to Rule 27.	<u>52B</u>	Outstanding Value Estuaries Unmodified Open Coast Port	<u>Discretionary</u>			<u>General</u> <u>Policies</u> <u>1 to 21</u> <u>and</u> <u>Activity-based</u> <u>Policies</u> <u>22, 28, 30, 31,</u> <u>32, 36, 37, 38,</u> <u>39, 40, 41, 42,</u> <u>44, 47, 49</u>

110

COASTAL PLAN FOR TARANAKI

### Minor disturbance and removal

Activity	Rule	Coastal management area	Classification	Standards/terms/conditions	<u>Matters of c</u> Control/ <u>discretion</u> notification (32) (61)	Policy reference
<ul> <li>Minor disturbance of the foreshore and seabed for the rRemoval of sand, shell, shingle or other natural material-involving minor disturbance of the foreshore and seabed,</li> <li>and any associated:</li> <li>(a) occupation of space in the common marine and coastal area; and</li> <li>(b) discharge of sedmentcontaminants.</li> </ul> Note: If the activity does not <u>come within or</u> meet the standards, terms and conditions in this Rule refer to Rule 60 or Rule 61 depending on the coastal management area involved.	53	Outstanding Value Estuaries Unmodified Estuaries Modified Open Coast Port	Permitted	<ul> <li>(a) The activity does not have an adverse effect on the values associated with historic heritage identified in Schedule <u>5A and B</u> <sup>[58]</sup> [Historic heritage];</li> <li>(b) the activity does not have an adverse effect on <u>significant</u> indigenous biodiversity, any threatened or at risk, or regionally distinctive species, or any rare and uncommon ecosystem type, or any sensitive marine benthic habitat including those identified in Schedule 4 [Significant indigenous biodiversity/species and ecosystems]; <sup>(29)</sup></li> <li>(ba) the activity does not have an adverse effect on the values associated with taonga species identified in Schedule 4C [Taonga species]; <sup>(61)</sup></li> <li>(c) no more than 0.5 m<sup>3</sup> of sand, shingle, shell or other natural material is taken by a person in a 12 month period;</li> <li>(d) the removal of natural material is not for commercial gain;</li> <li>(e) the area of excavation is smoothed over after the completion of the activity (e.g. no holes left on the foreshore);</li> <li>(f) the extent of the foreshore and seabed disturbance is limited to that required to undertake the activity; and</li> <li>(g) no motorised excavation machinery is used to disturb or remove sand, shingle, shell or other natural material.</li> </ul>		

## Burial of dead animals

Activity Rule	le Coastal management area	Classification	Standards/terms/conditions	<u>Matters of c</u> Control/ <u>discretion</u> notification (32) (61)	Policy reference
Disturbance of the foreshore and seabed and the excavation and deposition of material for the bBurial of dead animals found on the foreshore or seabed, undertaken by the Taranaki Regional Council, a territorial authority, the Department of Conservation, or agents 	4 Outstanding Value Estuaries Unmodified Estuaries Modified Open Coast Port	Permitted	<ul> <li>(a) The activity does not have an adverse effect on the values associated with historic heritage identified in Schedule 5<u>A and B</u> (<sup>41</sup>) [Historic heritage];</li> <li>(b) the activity does not occur at any site identified in 65B [Sites of significance to Māori and associated values] except with express permission of the relevant iwi authority; (<sup>40</sup>) (<sup>68</sup>)</li> <li>(c) the activity complies with the general standards in Section 8.6;</li> <li>(d) the activity does not have an adverse effect on <u>significant</u> indigenous biodiversity, any threatened or at risk, or regionally distinctive species, or any rare and uncommon ecosystem type, or any sensitive marine benthic habitat including those identified in Schedule 4 [Significant indigenous biodiversity/species and ecosystems]; and <sup>(29)</sup></li> <li>(da) the activity does not have a significant adverse effect on the values associated with taonga species identified in Schedule 4C [Taonga species]; and <sup>(61)</sup></li> <li>(e) except for seal, <sup>(29)</sup> where a marine mammal is buried, the relevant iwi authority is notified prior to the burial taking place.</li> </ul>		

COASTAL PLAN FOR TARANAKI

# Dredging and spoil disposal

Activity	Rule	Coastal management area	Classification	Standards/terms/conditions	<u>Matters of c</u> Control/ <u>discretion</u> notification (32) (61)	Policy reference
Disturbance of the seabed for the purpose of mMaintenance or capital dredging to ensure a safe navigational depth within Port Taranaki and its approaches involving disturbance of the seabedand any associated:(a) occupation of space in the common marine and coastal area;(b) discharge of contaminants; and (c) incidental deposition.	55	Port	Discretionary			General Policies 1 to 21 and Activity-based Policies 22, 30, 39, 40, 41, 42, 43, 44, 49
Deposition of natural material <u>, dredged</u> from Port Taranaki or it's approaches, from port dredging on the foreshore or seabed and any associated: (a) occupation of space in the common marine and coastal area; (b) discharge of contaminants; and (c) disturbance of the foreshore or seabed.	56	Open Coast	Discretionary			General Policies 1 to 21 and Activity-based Policies 22, 39, 40, 41, 42, 43, 44, 49

# Beach replenishment

Activity	Rule	Coastal management area	Classification	Standards/terms/conditions	Matters of <u>c</u> Control/ <u>discretion</u> notification <sup>(32) (61)</sup>	Policy reference
Beach replenishment involving deposition of natural material onto the foreshore or seabed and any associated:	57	Open Coast	Discretionary			General Policies 1 to 21
<ul> <li>(a) occupation of space in the common marine and coastal area;</li> <li>(b) discharge of contaminants; and</li> </ul>						and Activity-based
<ul><li>(c) disturbance of the foreshore or seabed</li></ul>						Policies 22, 40, 41, 42, 44, 49
that does not come within or comply with Rule 56.						

# Introduction or planting of exotic plants

Activity	Rule	Coastal management area	Classification	Standards/terms/conditions	Matters of cControl/discretionnotification (32) (61)	Policy reference
Introduction <u>or planting</u> of any exotic plant onto the foreshore or seabed.	58	Estuaries Modified Open Coast	Discretionary			General Policies
		Port				1 to 21 and
						Activity-based Policies
						28
Introduction <u>or planting</u> of any exotic plant onto the foreshore or seabed.	59	Outstanding Value Estuaries Unmodified	Non-complying			General Policies
						1 to 21
						and
						Activity-based Policies
						28

# Other disturbance, damage, destruction, removal or deposition that is not provided for in Rules 51 to 59

Activity	Rule	Coastal management area	Classification	Standards/terms/conditions	<u>Matters of c</u> Control/ <u>discretion</u> notification (32) (61)	Policy reference
<ul> <li>Disturbance, damage or destruction of the foreshore or seabed including any:</li> <li>(a) removal of sand, shell, shingle or other natural material; or</li> <li>(b) deposition of material in, on or under the foreshore or seabed</li> <li>that does not come within or comply with Rules 51 to 59, or any other Rule in this Plan</li> <li>including the deemed rules in the Resource Management (Marine Pollution) Regulations 1998 (Appendix 5) or the Resource Management (National Environmental Standards for Electricity Transmission Activities) Regulations 2009 (Appendix 6). <sup>(26)</sup></li> </ul>	60	Estuaries Modified Open Coast Port	Discretionary			General Policies 1 to 21 and Activity-based Policies 39, 40, 41, 42, 44
<ul> <li>Disturbance, damage or destruction of foreshore or seabed</li> <li>including any:</li> <li>(a) removal of sand, shell, shingle or other natural material; or</li> <li>(b) deposition of material in, on or under the foreshore or seabed</li> <li>that does not come within or comply with Rules 51 to 59, or any other Rule in this Plan including the deemed rules in the <i>Resource Management (Marine Pollution) Regulations 1998</i> (Appendix 5) or the Resource Management (National Environmental Standards for Electricity Transmission Activities)</li> <li>Regulations 2009 (Appendix 6). <sup>(26)</sup></li> </ul>	61	Outstanding Value Estuaries Unmodified	Non-complying			General Policies 1 to 21 and Activity-based Policies 39, 40, 41, 42, 44

# 8.4 Reclamation or drainage

Reclamation or drainage for erosion and flood control within areas of outstanding coastal value and unmodified estuaries

Activity	Rule	Coastal management area	Classification	Standards/terms/conditions	<u>Matters of c</u> Control/ <u>discretion</u> notification (32) (61)	Policy reference
Reclamation or drainage of the foreshore or seabed for the purpose of eErosion control or flood control involving reclamation or draining of the foreshore or seabed	62	Outstanding Value Estuaries Unmodified	Non-complying			General Policies 1 to 21 and
<ul> <li>and any associated:</li> <li>(a) occupation of space in the common marine and coastal area;</li> <li>(b) disturbance or destruction of the foreshore or seabed;</li> </ul>						Activity-based Policies 22, 39, 40, 41, 42, 44, 45, 46, 49
<ul> <li>(c) deposition of material in, on or under the foreshore or seabed; and</li> </ul>						
(d) discharge of contaminants. Note: For reclamation and draining not related to flood control refer to Rule 63.						



# Other reclamation or drainage of the foreshore or seabed that is not provided for in Rule 62

Activity	Rule	Coastal management area	Classification	Standards/terms/conditions	Matters of <u>c</u> Control/discretionnotification <sup>(32) (61)</sup>	Policy reference
Reclamation or draining of the foreshore or seabed that does not come within or comply with Rule 62.	63	Estuaries Modified Open Coast Port	Discretionary			General Policies 1 to 21 and Activity-based Policies 45, 46
Reclamation or draining of the foreshore or seabed that does not come within Rule 62.	64	Outstanding Value Estuaries Unmodified	Prohibited			



# 8.5 Taking or use

# Taking or use of water, heat or energy

Activity	Rule	Coastal management area	Classification	Standards/terms/conditions           Matters of c         Control/discretion           (32) (61)         (32) (61)	Policy reference
Taking or use of coastal water or taking or use of any heat or energy from coastal water, excluding water in estuaries. <i>Note: For estuaries, refer to Rule 66.</i>	65	Outstanding Value Open Coast Port	Permitted	<ul> <li>(a) The activity does not have an adverse effect on any site identified in Schedule 7A [Regionally and nationally significant surf breaks]:</li> <li>(b) the activity does not have an adverse effect on the values associated with historic heritage identified in Schedule 5<u>A and B</u> [Historic heritage]: <sup>(41)</sup></li> <li>(c) the activity does not have an adverse effect on significant indigenous biodiversity, any threatened or at risk, or regionally distinctive species, or any rare and uncommon ecosystem type, or any sensitive marine benthic habitat including those identified in Schedule 4 [Significant indigenous biodiversity/species and ecosystems]; <sup>(29)</sup></li> <li>(ca) the taking or use of water is not at a quantity or rate that would cause significant adverse effect on the values associated with haonga species identified in Schedule 4C. Taonga species]: and <sup>(61)</sup></li> <li>(d) activity complies with the general standards in Section 8.6.</li> </ul>	
Taking or use of water from an estuary or aquifer or taking or use of any heat or energy from water in an estuary or aquifer excluding taking or use of water which is allowed by sections 14(3)(d) or (e) of the <u>Resource Management</u> Act <u>1991.</u>	66	Outstanding Value Estuaries Unmodified Estuaries Modified Open Coast Port	Discretionary		General Policies 1 to 21 and Activity-based Policy 47



# 8.6 General standards

These general standards apply where a rule explicitly states that these standards will be complied with.

# 8.6.1 Height (New Plymouth Airport)

No structure or part of any structure will interfere with the New Plymouth Airport Flight Path Protection Surfaces described in Appendix 3 of the Plan.

# 8.6.2 Light

Light sources will be shielded so that the light source is not directly visible from any residence, vehicle on a public road or ship under navigation, except in the following cases:

- (a) Navigation aids; or
- (b) Lighting required under the Acts of Parliament for the safety of ships or offshore installations and aircraft.

## 8.6.3 Noise

### (a) Port activities

Port activities in the coastal marine area will not create noise that exceeds the following when measured at any point at or landward of the Port Noise Inner Control Boundary (Appendix 6):

- Day-night average sound level over a period of 5 consecutive days shall not exceed 65 dB L<sub>dn</sub>
- On any day between 10pm to 7am the following day shall not exceed 60 dB L<sub>Aeq (9hours)</sub> provided that no single 15 minute sound measurement level shall exceed 65 dB L<sub>Aeq</sub> and 85 dB L<sub>Amax</sub>.

Port activities in the coastal marine area will not create noise that exceeds the following when measured at any point at or landward of the Port Noise <u>Outer</u> <u>Control Boundary</u> (Appendix 6):

 On any day between 10pm to 7am the following day shall not exceed 50 dB L<sub>Aeq</sub> (9hours) provided that no single 15 minute sound measurement level shall exceed 55 dB L<sub>Aeq</sub> and 75 dB L<sub>Amax</sub>.

For the purpose of Port Noise, daytime is defined as 7am to 10pm on any day, and night-time is defined as 10pm to 7am the following day.

Port noise shall be measured and assessed in accordance with New Zealand Standard NZS 6809:1999 Acoustics – Port Noise and Land Use Planning.

### (b) Construction, maintenance or demolition activities

The noise from any construction, maintenance<u>, alteration, extension</u> and demolition activities in the coastal marine area must be measured, assessed, managed and controlled in accordance with the requirements of *New Zealand Standard NZS6803:1999 Acoustics – Construction noise*.

### (c) **Temporary military training** <u>activities</u> <sup>(33)</sup>

Temporary military training activities in the coastal marine area will not create noise that exceeds the following <u>when measured 1m from any side of any</u> <u>building used for accommodation</u>:

 when measured 1 m from any side of any building used for accommodation: <u>All activities excluding live weapons firing, firing of</u> <u>blanks, or use of explosives:</u>

Time (any day)	Limits (dB)	
	L <sub>Aeq</sub>	L <sub>Amax</sub>
0630 – 0730	60	75
0730 – 1800	75	90
1800 – 2000	70	85
2000 - 0630	45	75

(ii) Noise resulting from the use of explosives will not exceed 120 dBC when measured 1 m from any side of any building used for accommodation.live firing, firing of blank, or use of explosives:

Limits (dB <mark>C</mark> )	Separation distances <sup>7</sup>
LAeq(15min)	
<del>70<u>95</u></del>	500 meters
85	1,250 meters
	L <sub>Aeq(15min)</sub> . 70 <u>95</u>

(iii) Explosions (including live firing and firing of blanks) shall not occur between the hours of 2000 and 0730 hours the following day. Noise resulting from helicopter landing shall comply with NZS6807:1994 Noise Management and Land Use Planning for Helicopter Landing Areas.

Noise must be measured, assessed, managed and controlled in accordance with the requirements of *New Zealand Standard <u>NZS6803:1999 Acoustics</u> – <i>Construction noise, as if the Temporary Military Training Activity noise was* <del>construction noise</del> <u>NZ6801:2008 Acoustics – Measurement of Environmental</u> <u>Sound</u>.<sup>(33)</sup>

### (d) All other activities

Noise generated by any other activity in the coastal marine area (excluding those in (a), (b) and (c) above) shall not exceed the following at any point <u>landward of at or beyond</u> <sup>(48)</sup> the boundary of the coastal marine area:

Time (any day)	Limit
7am to 7pm –	50 dB LAeq(15 min)
7pm to 10pm –	45 dB LAeq (15 min)
10pm to 7am –	40 dB LAeq (15min)
10pm to 7am –	70 dB L <sub>Amax</sub>

Noise shall be measured in accordance with *New Zealand Standard NZS* 6801:2008 Acoustics – Measurement of Environmental Sound and assessed in accordance with *New Zealand Standard NZS* 6802:2008 Acoustics – Environmental Noise.

<sup>7</sup> Distance from any side of any building used for accommodation.

### COASTAL PLAN FOR TARANAKI

# 9 Financial contributions <u>and</u> <u>environmental compensation</u> <sup>(32)</sup>

This section outlines when and how financial contributions may be applied. Where the Taranaki Regional Council grants a coastal permit under the rules in the Plan, it may impose a condition requiring that a financial contribution be made for the purposes specified in the Plan.

Note: Changes to the RMA mean that from **18 April 2022** Councils will no longer be able to require financial contributions to be paid under the RMA. Similar contributions may continue beyond this time through mutually agreed consent conditions.

The term `financial contribution' is defined in Section 108(9) of the RMA to mean:

"... a contribution of:

#### money; or

land, including an esplanade reserve or esplanade strip (other than in relation to a subdivision consent), but excluding Māori land within the meaning of Te Ture Whenua Māori Act 1993 unless that Act provides otherwise; or

### a combination of money and land. "

Financial contributions may be for various purposes specified in the Plan including the purposes of ensuring positive effects on the environment to mitigate any adverse effects. All monies collected under the financial contributions regime of the Plan are collected by the Taranaki Regional Council for use under the provisions of this plan. When deciding how those contributions should be levied or allocated, consideration will be given to matters contained within any submissions on a coastal permit application.

121

The provisions that follow reflect the requirements of the Act and set out:

- (a) the purposes for which such contributions may be required and used; and
- (b) the manner in which the amount of the contribution will be determined.

Note: The Council is not operating a charging regime for occupation of the coastal area. (29)

COASTAL PLAN FOR TARANAKI

# 9.1 Purpose

Financial contributions may be imposed on any coastal permit for the purposes set out below. Contributions of money to the Taranaki Regional Council will be used for the purpose for which the contribution is required.

The following provisions set out the purposes for which financial contributions may be imposed.

# 9.1.1 Maintenance or improvement of public access to and along the coast

Purpose: To remedy or mitigate the effects of an activity limiting public access to or along the coast by:

- (a) providing for public access through or around the area to which the consent applies; or
- (b) contributing to new or enhanced access to or along another part of the coastal marine area within the same general locality or serving the same general community.

Note: The operation of this section is limited to mitigating restrictions on access caused by activities within the coastal marine area. The limitation of access to and along the coastal marine area from activities that are conducted solely above mean high water springs is not able to be compensated for under this section.

# 9.1.2 Protection, maintenance or enhancement of recreational amenity values

Purpose: To mitigate adverse effects of an activity on recreational amenity values in the coastal marine area by creating or improving:

- (a) recreational opportunities;
- (b) facilities; or
- (c) other public amenities

on or in the vicinity of the site, at an alternative location in the same general locality or serving the same general community. This may include contributing to the maintenance or enhancement of public reserves or nationally and regionally significant surf breaks.

# 9.1.3 Protection, maintenance or enhancement of biodiversity

Purpose: to mitigate the adverse effects of damage, destruction or erosion of coastal habitats by:

- (a) enhancing or restoring habitat on the site; or
- (b) creating, restoring or enhancing a coastal habitat at a site in the same general locality.

# 9.1.4 Protection, maintenance or enhancement of visual amenity and landscape

Purposes: to mitigate the adverse effects of erection or placement of a structure and/or disturbance of the foreshore or seabed by:

- (a) landscaping or planting of the area to reduce loss of visual amenity; or
- (b) landscaping or planting of a site adjacent to the site to improve the visual amenity of the general area.

# 9.1.5 Protection, maintenance or restoration of sites of <u>cultural</u> <u>and</u> historic importance <sup>(60)</sup>

Purpose: To mitigate adverse effects on sites of historic importance by:

- (a) providing for works that protect, maintain or restore the affected site; or
- (b) contributing to protection, maintenance or restoration of some alternative historic site in the same general locality<u>: or</u>
- (c) enhancing or restoring habitat of taonga species. (60)

# 9.1.6 Protection, restoration or enhancement of seabed and foreshore

Purpose: To mitigate adverse effects on the seabed or foreshore by protecting, restoring or enhancing the seabed or foreshore, including (without limitation):

(a) maintenance and planting of vegetation;

- (b) sediment replenishment;
- (c) erosion protection works;
- (d) fencing; and
- (e) foreshore protection

and including contribution to such measures elsewhere in the same general locality.

# 9.1.7 Esplanade reserves or esplanade strips on reclamation

Purpose: To mitigate the adverse effects of reclamation or draining of the foreshore and/or seabed by:

(a) establishment of an esplanade reserve or esplanade strip

for the purpose of contributing to biodiversity values, or enabling public access to or along the sea, or enabling public recreational use of the esplanade reserve or strip and adjacent coastal marine area.

# 9.1.8 General - environmental compensation

Purpose: To provide environmental compensation where an activity will have adverse effects, which will not be adequately avoided, remedied or mitigated by protecting, restoring and/or enhancing natural and physical resources and/or amenity values elsewhere in the coastal environment in the same general locality.

# 9.2 Determining a financial contribution

The amount of contribution will be determined on a case-by-case basis by the Taranaki Regional Council with reference to the matters set out in section 9.2.1 and will provide for such projects or works reasonably necessary to avoid, remedy or mitigate the adverse effects of the activity. They will be used to provide positive mitigation effects reasonably equivalent in standard, amenity value or environmental value to those amenities or resources which will be lost, compromised or adversely affected. These may be determined as part of the pre-hearing process for notified resource consent applications.

# 9.2.1 Matters to be considered

123

In deciding whether or not to impose financial contributions, the types of contribution and their value, the Taranaki Regional Council will have particular regard to the following matters:

- The purpose of the financial contribution is to avoid, remedy or, mitigate the community or environmental effects caused or contributed to by the activity and not otherwise avoided, remedied or mitigated by the resource consent holder.
- 2. Whether adverse effects are likely to occur notwithstanding any avoidance, remediation or mitigation undertaken.
- 3. Whether the adverse effects for which a contribution is imposed can be avoided, remedied or mitigated directly by project design or, in the case of a discharge, adoption of the best practicable option for preventing or minimising the effects.
- 4. Whether granting a resource consent and requiring a financial contribution would be more effective in achieving the purpose of the RMA (including recognition of the economic and social benefits of the activity) and the objectives and policies of the Plan than declining consent, or granting a consent without a condition requiring a financial contribution.
- 5. Financial contributions will relate to the effects of the activity for which consent is granted and be consistent with the significance of any adverse effects resulting from the activity that are not otherwise mitigated.
- 6. Any financial contribution required will be reasonable, and consistent with the purpose of the RMA and the effects of the activity. Where the Taranaki Regional Council grants a coastal permit under the rules in the Plan, it may impose a condition requiring that a financial contribution be made for the purposes specified in the Plan.

COASTAL PLAN FOR TARANAKI



# 10 Monitoring and review of the Plan

This section outlines the monitoring and review provisions for the Plan.

# 10.1 Monitoring the efficiency and effectiveness of the Plan

The Taranaki Regional Council is required by section 35 of the RMA to undertake monitoring and keep records. In summary, the Taranaki Regional Council will:

- 1. monitor the state of the regional environment (to the extent necessary to carry out the Taranaki Regional Council's functions under the RMA);
- monitor the efficiency and effectiveness of the policies, rules or other methods in the Plan;
- 3. monitor the exercise of any transferred functions, powers or duties;
- 4. monitor the exercise of resource consents; and
- 5. take any action that is appropriate in the circumstances.

The monitoring of the efficiency and effectiveness of the Plan's policies and methods will be carried out in conjunction with monitoring of the *Regional Policy Statement for Taranaki* and other regional plans. The following methods will be used to monitor the effectiveness of the Plan:

- 1. State of the environment monitoring programmes for the coastal marine area, including:
  - (a) continuation of water quality monitoring at bathing beaches, and
  - (b) continuation of marine ecological monitoring at hard and soft substrata sites around the coast.
- 2. Compliance monitoring carried out in relation to individual coastal permits. Where appropriate to the nature and scale of effect of an activity, individual consent monitoring programmes will be designed and implemented in conjunction with the consent holder.

- 3. Continuation of recording and evaluating unauthorised discharges to land, water and air in the coastal marine area, along with other unauthorised activities in the coastal marine area.
- <u>3A.</u> Investigate, develop and implement appropriate and relevant monitoring methods for the incorporation of mātauranga Māori into state of the environment monitoring for the coastal environment. <sup>(41) (50) (60)</sup>
- 4. Use of appropriate and relevant monitoring and research programmes carried out by other agencies where appropriate.
- 5. Use of appropriate and relevant information (including requests and complaints) from iwi, territorial authorities, other agencies and the public, where appropriate.
- 6. Keep records of the numbers, types and location of permitted activities that are reported where notification to the Taranaki Regional Council is required by rules in the Plan.
- 7. Keep records of the numbers, types and location of notified and non-notified consents applied for and the number granted and declined in each category.
- 8. Keep records of the numbers, types and location of consent applications made for each type of activity regulated by the Plan.

# 10.2 Review of the Plan

The RMA requires that all provisions of the Plan be reviewed every 10 years.

The following procedures will be used to review the Plan:

- 1. A review of the relevant parts or provisions of the Plan may be carried out in response to any changes to the NZCPS or to the *Regional Policy Statement for Taranaki*. This review will be to the extent appropriate to determine and make changes to the Plan so that it gives effect to the Regional Policy Statement.
- 2. A review of the relevant parts or provisions of the Plan may be carried out if a new issue arises, or if regional monitoring or research programmes show that a review would otherwise be appropriate.

3. A full review of the Plan (within the meaning of section 79 of the RMA) will be carried out no later than 10 years after the date on which the Plan becomes operative.

The procedures to be used to review the Plan will be determined at that time, and may include (as part of a review programme):

- 1. An assessment of the state of those matters that will be the subject of monitoring in the State of the Environment Monitoring Procedures Document, and comparison with the relevant objectives of the Plan.
- 2. Internal assessment by officers of the Taranaki Regional Council regarding the efficiency and effectiveness of policies and methods of implementation in achieving the objectives of the Plan.
- 3. Internal assessment by officers of the Taranaki Regional Council regarding the usefulness of the matters required to be included in an application for a resource consent and of administrative procedures.
- 4. Internal review of the data arising from the methods used to assess the efficiency and effectiveness of the Plan.
- 5. Formal and informal liaison with tangata whenua, public authorities and key interest groups regarding the effectiveness of the Plan.
- 6. Analysis and appropriate incorporation of public submissions regarding proposed changes to the Plan, or re-notification of the Plan, as required by section 79 of the RMA.

# COASTAL PLAN FOR TARANAKI

and the second second

126

Monitoring and review of the Plan

# Definitions and acronyms

This section provides the meanings of words used in the Plan.

Where a word is followed by an asterisk '\*', the meaning that follows is the meaning from the RMA (or in regulations). The other definitions are for a term or expression that has been used in the policies [Section 6] and rules [section 8] of the Plan and for which there is no RMA definition.

**Abrasive blasting** means the cleaning, smoothing, roughening, cutting or removing of part of the surface of any article by the use, as an abrasive, of a jet of sand, metal, short or grit or other material propelled by a blast of compressed air, steam or water or by a wheel and includes:

- (a) dry abrasive blasting which refers to abrasive blasting using materials to which no water has been added; and
- (b) wet abrasive blasting which refers to abrasive blasting to which water has been added.

**Accretion** means the seaward extension of land as a result <u>of the natural process</u> <sup>(43)</sup> of the deposition of sediments.

### Act or RMA means the Resource Management Act 1991.

**Adaptive management** means a structured, iterative process of robust decision making in the face of uncertainty, with an aim to reducing uncertainty over time via system monitoring For the purposes of this Plan, the principles underpinning adaptive management include:

- (a) robust baseline monitoring to establish the existing receiving environment;
- (b) resource consent conditions that require effective monitoring of adverse effects using appropriate indicators;
- (c) resource consent conditions that set thresholds requiring remedial action to be taken before significant adverse effects eventuate;
- (d) that any effects that may arise can be remedied before they become irreversible; and
- (e) that the activity is able to cease all or part of its operation, or the scale of part or all of the operation, if the monitoring results warrant it. <sup>(43)</sup>

**Alteration** in relation to a structures, means any modification to a structure that does not increase its external dimensions. <sup>(43) (57)</sup>

**Amenity values\*** means those natural or physical qualities and characteristics of an area that contribute to people's appreciation of its pleasantness, aesthetic coherence, and cultural and recreational attributes.

#### Archaeological site means

- (a) any place in New Zealand, including any building or structure (or part of a building or structure), that:
  - (i) was associated with human activity that occurred before 1900 or is a site of a wreck of any vessel where the wreck occurred before 1900; and
  - (ii) provides or may provide, through investigation by archaeological methods, evidence relating to the history of New Zealand; and
- (b) includes a site for which a declaration is made under section 43(1) of the *Heritage New Zealand Pouhere Taonga Act 2014.*

**At risk**, in relation to indigenous flora and fauna species, means a species facing a long term risk of extinction in the wild (either because of severely reduced or naturally small population size or because the population is declining but buffered by either a large total population or a slow rate of decline) as identified in the New Zealand Threat Classification lists.

**Bed**\* means, in relation to the sea, the submarine areas covered by the internal waters and the territorial sea.

**Best practicable option\*** in relation to a discharge of a contaminant or an emission of noise, means the best method for preventing or minimising the adverse effects on the environment having regard, among other things, to:

- (a) the nature of the discharge or emission and the sensitivity of the receiving environment to adverse effects;
- (b) the financial implications, and the effects on the environment, of that option when compared with other options; and

(c) the current state of technical knowledge and the likelihood that the option can be successfully applied.

**Biodiversity** or **biological diversity\*** means the variability among living organisms, and the ecological complexes of which they are a part, including diversity within species, between species, and of ecosystems.

**Biofouling** means the aquatic organisms such as micro-organisms, plants and animals that have accumulated on surfaces and structures immersed in or exposed to the aquatic environment.

**Coastal area of outstanding value**, refers to an area identified in Schedule 2 of the Plan as having outstanding values.

**Capital dredging** means dredging undertaken to extend navigation channels in an area or to a depth that has not previously been dredged.

**Coastal marine area\*** means the foreshore, seabed, and coastal water, and the air space above the water:

- (a) of which the seaward boundary is the outer limits of the territorial sea;
- (b) of which the landward boundary is the line of mean high water springs, except that where that line crosses a river, the landward boundary at that point will be whichever is the lesser of:
  - (i) one kilometre upstream from the mouth of the river; or
  - (ii) the point upstream that is calculated by multiplying the width of the river mouth by five.

#### Coastal environment means:

- (a) <u>all of the coastal marine area;</u>
- (b) areas landward of the coastal marine area and identified under Policy 4.
- (c) including lakes, lagoons, tidal estuaries, saltmarshes, coastal wetlands, and the margins of these and includes the coastal marine area. <sup>(43) (45) (46)</sup>

Coastal water\* means seawater within the outer limits of the territorial sea and includes:

- (a) seawater with a substantial freshwater component; and
- (b) seawater in estuaries, fiords, inlets, harbours or embayments.

Common marine and coastal area means the marine and coastal area other than:

- (a) specified freehold land located in that area; and
- (b) any area that is owned by the Crown and has the status of any of the following kinds:
  - (i) a conservation area within the meaning of section 2(1) of the *Conservation Act 1987*;
  - (ii) a national park within the meaning of section 2 of the *National Parks Act 1980*;
  - (iii) a reserve within the meaning of section 2(1) of the Reserves Act 1977; and
- (c) the bed of Te Whaanga Lagoon in the Chatham Islands.

**Conditions\***, in relation to plans and resource consents, includes terms, standards, restrictions and prohibitions.

**Consent authority\*** means a regional council, a territorial authority, or a local authority that is both a regional council and a territorial authority, whose permission is required to carry out an activity for which a resource consent is required under the RMA.

**Contaminant\*** includes any substance (including gases, liquids, solids, and microorganisms) or energy (excluding noise) or heat, that either by itself or in combination with the same, similar, or other substances, energy, or heat:

- (a) when discharged into water, changes or is likely to change the physical, chemical or biological condition of water; or
- (b) when discharged onto or into land or into air, changes or is likely to change the physical, chemical, or biological condition of the land or air onto or into which it is discharged.

**Controlled activity** means an activity which is described in the RMA, regulations, a plan, or a proposed plan as a controlled activity, such that a resource consent is required for the activity; and

(a) the consent authority will grant a resource consent except if:

- (i) section 106<sup>8</sup> of the RMA applies; or
- (ii) section 55(2) of the Marine and Coastal Area (Takutai Moana) Act 2011 applies; and
- (b) the consent authority's power to impose conditions on the resource consent is restricted to the matters over which control is reserved (whether in its plan or proposed plan, a national environmental standard, or otherwise); and
- (c) the activity will comply with the requirements, conditions, and permissions, if any, specified in the Act, regulations, plan, or proposed plan.

**Data deficient species** means those species that are likely to be at risk or threatened. however, populations are so low that information is not available to determine their status under the New Zealand Threat Classification. This includes, but is not limited to, species identified as such in Schedule 4A.<sup>(43)</sup>

Diadromous means a species that lives in both fresh and salt water.

**Discharge\*** includes emit, deposit and allow to escape.

**Discretionary activity** means an activity which is described in the RMA, regulations, a plan, or a proposed plan as a discretionary activity, a resource consent is required for the activity; and

- (a) the consent authority may decline the consent or grant the consent with or without conditions; and
- (b) if granted, the activity will comply with the requirements, conditions, and permissions, if any, specified in the Act, regulations, plan, or proposed plan.

**District plan\*** means an operative plan approved by a territorial authority under the First Schedule; and includes all operative changes to such a plan (whether arising from a review or otherwise).

Disturbance includes excavation, extraction, dredging, drilling and tunnelling.

**Ecosystem** means a dynamic complex of plant, animal and micro-organism communities and their non-living environment interacting as a functional unit.

### Effect\* includes:

- (a) any positive or adverse effect;
- (b) any temporary or permanent effect;
- (c) any past, present or future effect; and
- (d) any cumulative effect which arises over time or in combination with other effects, regardless of the scale, intensity, duration or frequency of the effect,

### and also includes:

- (e) any potential effect of high probability; and
- (f) any potential effect of low probability which has a high potential impact.

### Environment\* includes:

- (a) ecosystems and their constituent parts, including people and communities;
- (b) all natural and physical resources;
- (c) amenity values; and
- (d) the social, economic, aesthetic, and cultural conditions which affect the matters stated in paragraphs (a) to (c) or which are affected by those matters.

**Erosion** means the natural (geological) processes of the wearing away of the land surface (including soil, regolith or bedrock) by natural agents and the transport of the derived material. Erosion includes sheet, wind, creep, slump, flow, hill, gully and stream erosion.

**Estuary Modified** refers to the coastal management area identified in Schedule 1 of the Plan, as the Pātea, Waiwhakaiho or Waitara estuaries <u>and river mouths</u> <sup>(29)</sup>, and which are surrounded by extensively modified environments.

**Estuary Unmodified** refers to estuaries <u>and river mouths</u> <sup>(29)</sup> identified in Schedule 1 of the Plan that are permanently open to tidal movements and are largely unmodified.

Exotic means not indigenous to New Zealand.

**Extension** in relation to a structures, means any modification to the external dimensions of a structure, including length, width and height. <sup>(43) (57)</sup>

<sup>&</sup>lt;sup>8</sup> Section 106 does not apply to regional consents.

**Foreshore\*** means any land covered and uncovered by the flow and ebb of the tide at mean spring tides and, in relation to any such land that forms part of the bed of a river, does not include any area that is not part of the coastal marine area.

**Form of the foreshore** includes the physical nature of the foreshore but does not include those species that live on the foreshore.

Fresh water\* means all water except coastal water and geothermal water.

**Functional need** means the need for a proposal or activity to traverse, locate or operate in a particular environment because the activity can only occur in that environment. <sup>(26) (45)</sup> <sup>(46) (47)</sup>

**Habitat** means the place or type of site where an organism or population naturally occurs.

**Hapū** means sub-tribe, usually a number of whānau (families) <u>of people of Māori descent</u> (42) with a common ancestor.

**Hard protection structure** includes a seawall, rock revetment, groyne, breakwater, stopbank, retaining wall or comparable structure or modification to the seabed, foreshore or coastal land that has the primary purpose or effect of protecting an activity from a coastal hazard, including erosion.

**Hazardous substance** means, unless expressly defined otherwise by regulations, any substance:

- (a) with one or more of the following intrinsic properties:
  - (i) explosiveness;
  - (ii) flammability;
  - (iii) a capacity to oxidise;
  - (iv) corrosiveness;
  - (v) toxicity (including chronic toxicity);
  - (vi) ecotoxicity, with or without bioaccumulation; or
- (b) which on contact with air or water (other than air or water where the temperature or pressure has been artificially increased or decreased) generates a substance with any one or more of the properties specified in paragraph (a).

**Heritage values** mean any cultural, traditional, aesthetic or other value related to the past.

### **Historic heritage\***

- (a) means those natural and physical resources that contribute to an understanding and appreciation of New Zealand's history and cultures, deriving from any of the following qualities:
  - (i) archaeological;
  - (ii) architectural;
  - (iii) cultural;
  - (iv) historic;
  - (v) scientific;
  - (vi) technological; and
- (b) includes:
  - (i) historic sites, structures, places, and areas;
  - (ii) archaeological sites;
  - (iii) sites of significance to Māori, including wāhi tapu; and
  - (iv) surroundings associated with the natural and physical resources.

Incidental water means groundwater extracted incidental to drilling.

### Industrial or trade premises\* means:

- (a) any premises used for any industrial or trade purposes;
- (b) any premises used for the storage, transfer, treatment, or disposal of waste materials or for other waste-management purposes, or used for composting organic materials; or
- (c) any other premises from which a contaminant is discharged in connection with any industrial or trade process

but does not include any production land.

**Integrated management** means managing (i.e., identifying, prioritising and acting on) the use, development and protection of natural and physical resources as a whole. Integrated management involves three interrelated parts:

(a) a recognition by management agencies that natural and physical resources exist as part of complex and interconnected social and biophysical systems, where effects on one part of a system may affect other parts of the system and that these effects may occur immediately, may be delayed or may be cumulative; and

- (b) the integration of management systems between agencies so that the various roles and responsibilities of those agencies are clearly identified and combined or coordinated to achieve consistency of purpose; and
- (c) the integration of management systems within agencies to ensure that other legislative or administrative actions are consistent with promoting sustainable management of natural and physical resources. <sup>(43)</sup>

**Intrinsic values\*** in relation to ecosystems, means those aspects of ecosystems and their constituent parts which have value in their own right, including:

- (a) their biological and genetic diversity; and
- (b) the essential characteristics that determine an ecosystem's integrity, form, functioning, and resilience.

**Issue** includes a matter of concern to the region's community regarding activities affecting some aspect of natural and physical resources and the environment of the region.

Iwi means tribe or grouping of people of Māori descent.

**Iwi authority\*** means the authority that represents an iwi and which is recognised by that iwi as having authority to do so.

**Iwi o Taranaki** or **iwi of Taranaki** refers to iwi whose rohe (territory or boundary) fall either wholly or partially within the Taranaki region.

**Kaitiakitanga\*** means the exercise of guardianship by the tangata whenua of an area in accordance with tikanga Māori in relation to natural and physical resources; and includes the ethic of stewardship.

### Land - \*

- (a) includes land covered by water and the air space above land<u>; and</u>
- (b) <u>in a national environmental standard dealing with a regional council function</u> <u>under section 30 or a regional rule, does not include the bed of a lake or a river;</u> <u>and</u>
- (c) in a national environment standard dealing with a territorial authority function under section 31 or a district rule, includes the surface of water in a lake or river. (42)

Local authority\* means a regional council or territorial authority.

**Macrofouling** is any biofouling organism not included in the definition of microfouling. (29)

Mahinga kai means areas from which food resources are gathered and/or propagated.

### Marine and coastal area:

- (d) means the area that is bounded:
  - (i) on the landward side, by the line of mean high-water springs; and
  - (ii) on the seaward side, by the outer limits of the territorial sea; and
- (e) includes the beds of rivers that are part of the coastal marine area (within the meaning of the RMA; and
- (f) includes the air space above, and the water space (but not the water) above, the areas described in paragraphs (a) and (b); and
- (g) includes the subsoil, bedrock, and other matter under the areas described in paragraphs (a) and (b).

**Maintenance**, in relation to <u>a</u> structure<u>,s</u>, includes activities which restore a structure or asset to its original authorised standard and purpose, and where the character, intensity and scale of the structure, asset or site remains the same or similar. It excludes the extension or repair of structures or assets, or change in location-means the ongoing and regular activities that aid in the preservation of a structure and includes repair works conducted for the purpose of keeping the structure in good condition and/or working efficiently and where the character, intensity and scale of the structure remains the same. (43) (45) (46) (57)

**Maintenance dredging** means dredging undertaken to maintain safe navigation channels in an area and to a depth that has been dredged previously.

Māra kai means garden, cultivation. A garden for cultivating food.

**Mātauranga Māori** means Māori customary knowledge, traditional knowledge or intergenerational knowledge.

**Mātaitai\*** means food resources from the sea and **Mahinga mātaitai** means the areas from which these resources are gathered.

**Method** means a specific action, procedure, programme or technique adopted to carry out a policy.

**Microfouling** is a layer of microscopic organism including bacteria and diatoms and the slimy substances they produce. Often referred to as a 'slime layer' <sup>9</sup>. <sup>(29)</sup>

**Military training**: Any training undertaken by the New Zealand Defence Force for defence purposes (as define by section 5 of the *Defence Force Act 1990*). <sup>(33)</sup>

**Mouri** means essential life force or principle; a metaphysical quality inherent in all things, both animate and inanimate.

**Mouth\*** for the purpose of defining the landward boundary of the coastal marine area, means the mouth of a river either:

- (a) as agreed and set between the Minister of Conservation, the regional council, and the appropriate territorial authority in the period between consultation on, and notification of, the proposed regional coastal plan; or
- (b) as declared by the Environment Court under section 310 upon application made by the Minister of Conservation, the regional council, or the territorial authority prior to the plan becoming operative,

and once so agreed and set or declared will not be changed in accordance with Schedule 1 (of the RMA) or otherwise varied, altered, questioned, or reviewed in any way until the next review of the regional coastal plan, unless the Minister of Conservation, the regional council, and the appropriate territorial authority agree.

**Nationally significant surf break** means the four surf breaks within Taranaki identified in the *New Zealand Coastal Policy Statement 2010* as *Surf Breaks of National Significance*. These are Waiwhakaiho, Stent Road, Backdoor Stent and Farmhouse Stent. The location of these breaks is mapped in Schedule 7A of this Plan.

Natural means a product of nature.

**Natural and physical resources\*** includes land, water, air, soil, minerals, and energy, all forms of plants and animals (whether native to New Zealand or introduced), and all structures.

**Natural character** includes a range of natural elements, patterns and processes and the perception of those qualities

**Natural feature** means a distinctive or characteristic part of a natural landscape which involves the physical character of the area, the perception of that character and the associations with that area (including cultural, spiritual, historic and heritage associations).

**Natural hazard**\* means any atmospheric or earth or water related occurrence (including earthquake, tsunami, erosion, volcanic and geothermal activity, landslip, subsidence, sedimentation, wind, drought, fire or flooding) the action of which adversely affects or may adversely affect human life, property or other aspects of the environment.

**Natural landscape** means a large subset of the natural environment which involves the physical character of the area, the perception of that character and the associations with that area (including cultural, spiritual, historic and heritage associations).

**Naturally rare** or **originally rare**: means rare before the arrival of humans in New Zealand.

Navigation aid includes:

- (a) any lightship and any floating or other light exhibited for the guidance of ships;
- (b) any description of a fog signal not carried on a ship;
- (c) all marks and signs in aid of marine navigation; and
- (d) any electronic, radio, or other aid to marine navigation not carried on board any ship.

<sup>&</sup>lt;sup>9</sup> Microfouling can usually be removed by gently passing a finger over the surface.<sup>(29)</sup>

**Network utility** means any activity that a network utility operator would be authorised to carry out under section 166 of the *Resource Management Act 1991.*<sup>10</sup>

**New Zealand coastal policy statement\*** or **NZCPS** means a statement issued under Section 57 of the RMA.

Ngāmotu Beach refer Appendix 4 of the Plan.

### Noise\* includes vibration.

**Non-complying activity** means an activity which is described in the RMA, regulations, a plan, or a proposed plan as a non-complying activity, such that a resource consent is required for the activity and the consent authority may:

- (a) decline the consent; or
- (b) grant the consent, with or without conditions, but only if the consent authority is satisfied that the requirements of section 104D are met and the activity will comply with the requirements, conditions, and permissions, if any, specified in the Act, regulations, plan, or proposed plan.

**Objective** means a statement of a desired and specific environmental outcome.

Occupy\* means the activity of occupying any part of the coastal marine area:

- (a) where the occupation is reasonably necessary for another activity;
- (b) where it is to the exclusion of all or any class of persons who are not expressly allowed to occupy that part of the coastal marine area by a rule in a regional coastal plan and in any relevant proposed regional coastal plan or by a resource consent; and

(c) for a period of time and in a way that, but for a rule in the regional coastal plan and in any relevant proposed regional coastal plan or the holding of a resource consent under this Act, a lease or licence to occupy that part of the coastal marine area would be necessary to give effect to the exclusion of other persons, whether in a physical or legal sense.

**Offshore installation** or **installation** includes any artificial structure (including a floating structure other than a ship) used or intended to be used in or on, or anchored or attached to, the seabed for the purpose of the exploration for, or the exploitation or associated processing of, any mineral; but does not include a pipeline.

Open coast means the coastal management area described in Policy 1.

**Operational need** means the need for a proposal or activity to traverse, locate or operate in a particular environment because of technical or operational characteristics or constraints.<sup>(47)</sup>

**Outstanding Value** refers to those areas that have been identified in a regional policy statement or regional plan as having outstanding natural character or being outstanding natural features and landscapes, refer Schedules 1 and 2 of the Plan.

**Permitted activity** means an activity that is described in the RMA, regulations, a plan, or a proposed plan as a permitted activity, such that a resource consent is not required for the activity if it complies with the requirements, conditions, and permissions, if any, specified in the Act, regulations, plan, or proposed plan.

**Person**\* includes the Crown, a corporation sole, and also a body of persons, whether corporate or unincorporated.

<sup>10</sup> Network utility operator, as defined by Section 166 of the RMA, means a person who -

- (a) <u>undertakes or proposes to undertake the distribution of transmission by pipeline of natural or manufactured gas,</u> <u>petroleum, biofuel, or geothermal energy; or</u>
- (b) operates or proposes to operate a network for the purpose of (i) telecommunication as defined in section 5 of the Telecommunications Act 2001; or
   (ii) radiocommunication as defined in the section 2(1) of the Radiocommunications Act 1989; or
- (c) is an electricity operator or electricity distributor as defined in section 2 of the Electricity Act 1992 for the purpose of line function services as defined in that section; or
- (d) <u>undertakes or proposes to undertake the distribution of water for supply (including irrigation); or</u>

- (e) <u>undertakes or proposes to undertake a drainage or sewerage system; or</u>
- (f) constructs, operates, or proposes to construct or operate, a road or railway line; or
- (g) is an airport authority as defined by the Airport Authorities Act 1966 for the purpose of operating an airport as defined by that Act; or
- (h) is a provider of any approach control service within the meaning of the Civil Aviation Act 1990; or
- (i) undertakes or proposes to undertake a project or work prescribed as a network utility operation for the purpose of this definition by regulations made under this Act.-

and the words network utility operation have a corresponding meaning.

#### Petroleum means:

any naturally occurring hydrocarbon <del>(other than coal) whether in a gaseous,</del> liquid or solid state; any <u>or any</u> <sup>(42)</sup> naturally occurring mixture of hydrocarbons (other than coal) whether in a gaseous, liquid or solid state; or

(a) any naturally occurring mixture of one or more hydrocarbons (other than coal) and one or more of the following: hydrogen sulphide, nitrogen, helium or carbon dioxide.

**Pipeline** means a pipeline constructed or used to convey any matter or substance, and includes all machinery, tanks, and fittings connected to the pipeline.

Plan\* means a regional plan or district plan.

**Policy** means a specific statement that guides or directs decision making. A policy indicates a commitment to a general course of action when working towards an objective.

**Port** refers to the coastal management area identified in Schedule 1 of the Plan <u>as Port</u> <u>Taranaki</u>. <sup>(43)</sup>

Port Air Zone refer Schedule 8 of the Plan.

Port Taranaki refer Appendix 4 of the Plan.

**Produced water** means water with high mineral or salt content associated with the production of oil and gas from reservoirs. It may include water, water that has been injected into the reservoir, and any chemicals added during the production/treatment/enhancement process.

**Prohibited activity** means an activity which is described in the RMA, regulations, or a plan as a prohibited activity, such that:

- (a) no application for a resource consent may be made for the activity; and
- (b) the consent authority will not grant a consent for it.

**Rare and uncommon ecosystem type** means those ecosystems that would have naturally occurred over a small area in the absence of human activity and are those identified in Schedule 4A.

#### **Reclamation** means the manmade formation of permanent dry land by the positioning of material into or onto any part of a waterbody, bed of a lake or river or the coastal marine area; and

- (a) includes the construction of any causeway; but
- (b) <u>excludes the construction of natural hazard protection structures such as</u> <u>seawalls, breakwaters or groynes except where the purpose of those structures</u> <u>is to form dry land.</u><sup>(43)</sup>

**Region\*** means in relation to a regional council, the region of the regional council as determined in accordance with the *Local Government Act 2002*.

#### Regional coastal plan\*:

- (a) means an operative plan approved by the Minister of Conservation under Schedule 1 (of the RMA); and
- (b) includes all operative changes to the Plan (whether arising from a review or otherwise).

#### **Regional council\***

- (a) has the same meaning as in section 5 of the *Local Government Act 2002*; and
- (b) includes a unitary authority within the meaning of that Act.

**Regionally distinctive** in relation to indigenous flora and fauna species, refers to a species, including those identified in Schedule 4A of this Plan, that are locally significant to the Taranaki region, irrespective of their national threat status, and

- (a) are at their distributional limit in Taranaki;
- (b) only occur in or are relatively confined to Taranaki; or
- (c) are particularly uncommon/rare in Taranaki (but are resident).

#### **Regional plan\*:**

- (a) means an operative plan approved by a regional council under Schedule 1 (of the RMA) including all operative changes to the plan (whether arising from a review or otherwise); and
- (b) includes a regional coastal plan.

**Regionally important infrastructure** means infrastructure of regional and/or national importance and is:

- (a) Port Taranaki and its approaches<sup>11</sup> and on-going development to meet changing operational needs;
- (b) facilities and arterial pipelines for the supply<u>storage</u> <sup>(37)</sup> or distribution of minerals including oil and gas and their derivatives;
- (c) the national electricity grid, as defined by the *Electricity Industry Act 2010*;
- (d) facilities for the generation and/or transmission of electricity where it is supplied to the national electricity grid and/or the local electricity distribution network, including supply within the local electricity distribution network;
- (e) defence facilities;
- (f) flood protection works;
- (g) infrastructure associated with the safe and efficient operation of state highways and the rail network;
- (h) strategic telecommunications facilities <sup>(12) (13) (14)</sup>, as defined in section 5 of the *Telecommunications Act 2001*;
- (i) strategic radiocommunications facilities<sup>(12) (13) (14)</sup> as defined in section 2(1) of the *Radio Communications Act 1989*;
- (j) New Plymouth airport, including flight paths<sup>12</sup>;
- (k) arterial pipelines and pumping stations for the distribution of potable water and water treatment plants; and
- (I) arterial pipelines and pumping stations for the collection of wastewater and stormwater, and wastewater treatment plants.

**Regional rule\*** means a rule made as part of a regional plan in accordance with Section 68 of the RMA.

#### Repair means reconstruction. (43) (45) (46) (57)

**Reverse sensitivity** refers to the <u>potential for the operation of an existing effects of</u> sensitive activities on other lawfully established activit<u>yies to be constrained or curtailed</u>

# by the more recent establishment or intensification of other activities which are sensitive to the existing activity <sup>(45)</sup> in their vicinity.

**River\*** means a continually or intermittently flowing body of fresh water; and includes a stream and modified watercourse; but does not include any artificial watercourse (including an irrigation canal, water supply race, canal for the supply of water for electricity power generation, and farm drainage canal).

**Rohe** means a territory or boundary which defines the area within which a tangata whenua group claims traditional association and mana whenua.

Rongoā means medicine or a substance that soothes or heals the body, mind and spirit.

Seascape means views from land to sea, from sea to land and along the coastline.

**Sensitive marine benthic habitats** means marine habitats identified in Schedule 4B of the Plan where there is a low tolerance of the habitat to damage from an external factor and where the time taken for its subsequent recovery from damage sustained is significant.

Sewage means human excrement and urine.

- (a) drainage and other wastes from any form of toilet, urinal and WC scupper;
- (b) drainage from medical premises (dispensary, sick bay, etc.) via wash basins, tubs, and scuppers located in such premises;
- (c) drainage from spaces containing living animals; or
- (d) other waste waters when mixed with the drainage defined above. <sup>(42) (43)</sup>

**Ship** means every description of boat or craft used in navigation, whether or not it has any means of propulsion; and includes:

- (a) a barge, lighter, or other like vessel;
- (b) a hovercraft or other thing deriving full or partial support in the atmosphere from the reaction of air against the surface of the water over which it operates;
- (c) a submarine or other submersible.

**Significant indigenous biodiversity** means areas or habitats that meet one or more of the criteria in Policy 14 of the Plan.

<sup>&</sup>lt;sup>11</sup> A map of Port Taranaki and its approaches is contained in Appendix 4 of the Plan.

<sup>&</sup>lt;sup>12</sup> A map of the New Plymouth airport flight paths is contained in Appendix 3 of the Plan.

Significant Surfing Area means the area identified in Schedule 7B of the Plan.

**Standards and terms** means statements of measurement, time, rates or other information used in a regional rule to determine whether an activity comes within a rule.

**Stormwater** means runoff that has been channelled, diverted, intensified or accelerated by human modification of <u>athe</u> land surface or runoff from the <u>external</u> surface of any structure, as a result of precipitation (rainfall) and includes <u>entrainedany</u> contaminants and sediment (including that generated during construction or earthworks) contained within. <sup>(43)</sup> <sup>(46)</sup>

**Structure\*** means any building, equipment, device, or other facility made by people and which is fixed to land; and includes any raft.

#### Subdivision\* means-

- (a) the division of an allotment-
  - (i) by an application to the Registrar-General of Land for the issue of a separate certificate of title for any part of the allotment; or
  - (ii) by the disposition by way of sale or offer for sale of the fee simple to part of the allotment; or
  - (iii) by a lease of part of the allotment which, including renewals, is or could be for a term of more than 35 years; or
  - (iv) by the grant of a company lease or cross lease in respect of any part of the allotment; or
  - (v) by the deposit of a unity plan; or an application to the Registrar-General of Land for the issue of a separate certificate of title for any part of a unit on a unity plan; or
- (b) <u>an application to the Registrar-General of Land for the issue of a separate</u> <u>certificate of title in circumstances where the issue of that certificate of title is</u> <u>prohibited by section 226,-</u>

#### and the term subdivide land has a corresponding meaning. (20) (43)

**Surf break** means a natural feature that is comprised of swell, currents, water levels, seabed morphology, and wind. The hydrodynamic character of the ocean (swell, currents and water levels) combined with seabed morphology and winds to give rise to a surfable 'wave'. A surf break includes the 'swell corridor' through which the swell travels, and the morphology of the seabed of that wave corridor, through to the point where the waves created by the swell dissipate and become non-surfable.

**Surfable wave** means a wave that can be caught and ridden by a surfer. Surfable waves have a wave breaking point that peels along the unbroken wave crest so that the surfer is propelled laterally along the wave crest.

**Surfing** means an activity that involves a person riding on a wave and includes short boarding, long boarding, knee boarding, body boarding, stand up paddle boarding, foiling and kite surfing.<sup>10</sup>

**Sustainable management\*** means managing the use, development, and protection of natural and physical resources in a way, or at a rate, which enables people and communities to provide for their social, economic and cultural well-being and for their health and safety while:

- (a) sustaining the potential of natural and physical resources (excluding minerals) to meet the reasonably foreseeable needs of future generations;
- (b) safeguarding the life-supporting capacity of air, water, soil, and ecosystems; and
- (c) avoiding, remedying, or mitigating any adverse effects of activities on the environment.

**Swell corridor** means the region offshore of the surf break where ocean swell travels and transforms to a surfable wave.

**Synthetic based drilling muds** means a form of drilling fluid where the base fluid is synthetic and has further compounds added to it to achieve required results during the drilling process.

**Tangata whenua\*** in relation to a particular area, means the iwi, or hapū that holds mana whenua over the area.

**Taonga** means treasure, and/or prized possession(s). property. Taonga are prized and protected as sacred possessions of the tribe. The term carries a deep spiritual meaning and taonga may be things that cannot be seen or touched. Included for example are te reo Māori (the Māori language), wāhi tapu, waterways, fishing grounds and mountains.

**Taonga species** means the species of birds, plants, and animals identified as such by treaty settlements and described in Schedule 4C. <sup>(40) (41) (42) (58) (60) (61)</sup>

**Temporary military training activity** means a temporary activity undertaken for the training of any component of the New Zealand Defence Force (including with allied forces) for any defence purpose. Defence purposes are those purposes for which a

defence force may be raised and maintained under section 5 of the Defence Act 1990 which are:

- (a) the defence of New Zealand, and of any area for the defence of which New Zealand is responsible under any Act;
- (b) the protection of the interests of New Zealand, whether in New Zealand or elsewhere;
- (c) the contribution of forces under collective security threats, agreements, or arrangements;
- (d) the contribution of forces to, or for any of the purpose of, the United Nations, or in association with other organisations or States and in accordance with the principles of the Charter of the United Nations;
- (e) the provision of assistance to the civil power either in New Zealand or elsewhere in time of emergency;
- (f) <u>the provision of any public service.</u> <sup>(33)</sup>

Tauranga waka\* means canoe landing or launching sites.

Territorial authority\* means a city council or a district council.

**Territorial sea\*** means the territorial sea of New Zealand as defined by Section 3 of the *Territorial Sea and Exclusive Economic Zone Act* 1977.

**Threatened** means in relation to indigenous flora and fauna species. It refers to a species identified in the New Zealand Threat Classification lists as facing a very high risk of extinction in the wild and includes nationally critical, nationally endangered and nationally vulnerable species.

**Treaty of Waitangi (Te Tiriti o Waitangi)**\* has the same meaning as the word `Treaty' as defined in Section 2 of the *Treaty of Waitangi Act 1975*.

**Undesirable biological growth** means those that have developed to the extent that they have nuisance or otherwise detrimental effects on desirable water uses.

**Wāhi tapu or Waahi tapu** means a place that is sacred to Māori in a traditional, spiritual, religious, ritual or mythological sense.

Wāhi taonga means a treasured location or place.<sup>(42)</sup>

**Wairua** means inner identity or force of a being or subject, spirit; non-physical, spiritual, intangible.

Wairuatanga means the practise of Māori spirituality.

**Wastewater** means liquid waste (and liquids containing waste solids) from domestic, industrial or commercial premises, including, but not limited to, toilet wastes, grey water (household wastewater from kitchens, bathrooms and laundries), sullage and trade wastes and excludes stormwater.

#### Water\*:

- (a) means water in all its physical forms whether flowing or not and whether over or under the ground;
- (b) includes fresh water, coastal water, and geothermal water; and
- (c) does not include water in any form while in any pipe, tank, or cistern.

**Water based drilling muds** is a form of drilling fluid where the base fluid is comprised of fresh or saline water, to which further compounds are added to achieve required results during the drilling process.

Water quality refers to the physical, chemical and biological characteristics of water.

**Well** means a hole drilled for the purpose of exploring for, appraising or extracting hydrocarbons and includes:

- (a) any hole for injection or reinjection purposes;
- (b) any down-hole pressure containing equipment; and
- (c) any pressure-containing equipment on top of the well.

**Wetland\*** includes permanently or intermittently wet areas, shallow water, and land water margins that support a natural ecosystem of plants and animals that are adapted to wet conditions.

**Whanaungatanga** means relationship, kinship, sense of family connection – a relationship through shared experiences and working together which provides people with a sense of belonging. It develops as a result of kinship rights and obligations, which also serve to strengthen each member of the kin group. It also extends to others to whom one develops a close familial, friendship or reciprocal relationship.

**Working day\*** means a day of the week other than:

- (a) a Saturday, a Sunday, Waitangi Day, Good Friday, Easter Monday, Anzac Day, the Sovereign's birthday, and Labour Day;
- (b) if Waitangi Day or Anzac Day falls on a Saturday or a Sunday, the following Monday; and
- (c) a day in the period commencing on 20 December in any year and ending with 10 January in the following year.

Schedule 1 – Coastal management areas	141
Schedule 2 – Coastal areas of outstanding value	143
Schedule 3 – Coastal water quality	167
Schedule 4 – Significant indigenous biodiversity	169
Schedule 4 – Significant indigenous biodiversity Schedule 4C – Coastal taonga species	178
Schedule 5 – Historic heritage	
Schedule 6 - Coastal sites with significant amenity values	233
Schedule 7 – Significant surf breaks and Significant Surfing Area Schedule 8 – Port air zone	237
Schedule 8 – Port air zone	243
Schedule 8AA – Hazardous substance thresholds	245
Schedule 9 – Documents incorporated by reference	247
Appendix 1 – Agreed river mouths and landward boundary of the coastal marine area	248
Appendix 2 – Statutory acknowledgements	249
Appendix 3 – New Plymouth airport flight path protection surfaces	331
Appendix 4 – Port Taranaki and its approaches	334
Appendix 5 – Resource Management (Marine Pollution) Regulations 1998	335
Appendix 6 – New Plymouth District Council port noise control boundaries	336

# Schedule 1 – Coastal management areas

#### The coastal marine area has been divided into five Coastal management areas as follows.

Coa	Coastal Management Area Map Reference				
a)	Outs	standing Value			
	(i)	Waihī Stream to Pariokariwa Point and Parininihi	<u>Map Link</u> Map – 1, 2, 3, 4, 5, 43		
	(ii)	Mimi Estuary	<u>Map Link</u> Map - 7		
	(iii)	Paritūtū, Ngā Motu (Sugar Loaf Islands) and Tapuae	<u>Map Link</u> Map - 44		
	(i∨)	Hangatahua (Stony) River	<u>Map Link</u> Map - 17		
	(v)	Oaonui (Sandy Bay)	<u>Map Link</u> Map - 23		
	(vi)	Kaūpokonui	<u>Map Link</u> Map - 28		
	(vii)	Kapuni Stream	<u>Map Link</u> Map - 29		
	(viii)	Whenuakura Estuary	<u>Map Link</u> Map - 36		
	(ix)	Waipipi Dunes	<u>Map Link</u> Map – 36, 37		
	(x)	Project Reef	<u>Map Link</u> Map - 42		
	(xi)	North and South Traps	<u>Map Link</u> Map - 41		
	(xii)	Waverley Beach	Map Link		

COASTAL PLAN FOR TARANAKI

			Мар - 38
	(		Map Link
	(xiii)	Waitōtara	Map - 38, 39
b)	E	stuaries Unmodified	
	(i)	Urenui Estuary	Map Link
			Map - 8
	(ii)	Onaero Estuary	Map Link
			Map - 8
	(iii)	Waiongana Estuary	Map Link
			Map - 11
	(iv)	Oākura Estuary	Map Link
			Map - 14
	(v)	Waingongoro Estuary	Map Link
	( ))		Map - 30
	(vi)	Tāngāhoe Estuary	Map Link
	( .!!)	Management	Map - 32
	(vii)	Manawapou Estuary	<u>Map Link</u> Map - 32
C)	F	stuaries Modified	wah - 22
C)	(i)	Waitara Estuary	Map Link
	(1)	waliara Esidai y	Map - 10
	(ii)	Waiwhakaiho Estuary	Map Link
	(1)		Map - 12
	(iii)	Pātea Estuary	Map Link
	. ,		Map - 35
d)	0	pen Coast – the area of the CMA not covered by the other management areas	
e)	Ρ	ort	Map Link
			Мар - 13

# Schedule 2 – Coastal areas of outstanding value

This Schedule identifies eight areas of outstanding natural character and nine areas that are outstanding natural features or landscapes. A values table and map for each area is included below. Information included within this Schedule has been informed by the report *Regional landscape study of the Taranaki coastal environment* (2015) and subsequent consultation undertaken as part of the Coastal Plan review. The report contains further information on the Taranaki coastal environment as a whole and the details of the assessments carried out to determine which coastal areas were considered to have outstanding value.

Areas of Outstanding Natural Character (ONC)	Map Reference
ONC 1 - Parininihi	Map Link
	Map - 43
ONC 2 - Mimi Estuary	Map Link
	Map - 7
ONC 3 – Paritūtū, Ngā Motu (Sugar Loaf Islands) and Tapuae	Map Link
	Map - 44
ONC 4 - Whenuakura Estuary	Map Link
	Map - 36
ONC 5 - Waipipi Dunes	Map Link
	Map – 36, 37
ONC 6 - Project Reef	Map Link
	Map - 42
ONC 7 - North and South Traps	Map Link
	Map - 41
ONC 8 - Waitōtara	Map Link
	Map – 38, 39

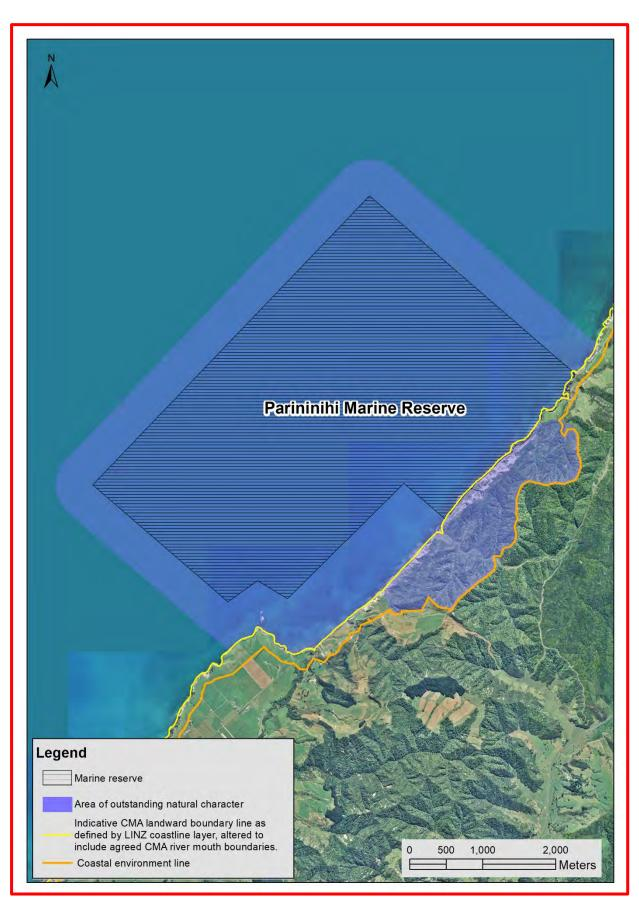
Areas that are Outstanding Natural Features or Landscapes (ONFL)	Map Reference
ONFL 1 - Waihī Stream to Pariokariwa Point	Map Link
	Map - 1, 2, 3, 4, 5, 43
ONFL 2- Paritūtū, Ngā Motu (Sugar Loaf Islands) and Tapuae	Map Link
	Map - 44
ONFL 3 - Hangatahua (Stony) River	Map Link
	Мар - 17
ONFL 4 - Oaonui (Sandy Bay)	Map Link
	Мар - 23
ONFL 5 - Kaūpokonui	Map Link
	Map - 28
ONFL 6 - Kapuni Stream	Map Link
	Map - 29
ONFL 7 - North and South Traps	Map Link
	Map - 41
ONFL 8 - Waverley Beach	Map Link
	Map - 38
ONFL 9 - Waitōtara	Map Link
	Map – 38, 39

### ONC 1 Parininihi

Parininihi includes intact coastal forest, spectacular coastal white cliffs, and a marine reserve which provide exceptional and unique biotic and abiotic values along an unmodified and wild section of coastline.

Natural character attributes	Values and characteristics	Degree of natural character
Abiotic	<ul> <li>Unmodified and diverse habitats comprising coastal forest, Waipingau Stream and dune system, and offshore reefs</li> <li>The spectacular and prominent White Cliffs coastal cliffs are identified as a well defined landform of scenic value</li> <li>An extensive offshore reef system – unique for the generally sandy north Taranaki coastline</li> </ul>	Very high
Biotic	<ul> <li>The marine reserve contains internationally important sponge gardens, a high diversity of fish species and important habitat for crayfish and pāua</li> <li>Part of a larger indigenous forest feature, the coastal margins contain one of the best remaining examples of primary coastal hardwood and podocarp-hardwood forests on the west coast of the North Island</li> <li>The forest provides core habitat for many threatened species and contains a large number of regionally significant species</li> <li>Dune system at the mouth of Waipingau Stream supports the only natural population of pīngao (<i>Ficinia spiralis</i>) in the New Plymouth district</li> </ul>	Very high
Perceptual and experiential	<ul> <li>Human activity is minimal associated with low impact recreation use</li> <li>The experience maintains a high sense of wildness and remoteness encountered along a dynamic coastal edge</li> </ul>	Very high
	Overall Rating	Outstanding





Parininihi.

## ONC 2 Mimi Estuary

Mimi Estuary is relatively unmodified providing exceptional biophysical values and high scenic associations.

Natural character attributes	Values and characteristics	Degree of natural character
Abiotic	• Diverse and rare range of habitat types including riverine estuary, small tidal bays, estuary margins, and sandy foreshore	Vory high
	Unmodified natural processes including sand spit and dune processes and river mouth oscillation	Very high
Biotic	• Small tidal bays contain a variety of specialised native flora. 'Regionally Distinctive' species include natural populations of saltmarsh ribbonwood (Plagianthus divaricatus), coastal tree daisy (Olearia solandri) and koromiko (Veronica stricta var. macroura)	
	<ul> <li>Provides important habitats for a diverse range of resident and migratory birds including the Threatened (Nationally Vulnerable) Northern New Zealand dotterel (Charadrius obscurus aquilonius), Caspian tern (Hydroprogne caspia) and red-billed gull (Larus novaehollandiae scopulinus)</li> </ul>	Very high
	Margins of the south side of the estuary contain a well established variety of mainly native plants	, ,
	• A small population of 'At Risk (Relict)' pingao (Ficinia spiralis) has established from planting on the foreshore beach area	
	The estuary contains diverse and regionally distinctive native fish	
Perceptual and experiential	Human activity is minimal associated with low impact recreation use	Lligh
	The experience maintains a sense of remoteness and high scenic associations	High
	Overall Rating	Outstanding

### ONC 3 <u>Paritūtū,</u> Ngā Motu (Sugar Loaf Islands) and Tapuae

Paritūtū, Ngā Motu (Sugar Loaf Islands) and Tapuae express a relatively unmodified seascape that includes volcanic islands and subtidal formations which provide exceptional biophysical values and very high wild and scenic associations.

Natural character attributes	Values and characteristics	Degree of natural character
Abiotic	<ul> <li>A diverse range of habitats including islands and stacks, and subtidal canyons, caves, large pinnacles, boulder fields, rock reefs and sand flats</li> <li>Sugar Loaf Islands have significant scientific and educational value</li> </ul>	Very high
Biotic	<ul> <li>The islands support a diverse range of indigenous plant species including 'Threatened (Nationally Endangered)' Cook's scurvy grass (<i>Lepidium oleraceum</i>)</li> <li>The islands contain a diverse range and significant number of nesting birds including the 'Threatened (Nationally Endangered)' reef heron (<i>Egretta sacra sacra</i>)</li> <li>The marine protected area and marine reserve contain a diverse range of fish species, encrusting sponges and bryozoans</li> <li>The marine protected area and marine reserve provide important habitat for crayfish and pāua</li> <li>Contains the largest fur seal breeding colony on the west coast of the North Island</li> <li>Marine mammals observed at times include common dolphins, pilot whales, orca, humpback whales and southern right whales</li> </ul>	Very high
Perceptual and experiential	<ul> <li>Within the marine protected area and marine reserve, human activity is minimal associated with low impact recreational use</li> <li>Expansive seascape with minimal apparent modification to retain wild scenic associations</li> </ul>	Very high
	Overall Rating	Outstanding

## ONC 4 Whenuakura Estuary

Whenuakura expresses a relatively unmodified estuary which provide exceptional coastal habitat with significant areas of native vegetation and wildlife.

Natural character attributes	Values and characteristics	Degree of natural character
Abiotic	<ul> <li>Whenuakura Estuary is relatively unmodified with diverse habitats comprising extensive mudflats, tidal lagoons, an adjacent perched freshwater lagoon, a sand bar and an island forming intermittently</li> <li>Perched freshwater lagoon and coastal swamp areas</li> <li>Unmodified mudstone coastal cliffs</li> </ul>	High
Biotic	<ul> <li>Predominantly indigenous flora including coastal swamp and wetland habitat</li> <li>Several threatened, at risk or uncommon indigenous flora and fauna including the largest intact patches known in New Zealand of a mat forming button daisy, (<i>Leptinella dispersa subsp</i>) on wet mudstone cliffs</li> <li>The Threatened (Nationally Endangered) Australasian bittern inhabits the wetland and coastal swamp areas and Nationally Vulnerable species such as caspian tern (<i>Sterna caspia</i>) and New Zealand dotterel utilise the coast and estuary</li> <li>The migratory route of several bird species including the variable oystercatcher (<i>Haematopus unicolor</i>) and royal spoonbill (<i>Platalea regia</i>)</li> </ul>	Very high
Perceptual and experiential	<ul> <li>Minimal modification throughout the estuary and margins which retains strong wild and scenic associations</li> <li>Presence of birds amplifies perceived level of naturalness</li> </ul>	Very high
	Overall Rating	Outstanding

## ONC 5 Waipipi Dunes

Waipipi Dunes express a relatively intact coastal dune system which includes significant areas of native vegetation and wildlife.

### <u>Map Link</u> Map – 36, 37

Natural character attributes	Values and characteristics	Degree of natural character
Abiotic	<ul> <li>The Waipipi Dunes consist of a highly dynamic complex of low (less than 4 m) dunes and small wet sand flats and depressions (swales) extending from the coast inland 200-300 m to taller (15 m) more stable relic foredunes</li> <li>Permanent wetland swales</li> </ul>	
	<ul> <li>Identified as the only sizeable area in the Foxton Ecological Area with no artificially induced erosion caused by livestock or recreational vehicle tracks</li> </ul>	Very high
	• Some very low level grazing is evident on secondary dunes separated from primary dunes established along the coastal edge	
	Most of the area remains dynamic and is continually being eroded by wind and wave action	
Biotic	• Predominantly indigenous dune vegetation with some areas of marram and exotic grass / scrub species established on secondary dunes	
	<ul> <li>Dunes contain significant population of pingao (Ficinia spiralis). Sand spike sedge (Eleocharis neozelandica), sand gunnera (Gunnera arenaria) and sand daphne (Pimelea villosa) are also present (all identified as species At Risk and Declining)</li> </ul>	High
	• Includes Significant Natural Area and Regionally Significant Wetland recognising the importance of dune vegetation and habitat	
Perceptual and experiential	Expansive series of unmodified dune landforms retain a strong sense of wildness and isolation along an intact coastal edge	Very high
	A sense of remoteness is amplified by difficult access which increases perceived naturalness	
	Overall Rating	Outstanding

### ONC 6 Project Reef

The Project Reef is an unusually hard and shallow (23 m) structure for its distance offshore (11 km). The clear offshore waters and shallow depth enable the growth of important kelp beds. The reef provides complex habitat supporting a diverse range of marine invertebrates and fish. The unmodified seascape provides exceptional biophysical values with a high sense of wilderness.

Natural character attributes	Values and characteristics	Degree of natural character
Abiotic	<ul> <li>High relief reef comprised of unusually hard cemented concretionary shelly sandstone surrounded by shell hash</li> <li>Shallow depth considering the distance offshore providing an excellent light climate less prone to influence from cliff erosion, river events and other land-based activities</li> <li>Unmodified and diverse marine habitats including cracks, crevices, caves and overhangs</li> </ul>	Very high
Biotic	<ul> <li>Unusually high diversity of encrusting sensitive benthic invertebrates including dense assemblages of sponges, hydroids and bryozoa, providing valuable biogenic habitat for other invertebrates and fish</li> <li>Important kelp (<i>Ecklonia radiata</i>) beds</li> <li>Abundant and diverse fish assemblages with evidence the reef provides an important nursery ground for blue cod</li> <li>Complex habitat supporting crayfish (<i>Jasus edwardsil</i>), eels, rays, carpet shark (<i>Cephaloscyllium isabella</i>) and many species of reef fish</li> </ul>	Very high
Perceptual and experiential	<ul> <li>Human activity is minimal associated with low impact recreation use</li> <li>The experience maintains a high sense of wildness and remoteness</li> </ul>	Very high
	Overall Rating	Outstanding

## ONC 7 North and South Traps

The North and South Traps comprise a large reef system located approximately 6 km offshore from Pātea.

Natural character attributes	Values and characteristics	Degree of natural character
Abiotic	Two large adjoining pinnacle reefs – unusual features on a shelf region dominated by sand	Very high
Biotic	<ul> <li>Important kelp (<i>Ecklonia radiata</i>) beds</li> <li>Diverse range of fish and encrusting sponge species</li> <li>Valuable habitat for crayfish</li> </ul>	Very high
Perceptual and experiential	<ul> <li>Human activity is minimal associated with low impact recreational use</li> <li>The experience maintains a high sense of wilderness and remoteness</li> </ul>	Very high
	Overall Rating	Outstanding

### ONC 8 Waitōtara

Waitōtara contains exceptional biophysical values along an unmodified coastal edge which retains very high wild and scenic associations.

### <u>Map Link</u> Map – 38, 39

Natural character attributes	Values and characteristics	Degree of natural character
Abiotic	<ul> <li>Actively eroding broken foredune, and extensive series of undulating dunes with hollows and relic foredunes further inland parallel to the beach</li> <li>Contrasting limestone and sedimentary rock outcrops amongst foredune areas</li> <li>Piliocene section along bank of Waitōtara River together with fossilised totara stumps and ventifacts which have high scientific and educational interest</li> </ul>	Very high
Biotic	<ul> <li>The area contains a diverse range of habitat types including riverine, lacustrine and palustrine wetland systems</li> <li>The foredune is made up of spinifex (<i>Spinifex sericeus</i>) and the At Risk ( Declining) pīngao (<i>Ficinia spiralis</i>) with scattered exotic marram (<i>Ammophila arenaria</i>) interspersed with outcrops containing iceplant and glasswort</li> <li>The wetlands and dune systems provide core habitat for Threatened and At Risk native plant and animal species including the Threatened (Nationally Critical) erect herb Sebaea (<i>Sebaea ovata</i>)</li> <li>The reserve also provides habitat for coastal and migratory birds and is occasionally visited by the Threatened (Nationally Critical)kotuku or white heron (<i>Ardea modesta</i>)</li> </ul>	Very high
Perceptual and experiential	<ul> <li>Human activity is minimal associated with low impact recreation use</li> <li>The experience maintains a high sense of wildness and remoteness retained along the coastal edge</li> </ul>	Very high
	Overall Rating	Outstanding

### ONFL 1 Waihī Stream to Pariokariwa Point

Waihī Stream to Pariokariwa Point reveals an exceptional sequence of elevated marine terraces and striking coastal white cliffs with erosion along the soft sedimentary rock creating an impressive array of formations. The coastal management area extends out one nautical mile (1.85 km) covering offshore spawning grounds, and areas frequented by marine mammals.

### Map Link Map – 1, 2, 3, 4, 5, 43

Landscape/feature	attributes	Values and characteristics	Assessment
Biophysical	Natural science values	<ul> <li>Uplift and active erosional processes have carved an impressive sequence comprising a narrow marine terrace dissected by two estuaries, towering coastal cliffs, and a diverse range of coastal stacks, islands, caves and arches</li> <li>Several Geopreservation Sites which encompass the north Taranaki uplifted marine terraces (from Tongaporutu north), Möhakatino Estuary and unusually squat sandspit and swamp, spectacular caves, arches and sea stacks carved out of the sedimentary cliffs at Möhakatino and Tongaporutu, exposed sedimentary structures at Tongaporutu, the spectacular and prominent coastal White Cliffs, and the only reef and shore platform north of New Plymouth at Pariokariwa Point</li> <li>Möhakatino, Tongaporutu and Parininihi are the few remaining areas in the region that support true coastal forest</li> <li>Offshore fish breeding grounds within open coastal waters</li> <li>Marine reserve contains significant scientific and ecological values including internationally important sponge gardens</li> <li>Möhakatino and Tongaporutu estuaries contain important breeding areas for native fish. Tongaporutu Estuary contains abundant shellfish with high species diversity and excellent examples of saltmarsh communities</li> <li>The only mainland nesting site for grey-faced petrel (<i>Pterodroma macroptera gouldi</i>) in Taranaki at Rapanui</li> <li>Offshore stacks and cliff edges have breeding colonies of a number of seabirds</li> <li>At Risk (Declining) northern blue penguin (<i>Eudyptula minor iredale</i>) recorded as nesting in the area</li> <li>A variety of threatened, at risk and regionally distinctive flora and fauna species present</li> </ul>	Very high
Sensory	Legibility or expressiveness Aesthetic and scenic values	<ul> <li>The marine terrace and associated coastal stacks, arches and caves and coastal White Cliffs are highly legible of formative and continuing erosional processes and uplift</li> <li>The narrow marine terrace, coastal stacks and the White Cliffs are striking features that remain strong in the memory</li> <li>The form of the narrow marine terrace is accentuated by pastoral cover and the steep hill country behind</li> <li>Highly natural and scenic values within Möhakatino and Tongaporutu estuaries</li> <li>Small and sporadic coastal edge development remains subordinate to the landscape</li> </ul>	Very high
	Transient values	<ul> <li>Presence of wildlife throughout different times of the day and year</li> <li>Climatic changes and changing moods, sounds and smells of the sea remain highly apparent</li> </ul>	

Landscape/feature	attributes	Values and characteristics	Assessment
		Lighting exemplifies the coastal White Cliffs and black volcanic sand at their base at different times of the day	
Associative	Shared and recognised values	<ul> <li>The area is used for swimming, diving and fishing and has high scenic value</li> <li>The high scenic values of the landscape are the subject of many photographs and paintings</li> <li>The White Cliffs are iconic to the region</li> <li>Popular walking track along the terrace edge, White Cliffs and beach</li> </ul>	
	Tangata whenua values	<ul> <li>Ngāti i Tama is the most northern of the Taranaki iwi. They are the descendants of Whata, Rakeiora and Tamaariki of the Tokomaru waka which came ashore and landed at the Möhakatino River</li> <li>This coastline contains a number of significant pā sites including Kawau, Katikatiaka and Pukearuhe.</li> <li>This coastline is dotted with pūkāwa (reefs) predominantly of papa or sandstone from where mātaitai (seafood) such as kuku/mussels and kõura/crayfish were harvested. Further out to sea were the rich fishing grounds where tāmure/snapper and kahawai were plentiful. Most of this area is now included in the Parininihi Marine Reserve</li> </ul>	Very high
	Historical associations	<ul> <li>River baches at Tongaporutu</li> <li>SS Alexandra shipwreck in shallow waters offshore from Pukearuhe</li> <li>Recognised former pā sites at Tongaporutu, Kawau, Te Puia and Pukearuhe and redoubt at Pukearuhe</li> <li>Former sea stacks the 'Three Sisters' and Māori petroglyphs carved into cave walls were recognised as important natural geological formations and a cultural and historic site, respectively, at Tongaporutu</li> </ul>	
		Overall Rating	Outstanding

## ONFL 2 <u>Paritūtū,</u> Ngā Motu (Sugar Loaf Islands) and Tapuae

Paritūtū, Ngā Motu (Sugar Loaf Islands) and Tapuae form a distinctive seascape which has been formed by volcanic and erosional processes and contributes significant ecological, scientific, cultural and recreational values.

Landscape/feature attributes		Values and characteristics	Assessment
Biophysical	Natural science values	<ul> <li>The Sugar Loaf Islands are the oldest volcanic formations in Taranaki, and the type locality for taranakite (phosphate mineral deposit found on the islands) (recognised as a Geopreservation Site)</li> <li>The area contains a diverse range of subtidal landforms including spectacular canyons, caves, large pinnacles, and boulder fields</li> <li>Diverse range and significant number of nesting sea birds present on the islands</li> <li>The islands are important breeding and haul-out sites for kekeno/New Zealand fur seals, and the area represents the largest breeding site for this species on the west coast of the North Island</li> <li>Diverse range of fish species, encrusting sponges and bryozoans</li> <li>Threatened, At Risk and Regionally Distinctive species present</li> </ul>	Very high
Sensory	Legibility or expressiveness Aesthetic and	<ul> <li>Paritūtū, the islands and subtidal landscape are highly expressive of their geological formation through volcanic and erosional processes</li> <li>Limited coastal edge development and modification of the islands retains a very high level of naturalness and exposed coastal edge experience</li> </ul>	
	scenic values	<ul> <li>Striking contrast between the water and cone shaped <b>Paritūtū</b> and islands which protrude steeply out of it</li> <li><b>Paritūtū</b> and the islands are striking features that remain strong in the memory</li> </ul>	Very high
	Transient values	<ul> <li>Lighting and shadow exemplifies <b>Paritūtū</b> and the islands at different times of the day</li> <li>Presence of wildlife throughout different times of the day and year</li> <li>Climatic changes and the changing moods, sounds and smells of the sea remain highly apparent</li> <li>Two of the near-shore islands connect with the mainland at low tide</li> </ul>	
Associative	Shared and recognised values	<ul> <li>The area is popular for walking, swimming, diving, surfing, fishing and kayaking</li> <li>Paritūtū and the islands are iconic to the region</li> <li>The high scenic values of the landscape are the subject of many photographs and paintings</li> </ul>	Very high
	Tangata whenua values	• Paritūtū, Ngā Motu (area returned to Te Atiawa and Taranaki lwi as part of Treaty settlement agreements with the Crown and local authorities	

Landscape/feature attributes	Values and characteristics	Assessment
	<ul> <li>Area of cultural, historical and spiritual importance to Taranaki and Te Atiawa Iwi. Ngāmotu was occupied at differing times by Taranaki and Te Atiawa Iwi. Sites of significance include Paritūtū, Motu-o-Tamatea, Mataora, Motumahanga, Moturoa, Whareumu, Pararaki, Waikaranga, Tokatapu, Tokamāpuna (Tokomāpuna), Koruanga (Motukūkū) and Onukutaipari. The wider area provided for a rich source of seafood and fish species such as tāmure/snapper, kõura/crayfish and kahawai. The islands were also occupied in seasonal times and evidence of occupation can also be found. The sandy beaches of Moturoa and Onukutaipari provided ease of launch for waka within a short distance to the fishing grounds and areas for setting nets and pots</li> <li>The traditions of Taranaki Iwi illustrate the ancestral, cultural, historical associations to this area. The Tapuae coastal marine area is of high importance as it contains a number of significant pā and kāinga, including tauranga waka and pūkāwa (reefs)</li> </ul>	
Historical associations	<ul> <li>Remnants of small port developments on some of the islands</li> <li>Refuge and/or pā sites located on Paritūtū and the islands</li> <li>Petroglyphs (Māori rock art) in the area</li> </ul>	
	Overall Rating	Outstanding

## ONFL 3 Hangatahua (Stony) River

Hangatahua (Stony) River forms a striking boulder lined braided river which carries water from between Mount Taranaki and the Pouakai Range. It is referred to in Māori mythology and frequently represented in art and literature as the most sacred river of the Taranaki region.

Landscape/feature	attributes	Values and characteristics	Assessment
Biophysical	Natural science values	<ul> <li>The only braided river within the Taranaki region and largest and most prominent river carrying water from Mount Taranaki to the sea</li> <li>The rounded boulders lining the river channel form a striking feature associated with the geology of the river</li> <li>A source of sphagnum moss wetlands in the headwaters supports clean water with strong biotic associations</li> <li>High native fish diversity and presence of threatened species</li> </ul>	High
Sensory	Legibility or expressiveness	• The formative processes associated with a braided river form and rounded boulders which roll down the river in high water is highly legible	
	Aesthetic and scenic values	<ul> <li>Most of the river bed retains a high natural form with limited modification</li> <li>The margins of the river typically define an abrupt edge with a working rural landscape</li> <li>The configuration of a large boulder lined braided river and crystal clear water are striking features within the landscape which remain strong in the memory</li> <li>Limited discordant elements disrupt the distinctive pattern of boulders along the river bed channel</li> </ul>	Very high
	Transient values	<ul> <li>Hangatahua (Stony) River catchment is exposed to some of the heaviest rain in New Zealand with rocks rolling down the river in accelerated river flows frequently changing its course</li> <li>At other times the river is recognised for having waters so clear that it appears that it isn't there, however this has declined in more recent years due to natural erosion higher up the catchment in Egmont National Park</li> </ul>	
Associative	Shared and recognised values	<ul> <li>The river is iconic to the region and identified in literature and art as being the most sacred river in Taranaki</li> <li>Popular for angling and swimming, tramping and walking along river margins, and surfing at Kumera Patch surf break which is off the mouth of the river</li> </ul>	
	Tangata whenua values	<ul> <li>The river and the surrounding area have strong cultural and spiritual associations for Taranaki lwi. The area contains significant pā and kāinga, including tauranga waka and pūkāwa (reefs)</li> </ul>	Very high
	Historical associations	• The outstanding natural characteristics and features of the waters of the Hangatahua (Stony) River were formally recognised and protected through the first water conservation order in New Zealand (the Local Water Conservation (Stony (Hangatahua) River) Notice 1985). Numerous former pā and village sites are situated along the river banks	
		Overall Rating	Outstanding

## ONFL 4 Oaonui (Sandy Bay)

Oaonui (Sandy Bay) forms the largest area of intact dunelands in the ring plain and supports a diverse range of dune habitat with very high associated recreation, community and cultural recognition.

Landscape/feature attributes		Values and characteristics	Assessment
Biophysical	Natural science values	<ul> <li>Oaonui (Sandy Bay) is largely unmodified and forms the only significant remaining area of coastal sand dunes within the volcanic ring plain (recognised as a Geopreservation Site)</li> <li>The main sand dune area has been retired from grazing and is vegetated with mixed native and exotic colonising species</li> <li>Some pīngao (<i>Ficinia spiralis</i>), which is identified as At Risk ( Declining), is also present</li> <li>Important seabird and shorebird feeding, breeding and resting area</li> <li>The beach provides core habitat for a wide variety of threatened and rare flora and fauna species</li> </ul>	High
Sensory	Legibility or expressiveness	• The sand dune system is highly expressive of its geological formation revealing legible sand and wind patterns	
	Aesthetic and scenic values	<ul> <li>The sand dune system appears largely intact and uncompromised by modification (the Maui pipeline passes beneath part of the shoreline without disrupting the form of the overlying dunes)</li> <li>Vegetation established throughout the dunes appears functional and healthy and has been enhanced through an ongoing community restoration project</li> <li>As the only area of expansive sand dunes within the volcanic ring plain the sandy beach and adjoining dunes are a striking feature along the predominately rocky coastal edge</li> <li>Low level dune vegetation appears in harmony with the overlying sand</li> </ul>	Very high
	Transient values	<ul> <li>Changing sand patterns through moving sand</li> <li>Presence of wildlife including influx of migratory birds</li> </ul>	
Associative	Shared and recognised values	<ul> <li>The beach is renowned for windsurfing and kite surfing.</li> <li>Popular surf casting spot and provides for a range of active and passive recreational experiences</li> </ul>	
	Tangata whenua values	The area contains a number of pā and kāinga including tauranga waka and pūkāwa (reefs)	Very high
	Historical associations	<ul> <li>Several pā and occupation sites occur in the vicinity as well as an urupā (burial ground)</li> <li>The shipwreck 'Northern Monarch' lies offshore</li> </ul>	
	Overall Rating		

## ONFL 5 Kaūpokonui

Kaūpokonui forms a distinctive coastal edge, which has been cut into south Taranaki's rugged coastline through stream mouth oscillation and contributes important recreation and cultural values associated with lowered river terraces and accessible dunes.

Landscape/feature attributes		Values and characteristics	Assessment
Biophysical	Natural science values	<ul> <li>Steep enclosing terrace scarps which reach approximately 40 m above the coastal edge</li> <li>Significant scientific values including the remains of several species of moa and other extinct birds</li> <li>Presence of threatened, at risk and regionally distinctive flora species</li> <li>Inanga spawning site</li> </ul>	High
Sensory	Legibility or expressiveness	• The formative processes of stream mouth oscillation are clearly expressed and reveal down cutting resulting in a large break in the cliffs	
	Aesthetic and scenic values	<ul> <li>Low impact recreation and camping facilities contained along the true left bank of the Kaūpokonui River</li> <li>The area of dunes retain a high level of naturalness and intact forms</li> <li>A vivid contrast between the flat terrace of the ring plain and the open and deep valley encompassing the terraces adjoining the Kaūpokonui Stream</li> <li>The camping ground and associated buildings remain low impact and ensure the coherence of natural values in the wider area are retained</li> </ul>	Very high
	Transient values	<ul> <li>Changing patterns in the dune fields through moving sand</li> <li>Presence of wildlife throughout different times of the day and year</li> </ul>	
Associative	Shared and recognised values	<ul> <li>The landscape is highly valued by locals and tourists for camping, swimming, fishing and surfing</li> <li>Kaūpokonui is commonly cited as the 'jewel of South Taranaki' in terms of amenity values</li> </ul>	
	Tangata whenua values	• The area is significant to Ngā Ruahine lwi in that the river was named by Turi the captain of the waka Aotea Utanganui. The flat lands adjacent were named by Turi (Maraekura) where an ancient ceremony was performed to enhance his mana.	Very high
	Historical associations	<ul> <li>Former pā site identified at mouth of the Otakeho Stream</li> <li>Midden site at Kaūpokonui/Otamare Māori Reservation</li> <li>Important moa hunting archaeological site with nine species of moa and 59 species of other birds being found in the area</li> </ul>	
	Overall Rating		

## ONFL 6 Kapuni Stream

The mouth of the Kapuni Stream together with an eroding coastline have carved adjoining peninsula and island forms with very high historical and Māori importance.

Landscape/feature attributes		Values and characteristics	Assessment
Biophysical	Natural science values	<ul> <li>Steep river scarp terraces and a retreating coastline have carved an impressive configuration of a natural peninsula and flat topped island along the coastline</li> <li>Threatened, at risk and regionally distinctive flora and fauna species present</li> </ul>	High
Sensory	Legibility or expressiveness	• The remnant stream channel and associated island and peninsula are highly legible of the formative fluvial processes along steep cliffs formed along an eroding coastline	
	Aesthetic and scenic values	<ul> <li>Whilst the area gains much of its significance from historic structures and events that occurred, the river escarpments and terraces have limited levels of modification and retain a strong sense of naturalness</li> <li>The steep natural peninsula and island forms striking and memorable features along the coastal edge</li> <li>The steep coastal scarps remain formidable along the coastal edge with no significant discordant elements in the vicinity of escarpment edges</li> </ul>	Very high
	Transient values	<ul> <li>Lighting and shadow exemplifies the steep natural cut forms at different times of the day</li> <li>Opportunities to encounter a variety of wildlife through different times of the day and year</li> </ul>	
Associative	Shared and recognised values	• Widely recognised as a former pā site as a distinctive flat topped island marking the entrance to Kapuni Stream	
	Tangata whenua values	<ul> <li>This area contains significant pā and kāinga, including tauranga waka and pūkāwa.</li> <li>Waimate Orangi-tuapeka were fighting pā on the banks of the Kapuni Stream, where the last battle between the Taranaki tribes and the Waikato tribes was fought (1830). The outcome was an agreement of ever lasting peace between the Paramount Waikato Chief Potatau Te Wherowhero and the Taranaki chiefs.</li> </ul>	Very high
	Historical associations	<ul> <li>The site of several pā, villages and archaeological sites along the island and lowered terraces adjoining the margins of the river</li> <li>Waimate is the site of the first clash between Māori and British troops in New Zealand</li> </ul>	
		Overall Rating	Outstanding

## ONFL 7 North and South Traps

The North and South Traps are two high-relief rocky reef systems that form a distinctive seascape and contribute significant ecological, cultural and recreational values.

Landscape/feature attributes		Values and characteristics	Assessment
Biophysical	Natural science values	<ul> <li>Two adjoining reef systems comprising tall underwater pinnacles – a rare feature for the sandy coast</li> <li>Biotic values, particularly kelp (<i>Ecklonia radiata</i>) beds, diverse fish and sponge communities and valuable habitat for crayfish</li> <li>Significant ecological values including kelp beds (<i>Ecklonia radiata</i>) and a diverse range of fish and sponge communities and species</li> <li>Important habitat for crayfish</li> </ul>	Very high
Sensory	Legibility or expressiveness	Unique marine feature for this part of the coast	
	Aesthetic and scenic values	<ul> <li>Strikingly colourful reef walls due to a diverse range of different encrusting organisms including seaweeds, sponges and anemones</li> <li>Seascape is largely unmodified by human intervention and comprises a naturally functioning and healthy ecosystem</li> </ul>	Very high
	Transient values	<ul> <li>Presence of wildlife throughout different times of the day and year</li> <li>Climatic changes influence seawater clarity affecting the perception of aesthetic values</li> </ul>	
Associative	Shared and recognised values	<ul> <li>Popular recreational fishing and diving area</li> <li>Perceptual and experiential values including a high sense of wildness and remoteness; minimal human activity associated with low impact recreation use</li> </ul>	
	Tangata whenua values	<ul> <li>This area was and still is known by the local iwi and hapū as a rich fishing ground.</li> <li>Source of kaimoana including crayfish</li> </ul>	Very high
	Historical associations		
Overall Rating			Outstanding

### ONFL 8 Waverley Beach

Waverley Beach reveals an exceptional cross section through the elevated marine terraces, with erosion along the soft sedimentary rock creating an impressive array of rugged and varied coastal cliff forms.

Landscape/feature attributes		Values and characteristics	Assessment
Biophysical	Natural science values	<ul> <li>Part of the south Taranaki uplifted marine terraces, New Zealand's most complete sequence of uplifted marine terraces</li> <li>Varied eroded coastal edge with a diverse range of coastal stacks, caverns, ravines and blow holes carved into the cliffs by wave erosion (recognised as a Geopreservation Site)</li> <li>Fossilised totara tree stumps and logs in the intertidal area (recognised as a Geopreservation Site)</li> <li>Fossil shellbed located at the base of the cliffs, north of the settlement</li> <li>There are native herbfields on the cliff tops containing a diverse range of specialised coastal cliff species</li> <li>A thriving population of the Threatened (Nationally Vulnerable) minute succulent <i>Crassula manaia</i></li> <li>'Threatened' and 'At Risk' species present</li> </ul>	Very high
Sensory	Legibility or expressiveness Aesthetic and scenic values Transient values	<ul> <li>Coastal cliffs are highly expressive of soft uplifted marine terraces becoming eroded along an exposed coastal edge</li> <li>No apparent coastal edge development and limited inland modification within the southern component of the landscape retains a very high level of naturalness and exposed coastal edge experience</li> <li>Varied cliff forms generate a highly memorable experience along the coastal edge</li> <li>Sand lined beaches along steep rugged coastal cliffs are void of discordant elements that could disrupt their rugged character</li> <li>Climatic changes and the changing moods, sounds and smells of the sea remain highly apparent</li> </ul>	Very high
Associative	Shared and recognised values Tangata whenua values Historical associations	<ul> <li>The area is used for swimming and fishing and has high scenic value</li> <li>The setting sun in the west has been the subject of many paintings and photographs taken from within the coastal cliffs</li> <li>The area is of significance for mahinga kai to Māori and Ngā Rauru</li> <li>This area contains significant pā and kāinga including tauranga waka and mātaitai (kaimoana) reefs.</li> <li>Archaeological finds recorded on NZAA database</li> <li>Former Waverley arch was recognised as an important natural geological formation in this area</li> </ul>	Very high
	Overall Rating		

### ONFL 9 Waitōtara

Waitōtara contains exceptional biophysical values along an unmodified coastal edge which retains very strong wild and scenic associations.

#### Map Link Map – 38, 39

Landscape/feature attributes		Values and characteristics	Assessment
Biophysical	Natural science values	<ul> <li>Combined river mouth, low promontory of shell-limestone outcrops and a very dynamic dune system</li> <li>Several Geopreservation Sites which encompass Wilkies Bluff Plioscene section (on the true left bank of the Waitōtara River), the prominent remains of a tōtara forest that has been drowned and preserved by rising sea-levels or local subsidence; the best example of an area abundant in ventifacts (hardened rocks shaped by wind-blown sand) in the country and one of the largest relatively unmodified dune systems in the Taranaki region</li> <li>Two distinct vegetation types associated with the dunes and outcrops</li> <li>One of the best examples of native pīngao-dominated dune fields in the region with the foredune near the Waitōtara River covered almost entirely in native spinafix</li> <li>Seabird feeding, breeding and resting area</li> <li>Various Threatened and At Risk species present</li> </ul>	Very high
Sensory	Legibility or expressiveness Aesthetic and scenic values Transient values	<ul> <li>The Waitōtara Estuary and surrounding dune system are highly expressive of their geological formation through erosional and depositional and inundation processes</li> <li>No apparent coastal edge development and limited inland modification retains a very high level of naturalness and exposed coastal edge experience</li> <li>Striking contrast between native plants on outcrops and dune areas</li> <li>Wild coastal influences retain a highly memorable experience along the coastal edge</li> <li>Whilst some recreational tracks are evident, the area predominately lacks any discordant elements</li> <li>Climatic changes and the changing moods, sounds and smells of the sea remain highly apparent</li> </ul>	Very high
		<ul> <li>Presence of wildlife throughout different times of the day and year</li> <li>Changing dune forms and water drainage patterns through moving sand and changing hydrological conditions</li> <li>Fossilised forest evident in estuary at low tide</li> </ul>	
Associative	Shared and recognised values	<ul> <li>Considerable public interest and education value associated with Geopreservation Sites</li> <li>Popular fishing area with whitebaiting along the Waitōtara River</li> </ul>	Very high
	Tangata whenua values	<ul> <li>Evidence of historic coastal settlement with the area being of significance for mahinga kai/ food gathering</li> <li>Area contains significant pā and kāinga, including tauranga waka and mātaitai (kaimoana) reefs.</li> </ul>	<i>. ,</i> <del>y</del>

Landscape/feature attributes	Values and characteristics	Assessment
Historical associations	• The area provided a ferry punt landing for early European settlers and was the site of the original Waitotara Hotel the 'Rising Sun', which used a cliff cave as the cellar	
	Overall Rating	Outstanding

# Schedule 3 – Coastal water quality

This schedule identifies the areas within the coastal marine area where providing for <u>consented discharges</u> has lead to localised degradation of water quality, resulting in restrictions to shellfish gathering and recreational bathing. Restrictions may also occur in other areas of the coast as a result of <u>unauthorised discharges</u> or <u>natural</u> degradation of water quality.

#### Table 1: Sites where use is restricted due to consented discharges leading to localised degradation of coastal water quality

Location	Reason	Restriction
Waiwhakaiho River mouth to the Mangatī Stream mouth	Discharge of treated municipal wastewater from the New Plymouth wastewater treatment plant, through marine outfall structure 450 m offshore north of the Waiwhakaiho River mouth.	Permanent restriction on collection of shellfish
Waitara embayment	Discharge of screened untreated municipal wastewater via the Waitara Marine Outfall, 1250 m offshore of the Waitara river mouth, during high flow events at the Waitara Pump Station	Temporary restriction on collection of shellfish Temporary restriction on recreational bathing
Waihī Stream (Hāwera) to Tāngāhoe River	Discharge of treated municipal wastes generated in the Hawera and Eltham townships, including treated meat processing and dairy industry wastes, through a combined marine outfall, 1845 m offshore, near Hawera.	Temporary restriction on collection of shellfish

# Schedule 4 – Significant indigenous biodiversity

This schedule identifies indigenous species, ecosystems and habitats identified as being regionally significant for their coastal indigenous biodiversity values.

Schedule 4A includes a table identifying coastal indigenous flora and fauna species identified as threatened or at risk of extinction as defined by the New Zealand Threat Classification System and the International Union for Conservation of Nature and Natural Resources classification. Regionally Distinctive species are also included in this table. Naturally rare and uncommon ecosystem types found on the Taranaki coast are listed below the table.

Schedule 4B identifies sensitive marine benthic habitats found within or in the vicinity of the Taranaki CMA.

### Schedule 4A – Significant species and ecosystems

### Threatened, At Risk and Regionally Distinctive Species

						Found			
	Group	Scientific name	NZTCS <sup>1</sup> category and (conservation status)	IUCN <sup>2</sup> Classification	Regionally Distinctive	Estuary (CMA or Land)	Intertidal (CMA)	Coastal bioclimatic zone (above CMA)	Marine (CMA)
Bird	Antarctic prion	Pachyptila desolata	At Risk ((Naturally Uncommon))	Least concern					$\checkmark$
	Antipodean wandering albatross	Diomedea antipodensis antipodensis	Threatened (Nationally Critical)	Vulnerable					$\checkmark$
	Australasian bittern	Botaurus poiciloptilus	Threatened (Nationally Critical)	Endangered	$\checkmark$	CMA, Land		$\checkmark$	
	Banded dotterel	Charadrius bicinctus bicinctus	Threatened (Nationally Vulnerable)		$\checkmark$	CMA, Land	$\checkmark$	$\checkmark$	
	Banded rail	Gallirallus philippensis assimilis	At Risk (Declining)		$\checkmark$	CMA, Land			
	Black petrel	Procellaria parkinsoni	Threatened (Nationally Vulnerable)	Vulnerable					$\checkmark$
	Black shag	Phalacrocorax carbo novaehollandiae	At Risk (Naturally Uncommon)			CMA, Land		$\checkmark$	
	Black-fronted tern	Chlidonias albostriatus	Threatened (Nationally Endangered)	Endangered	~	CMA, Land	$\checkmark$	$\checkmark$	~
	Broad-billed prion	Pachyptila vittata	At Risk (Relict)	Least concern					$\checkmark$
	Buller's shearwater	Puffinus bulleri	At Risk (Naturally Uncommon)	Vulnerable					$\checkmark$
	Caspian tern	Hydroprogne caspia	Threatened (Nationally Vulnerable)	Least concern	$\checkmark$	CMA, Land	$\checkmark$	$\checkmark$	$\checkmark$

<sup>1</sup> New Zealand Threat Classification System.

<sup>2</sup> International Union for Conservation of Nature and Natural Resources.

					Found			
Group	Scientific name	NZTCS <sup>1</sup> category and (conservation status)	IUCN <sup>2</sup> Classification	Regionally Distinctive	Estuary (CMA or Land)	Intertidal (CMA)	Coastal bioclimatic zone (above CMA)	Marine (CMA)
Eastern bar-tailed godwit	Limosa lapponica baueri	At Risk (Declining)			CMA, Land	$\checkmark$	$\checkmark$	
Fairy prion	Pachyptila turtur	At Risk (Relict)	Least concern					✓
Far-eastern ew	Numenius madagascariensis	Non-resident Native (Migrant)	Vulnerable		CMA, Land	$\checkmark$		
Flesh-footed shearwater	Puffinus carneipes	Threatened (Nationally Vulnerable)	Least concern					✓
Fluttering shearwater	Puffinus gavia	At Risk (Relict)	Least concern				$\checkmark$	$\checkmark$
Grey-faced petrel	Pterodroma macroptera gouldi	Not Threatened		$\checkmark$			$\checkmark$	$\checkmark$
Grey-headed mollymawk	Thalassarche chrysostoma	Threatened (Nationally Vulnerable)	Endangered					$\checkmark$
Hutton's Shearwater	Puffinus huttoni	Threatened (Nationally Vulnerable)	Endangered					✓
Lesser knot	Calidris canutus rogersi	Threatened (Nationally Vulnerable)			CMA, Land	$\checkmark$	$\checkmark$	
Little black shag	Phalacrocorax sulcirostris	At Risk (Naturally Uncommon)	Least concern		CMA, Land		✓	
New Zealand pipit	Anthus novaeseelandiae novaeseelandiae	At Risk (Declining)			CMA, Land		~	
New Zealand white-faced storm petrel	Pelagodroma marina maoriana	At Risk (Relict)						~
North Island fernbird	Bowdleria punctata vealeae	At Risk (Declining)		✓	Land			
Northern blue penguin	Eudyptula minor iredalei	At Risk (Declining)			CMA, Land	$\checkmark$	✓	✓
Northern diving petrel	Pelecanoides urinatrix urinatrix	At Risk (Relict)					✓	✓
Northern giant petrel	Macronectes halli	At Risk (Naturally Uncommon)	Least concern					$\checkmark$
Northern New Zealand dotterel	Charadrius obscurus aquilonius	At Risk (Recovering)		✓	CMA, Land	✓	✓	
Northern royal albatross	Diomedea sanfordi	At Risk (Naturally Uncommon)	Endangered					$\checkmark$
Pied shag	Phalacrocorax varius varius	Threatened (Nationally Vulnerable)			CMA, Land	$\checkmark$	$\checkmark$	
Pied stilt	Himantopus himantopus leucocephalus	At Risk (Declining)			CMA, Land	$\checkmark$	$\checkmark$	
Red-billed gull	Larus novaehollandiae scopulinus	Threatened (Nationally Vulnerable)			CMA, Land	$\checkmark$	$\checkmark$	$\checkmark$
Reef heron	Egretta sacra sacra	Threatened (Nationally Endangered)		✓	CMA, Land	$\checkmark$	$\checkmark$	
Royal spoonbill	Platalea regia	At Risk (Naturally Uncommon)	Least concern	✓	CMA, Land	✓	$\checkmark$	
Salvin's Albatross	Thalassarche salvini	Threatened, nationally critical	Vulnerable					$\checkmark$

COASTAL PLAN FOR TARANAKI

							Fou	Ind	
	Group	Scientific name	NZTCS <sup>1</sup> category and (conservation status)	IUCN <sup>2</sup> Classification	Regionally Distinctive	Estuary (CMA or Land)	Intertidal (CMA)	Coastal bioclimatic zone (above CMA)	Marine (CMA)
	Sooty shearwater	Puffinus griseus	At Risk (Declining)	Near threatened				$\checkmark$	$\checkmark$
	Sooty tern	Onychoprion fuscata serratus	At Risk (Naturally Uncommon)				$\checkmark$		$\checkmark$
Marine mammal	South Island pied oystercatcher	Haematopus finschi	At Risk (Declining)	Near threatened		CMA, Land	$\checkmark$	$\checkmark$	
	Spotless Crake	Porzana tabuensis tabuensis	At Risk (Declining)		$\checkmark$	CMA, Land			$\checkmark$
	Variable oystercatcher	Haematopus unicolor	At Risk (Recovering)	Least concern	$\checkmark$	CMA, Land	$\checkmark$	$\checkmark$	
	Westland Petrel	Procellaria westlandica	At Risk, Nationally uncommon	Vulnerable					$\checkmark$
	White heron	Ardea modesta	Threatened (Nationally Critical)		$\checkmark$	CMA, Land			
	White-capped Albatross	Thalassarche cauta steadi	At Risk (Declining)	Near threatened					~
	White-chinned Petrel	Procellaria aequinoctialis	At Risk (Declining)	Vulnerable					✓
	Wrybill	Anarhynchus frontalis	Threatened (Nationally Vulnerable)	Vulnerable	$\checkmark$	CMA, Land	$\checkmark$	$\checkmark$	
	Bryde's whale	<u>Balaenoptera brydei/ B. edeni</u>	Threatened (Nationally Critical)	Least concern <sup>(43)</sup>					<u> </u>
	BottlenoseCommon bottlenose dolphin	Tursiops trucatus	Threatened (Nationally Endangered)	Least concern <sup>(43)</sup>					~
	False killer whale	Pseudorca crassidens	At Risk (Naturally Uncommon)	Near threatened					<u>~</u>
D	Fin whale	Balaenoptera physalus	Data Deficient	Vulnerable <sup>(43)</sup>					<u> </u>
nammi	Humpback whale	Megaptera novaeangliae	Non-resident native (Migrant)	Least concern <sup>(43)</sup>	<u> </u>				<u>✓</u>
Bottle dolph False Fin w Hump Hecto	Hector's dolphin	Cephalorhynchus hectori hectori	Threatened (Nationally Vulnerable)	Endangered (43)	<u> </u>				<u> </u>
W	Killer whale	Orcinus orca Type A	Threatened (Nationally Critical)	Data deficient (43)					✓
	Leopard seal	<u>Hydrurga leptonyx</u>	At Risk (Naturally Uncommon)	Least concern <sup>(43)</sup>			<u> </u>	<u> </u>	<u> </u>
	<u>Māui dolphin</u>	Cephalorhynchus hectori maui	Threatened (Nationally Critical)	Critically endangered (43)	<u>~</u>				<u> </u>
	New Zealand fur seal	Arctocephalus forsteri	Not Threatened	Least concern	$\checkmark$		$\checkmark$	$\checkmark$	$\checkmark$
	Short-beaked common dolphin	<u>Delphinus delphis</u>	Not threatened	Least concern <sup>(43)</sup>	×				×

							Fou	und	
	Group	Scientific name	NZTCS <sup>1</sup> category and (conservation status)	IUCN <sup>2</sup> Classification	Regionally Distinctive	Estuary (CMA or Land)	Intertidal (CMA)	Coastal bioclimatic zone (above CMA)	Marine (CMA)
	Southern right whale	Eubalaena australis	Threatened (Nationally Endangered) <u>At Risk (Recovering)</u> (43)	Least concern					✓
	Sperm whale	Physeter macrocephalus	Data Deficient	Vulnerable <sup>(43)</sup>					<u> </u>
	Pygmy blue whale	Balaenoptera musculus brevicauda	Non-resident Native (Migrant)Data Deficient	Critically endangeredData deficient (43)	$\checkmark$				*
Freshwater invertebrate	Freshwater mussel	Echyridella menziesii	At Risk (Declining)	Least concern	✓	СМА		V	
(D	Cushion star	Eurygonias hyalacanthus	At Risk (Naturally Uncommon)						✓
ebrate	Hydrozoan	Nemertesia elongata	At Risk (Naturally Uncommon)						✓
Marine invertebrate	Spider crab	Leptomithrax tuberculatus mortenseni	At Risk (Naturally Uncommon)						~
irine i	Stony coral	Madrepora oculata	Threatened (Nationally Vulnerable)						✓
M	Whelk	Cominella quoyana griseicalx	At Risk (Naturally Uncommon)						✓
<u>strial</u> cbrate	Katipo spider	Latrodectus katipo	At Risk (Declining)		✓	Land		✓	
Terrestrial invertebrate	Moth	Notoreas perornata s.l., TK/NN populations	Threatened (Nationally Vulnerable)		✓			✓	~
	Banded kōkopu	Galaxias fasciatus	Not Threatened	Least concern	$\checkmark$	СМА		$\checkmark$	✓
	Bluegill bully	Gobiomorphus hubbsi	At Risk (Declining)	Vulnerable A4bc	✓			$\checkmark$	✓
sh	Giant <b>kōkopu</b>	Galaxias argenteus	At Risk (Declining)	Vulnerable A4ac	✓	CMA		$\checkmark$	✓
Freshwater fish	Īnanga	Galaxias maculatus	At Risk (Declining)	Least concern		CMA		✓	✓
eshw	Koaro	Galaxias brevipinnis	At Risk (Declining)	Least concern	✓	CMA		✓	✓
L.	Lamprey	Geotria australis	Threatened (Nationally Vulnerable)	Data Deficient	$\checkmark$	CMA		✓	✓
	Longfin eel	Anguilla dieffenbachii	At Risk (Declining)			CMA		✓	✓
	Redfin bully	Gobiomorphus huttoni	At Risk (Declining)	Near threatened		CMA		✓	✓

							Fou	und	
	Group	Scientific name	NZTCS <sup>1</sup> category and (conservation status)	IUCN <sup>2</sup> Classification	Regionally Distinctive	Estuary (CMA or Land)	Intertidal (CMA)	Coastal bioclimatic zone (above CMA)	Marine (CMA)
	Shortjaw <b>kōkopu</b>	Galaxias postvectis	Threatened (Nationally Vulnerable)	Endangered	$\checkmark$	CMA		$\checkmark$	$\checkmark$
	Torrent fish	Cheimarrichthys fosteri	At Risk (Declining)	Vulnerable A2bc		CMA		$\checkmark$	$\checkmark$
<u>sharks</u>	Basking shark	Cetorhinus maximus	Threatened (Nationally Vulnerable)	Vulnerable A2d; C1 (43)					<u> </u>
<u>Chimaeras, sharks</u> and rays	Great white shark	Carcharodon carcharias	<u>Threatened (Nationally</u> Endangered)	<u>Vulnerable C1 +</u> 2(i,ii); D1 <sup>(43)</sup>					<u> </u>
Chi	Smalltooth sand tiger shark	<u>Odontaspis ferox</u>	At Risk (Naturally Uncommon)	Least concern (43)					<u> </u>
	Brown skink	Oligosoma zelandicum	At Risk (Declining)	Least concern	$\checkmark$			$\checkmark$	
	Common skink	Oligosoma polychroma	Not Threatened		$\checkmark$			$\checkmark$	
Reptile	Goldstripe gecko	Woodworthia chrysosiretica	At Risk (Relict)		$\checkmark$			$\checkmark$	
Rej	Ornate skink	Oligosoma ornatum	At Risk (Declining)		$\checkmark$			$\checkmark$	
	Tamatea skink	Oligosoma aff. infrapunctatum "Southern North Island"	Threatened (Nationally Vulnerable)		✓			✓	
	Button daisy	Leptinella dispersa subsp. rupestris	Threatened (Nationally Critical)					$\checkmark$	
	Coastal cress	Lepidium flexicaule	Threatened (Nationally Endangered)					✓	
	Coastal kowhai	Sophora chathamica	Not Threatened		$\checkmark$			$\checkmark$	
	Coastal tree daisy	Olearia solandri	Not Threatened		$\checkmark$			$\checkmark$	
<del></del>	Coastal woodrush	Luzula banksiana var. banksiana	Not Threatened		$\checkmark$			$\checkmark$	
Vascular Plant	Cooks scury grass	Lepidium oleraceum	Threatened (Nationally Endangered)					$\checkmark$	
Vasc	Coprosma hybrid	Coprosma aff. acerosa (AK 36799; Taranaki)	At Risk (Naturally Uncommon)		✓			$\checkmark$	
	Crassula mataikona	Crassula mataikona	At Risk (Naturally Uncommon)					$\checkmark$	
	Creeping button daisy	Leptinella dispersa subsp. dispersa	At Risk (Naturally Uncommon)					$\checkmark$	
	Dwarf buttercup	Ranunculus recens	Threatened (Nationally Vulnerable)		$\checkmark$			$\checkmark$	
	Dwarf musk	Mazus novaezeelandiae subsp. Impolitus	Threatened (Nationally Vulnerable)					$\checkmark$	

COASTAL PLAN FOR TARANAKI

					Found				
Group	Scientific name	NZTCS <sup>1</sup> category and (conservation status)	IUCN <sup>2</sup> Classification	Regionally Distinctive	Estuary (CMA or Land)	Intertidal (CMA)	Coastal bioclimatic zone (above CMA)	Marine (CMA)	
Eelgrass	Zostera muelleri subsp. novazelandica	At Risk (Declining)			$\checkmark$	$\checkmark$		$\checkmark$	
Einadia	Einadia allanii	At Risk (Naturally Uncommon)					$\checkmark$		
Euchiton	Euchiton polylepis	At Risk (Naturally Uncommon)					$\checkmark$		
Flat leaved rush	Juncus caespiticius	Not Threatened		$\checkmark$			$\checkmark$		
Forget-me-not	Myosotis pansa <del>var. pansa <u>subsp.</u> <u>Praeceps</u></del>	Threatened (Nationally Endangered)					~		
Golden sand sedge	Ficinia spiralis	At Risk (Declining)					✓		
Kauri sedge	Schoenus tendo	Not Threatened		✓			✓		
Koheriki	Scandia rosifolia	At Risk (Declining)					✓		
Koromiko	Hebe stricta var. macroura	Not Threatened		✓			✓		
Leafless rush	Juncus pauciflorus	Threatened (Nationally Vulnerable)					✓		
Limosella 'Manutahi'	Limosella (b) (CHR 55038; Manutahi)	Threatened (Nationally Critical)					$\checkmark$		
Minute succulent	Crassula manaia	Threatened (Nationally Vulnerable)					✓		
Myosotis	Myosotis brevis	Threatened (Nationally Vulnerable)					✓		
New Zealand hazel	Pomaderris apetala subsp. maritima	Threatened (Nationally Critical)		✓			✓		
New Zealand mint	Mentha cunninghamii	At Risk (Declining)					✓		
Ngaio	Myoporum laetum	Not Threatened		$\checkmark$			$\checkmark$		
NZ spinach	Tetragonia tetragonoides	At Risk (Naturally Uncommon)					$\checkmark$		
Otakeho wollyhead	Craspedia 'Otakeho'	Not listed (Not listed)		$\checkmark$			$\checkmark$		
Parahebe	Parahebe lanceolata	Not Threatened		$\checkmark$			$\checkmark$		
Paritūtū korokio	Corokia cotoneaster	Not Threatened		$\checkmark$			$\checkmark$		
Peperomia	Peperomia urvilleana	Not Threatened		✓			✓		
Pickly sow thistle	Sonchus kirkii	At Risk (Declining)					✓		
Pigmy forget-me-not	Myosotis pygmaea	At Risk (Declining)					✓		
Pinatoro	Pimelea carnosa	Not Threatened		✓			✓		
Round-leaved selliera	Selliera rotundifolia	At Risk (Declining)					$\checkmark$		

						Fou	und	
Group	Scientific name	NZTCS <sup>1</sup> category and (conservation status)	IUCN <sup>2</sup> Classification	Regionally Distinctive	Estuary (CMA or Land)	Intertidal (CMA)	Coastal bioclimatic zone (above CMA)	Marine (CMA)
Saltmarsh ribbonwood	Plagianthus divaricatus	Not Threatened		$\checkmark$	$\checkmark$		$\checkmark$	
Sand coprosma	Coprosma acerosa	At Risk (Declining)					$\checkmark$	
Sand daphne	Pimelea villosa	At Risk (Declining)					$\checkmark$	
Sand gunnera	Gunnera arenaria	At Risk (Declining)					$\checkmark$	
Sand spike sedge	Eleocharis neozelandica	At Risk (Declining)					$\checkmark$	
Sand tussock	Poa billardierei	At Risk (Declining)					$\checkmark$	
Sea sedge	Carex litorosa	At Risk (Declining)					$\checkmark$	
Sebaea	Sebaea ovata	Threatened (Nationally Critical)					$\checkmark$	
Shore hard fern	Blechnum blechnoides	Not Threatened		$\checkmark$			$\checkmark$	
Shore koromiko	Hebe elliptica	Not Threatened		$\checkmark$			$\checkmark$	
Shore spurge	Euphorbia glauca	At Risk (Declining)					$\checkmark$	
Shore stonecrop	Crassula peduncularis	Threatened (Nationally Critical)					$\checkmark$	
Sneezeweed	Centipeda minima subsp. minima	Threatened (Nationally Endangered)					$\checkmark$	
Titirangi	Hebe speciosa	Threatened (Nationally Vulnerable)					$\checkmark$	
Turf carrot	Chaerophyllum (a) (CHR 364086; " <b>minute flower")</b>	At Risk (Naturally Uncommon)					$\checkmark$	
Tussock sedge	Schoenus carsei	Threatened (Nationally Endangered)					$\checkmark$	

## Rare and uncommon ecosystem types found on the Taranaki coast

#### **Coastal systems:**

- Active sand dunes
- Coastal turfs
- Shingle beaches
- Coastal rock stacks
- Coastal cliffs of acid rocks

### Vertebrate induced:

- Seabird burrowed soils
- Marine mammal rockeries and haul outs.

### **Coastal wetlands:**

- Dune slacks
- Estuaries
- Lagoons
- Ephemeral wetlands

Detailed descriptions of these ecosystem types can be found at http://www.landcareresearch.co.nz/publications/factsheets/rare-ecosystems.

## Schedule 4B – Sensitive marine benthic habitats

The information included within Table 2 has been taken from Cawthron, (August 2016), *Sensitive Habitats and Threatened Species in the Taranaki Coastal Marine Area (TCMA) – Database Investigation*. Information on the marine benthic habitats within the Taranaki CMA is still very limited with only a small area actually having been sampled. Consequently sensitive habits identified in the vicinity of the Taranaki CMA have also been listed as these may also occur within the Taranaki CMA.

#### Table 2: Sensitive marine benthic habitats found within or in the vicinity of the Taranaki Coastal Marine Area.

Sensitive Marine Benthic Habitats	Present within the Taranaki coastal marine area	Present within 2000 m of the Taranaki Coastal Marine Area
(Beds of) large bivalve molluscs	$\checkmark$	
Brachiopods	$\checkmark$	
Bryozoans (thickets)	$\checkmark$	
Calcareous tube worm (thickets)	$\checkmark$	
Macro-algal (beds)	$\checkmark$	
Sponge (gardens)	$\checkmark$	
Rhodolith (maerl beds)	$\checkmark$	
Chaetopteridae worm (fields)		$\checkmark$
Sea pens (field)		$\checkmark$
Stony coral (thickets)		$\checkmark$
Xenophyophores (sessile protozoan beds)		$\checkmark$

# <u>Schedule 4C – Coastal taonga species</u> <sup>(61)</sup>

This schedule identifies taonga species with special cultural, spiritual, historical and traditional associations located within the CMA and as identified in the deeds of settlement for iwi o Taranaki.

M <b>a</b> ori name	Common name	Scientific name
Tuna	Long finned eel	Anguilla dieffenbachia
Tuna	Short finned eel	Anguilla australis
	Australian long finned eel	Anguilla rheinhartii
<u>Piharau</u>	Lamprey	Geotria australis
Рара	Cat's eye snail	Lunella smaragdus/Diloma sp.
Kākahi	Freshwater mussel	Echyridella menziesi
Kötoretore, Kotore, humenga	Sea anemone	Order Actiniaria
Karengo	Nori	Porphyra/Pyropia sp.
Waikōura, Kēwai	Freshwater crayfish	Paranephrops planifrons
Rori, rore	Sea cucumber	Australostichopus mollis
Rori (which includes ngutungutukaka)	Shield Shell/Seasnail	Scutus breviculus
<u>Hihiwa</u>	Yellowfoot paua	Haliotis australis
Paua	Blackfoot paua	Haliotis iris
Kutai/Kuku	Blue mussel	<u>Mytilus edulis</u>
Kutai/Kuku	Green lipped mussel	Perna canaliculus
<u>Pipi/Kakahi</u>	Pipi	Paphies australis
<u>Tītiko/Karehu</u>	Mud snail	Amphibola crenata, Lunella smaragdus, Diloma sp.
<u>Kina</u>	Sea urchin	Evechinus chloroticus
Kõura	Rock lobster/crayfish	Jasus edwardsii
Inanga	Whitebait	Family Galaxiidae
Hāpuka	Groper	Polyprion oxygeneios
Kaeo	Sea tulip	Pyura pachydermatina
Kahawai	Sea trout	Arripis trutta

M <b>ā</b> ori name	Common name	Scientific name
Kanae	Grey mullet	Mugil cephalus
Koeke	Common Shrimp	Palaemon affinis
Mararī	Butterfish	Odax pullus
Moki	Blue Moki	Latridopsis ciliaris
Paraki/Ngaore/Porohe	Common smelt	Retropinna retropinna
Pāra	Frostfish	Lepidopus caudatus
Pātiki mahoao	Black flounder	Rhombosolea retiaria
Pātiki rore	New Zealand Sole	Peltorhamphus novaezeelandiae
Pātiki tore	Lemon Sole	Pelotretis flavilatus
Pātiki totara	Yellowbelly flounder	Rhombosolea leporina
Patiki	Sand flounder	Rhombosolea plebeia
Pātukituki / Rāwaru	Blue cod/Rock cod	Parapercis colias
Pioke, Tope, Mangō	School shark/rig	Galeorhinus galeus
Reperepe	Elephant fish	Callorhynchus millii
Wheke	<u>Octopus</u>	Macroctopus maorum
Koiro, ngoiro, totoke, hao, ngoio, ngoingoi, putu	Conger eel	Conger verreauxi
Kaunga	Hermit crab	Pagurus novizealandiae
Pāpaka parupatu	Mud crab	Austrohelice crassa
Pāpaka parupatu	Paddlecrab	Ovalipes catharus
Patangatanga, patangaroa, pekapeka	Starfish	Class Asteroidea
Purimu	<u>Surfclam</u>	Dosinia anus, Paphies donacina, Spisula discors, Spisula murchisoni, Crassula aequilatera, Bassina yatei, or Dosinia subrosea
Tuangi	Cockle	Austrovenus stutchburyi
Tuatua	Tuatua	Paphies subtriangulata, Paphies donacina
Waharoa	Horse mussel	Atrina zelandica
Karauria, ngakihi, tio, repe	New Zealand rock oyster	Saccostrea glomerata
Kuakua, pure, tipa, tipai, kopa	Scallop	Pecten novaezelandiae
All species of marine mammals but specifically:	All species of marine mammals but specifically:	All species of marine mammals but specifically:

M <b>ā</b> ori name	Common name	Scientific name
<u>Tohorā</u>		
-	Beaked whales	Family Ziphiidae
-	Melon-headed whale	Peponocephala electra
	Pygmy killer whale	Feresa attenuata
-	False killer whale	Pseudorca crassidens
-	Killer whale	Orcinus orca
-	Long-finned pilot whale	Globicephala melas
-	Short finned pilot whale	Globicephala macrorhynchus
Parāoa	Sperm whale	Physeter macrocephalus
-	Pygmy sperm whale	Kogia breviceps
-	Dwarf sperm whale	Kogia sima
-	Common bottlenose dolphin	Tursiops truncatus
Aihe	Short-beaked common dolphin	Delphinus delphis
-	Hector's dolphin (South Island Hectors dolphin and Māui dolphin)	Cephalorhynchus hectori (Cephalorhynchus hectori hectori and Cephalorhynchus hectori maui)
	Dusky dolphin	Lagenorhynchus obscurus
-	Risso's dolphin	Grampus griseus
-	Spotted dolphin	Stenella attenuata
-	Striped dolphin	Stenella coeruleoalba
	Rough-toothed dolphin	Steno bredanensis
	Sothern right whale dolphin	Lissodelphis peronii
	Spectacled porpoise	Phocoena dioptrica

# Schedule 5 – Historic heritage

# Schedule 5A – Archaeological sites of significance, built heritage <sup>(57)</sup> and historic areas

Sites identified in this schedule include those identified in Archaeological Scoping Study December 2012. Site locations are approximate only and are not intended to provide a definitive location or extent of a site.

No.	Туре	Name	Location	Category	Number	Built	Lost	Associated values	Map reference
1	Ditch	Te Puia P <b>ā</b>	Midway between <b>Mōhakatino</b> and Tongaporutu	Site of significance to Māori	NZAA Q18/56	Pre 1900		ditch associated with Te Puia <b>Pā</b>	<u>Map Link</u> Map - 2
2	Midden		Rapanui	Site of significance to Māori	NZAA Q18/75	Pre 1900		midden	<u>Map Link</u> Map - 3
3	Petroglyph		Tongaporutu	Site of significance to Māori	NZAA Q18/58	Pre 1900		cave/rock shelter with inscriptions	<u>Map Link</u> Map - 3
4	Shipwreck	Alexandra	Puke Aruhe	В	NZHPT 9520 NZAA Q18/51	1863	1865	shipwreck structure	<u>Map Link</u> Map - 5
5	Shipwreck	Airedale	Waitara	В	NZAA Q19/63	1857	1871	shipwreck structure	<u>Map Link</u> Map – 10
6	Shipwreck	Paterson	Waitara	В	NZAA Q19/284	1854	1874	shipwreck structure	<u>Map Link</u> Map – 10
7	Training walls		Waitara river	В	NZAA Q19/405	1880		training walls structure	<u>Map Link</u> Map - 10
8	Pill box		Waitara	В	NZAA Q19/403	1942		pill box structure	<u>Map Link</u> Map - 10
9	Shipwreck	Rangatira	Bell Block	В	NZAA P19/164	1863	1880	shipwreck structure	<u>Map Link</u> Map - 12
10	Shipwreck	Wanaka	Bell Block	В	NZAA P19/249	1876	1891	shipwreck structure	<u>Map Link</u> Map - 12
11	Shipwreck	John Whiteley	Bell Block	В	NZAA P19/250	1850	1851	shipwreck structure	<u>Map Link</u> Map - 12

COASTAL PLAN FOR TARANAKI

No.	Туре	Name	Location	Category	Number	Built	Lost	Associated values	Map reference
12	Anchors	Mooring	New Plymouth	В	NZAA P19/260	pre 1900		anchor structures	<u>Map Link</u> Map - 13
13	Shipwreck	Tasmanian Maid	New Plymouth	А	NZHPT 9521 NZAA P19/248	1856	1868	shipwreck structure	<u>Map Link</u> Map - 13
14	Shipwreck	unidentified	New Plymouth	В	NZAA P19/247	pre 1900		shipwreck structure	<u>Map Link</u> Map - 12
15	Salth water baths		New Plymouth	В		1880's		baths structures	<u>Map Link</u> Map - 13
16	Petroglyph		Wairere	Site of significance to Māori	NZAA P19/147	pre 1900		stones with petroglyph	<u>Map Link</u> Map - 14
17	Petroglyph		Тариае	Site of significance to Māori	NZAA P19/240	pre 1900		stones with petroglyphs	<u>Map Link</u> Map -14
18	Petroglyph		Тариае	Site of significance to Māori	NZAA P19/241	pre 1900		stones with petroglyphs	<u>Map Link</u> Map -14
19	Shipwreck	Gairloch	Ahu Ahu	В	NZAA P19/251	1884	1903	shipwreck structure	<u>Map Link</u> Map - 15
20	Petroglyph		Bayly Road, Warea	Site of significance to Māori	NZAA P20/80	Pre 1900		stones with petroglyphs	<u>Map Link</u> Map - 18
21	Tauranga waka		Bayly Road, Warea	Site of significance to Māori	NZAA P20/125	pre 1900		tauranga waka structure	<u>Map Link</u> Map - 18
22	Tauranga waka		Tipoka	Site of significance to Māori	NZAA P20/95	pre 1900		tauranga waka structure	<u>Map Link</u> Map - 20
23	Shipwreck	Harriet	Cape Egmont	В	NZAA P20/124	<u>1819</u> (57)	1834	shipwreck structure	<u>Map Link</u> Map - 21
24	Shipwreck	Lord Worsley	Opunake	В	NZAA P20/20	<u>1858</u> (57)	1862	shipwreck structure	<u>Map Link</u> Map - 24
25	Tauranga waka	Te Namu	Opunake	Site of significance to Māori	NZAA P20/19	pre 1900		tauranga waka structure	<u>Map Link</u> Map - 24
26	Wharf		Opunake	В		1927		wharf structure	Map Link

No.	Туре	Name	Location	Category	Number	Built	Lost	Associated values	Map reference
									Map - 24
27	Mole		Opunake	В		1924		mole structure	<u>Map Link</u> Map - 24
28	Tauranga waka	Ohunuku		Site of significance to Māori	NZHPT 9656	pre 1900		tauranga waka structure	<u>Map Link</u> Map - 27
29	Midden	Pukeawha	Hawera	Site of significance to Māori	NZAA Q21/18	Pre 1900		midden associated with island pā	<u>Map Link</u> Map - 30
30	Power Station		Pātea	В		1901		power station structure	<u>Map Link</u> Map - 34
31	Wharf	Railway wharf	Pātea	В		1883		wharf structure	<u>Map Link</u> Map - 35
32	Wharf	Town wharf	Pātea	В		1881		wharf structure	<u>Map Link</u> Map - 35
33	Training walls		Pātea	В		1902		training walls structure	<u>Map Link</u> Map - 35
34	Shipwreck	Waitangi	Pātea	В	NZAA Q22/78	1887	1923	shipwreck structure	<u>Map Link</u> Map - 35
35	Pill box			В	NZAA Q22/80	1942		pill box structure	<u>Map Link</u> Map - 35
36	Burial site		Pātea	Site of significance to Māori	NZAA Q22/23	Pre 1900		burial site	<u>Map Link</u> Map - 35

# Schedule 5B – Sites of significance to Māori and associated values

This schedule identifies known sites with special cultural, spiritual, historical and traditional associations located within the CMA. The Taranaki Regional Council is committed to working with iwi o Taranaki to identify all culturally significant sites that are located within the CMA. Site locations are approximate only and are not intended to provide a definitive location or extent of a site. These include those sites that are identified as wahi tapu and wahi taonga by the iwi and hapu. <sup>(28)</sup>

## Ngāti Tama

Te Rangihiroa wrote of Ngāti Tama's renown throughout the country for their fighting prowess. He recorded the words of an unnamed elder "other tribes fought for fat lands, for birds and rat preserves, an aruhe rahui (fern root reserve) but Ngāti Tama fought for the sake of fighting, with a parcel of wet land as the cause".

**Mimi – Pukearuhe Coastal Strip:** This area is of high significance to Ngāti Tama and contains some significant pā sites, including Titoki, Whakarewa, Otumatua and Pukearuhe. Patiki (flounder), tamure (snapper), Mako (shark), and araara (trevally) were caught in this area. Koura, kutae, kina, pāua and other resources also contributed to a reliable and plentiful supply of fish in season from the area. Ngāti Tama developed a number of ways to preserving these supplies for later consumption using every part of the fish. This tradition has survived and continues to be used as a form of aroha koha at special hui.

**Mōhakatino – Coastal Marine Strip:** Along this beach between the Mōhakatino and Mokau rivers, Ngāti Tama engaged in a numerous battles with northern iwi. One such battle was "Nga-tai-pari-rua" in 1815 which, as the name indicates, was fought during two high tides. Because of such battles and the communities in the area there are a number of urupā (burial sites) in the vicinity. The mataitai (kaimoana) resources along this beach are of great value to the tribes associated with them and were often a cause for dispute.

Area	Commonton	Sites of signific	ance to Māori within the CMA	Values associated with sites	Map reference	
Area	Commentary	TRC Number	Description	Values associated with sites	Map reference	
Mōhakatino River	The river is significant to <b>Ngāti</b> Tama as it is here where the Tokomaru waka landed. The river was abundant with tuna, <b>īnanga</b> , and m <b>a</b> taitai especially kutae (mussel) which was gathered at the mouth and the surrounding reefs.	A1	Möhakatino river	Mahinga kai	<u>Map Link</u> Map - 1	
Tongaporutu River	A significant river for Ngāti Tama with a number of pā sites along its river banks. This river was abundant with fish and mataitai was gathered form the mouth and the surrounding reefs.	A2	Tongaporutu river	Mahinga kai	Map Link Map – 3, 4	
Opourapa Island	Patiki (flounder), tamure (snapper), Mako (shark), and araara (trevally) were caught in this area. Kõura, kutae, kina, pāua and other resources also contributed to a reliable and plentiful supply of seasonal fish in the area. Ngāti Tama developed a number of ways to preserve these supplies for later consumption using every part of the fish. This tradition has survived and continues to be used as a form of aroha koha at special hui.	A3	Opourapa island reef	Mahinga kai	<u>Map Link</u> Map - 5	

### Ngāti Mutunga

The traditions of Ngāti Mutunga illustrate the cultural, historical and spiritual association of Ngāti Mutunga and the coast. For Ngāti Mutunga, these areas represent the links between Nga Atua, the tūpuna and present and future generations. This history and relationship reinforces tribal identity, connections between generations and confirms the importance of the coast to Ngāti Mutunga.

Food can be gathered all along the shoreline from the coastal Whakarewa Pā by the Papatiki Stream in the north, to the Waiau Stream in the south, depending on the tides, weather and season. The coastline provided Ngāti Mutunga tūpuna with most of the resources they needed to survive.

Reefs and sandy shallows off the coast provided kõura, pāua, kina, kūtae/kuku, tipa, pūpū, pāpaka, tuatua, oti, and many other species of kaimoana. Hāpuku moki, kanae, mako, pātiki and tāmure swam in great numbers between the many reefs which can be found stretching out into the waters of Nga Tai a Kupe and along the Ngāti Mutunga coastline. Ngāti Mutunga tūpuna knew and named the fishing grounds and reefs, including Pakihi, Maruehi, Onepoto, Waitoetoe, Waikiroa, Paparoa, Kukuriki and Owei.

The high papa cliffs are an important feature of the coast. These cliffs are broken where the Mimitangiatua, Urenui, Onaero and Waiau rivers flow through to wai-ki-roa. Ngāti Mutunga used ledges hewn in the cliffs to fish for mako, Tāmure, kahawai andara ara (trevally). These cliffs also provided plentiful supplies of seabirds including titi and karoro.

Ngāti Mutunga continue to exercise their customary rights on the coastline throughout the rohe, in particular food gathering, according to the tikanga and values of Ngāti Mutunga. Throughout the years Ngāti Mutunga has exercised custodianship over the coast and has imposed rahui when appropriate; for example, restricting the harvest of kutae, pipi, tuatua and other kaimoana. This kaitiaki duty to manage coastal resources sustainably has always been at the heart of the relationship between Ngāti Mutunga and the coast.

There are many sites of cultural, historical and spiritual significance to Ngāti Mutunga along the coast. These include Pihanga (originally the home of Uenuku), Maruwehi (the pā of Kahukura) and Kaweka (the birthplace of Mutunga), which are situated on cliffs near the mouth of the Urenui River. Oropapa and te Mutu-o-Tauranga are situated on the coast, north of the Urenui river. Pukekohe, Arapawanui, Omihi and Hurita are near the Mimitangiatua Estuary and Ruataki, Pukekarito, Whakarewa and Titoki are near Wai-iti.

Ngāti Mutunga people were often cremated, rather than buried in urupā. Many of the points jutting out into the sea along the Ngāti Mutunga coastline are tapu because they were sites used for this ritual. Many Ngāti Mutunga tūpuna also lie buried along the coast.

Ngāti Mutunga have many stories relating to the coastal environment. The whakatauāki "ka kopa, me kopa, ki te ana o Rangitotohu") remembers a taniwha, who protects the Taranaki coastline. If a person was to violate rahui or act disrespectfully when fishing or gathering kaimoana they would be snatched and drawn into his cave. Other taniwha are also known from the Ngāti Mutunga coast.

Along the beaches there are a number of tauranga waka. These have special significance for Ngāti Mutunga in their identification with the area as physical symbols of historical association. The presence and number of the tauranga waka also show the importance of the coastal area as a means of transport. **Note:** In addition to the values shown in the following table the values of kaitiakitanga and mouri also apply to all sites. All values are addressed through the policies within this Plan and will be further considered through consenting processes.

Area	Commentary	Sites of signific	ance to Māori v	vithin the CMA	Values associated with	
		TRC Number	NZAA Number	Description	sites	Map reference
Coastal marine area	Coastal area adjacent to the land from Titoki ridge (Whakarewa Pā site) to right bank of Waiau Stream.	B1	Q18/4	Whakarewa Pā	Wairuatanga Historic site	<u>Map Link</u> Map - 6
	The resources found along the coast of Nga Tai a Kupe have, since time immemorial, provided the people of Ngāti Mutunga with a constant supply of food resources.	B2	Q18/8	Ruataki Pā/garden		Map Link
la	Ngāti Mutunga developed a number of different ways of preserving these resources for later consumption, using every part of the fish. This tradition has survived and continues to be used by Ngāti Mutunga as a form of aroha koha at special hui.	B3	Q18/9	Ruataki 2 <b>Pā</b>		Map - 6 <u>Map Link</u> Map - 7
	Ngāti Mutunga has and continues to exercise, its customary rights on the coastline from Titoko ridge/Whakarewa Pā in the north to Waiau in the south. Ngāti Mutunga iwi and whānau have gathered and continue to gather food according to the values and tikanga	B4	Q19/31	Pā		<u>Map Link</u> Map - 7
	of Ngāti Mutunga.	B5	Q19/33	Arapāwa Pā - 1		Map Link
	There remain important kaitiaki links to the pātiki, kõura and tāmure breeding grounds, as well as other fish resources.		Q19/9			Map - 7
		B6		Arapāwa Pā - 2		Map Link
	Another one of the Kaitiaki responsibilities that Ngāti Mutunga traditionally fulfilled and has continued to the present day is to protect the mouri of the coast and rivers – this is					Map - 7
	highlighted in the following whakatauki –	B7	Q19/327	Arapāwa Pā - 3		Map Link
	'Ka takahia noatia te mouri o te moana'.					Map - 7
	Lest the sea's potency be defiled needlessly.	B11	Q19/3	Whakaahu Pā		Map Link
	Ngāti Mutunga has exercised custodianship over the coastal marine area by imposing					Map - 7
	rahui when appropriate, restricting the taking of Kūtae, pipi, tuatua and other kaimoana. Proper and sustainable management of the coastal marine area has always been at the	B12	Q19/26	Pā		<u>Map Link</u> Map - 7
	heart of the relationship between Ngāti Mutunga and the coastal marine area.	B13	Q19/4	Pukekohe Pā		Map Link
			Q19/13			Map - 8
			Q19/321			
			Q19/322			
		B14	Q19/312	Pukekohe Pā/midden - 2		Map Link
			Q19/315			Map - 8
		B15	Q19/23	Te Mutu o Tauranga p <b>ā/</b> midden/spring		<u>Map Link</u> Map - 8

B16	Q19/5	Oropapa Pā		Map Link
DIO	019/5	Огорара на		Map - 8
B17	Q19/6	Maruehi Pā		Map Link
				Map - 8
B21		Pā		Map Link
				Map - 8
B23		Wahapakapaka <b>kāinga</b>		<u>Map Link</u>
		/garden		Map - 9
B26	Q19/172	Otamaringa Pā		Map Link
D07	010/105	N		Map - 9
B27	Q19/135	Motuwhare Pā		<u>Map Link</u> Map - 9
B24	Q19/170	Midden	Historic site	<u>Map Link</u>
				Map - 9
B25	Q19/171	Midden		Map Link
<b>D</b> 00				Map - 9
B30		Arapāwa Tauranga Waka	Wairuatanga	<u>Map Link</u> Map - 7
B33		Whakaahu Tauranga Waka	Access	Map Link
DJJ		wilakaallu Taulaliya waka		Map - 7
B37		Otamaringa Tauranga Waka		Map Link
				Map - 9
B32	Q19/309	Urupā	Wairuatanga	Silent File
			Historic site	Contact the Council for more information
<u>B41</u>		Kukuriki pūkāwa	Mahinga kai	Map Link
<u>041</u>		<u>Rukuliki pukawa</u>	<u>Wairuatanga</u>	Map - 6
<u>B42</u>		Paparoa pūkāwa		Map Link
				<u>Map – 6, 7</u>
<u>B43</u>		Unnamed 1		Map Link
				<u>Map – 7</u>

		<u>B44</u>		Waitoetoe pūkāwa		<u>Map Link</u> Map – 7
		<u>B45</u>		Maru'ehi pūkāwa		Map Link Map – 8
		<u>B46</u>		Pakihi pūkāwa		Map Link
		<u>B47</u>		<u>Pakihi pūkāwa</u>		<u>Map – 8</u> <u>Map Link</u>
		<u>B48</u>		Unnamed 2	Access	<u>Map – 8, 9</u> <u>Map Link</u>
		<u>B49</u>		Unnamed 3		<u>Map – 7</u> <u>Map Link</u>
		<u>B50</u>		Unnamed 4		<u>Map – 8</u> <u>Map Link</u>
		<u>B51</u>		Unnamed 5		<u>Map – 8</u> <u>Map Link</u>
		<u>B52</u>		Unnamed 6		<u>Map – 8</u> Map Link
		<u>B53</u>		Unnamed 7		Map – 8 Map Link
			010/0			<u>Map – 9</u> (40)
	As with all the Ngāti Mutunga awa, the Mimi river has always been an integral part of the social, spiritual and physical lifestyle of Ngāti Mutunga.	B9	Q19/2	Arap <b>āwanui Pā</b>	Wairuatanga Historic site	<u>Map Link</u> Map - 7
Minitopalotus	The full name of the Mimi River is Mimitangiatua. The river is also known as Te Wai o Mihirau. Mihirau was an ancestress of the Te Kekerewai hapū and was a prominent warma of her time. The name Ta Wei of Mikirau is a formed to in a Neāti Muturea	B8	Q19/233	Wairoa <b>Kāinga</b>	Historic site	<u>Map Link</u> Map - 7
Mimitangiatua River (Mimi)	woman of her time. The name Te Wai o Mihirau is referred to in a Ngāti Mutunga pepeha: Mai Te Wai o Mihirau (Mimi River) ki Te Wai o Kuranui (Urenui), koia tera ko te	B31		Wairoa Tauranga Waka	Wairuatanga Access	<u>Map Link</u> Map - 7
	whakararunganui taniwha There are a number of pā and kāinga located along the banks of the Mimi River. These	B38		Mimitangiatua River	Mahinga kai	Map Link
	include Mimi-Papahutiwai, Omihi, Arapawanui, Oropapa, Pukekohe, Toki-kinikini and				Whitebaiting Fishing	Map - 7

	<ul> <li>Tupari. Arapawanui was the pā of Mutunga's famous grandsons Tukutahi and Rehetaia. There were also a number of māra/taupā (cultivations) along the banks of the river.</li> <li>Mimi River and associated huhi (swampy valleys), ngahere (large swamps) and repo (muddy swamps) were used by Ngāti Mutunga to preserve taonga. The practice of keeping wooden taonga in swamps was a general practice of the Ngāti Mutunga people for safekeeping in times of war.</li> <li>To the people of Ngāti Mutunga, all the rivers and their respective valleys are of the utmost importance because of their physical, spiritual and social significance in the past, present, and future.</li> <li>As with the other awa of Ngāti Mutunga, the whole length of the river was used for food gathering.</li> <li>Mouri is a critical element of the spiritual relationship of Ngāti Mutunga whanau to the Mimi River. The Mimitangiatua is of the utmost importance because of its physical, spiritual and social significance in the past, present and social significance in the past and the river.</li> </ul>	B32		Tauranga Ika	Wairuatanga Access	Silent File Contact Council for more information
Onaero River	The Onaero River was important to Ngāti Uenuku (also known as Ngāti Tupawhenua). Kaitangata also has a strong association with the Onaero River. The Onaero River and its banks have been occupied by the tupuna of Ngāti Mutunga since before the arrival of the Tokomaru and Tahatuna waka. Ngāti Mutunga people have used the Onaero River to access wāhi tapu along its banks. Puketapu and Pukemiro pā are situated at the mouth of the river. Other pā along the banks of the Onaero River includes Pukemapou, Moerangi, Te Ngaio, Tikorangi, Kaitangata and Ruahine which are all located upstream. Pukemapou was the home of Uenuku's two grandsons Pouwhakarangona and Poutitia. Pourangahau was the name of their famous whata kai. Ngāti Mutunga utilised the entire length of the Onaero River for food gathering. The mouth of the river provided a plentiful supply of pipi, Pūpū, pātiki, kahawai and other fish. Inganga were caught along the banks of the river. Tuna and piharau were caught in the upper reaches of the river. The Onaero River was a spiritual force for the ancestors of Ngāti Mutunga and remains so today. As with the other important awa of Ngāti Mutunga there are specific areas of the Onaero River that Ngāti Mutunga people would bathe in when they were sick. The river was also used for tohi - for instance for the baptism of babies.	B22 B36 B39	Q19/83	Puketapu/Pukemiro Pā Onaero Tauranga Waka Onaero River	Wairuatanga Historic site Wairuatanga Access Mahinga kai Fishing Whitebaiting	Map Link Map - 8 Map Link Map - 8 Map Link Map - 8
Urenui River		B19	Q19/7	Pohukura Pā	Wairuatanga Historic site	<u>Map Link</u> Map - 8

	The Urenui River has been a treasured taonga and resource of Ngāti Mutunga. Traditionally the Urenui River and, in times past, the associated wetland area have been a source of food as well as a communication waterway. The name Urenui derives from Tu-Urenui the son of Manaia who commanded the Tahatuna waka. As an acknowledgement of his mana in the area, Manaia named the area after his son. Upon his arrival the descendants of Pohokura and Pukearuhe were	B20 B18 B34	Q19/71	Kumara kai amo Pā kāinga Pohukura Tauranga Waka	Historic site Wairuatanga	<u>Map Link</u> Map - 8 <u>Map Link</u> Map - 8 Map Link
	residing in the area. The river was also known as Te Wai o Kura. Kura was the ancestor of the Ngāti Kura hapū who in prior times occupied this area.	201		· onanara · caranga mana	Access	Map - 8
	This name is depict <mark>ed in the Ngāti Mutunga pepeha:</mark> Mai Te Wai o Mihirau (Mimi River) ki Te Wai o Kuranui (Urenui), koia tera ko te	B35		Urenui Tauranga Waka		<u>Map Link</u> Map - 8
	<ul> <li>Wah the vial of Ministrate (Winn theory is the wah for Kahahar (orchad), Kola tera kerte whakararunga taniwha</li> <li>The Urenui River was referred to as "he wai here Taniwha" this figurative expression was used because of the large number of pā along the banks of the river, including Pihanga, Pohokura, Maruehi, Urenui, Kumarakaiamo, Ohaoko, Pā-oneone, Moeariki, Horopapa, Te Kawa, Pā-wawa, Otumoana, Orongowhiro, Okoki, Pukewhakamaru and Tutumanuka. The riverbanks thus became the repository of many kōiwi.</li> <li>Ngāti Mutunga utilised the entire length of the Urenui River for food gathering. The mouth of the river provided a plentiful supply of pipi, Pūpū, pātiki, kahawai and other fish.</li> <li>Inganga were caught along the banks of the river. Tuna and piharau were caught in the upper reaches of the river. Piharau were caught using whakapāru, which was a technique developed by placing rarauhe in the rapids of the river in times of flood.</li> <li>The Urenui River has always been an integral part of the social, spiritual and physical lifestyle of the Ngāti Mutunga to the Urenui River. Ngāti Mutunga also used the Urenui River for tohi - for instance for the baptism of babies. When members of Ngāti Mutunga were sick or had skin problems they were taken to the river to be healed.</li> </ul>	B40		Urenui River	Mahinga kai Fishing Whitebaiting	Map Link Map – 8
Wai-iti/Papatiki Stream	This is an area of high historic importance to Ngāti Mutunga and contains some significant pā sites including Ruataki, Pukekarito, and Whakarewa. Regular runanga were held in the area of Wai-iti.	B28 B29		Papatiki Tauranga Waka Wai-iti Tauranga Waka	Wairuatanga Access	<u>Map Link</u> Map – 6 Map Link
	The Papatiki Stream is located in the area. It is tapu to Ngāti Mutunga because of the way in which it was used by northern invaders after a battle in pre-Pakeha times.	/				Map – 6
Waiau stream	The importance of this stream is that it marks the southwestern boundary of the Ngāti Mutunga rohe with Te Atiawa.					

### Te Atiawa

The Te Atiawa rohe commences from Te Rau O Te Huia, along the coast westward to the Herekawe, inland to Tahuna Tutawa, thence to Whakangeregere, continuing to Taramoukou, thence turning southward to Te Rau O Te Huia.

The coastal marine area was part of the natural world which encompassed the expanses of Ranginui, the immensity of Papatuanuku, and the vastness of Tangaroa. It was an important part of the tribal rohe and included land, outlets, streams, rivers, lagoons, reefs, beaches and sand hills. Just as hapū exercised mana over the whenua, so it exercised mana over the moana.

The Te Atiawa's social, cultural and spiritual relationship with the coastal marine area was very important and long-standing. Itbegan with the first Te Atiawa tupuna and has continued through the centuries to the present day. Many of the first settlements in the rohe, such as Ngā Motu and the Waitara River, were on the coast. The papakainga was the centre of social, cultural, economic and spiritual well-being. Papapakainga such as Puke Ariki, Purakau, Rewa Rewa and Mangatī were located on the coast close to the valued resources of water, mahinga kai and kaimoana. The resources sustained and nourished the iwi and were important to ensure survival and to maintain the spiritual, cultural and economic prosperity of Te Atiawa. The spiritual relationship was embodied in the ideologies, kawa, karakia and tikanga such as rahui. Every reef and lagoon was named

and these names remain, as do the practices of harvesting resources and exercising customary rights. Examples of the reefs are Papamoa, Tarawhata, Kawaroa, Arakaitai and Mangatī. The sites also include urupā and tauranga waka, such as Autere. Te Atiawa has exercised, and continues to exercise, its kaitiakitanga on the coastline from the Herekawe to Te Rau O Te Huia.

The cultural and spiritual importance of the coastline and marine area continues to be embodied in waiata pepeha, traditions and histories and continues to underpin the mana and mouri of the Te Atiawa hapū. These ideologies and histories reinforce the connection, tribal identity and continuity between the generations to the present. The statement above illustrates the strong and ongoing Te Atiawa connection and association with the coastal marine area from the Herekawe to Te Rau O Te Huia.

**Note:** In addition to the values shown in the following table the values of kaitiakitanga and mouri also apply to all sites. All values are addressed through the policies within this Plan and will be further considered through consenting processes.

Aree	Commentan	Sites of signif	icance to M <b>ā</b> ori	within the CMA	Values associated with sites	Map reference
Area	Commentary	TRC Number	NZAA Number	Description		
Waitara River to Onaero River	Waiau Stream and Tributaries The Waiau Stream is located north of Waitara. It springs from the land and flows to the	<u>C85</u>		<u>Pā</u>	Historic site	Map Link
	Tasman Sea. It is in the rohe of Ngāti Rahiri.	C57		Waiau Stream	Mahinga kai	<u>Map - 9</u> <u>Map Link</u>
	The social, cultural, historical and spiritual importance of the Waiau Stream is illustrated through Te Atiawa traditions and histories. The traditions and histories also represent the				manniga nai	Map - 9
	spiritual links and an unbroken continuity with Te Atiawa tipuna and present generations	<u>C86</u>		<u>Pā</u>	Historic site	Map Link
	and reinforce Te Atiawa tribal identity. Apart from its other important aspects the Waiau is important as a boundary marker between Te Atiawa and Ngāti Mutunga. The Te Atiawa					<u>Map - 9</u>
	northern coastal boundary point, Te Rau 0 Te Huia, is on the banks of the Waiau.	<del>C63</del>		Reef	<del>Mahinga kai</del>	<del>Map Link</del> <del>Map - 9</del>
	<del>C64</del>		Reef		Map Link	
	001				Map 9	
		<del>C65</del>		Reef		Map Link
						Map - 9
		<del>C66</del>		Reef		Map Link
		0/7				1
		<del>C67</del>		Reef		
		<u>C87</u>		Motunui pūkāwa	Mahinga kai	Map Link
						<u>Map – 8, 9, 10, 45</u>
		<u>C88</u>		Kowhangamouku Pā	Historic site	Map Link
					Map Link         Map - 9         Map Link         Map - 9         Map Link         Map - 10         Map Link         Map - 10         Map Link         Map - 8, 9, 10, 45         Historic site         Map Link         Map - 9         Map Link         Map Link         Map Link         Map - 9         Map Link         Map - 9	
		<u>C89</u>		<u>Waipai Pā</u>		
		<u>C90</u>		Pakarikari Pā		
						<u>Map - 9</u>
		<u>C91</u>		Unnamed waahi taonga		Map Link
						<u>Map - 9</u>
		<u>C92</u>		Unnamed waahi taonga		Map Link
						<u>Map - 9</u>

	<u>C101</u>	Puketuakura Urupa		<u>Map Link</u>
				<u>Map - 9</u>
	<u>C93</u>	<u>Te Koutu Urupa</u>		Map Link
		T. T. I. J. D. M.		<u>Map - 9</u>
	<u>C94</u>	<u>Te Taniwha P<b>ā</b>/Urupa</u>		Map Link
	005			<u>Map - 9</u>
	<u>C95</u>	Unnamed waahi taonga		Map Link
	<u></u>	Manuncia DE and Kauran DE		<u>Map - 10</u> Map Link
	<u>C96</u>	<u>Manureia Pā and Kounga Pā</u>		<u>Map Link</u> <u>Map - 10</u>
	<u>C97</u>	Paipaire Urupa		Map - To Map Link
	<u></u>	<u>r aipaire orupa</u>		Map LITK Map - 10
	<u>C98</u>	Nikorima Tauranga Waka		Map Link
	<u></u>	<u>intenna radanga mata</u>		Map - 10 <sup>(42)</sup>
	C68	Waipapa Tauranga Waka	Waituatunga	Map Link
			Structure	Map - 10
			Access	
	<u>C99</u>	Owhakaangi/Waipapa Urupa	Historic site	Map Link
				<u>Map - 10</u>
	<u>C100</u>	Titirangi Pā/Urupa		Map Link
				<u>Map – 10</u> (42)
Waitara River and Tributaries	C58	Waitara River	Mahinga kai	Map Link
The Waitara River is one of the major rivers in the Te Atiawa rohe and takes its name from the legend of Te Whaitara-nui-a-Wharematangi-i-te-kimi-i-tana-matua-i-a-Ngarue.				Map - 10
The Waitara flows through the rohe of the hapū of Manukorihi, Otaraua, Pukerangiora and				
Ngāti Rahiri. The Waitara River, unlike other substantial rivers within Taranaki, does not				
flow directly from Maunga Taranaki but springs from the Manganui River which flows off the mountain and converges with the Waitara River.				
The Waitara river mouth was one of the first areas to be settled in Aotearoa and life was				
sustained here by the abundant resources provided by the reefs and wetlands. There were				
many kāinga and tauranga waka at the mouth of the Waitara and the kāinga later became				
seasonal fishing villages as Te Atiawa spread along and inhabited the entire length of the Waitara River.				
Transition The State Sta				

	One of the streams, Mangahinau, was the mooring site for the largest Te Atiawa war waka, Eanganui. There were many papakainga along the banks of the Waitara, such as Ngangana, Kuikui, Te Whanga, Huirapa, Werohia, Aorangi, Puketapu, Mamaku, Tokitahi, Purimu, Karaka, Te Awaiotetaki, Manukorihi, Pukerangiora, Mangaemiemi / Te Ahikaroa, Wakatete, Kerepapaka, Tahunakau, and Taumaatene. The Waitara River provided an abundance of fish, <b>Tnanga</b> , tuna/eel, piharau, kahawai, yellow eyed mullet, flounder, herrings, k <b>ö</b> kopu, weka, pukeko, ducks. One of the river's tributaries, the Tangaroa, was an important spawing area for <b>Tnanga</b> and native fish. The <b>hapū fished from purpose built</b> platforms and this technique to show customary fishing locations on the river continues today. Each whakaparu was named and these names remain and continue to be used by Te Atiawa today. The mara gardens along the river included Te Rare, Mangahinau, Panekeneke, Opakaru, Te Ramarama and Mangaemiemi. The urup <b>ā</b> include Te Rohutu, Manaaiti, Pukehou, Teremutu and Ngangana. The natural defences and height provided by the cliffs allowed control of the Waitara River. Aorangi along with Pukekohe and Manukorihi, formed a triangle of strongly defended p <b>ā</b> in <b>the valley. In its upper reaches, its cliffs provided defence for Pukerangora Pā and in one</b> battle many Pukerangiora people jumped from the cliffs into the Waitara River. The river continues to bean important resource for mahinga kai. Contemporary uses of the site include cultural harvesting (fish, whitebait) and the site is valued because of its biodiversity and conservation values. Te Atiawa has a physical, historical and spiritual relationship with the Waitara River. All elements of the natural environment possess a life force, or mouri. This is a critical element of the spiritual relationship of Te Atiawa to the Waitara River has been, and continues to be an integral part of the social, spiritual and physical fabric of Te Atiawa and is celebrated in karakia, waiata and pepeha. Waitara We					
Area	Commentary	Sites of signif TRC Number	ficance to M <b>ā</b> ori NZAA Number	within the CMA Description	Values associated with sites	Map reference
Waiongana Stream to Waitara River	Waiongana Stream and Tributaries The Waiongana flows from Taranaki Maunga to the Tasman Sea and is in the rohe <b>Puketapu Hapū. The social, cultural, historical and spiritual importance of the Waiongana</b> Stream is illustrated through Te Atiawa traditions and histories. The traditions and histories	C59	Humbor	Waiongana Stream	Mahinga kai	<u>Map Link</u> Map 11

	also represent the spiritual links and an unbroken continuity with Te Atiawa tipuna and present generations and reinforce Te Atiawa tribal identity. Waiongana Stream Conservation Area The resources of the lower reaches of the Waiongana supported many papakainga, such as Nga Puke Turua, Mahoetahi, Te Morere and Manutahi. The river itself provided an abundance of large tuna, <b>kōura</b> , <b>īnanga</b> and piharau. The banks of the river provided flax, manuka and raupo. The reefs at the mouth of the Waiongana provided pipi, <b>pā</b> ua, kina, mussels, crab and <b>seaweed. Hapū members would camp at the papakainga at the river mouth during the</b> spring and summer specifically to gather kaimoana and larger ocean fish. The men would go out to fishing if the day and weather was right and only caught one species each day. Sometimes the fishing party met with disaster, as relayed in the following <b>kō</b> rero tawhito (oral history). One morning about twenty waka and two hundred men prepared to set off to the Hapuka fishing grounds known as Waitawhetawheta. A dispute arose between two members about a particular seat on a waka, during which, fishing gear was thrown into the water. The offended party was the tohunga Mokeuhi who then refused to go out fishing. Whilst the fleet was at sea Mokeuhi conjured up an immense storm which devastated the fleet. There were only two survivors, Kawenui who beached at Urenui and Te Kohita who beached at Motupipi in the South Island.					
Area	Commentary	TRC	icance to M <b>ā</b> ori NZAA	within the CMA Description	Values associated with sites	Map reference
Waiwhakaiho River to <b>Mangatī</b> Stream	<ul> <li>Waiwhakaiho River and Tributaries</li> <li>The Waiwhakaiho River is located in the suburb of Fitzroy, New Plymouth and flows from Taranaki Maunga to the Tasman Sea. It is one of the largest rivers in the Te Atiawa rohe and has several tributaries including the Mangaone and Mangorei.</li> <li>At its mouth today there is a man made waterway, Lake Rotomanu which was created in the 1960s to provide a habitat and refuge for wildlife and is also used for recreational purposes. The Waiwhakaiho River is the ancient boundary marker between Ngāti Te Whiti and Ngāti Tawhirikura and is embodied in pepeha and kōrero tawhito. In former times the Waiwhakaiho River marked the boundary of the rohe of Puketapu, Ngāti Tawhirikura and Ngāti Te Whiti.</li> <li>The Waiwahakaiho River was very important because of the abundant resources which sustained the physical and metaphysical needs of the papakainga and communities along its banks;papakainga such as Rewa Rewa, Waiwhakaiho River, Raiomiti, Te Ngaere, Pukemapo, Te Renega, Pukeotepua and Papamoa. The Waiwahakaiho River mouth, the wetlands and associated water bodies were important because of resources such as raupo,</li> </ul>	Number C60	Number	Waiwhakaiho River	Mahinga kai	<u>Map Link</u> Map - 12

water, ferns, berries, birds, fish, flax and kaimoana. The river fish and whitebait were caught from particular purpose built sites called whakaparu and these continue to be used today.

There were several papakainga on the river from its mouth to further inland. Rewa Rewa was located on a hill above the river mouth and was an ancient pā which, over the generations, housed a large population. Other papakainga along the river were Waiwhakaiho River, Raiomiti, Te Ngaere, Pukemapo, Te Rerenga, Puke O Te Pua and Papamoa. The river was also used as a means of transport to nearby papakainga to trade food and taonga and to maintain whanaungatanga.

The Waiwhakaiho River remains an important river today. Te Atiawa has a physical, historical and spiritual relationship with the Waiwhakaiho River. All elements of the natural environment possess a life force, or mauri. This is a critical element of the spiritual relationship of Te Atiawa to the Waiwhakaiho River which has a spiritual force and personality of its own. The Waiwhakaiho River has been, and continues to be an integral part of the social, spiritual and physical fabric of Te Atiawa and is celebrated in karakia, waiata and pepeha.

The Waiwhakaiho River remains an important river today. Te Atiawa has a physical, historical and spiritual relationship with the Waiwhakaiho River. All elements of the natural environment possess a life force, or mouri. This is a critical element of the spiritual relationship of Te Atiawa to the Waiwhakaiho River which has a spiritual force and personality of its own. The Waiwhakaiho River has been, and continues to be an integral part of the social, spiritual and physical fabric of Te Atiawa and is celebrated in karakia, waiata and pepeha.

Waiwhakaiho River Mouth (Crown Land Conservation Area) This site is at the mouth of the Waiwhakaiho River on the edges of the great **pā**, **Rewa** Rewa. The site is located in the rohe of **Ngāti** Tawhirikura and **Ngāti** Te Whiti. The river mouth, the wetlands and associated water bodies were important because of its resources such as raupo (for thatching) water, ferns (for food and blankets), berries, birds, fish, flax (for clothing) and kaimoana reefs. Fish and whitebait, were caught from particular purpose built sites called whakaparu and these continue to be used today. The sand dunes were used as gardens for food crops such as kumara and plants such as pingau, which was used to colour clothing flax. The sand dunes were also used as a temporary **urupā** because the heat of the sand assists the breaking down of the flesh. Often the koiwi/bones were removed and interred elsewhere.

Rewa Rewa was located on a hill above the river mouth and was an ancient pā which over the generations housed a large population. The Waiwhakaiho River supported many papakainga from its river mouth to its source on Taranaki, such as Rewa Rewa, Waiwhakaiho, Raiomiti, Te Ngaere, Pukemapo, Te Renega, Pukeotepua and Papamoa. The river was used as a means of transport to nearby papakainga to trade food and taonga

	and to maintain whanaungatanga. The river is the boundary marker between Ngāti Te Whiti and Ngāti Tawhirikura and is embodied in pepeha, waiata and kōrero tawhito.					
Area	Commentary	Sites of signif TRC Number	icance to M <b>ā</b> ori v NZAA Number	within the CMA Description	Values associated with sites	Map reference
Te Hēnui Stream to Waiwhakaiho River		C61		Te Hēnui Stream	Mahinga kai	<u>Map Link</u> Map - 12
		<u>C64</u>		<u>Purakau Tauranga Waka</u>	<u>Historic site</u>	<u>Map Link</u> <u>Map - 12 <sup>(28)</sup></u>

Area	Commentary	Sites of significance to Maori within the CMA			Values associated	
		TRC Number	NZAA Number	Description	with sites	Map reference
Huatoki Stream to Te Hēnui Stream		C62		Huatoki Stream	Mahinga kai	Map Link
						Map - 13
		<u>C65</u>		Parahuka Wahi Tapu	Historic site	Map Link
						<u>Map – 13</u>
		<u>C81</u>		Te Kawau/Kai-arohi Reef	<u>Mahinga kai</u>	Map Link
						<u>Map – 13</u>
		<u>C67</u>		Arakaitai/Otauanga Reef		Map Link
						<u>Map – 13, 14</u>
		<u>C103</u>		Autere Taurang waka	Historic site	Map Link
						<u>Map – 13</u>
Area	Commentary	Sites of significance to Maori within the CMA			Values associated	
		TRC Number	NZAA Number	Description	with sites	Map reference

Ngā Motu		H1	P19/12	Moturoa Pā/Urupā	Wairuatanga Historic Site	<u>Map Link</u> Map - 13
		H2	P19/13	Motumahanga Pā/Urupā		Map Link Map - 13
		H3	P19/14	Mataora Pā/Urupā		Map - 13 Map Link Map - 13
		H4	P19/15	Motuotamatea Pā/Urupā		Map 13 Map Link Map - 13
	The Te Atiawa Deed of Settlement provides for the joint vesting of Ngā Motu / Sugar Loaf Islands in Te Kotahitanga o Te Atiawa Trust and Te Kahui o Taranaki Trust. It continues to be managed by the Department of Conservation as a conservation area under the	H6		Waikaranga Urupā		Silent File Contact Council for more information
	Conservation Act 1987, and public access is maintained. The Nqā Motu islands were historically inhabited and have both traditional and ongoing significance to the Nqati te Whiti hapū. The islands were often developed and used as strongholds in times of battle and fortified with palisades and living quarters. Rua kopiha (well like pit stores) were duq out and filled with provisions. The smaller of the islands were frequently used for fishing and gathering of mahinga kai. Over the years, many of the islands have been affected by the development of the Port, including quarrying and reclamation for the purpose of constructing the harbour. In particular Paritutu and Moturoa were guarried in the 1920's. Two other islands, Ngataierua and Paparoa were also quarried completely in contribution of the harbour. The areas surrounding the Ngā Motu islands were well known for kai moana and the rocky reefs provided sustenance for the nearby Pā and settlements. In the 1930's a whaling station operated along Nga Motu beach. The whalers and Ngati te Whiti hapū forged a strong relationship and the whalers assisted the hapū when under attack from Waikato. Other modifications in and around the harbour have changed the area over the years including the culverting of a number of the streams traversing the Port and draining into the harbour, these include the Hongihongi, Tutu and Wahitapu Streams which were important sources of freshwater and mahinga kai.	H5	P19/2	Paritūtū Pā	Historic Site	<u>Map Link</u> Map - 13
		<u>C78</u>		<u>Mikotahi Pā</u>		<u>Map Link</u> <u>Map - 13</u>
		<u>C82</u>		Pararaki Pā/Urupā		<u>Map Link</u> <u>Map – 13</u>
		<u>C83</u>		Koruanga (Motukoku) reef		<u>Map Link</u> <u>Map – 13</u>
		<u>C84</u>		<u>Tokatapu</u>		<u>Map Link</u> Map – 44
		<u>C79</u>		Paparoa		Map Link Map – 13
		<u>C80</u>		<u>Ngataierua</u>		Map Link Map – 13
		<u>C76</u>		Whaling Station	<u>Historic site</u> Whakapapa	Map Link Map – 13
		<u>C66</u>		Unnamed Tauranga waka	Historic site	Map Link Map – 13
		<u>C77</u>		Hongihongi Stream & Tutu Stream	<u>Mahinga kai</u>	Map Link Map – 13
		<u>C74</u>		<u>Otaikokako Reef</u>	<u>Mahinga kai</u> <u>Historic site</u>	Map Link Map – 13
		<u>C75</u>		Wahitapu Stream	<u>Mahinga kai</u>	<u>Map Link</u> <u>Map – 13</u>

		<u>C73</u>		Ukumokomoko Reef	<u>Mahinga kai</u> <u>Historic site</u>	<u>Map Link</u> <u>Map – 13</u>
		<u>C72</u>		Paparoa Reef	<u>Mahinga kai</u>	<u>Map Link</u> <u>Map – 13</u>
		<u>C71</u>		Pukotori Reef		<u>Map Link</u> <u>Map – 13</u>
		<u>C70</u>		Kawaroa Reef		Map Link Map – 13 <sup>(28)</sup>
	Commentary	Sites of significance to Maori within the CMA			Malusa appasiated	
Area		TRC Number	NZAA Number	Description	Values associated with sites	Map reference
Herekawe Stream	Herekawe Stream and Tributaries The Herekawe Stream is located to the south of New Plymouth. It springs from the land and	C63		Herekawe Stream	Mahinga kai	<u>Map Link</u> Map - 13
	heads to the Tasman Sea. At its source it is very narrow but widens as it flows to the sea. <b>The Herekawe is located with the rohe of the Ngāti Te Whiti Hapū. The Herekawe was, and</b> is, socially and culturally important because of the freshwater and coastal mahinga kai <b>resources it provided to generations of hapū and the many papkainga nearby such</b> as Onuku Taipari, Te Mahoe, Moturoa, Mikotahi, Ruataka, and Papawhero. Two events of more recent times provide evidence of the continuing importance of the Herekawe as a boundary marker. In 2004, the Herekawe was used as one of the boundary indicators between Te Atiawa and Taranaki for their respective 2004 Fisheries Settlements. In 2008, the Herekawe was decided as one of the boundary markers for the Tapuae Marine Reserve, after Te Atiawa refused to give up its customary rights to collect kaimoana from the nearby reefs.	<u>C68</u>		<u>Unnamed wahi taonga</u>	Historic site	<u>Map Link</u> <u>Map – 13, 43</u>
		<u>C69</u>		<u>Onuku Taipari</u>	<u>Mahinga kai</u>	<u>Map Link</u> <u>Map - 13, 43 (</u> 28)

### Taranaki

Taranaki lwi exercise mana whenua and mana moana from Paritūtū in the north around the western coast of Taranaki Maunga to Rāwa o Turi Stream in the south, and from these boundary points out to the outer extent of the exclusive economic zone.

The traditions of Taranaki lwi illustrate the ancestral, cultural, historical and spiritual association of Taranaki lwi to the coastal marine area within the Taranaki lwi rohe ("coastal marine area"). The seas that bound the coastal marine area are known by Taranaki lwi as Ngā Tai a Kupe (the shores and tides of Kupe). The coastal lands that incline into the sea are of high importance to Taranaki lwi and contain kainga (villages), pā (fortified villages), pūkawa (reefs) for the gathering of mātaitai (seafood), tauranga waka or awa waka (boat channels), tauranga ika (fishing grounds) and mouri kōhatu (stone imbued with spiritual significance). The importance of these areas reinforces the Prior to the proclamation and enforcement of the confiscation of lands within the Taranaki lwi rohe (area of interest), Taranaki lwi hapū occupied, cultivated, fished, harvested and gathered mataitai in the coastal marine area. The entire shoreline from Paritūtū to the Rāwa o Turi was critical to daily life for fishing, food gathering, cultivations and ceremonies. The sea and coastal reefs provided a staple food source with fertile volcanic soils providing excellent growing conditions for large community cultivations. Food preparation and harvesting was ultimately dependant on the lunar calendar that controlled tides and other environmental conditions, but the best times for gathering and harvesting are known by Taranaki Iwi as Ngā Tai o Mākiri (the tides of Mākiri). These generally occur in March and September.

The small boulder reefs are possibly one of the most unique features of the Taranaki lwi coastline providing special habitat for all manner of marine life. Resources found along the extent of the coastline of Ngā Tai a Kupe provide Taranaki lwi with a constant supply of food. The reefs provide pāua (abalone), kina (sea urchin), kōura (crayfish), kūkū (mussels), pūpū (mollusc), ngākihi (limpets), pāpaka (crab), toretore (sea anemone), and many other reef species, while tāmure (snapper), kahawai, pātiki (flounder), mako (shark) and other fish are also caught along the coastline in nets and on fishing lines.

Also evident in the reefs are the monolithic tauranga waka or awa waka where large boulders were moved aside by hand to create channels in the reef. These provided access to offshore fishing grounds and prevented boats from being smashed onto rocks by the heavy surf. Large kāinga were also built around the tauranga waka providing Taranaki lwi hapū with the infrastructure for efficient fishing operations. Whenever possible, fishing nets were also set in the tauranga waka. Fishing also took the form of separate, smaller pool like structures, or tauranga ika. They were baited and had a small opening on the seaward end of the structure to attract fish. On an incoming tide fish would enter the pools to feed and would then be chased out to be caught by a net placed over the small entranceway.

Taranaki lwi oral traditions recount that in former times, the extent of large boulder reefs in the central part of Taranaki lwi was much larger than those seen today. The large sandy areas in the central part of the Taranaki lwi rohe is an occurrence attributed to Mangohuruhuru. Mangohuruhuru was from the South Island and was bought here by Taranaki lwi rangatira Pōtikiroa and his wife Puna-te-rito, who was Mangohuruhuru's daughter. Mangohuruhuru settled on the coastal strip between Tipoka and Wairua and built a house there called Te Tapere o Tūtahi. However, the large rocky Taranaki coastline was foreign to him and he longed for the widespread sandy beaches of his homeland. He warned Taranaki lwi and told them he was calling the sands of Tangaroa. This phenomenon came as a large tsunami and totally buried Mangohuruhuru and his kāinga. His final words to Taranaki lwi were:

"ka oti taku koha ki a koutou e ngā iwi nei, ko ahau anō hei papa mō taku mahi, hei papa anō hoki mō koutou - This will be my parting gift for you all, that it will come at the cost of my life, but will provide a future foundation."

The sands bought by Mangohuruhuru continue to provide excellent growing conditions for many of the low lying seaside kāinga within the central part of the Taranaki Iwi rohe.

The coastal marine area was also the main highway for many Taranaki lwi uri (descendants) when travelling between communities, as most of the coastal lands were free of the thick bush found a little higher towards the mountain. Coastal boundary stones and mouri kōhatu are another unique cultural feature within the Taranaki lwi rohe and they form a highly distinctive group, not commonly found elsewhere in the country. Many of these were invariably carved with petroglyphs in spiral form and were often located in accessible areas, within pā earthworks and open country. However, most of them were nestled in the reef on the seashore alongside tauranga waka, tauranga ika, pūkāwa, pūaha (river mouths) and below or adjacent to well-known pā sites.

Tahu and Turi the twin kaitiaki (guardians) mark the mouth of the Tapuae River, Te Pou o Tamaahua in Ōākura, Te Toka a Rauhoto (originally located a little inland on the south side Hangatāhua River mouth) Opu Opu (also a tauranga waka and tauranga ika) in the bay off Te Whanganui Reserve, Kaimaora, Tuha, Tokaroa and Omanu in the reefs at Rahotū and Matirawhati the stone boundary marker between Ngāti Haua (a hapū of Ngāruahine) and Taranaki lwi on the reef of the Rāwa o Turi river mouth. These mouri kōhatu continue to be revered by Taranaki lwi hapū.

Although access to many areas along the coastal marine area was discontinued as a consequence of confiscation, Taranaki lwi have continue to exercise custodianship over those areas accessible to Taranaki lwi. Many Taranaki lwi hapū have imposed rāhui (temporary restrictions) over sites, restricting the taking of kūkū, kina, pāua and other mātaitai. Proper and sustainable management of the coastal marine area has always been at the heart of the relationship between Taranaki lwi and the Taranaki lwi coastline.

#### Table legend for values associated with sites of significance

The following is a list of potential activities, uses and values that may apply for sites of significance in the CMA and in the Taranaki Iwi rohe. The numbered lists of values relate directly to the numbers included with the 'Values associasted with sites' column of the table below.

Waahi Tapu: This includes pā sites (settlement sites that have been formerly fortified for the purposes of defence), urupā/burial grounds, kāinga /coastal villages, marginal strips and homes, māra/site of cultivation or garden, mātaitai/seafood gathering sites, hī ika/fishing ground, onepū rua keri or kohatu/quarries, rua kūmara/pits, terraces, ruapara/midden (site used for the disposal of unwanted material – often shells), Hūhi or repo/swamps or wetlands, mouri kohatu/petroglyphs, oneroa/sandy beach, onepū/sandy area, awa/waterways streams and tributaries. Taonga based activities including the extraction harvest and use of: sand; peat; shingle; aggregate; rocks; stone; driftwood; salt and freshwater; kōkōwai/red ochre; saltwater; pīngao and harakeke, plant species.

Values to be protected: (1) Cultural/wairuatanga/māra kai/rongoā/kaitiakitanga/mouri

Waahi Tapu sites used for ceremonies – including burial, hahunga/exhumation, cremation, tohi/baptism or pure/healing and/or blessing rite, rāhui/ritual prohibition.

Values to be protected: (2) *Cultural/wairuatanga/rongoā/urupā/kaitiakitanga/mouri* 

**Pūkawa/Reefs and/fishing ledge** – hī ika/ fishing grounds, access site

Values to be protected: (3) *Cultural/mahinga kai/ pūkāwa/kaitiakitanga/mouri* 

Tauranga Waka/Boat Channel - Use of tauranga waka (landing, launching, anchoring, mooring vessels).

Values to be protected: (4) Transportation/communication route/whanaungatanga/tauranga waka/mahinga kai/structure/kaitiakitanga/mouri

Tauranga Ika - Use of tauranga ika for anchoring and mooring vessels for fishing purposes.

Values to be protected: (5) *Cultural/mahinga kai/structure/kaitiakitanga/mouri* 

**Onepū/Oneroa** – site of the extraction of resources usually stone/sand to be used in cultivation or for hangi including sand, peat, shingle aggregate rocks and stone.

Values to be protected: (6) *Cultural/mahinga kai/kaitiakitanga/mouri* 

	Commentary	Sites of significance to Maori within the CMA		Values	
Area		TRC Number	Description	associated with sites	Map reference
Ng <b>ā</b> Motu / Sugar Loaf Islands	The Taranaki iwi Deed of Settlement provides for the joint vesting of Nga Motu / Sugar Loaf Islands in Te Kahui o Taranaki Trust and Te Kotahitanga o Te Atiawa Trust. It continues to be managed by the	H1	Moturoa Pā/ Urupā	(1) (2)	<u>Map Link</u> Map - 13
	Department of Conservation as a conservation area under the Conservation Act 1987 and public access is maintained. The Taranaki lwi hapū of this area are Ngāti Tairi and Ngā Mahanga a Tairi.	H2	Motumahanga Pā/ Urupā		<u>Map Link</u> Map - 13
		H3	Mataora Pā/ Urupā		<u>Map Link</u> Map - 13
			Motuotamatea Pā/ Urupā		<u>Map Link</u> Map - 13
		H5	Paritūtū Pā	(1)	<u>Map Link</u> Map - 13
		Sites of signific	cance to M <b>ā</b> ori within the CMA	Values	
Area Commentary	Commentary	TRC Number	Description	associated with sites	Map reference
Paritūtū to Oākura River	Coastal marine area Taranaki iwi exercise mana whenua and mana moana from <b>Paritūtū</b> in the north around the western coast of <b>Taranaki maunga to Rāwa o Turi</b> Stream in the south and then to the outer extent of the exclusive economic	D1	Te Parapara Waahi Tapu/Onepū	(1) (2)	<u>Map Link</u> Map - 13
	zone. The coastal lands that incline into the sea are of high importance to Taranaki lwi and contain kāinga	D140	Waahi Tapu		<u>Map Link</u> Map - 14
(villages), pā (fortified villages), pūkāwa (reefs) for the gathering of mataitai (seafood), tauranga waka or awa waka (boat channels), tauranga ika (fishing grounds) and mouri kōhatu (stone imbued with spiritual significance). The importance of these areas reinforces the Taranaki lwi tribal identity and provides a continuous connection between those Taranaki lwi ancestors that occupied and utilised these areas. The sea and coastal reefs provided a staple food source with fertile volcanic soils providing excellent growing conditions for large community cultivations. Food preparation and harvesting was ultimately dependant on the lunar calendar that controlled the tides and other environmental conditions. The reefs provide pāua, kina, kōura, kūku, pupu, ngākihi (limpets), pāpaka (crab), toretore (sea anemone) and many other species while	(villages), pā (fortified villages), pūkāwa (reefs) for the gathering of mataitai (seafood), tauranga waka or awa waka (boat channels), tauranga ika (fishing grounds) and mouri kõhatu (stone imbued with spiritual	D6	Omuna Pā/ Waahi Tapu		<u>Map Link</u> Map - 14
	continuous connection between those Taranaki lwi ancestors that occupied and utilised these areas. The	D141	Waahi Tapu		<u>Map Link</u> Map - 14
	D142	Waahi Tapu		<u>Map Link</u> Map - 14	
	tāmure, Kahawai, patiki, mako, and other fish are also caught along the coastline. Also evident in the reefs are the monolithic tauranga waka or awa waka where large boulders were moved	D15	Kekeorangi Pā	(1)	<u>Map Link</u> Map - 14
	aside by hand to create channels in the reef to provide safe access to the offshore fishing grounds. Large kāinga were also built around these tauranga waka providing the iwi and hapū with the infrastructure for	D139	Marae/papa <b>kāinga</b>		Map Link Map - 14

efficient fishing operations. Where possible, fishing nets were also set in the tauranga waka / tauranga ika to trap fish.

The coastal area was also the main highway for many Taranaki lwi uri (descendants) when travelling between communities as inland was covered in thick bush. Coastal boundary stones and mouri kõhatu are a unique cultural feature within the Taranaki lwi rohe. Many of these were carved with petroglyphs in spiral form and were often located in accessible areas within pā earthworks and open country. However, most of them nestled in the reef on the seashore alongside tauranga waka, tauranga ika, pūkāwa, puaha (river mouths) and below or adjacent to well known pā sites.

Tahu and Turi the twin kaitiaki mark the mouth of the Tapuae River and Te Pou o Tamaahua in Oualkura. Te Toka o Rahotu at Puniho **Pā** was originally located on a little island on the south side of the Hangataħua River mouth. Opu Opu is in the bay off Te Whanganui Reserve and Kaimaro, Tuha, Tokaroa, and Omahu in the reefs at Rahotu. Matirawhati is the stone boundary marker between **Ngāti Haua (a Ngāruahine hapū**) and Taranaki Iwi on the **reef of the Rawa o Turi river mouth**. **These mouri kōhatu continue to be revered by** Taranaki Iwi and **hapū**. Although access to many areas along the coast was discontinued as a consequence of confiscation, Taranaki Iwi have continued to exercise custodianship over those areas that were accessible. Proper and sustainable management of the coastal area has always been at the heart of the relationship between the iwi and the coastal area.

#### Waterways

The traditions of Taranaki lwi confirm the ancestral, cultural, historical and spiritual importance of the waterways to Taranaki lwi within the Taranaki lwi rohe. The rivers and tributaries that bound and flow through the Taranaki lwi rohe (area of interest) are of high importance to Taranaki lwi, as many of them flow directly from Taranaki Maunga. These waterways contain adjacent kāinga (villages), pā (fortified villages), important sites for the gathering of kai (food), tauranga ika (fishing areas) and mouri kõhatu (stones imbued with spiritual significance). The importance of these waterways reinforces the Taranaki lwi tribal identity and provides a continuous connection between those ancestors that occupied and utilised these areas and their many deeds.

Waterways, rivers and streams within the Taranaki Iwi rohe were, and continue to be, vital to the well-being, livelihood and lifestyle of Taranaki Iwi communities. As kaitiaki (guardians), Taranaki Iwi closely monitored their health and water quality to ensure there was an abundant source of food, materials and other resources to sustain their livelihoods. A diverse range of food sources, such as piharau (lamprey), tuna (eel), **kōkopu (native trout)**, **īnanga (whitebait)**, **kōaro (small spotted freshwater fish) and kōura (freshwater** crayfish) were a staple harvest with large **numbers of kahawai and pātiki (flounder) also caught on the river** mouths along the Taranaki Iwi coastline. Although access to many of the age old fishing spots for piharau

D17	Ōmuna Pā		Map Link
			Map - 14
D2	Papataniwha Pūkāwa	(3)	<u>Map Link</u>
			Map - 14
D3	Tokatapu Pūkāwa		Map Link
			Map - 14
D4	Kapowairua Pūkāwa		<u>Map Link</u>
			Map - 14
D5	Te Papahineroa Pūkāwa		<u>Map Link</u>
			Map - 14
D7	Ngātokatūrua Pūkāwa		Map Link
DO	To Associal Delitore		Map - 14
D8	Te Arawaire Pūkāwa		Map Link
D9	Wāhitere Pūkāwa		Map - 14
DA	Wannere Pukawa		<u>Map Link</u> Map - 14
D10	Tarakatea Pūkāwa		Map Link
DIO			Map - 14
D12	Tauwhare Pūkāwa		Map Link
			Map - 14
D13	Kereata Pūkāwa		Map Link
			Map - 14
D14	Kohinetaupea Pūkāwa		Map Link
			Map - 14
D18	Tokataratara Pūkāwa		Map Link
			Map - 14
D19	Oruarire Pūkāwa		Map Link
			Map - 14

has become a challenge, many are still caught in the months of June, July and August by Taranaki lwi families.

Relatively high rainfall up on the mountain quickly drains through these river systems, contributing to high water flows and the swift clearance of excessive sedimentation. This has resulted in, clean, clear water accessible to generations of Taranaki lwi. The river courses, waterfalls and pools were also ceremonial sites used for baptism and other forms of consecration including tohi (child dedication ceremony), pure (tapu removal ceremony) and hahunga (exhumation ceremony). The practice of hahunga involved the scraping and cleansing of bones after being laid on a whata (stage), or suspended from trees to allow for the **decomposition of flesh from the body. The bones were then painted with kōkōwai (red ochre) wrapped and** interred in caves, some of these were on the banks of rivers on the plains while others were high up on the mountain. The natural resources along the edges of the rivers and large swamp systems commonly provided materials for everyday community life, waka (boats), housing, construction, medicine, food and **clothing. Large deposits of kōkōwai were also abundant in the river beds higher up on the mountain. Te** Ahitītī was a famous Kōkōwai deposit located along the banks of the Hangatāhua River with other known sites **on the Kaitake Range and Waiwhakaiho River valley above Karakatonga Pā. These sites were fiercely** quarded by Taranaki lwi.

Area

#### Oākura River to Hangatāhua River

The waterways within the Taranaki lwi rohe also traditionally provided the best access routes to inland cultivations and village sites further up on the mountain and the ranges. Some of these routes became celebrated and were given names that confirmed the importance of the places they led to. Te Arakaipaka was a route that followed the Pitone, Timaru and Waiorehu streams up onto various sites on the Kaitake and Pouākai ranges. Tararua was another route that followed the Whenuariki Stream to Te Iringa, Pirongia, Pukeiti and Te Kōhatu on the Kaitake range. The Hangatāhua River was also a key route up onto the Ahukawakawa swamp basin. The Kapoaiaia River also provided a pathway for Taranaki lwi hapū, Ngāti Haupoto. This began at Pukehāmoamoa (close to the Cape Lighthouse on the sea coast) and went to Te Umupua, Orokotehe, Te Ahitahutahu, Ongaonga and onto the Ahukawakawa Swamp where a whare was situated. The Ōkahu River was another well-known route to Te Apiti and onto Te Maru, a fortified pā high up on Taranaki Maunga. Te Maru Pā had extensive cultivations and satellite kāinga before it was attacked by Ngāpuhi and Waikato war parties in the early 1800's with great slaughter.

Taniwha also protected many of the rivers and waterways along the Taranaki Iwi coast. Te Rongorangiataiki was resident along the Õākura River along with the famed taniwha Tuiau of Matanehunehu, who was said to have caused a fishing tragedy at Mokotunu in the late 1800s. There was also Te Haiata, the taniwha who resided at Ngauhe, and Kaiaho on the Pungaereere and Õāoiti streams. He would move from these two places from time to time to protect the people and the rivers. Taniwha are still revered by many Taranaki Iwi families and form the basis of tikanga (practices) for the sustainable harvesting and gathering of food which Taranaki Iwi continues today.

D11	Tapuae Stream and Pūkāwa	(3)	<u>Map Link</u> Map - 14
D20	Oākura River		<u>Map Link</u> Map - 14
D16	Waikukakuka Tauranga Waka	(4)	<u>Map Link</u> Map - 14
D132	Sutton road site A	(1)	<u>Map Link</u> Map - 14
D133	Oākura coast property		<u>Map Link</u> Map - 14
Sites of signific	ance to M <b>ā</b> ori within the CMA	Values	
RC Number	Description	associated with sites	Map reference
D21	Te Ruatahi Oneroa	(6)	Map Link
			Map - 14
D22	Te Patunga Oneroa		<u>Map Link</u>
			Map - 14
D47	Parawaha Pā/ Waahi Tapu/Kāinga	(1) (2)	<u>Map Link</u> Map - 16
D23	Pukeariki Pā/Kāinga	(1)	Map Link
			Map - 15
D25	Oau Pā/Kāinga		Map Link
			Map - 15
D27	Hauranga Pā		Map Link
			Map - 15
D40	Tataraimaka Pā		Map Link
			Map - 15
D24	Te Ruaatumanu Pūkāwa	(3)	Map Link
			Map - 15

Adress Properties wai was a large pā located on the mouth of the Kaihihi Stream and was occupied by Taranaki Iwi Mahanga. When Ngāpuhi, Waikato and Ngāti Toa raids swept down the Taranaki coast early in htury, Mounukahawai was attacked. Although the pā was of great size, and had a large it was not situated in a strong position, being built on comparatively flat ground. During the nvaders fired the dry raupō growing in Totoaro swamp around the pā, and under the cover of the
Mahanga. When Ngāpuhi, Waikato and Ngāti Toa raids swept down the Taranaki coast early in       D29       Upoko ngaruru Pukawa         ntury, Mounukahawai was attacked. Although the pā was of great size, and had a large       D30       Te Wahanga Pūkāwa         nvaders fired the dry raupō growing in Totoaro swamp around the pā, and under the cover of the       D30       Te Wahanga Pūkāwa
Itury, Mounukahawai was attacked. Although the pā was of great size, and had a large       Itury, Mounukahawai was attacked. Although the pā was of great size, and had a large         It was not situated in a strong position, being built on comparatively flat ground. During the       D30       Te Wahanga Pūkāwa         Invaders fired the dry raupō growing in Totoaro swamp around the pā, and under the cover of the       D30       Te Wahanga Pūkāwa
it was not situated in a strong position, being built on comparatively flat ground. During the D30 Te Wahanga Pūkāwa nvaders fired the dry raupō growing in Totoaro swamp around the pā, and under the cover of the
nvaders fired the dry raupo growing in Totoaro swamp around the pa, and under the cover of the
consequent confusion stormed the place, ending in a great loss of life. Taratuha, one of the effect of Naā Mahanga, was killed here. After the taking of the nā, the taking (was narth) then moved D31 Te Mutu Pūkāwa
efs of Ngā Mahanga, was killed here. After the taking of the pā, the taua (war party) then moved D31 Te Mutu Pukawa Tapuinīkau. Other pā in this area were also taken during this time.
f Hampton Road on the cliff overlooking the sea is Parawaha pā. Parawaha was a large D32 Poatamakino Pūkāwa
and was also the principal home of Porikapa Te Wariwari between 1840 and 1876. Porikapa also
ace called Tiroa, a little inland of the Kaihihi river mouth. Early on in his life he became a deacon
an church and took the hame of an early christian martyr, Folycalp, so became known as
orikapa saw himself as a peacemaker between Māori and European. At the beginning of the land anaki, he wrote and signed a proclamation with three other chiefs. They placed it on the gate of
handley Brown's house making it tapu (sacred), so Māori wouldn't come on the property.
d the safety of Brown, his family and 35 others who were sheltering there during the Battle
D35 Te Waiho Pūkāwa
ed at his home on December 4, 1888, aged about 90. Rev H H ("Parson") Brown officiated at his
was attended by more than 500 people. He was buried in the uru pā at Parawaha. The urupā D36 Kohoki Pūkāwa off until about 1928, when the lessee allowed stock in to graze
e headstone had been broken and the iron surrounds ruined. A new headstone was erected in
D37 Tarare Pūkāwa
conflict of the 1860's, there were many Ngā Mahanga villages and cultivations along the Okato
hi was the home of Wī Mutu and Horopāpera, Te Raroa was situated at Waikoukou, with D38 Puketahu Pūkāwa
and Tukitukipapa located at Maitahi. On 4 June 1863, this area was subject to an attack when I by the new British commander, Lieutenant-General Duncan Cameron and Colonel Warre easily
ed a small force of Taranaki Iwi–Whanganui and Ngāti Ruanui from Porou pā above the Katikara D39 Pirirata Pūkāwa
eorge Grey watched with interest from HMS Eclipse, which had carried out a preparatory
nt on Tukitukipapa village, a kilometre south, prior to the battle. It was reported by Whanganui D43 Kaiwekaweka Pūkāwa
ad returned home that 21 were killed at Tukitukipapa, including 12 boys playing along
sliffs and slips incline to sea level there are a number of mātaitai (seafood) reefs, awa waka (reef
and tauranga ika (fishing areas) associated with the earliest Taranaki Iwi people. Whareatea was

a well-known tauranga waka situated on the southern end of the Okato marginal strip with Kaihihi,
Kaiwekaweka, Parawaha and Tataraimaka in the north. The entire coastal area was used for fishing and the
gathering of seafood.

The Cape Egmont marginal strip extends from the mouth of the **Te Ikapārua River to road end of Tipoka** Road. The traditions of Taranaki lwi illustrate the ancestral, cultural, historical association to this area. The Cape Egmont marginal strip is of high importance to Taranaki lwi and is located across a particular area of significant coastal Taranaki lwi lands and waterways.

The extended area also contains significant pā and kāinga, including tauranga waka (or awa waka/ channels through the reef) and pūkāwa (reefs) and extensive cultivation areas abutting the marginal strip boundaries. On the northern end of the coastal strip is Te Ikapārua River, the village of Warea and Tarakihi pā. Tarakihi Pā and Warea kāinga were extensively occupied during the 1840s and 1850s and became one of the most important settlements on the Taranaki coast. It was here that the German reformed missionary, Johann Riemenschneider lived amongst Ngāti Moeahu and established a mission station a little further inland. Warea was also the kāinga of Te Whiti during the time of Riemenschneider's occupation. In 1858 a census of Māori villages along the Taranaki coast recorded 126 people living at Warea. In 1860 however, the HMS Niger opened fire with guns and 24 pounder rockets in the village. People appeared in great numbers at one of the pā (Tarakihi) and fired at the ship with muskets in defiance. The captain claimed that shells and one rocket exploded within the stockades. Again in 1860, troops arrived at Warea and fired artillery rounds into the pā from the terrace edge on the northern side of the river. The pā was soon abandoned and the troops burnt the village, with the exception of the church. Tarakihi had massive fortifications with extensive gardens and was the home of Ngāti Moeahu.

Te Ikapārua river mouth was also a popular fishing spot for kahawai and other fish species, Tarakihi, is also the tauranga waka (reef channel) on the Te Ikapārua river mouth. Tauranga ika (fish traps) were also made by hauling out large boulders and layering them up as walls to make long pools. The pools were then baited as fish came in to feed on the incoming tide. Nets were then placed at the entrance of the pool and used to capture the fish as they were chased out. Tauranga ika were utilised across the extent of the Cape Egmont marginal strip.

A little further south is Te Whanganui Stream and Whanganui Native Reserve (1 acre). Whanganui Native Reserve was granted to Whatarau and Ruakere Moeahu in October 1882 as a fishing reserve for Ngāti Moeahu. The tauranga waka at the mouth of the stream is named Hopuhopu. Hopuhopu is an extensive channel and is tucked away in one of the better sheltered bays on the coast. A mouri kohatu was taken from this area to Ōtakou (Dunedin) in memory and honour of the political prisoners of Parihaka who died there during their incarceration.

D46	Waikoukou Pūkāwa		Map Link
			Map - 16
D28	Timaru Stream	(3)	<u>Map Link</u>
			Map - 15
D48	Kaihihi Stream		Map Link
			Map - 16
D41	Tataraimaka Tauranga Waka	(4)	Map Link
			Map - 15
D42	Tauranga Waka		Map Link
			Map - 15
D44	Maitahi Tauranga Waka		Map Link
			Map - 16
D49	Whareatea Tauranga Waka		Map Link
			Map - 16
D131	Hauranga <b>Pūkāwa</b>	(3)	Map Link
			Map - 16
D134	Ōkato Coast property	(1)	Map Link
			Map - 16
Sites of signific	ance to M <b>ā</b> ori within the CMA	Values	
TRC Number	Description	associated with sites	Map reference
D52	Mokotunu Kāinga/ Waahi	(1) (2)	Map Link
	Тари		Map -17
D56	Taihua Kāinga/ Waahi Tapu		Map Link
			Map -17
D59	Warea Redoubt/Urupā		Map Link
			Map - 18
D97	Kairoa Urupā		Map Link
			Map - 21

Area

Hangatāhua River to

Kapoaiaia River

the

During the 1950's, the elders also allowed Pākehā to fish from the channel on the basis that fish be given to	D64	Te Whanganui Kāinga	(1)	Map Link
the marae and that no commercial fishing be done there. The Cape Egmont Boating Club now enjoy an				Map - 18
almost exclusive use of the channel with significant modification carried out over the years. Further south along the Cape Egmont marginal strip are other small <b>kāinga</b> (villages) set out for the	D66	Te Putatuapō Kāinga		Map Link
purposes of fishing and cultivations. These are very small reserves allocated to Taranaki lwi during the				Map - 19
Crown grant scheme but which were once extensively occupied by Taranaki lwi. These reserves are:	D68	Ihutangi Kāinga		Map Link
Putatuapō				Map - 19
This reserve (6.2 acres) was extensively occupied and used for fishing and cultivations. Title to this land was issued under the West Coast Settlements Act in 1883 to Whatarau and Wharehoka.	D70	Ōkawa Kāinga		<u>Map Link</u> Map - 19
• Ihutangi	D73	Ikaroa Kāinga		Map Link
A small fishing reserve (0.2 acres) granted to Tūteuruoho in 1882.				Map - 19
• Okawa	D74	Mataurukuhia Kāinga		Map Link
This is another small fishing reserve (1 acre) granted to Whatarau Ariki in 1882				Map - 20
Ikaroa     A small researce (2.2 asses) granted to Llane Mutu is 1992 but use part of a larger grap outprojuciu	D143	Mataurukuhia Kāinga		Map Link
A small reserve (2.2 acres) granted to Hone Mutu in 1882 but was part of a larger area extensively occupied by successive Taranaki lwi ancestors. Early histories recount that it was part of a larger place				Map - 20
called Te Ruaatauroa and was the home of early Ngāti Haupoto ancestors Tongawhakaruru and	D78	Tipoka Kāinga		Map Link
Tamaraupango who built a house for their niece Rongotuhiata here. This house was called Taniwhapukoroa.				Map - 20
The tauranga waka, Te Mapua (also named Te Awa a Tuteangi) was also a critical part to this community	D80	Wairua (Wairuangangana)		Map Link
and was in use when Kupe passed through these parts. It was continually used <b>up until the 1940's when the</b>		Kāinga		Map - 20
elders would light the fires at night to guide their boats in from fishing expeditions to offshore grounds. Boat	D85	Tokaroa Kāinga		Map Link
sheds stood at many of the tauranga waka landings complete with sleeping quarters for the crew and provided many families and local communities with fish. Cooking was done by the elders from the marae				Map - 20, 21
and provided an efficient operation for the tribe's trade and tribal economy. The large reef system opposite	D86	Waitaha Kāinga		Map Link
Te Ikaroa also provided large quantities of mātaitai (seafood). These reefs are regularly accessed by uri				Map - 21
(descendants) of Taranaki lwi today.	D105	Oraukawa Kāinga		Map Link
				Map - 22
	D54	Mokotunu Pūkāwa	(3)	Map Link
				Map - 17
	D55	Taihua <b>Pūkāwa</b>		Map Link
				Map - 17

D58	D58 Tuiraho <b>Pūkāwa</b>
D65	D65 Te Putatuapō Pūkāwa
D67	D67 Ihutangi Pūkāwa
D71	D71 Okawa <b>Pūkāwa</b>
D72	D72 Ikaroa <b>Pūkāwa</b>
D75	D75 Mataurukuhia <b>Pūkāwa</b>
D81	
	Pūkāwa
D82	D82 Rakaraku <b>Pūkāwa</b>
D138	D138 Tipoka <b>Pūkāwa</b>
D84	D84 Tokaroa <b>Pūkāwa</b>
D87	D87 Waitaha <b>Pūkāwa</b>
D88	D88 Kaimaora <b>Pūkāwa</b>
D89	D89 Otamaariki <b>Pūkāwa</b>
D90	D90 Opoe Pūkāwa

D91       Urupiki Pūkāwa       Map 1         D92       Tokapiko Pūkāwa       Map 1         D93       Owhae Pūkāwa       Map 1         D94       Papanui Pūkāwa       Map 1         D95       Kapukapu Pūkāwa       Map 1         D96       Okahu Pūkāwa       Map 1         D97       Papanui Pūkāwa       Map 1         D96       Okahu Pūkāwa       Map 1         D96       Okahu Pūkāwa       Map 1         D97       Orapa Pūkāwa       Map 1         D98       Matawhero Pūkāwa       Map 1         D99       Orapa Pūkāwa       Map 1         D99       Orapa Pūkāwa       Map 1         D99       Orapa Pūkāwa       Map 1         D100       Taupata Pūkāwa       Map 1         Map - 21       D101       Patarakini Pūkāwa       Map 1         Map - 21       D102       Opokere Pūkāwa       Map 1         Map - 21       D104       Oraukawa Pūkāwa       Map 1         Map - 21       D106       Te Kuta Pūkāwa       Map 1         Map - 21       D104       Oraukawa Pūkāwa       Map 1         Map - 21       Map - 21       Map - 21         Map - 21       M		
D92       Tokapiko Pūkāwa       Map Li         D93       Owhae Pūkāwa       Map Li         D94       Papanui Pūkāwa       Map Li         D95       Kapukapu Pūkāwa       Map Li         D96       Okahu Pūkāwa       Map Li         D97       Orapa Pūkāwa       Map Li         D98       Matawhero Pūkāwa       Map Li         D99       Orapa Pūkāwa       Map Li         D100       Taupata Pūkāwa       Map Li         Map Li       Map Li       Map Li         Map Li       Opokere Pūkāwa       Map Li         D101       Patarakini Pūkāwa       Map Li         D102       Opokere Pūkāwa       Map Li         Map Li       Map Li       Map Li	Urupiki <b>Pūkāwa</b>	D91
Nap-1       Map-1         D93       Owhae Pükäwa       Map 1         D94       Papanui Pükäwa       Map 1         D95       Kapukapu Pükäwa       Map 1         D96       Okahu Pükäwa       Map 1         D97       Kapukapu Pükäwa       Map 1         D96       Okahu Pükäwa       Map 1         D97       Matawhero Pükäwa       Map 1         D98       Matawhero Pükäwa       Map 1         D99       Orapa Pükäwa       Map 1         D99       Orapa Pükäwa       Map 1         Map 1       Map 1       Map 2         Map 1       Map 1       Map 1         Map 1       Map 1         Map 1       Ma		
D93       Owhae Pūkāwa       Map Li         D94       Papanui Pūkāwa       Map Li         D95       Kapukapu Pūkāwa       Map Li         D96       Okahu Pūkāwa       Map Li         D96       Okahu Pūkāwa       Map Li         D97       Orapa Pūkāwa       Map Li         D98       Matawhero Pūkāwa       Map Li         D99       Orapa Pūkāwa       Map Li         D99       Orapa Pūkāwa       Map Li         D100       Taupata Pūkāwa       Map Li         D101       Patarakini Pūkāwa       Map Li         D102       Opokere Pūkāwa       Map Li         D104       Oraukawa Pūkāwa       Map Li         D105       Te Kuta Pūkāwa       Map Li         Map Li       Jap Li       Map Li         Map Li       Map Li       Map Li         Map Li       Map Li       Map Li         Map Li       Map Li       Map Li	Tokapiko <b>Pūkāwa</b>	D92
Image: 1       Image: 1         Image		
D94Papanui PūkāwaMap Li Map -D95Kapukapu PūkāwaMap Li Map -D96Okahu PūkāwaMap Li Map -D96Okahu PūkāwaMap Li Map -D98Matawhero PūkāwaMap Li Map -D99Orapa PūkāwaMap Li Map -D99Orapa PūkāwaMap Li Map -D100Taupata PūkāwaMap Li Map -D101Patarakini PūkāwaMap Li Map -D102Opokere PūkāwaMap Li Map -D104Oraukawa PūkāwaMap Li Map -D106Te Kuta PūkāwaMap Li Map -D107Awawaroa PūkāwaMap Li Map -	Owhae Pūkāwa	D93
Image: Sector of Constraints of Con		
D95       Kapukapu Pūkāwa       Map Li         D96       Okahu Pūkāwa       Map Li         D98       Matawhero Pūkāwa       Map Li         D98       Matawhero Pūkāwa       Map Li         D99       Orapa Pūkāwa       Map Li         D99       Orapa Pūkāwa       Map Li         D100       Taupata Pūkāwa       Map Li         D100       Taupata Pūkāwa       Map Li         D101       Patarakini Pūkāwa       Map Li         D102       Opokere Pūkāwa       Map Li         D104       Oraukawa Pūkāwa       Map Li         D106       Te Kuta Pūkāwa       Map Li         Map Li       Map Li       Map Li	Papanui <b>Pūkāwa</b>	D94
Image: Section of the section of th		
D96       Okahu Pūkāwa       Map Li         D98       Matawhero Pūkāwa       Map Li         D99       Orapa Pūkāwa       Map Li         D99       Orapa Pūkāwa       Map Li         D100       Taupata Pūkāwa       Map Li         D101       Patarakini Pūkāwa       Map Li         D102       Opokere Pūkāwa       Map Li         D104       Oraukawa Pūkāwa       Map Li         D106       Te Kuta Pūkāwa       Map Li         D107       Awawaroa Pūkāwa       Map Li	Kapukapu <b>Pūkāwa</b>	D95
D96       Okahu Pūkāwa       Map Li         D98       Matawhero Pūkāwa       Map Li         D99       Orapa Pūkāwa       Map Li         D99       Orapa Pūkāwa       Map Li         D100       Taupata Pūkāwa       Map Li         D101       Patarakini Pūkāwa       Map Li         D102       Opokere Pūkāwa       Map Li         D104       Oraukawa Pūkāwa       Map Li         D106       Te Kuta Pūkāwa       Map Li         D107       Awawaroa Pūkāwa       Map Li         Map Li       Map Li         Map Li       Map		
Image: Sector of Sec	Okahu <b>Pūkāwa</b>	D96
D98       Matawhero Pūkāwa       Map Li         D99       Orapa Pūkāwa       Map Li         D99       Orapa Pūkāwa       Map Li         D100       Taupata Pūkāwa       Map Li         D101       Patarakini Pūkāwa       Map Li         D102       Opokere Pūkāwa       Map Li         D104       Oraukawa Pūkāwa       Map Li         D106       Te Kuta Pūkāwa       Map Li         D107       Awawaroa Pūkāwa       Map Li		
MapD99Orapa PūkāwaD100Taupata PūkāwaD100Taupata PūkāwaD101Patarakini PūkāwaD102Opokere PūkāwaD104Oraukawa PūkāwaD106Te Kuta PūkāwaD107Awawaroa Pūkāwa	Matawhero <b>Pūkāwa</b>	D98
D99       Orapa Pūkāwa       Map Li         D100       Taupata Pūkāwa       Map Li         D101       Patarakini Pūkāwa       Map Li         D102       Opokere Pūkāwa       Map Li         D104       Oraukawa Pūkāwa       Map Li         D105       Te Kuta Pūkāwa       Map Li         D104       Oraukawa Pūkāwa       Map Li         D105       Te Kuta Pūkāwa       Map Li         D106       Te Kuta Pūkāwa       Map Li         D107       Awawaroa Pūkāwa       Map Li		2.0
MapMapD100Taupata PūkāwaMap Li Map - 21D101Patarakini PūkāwaMap Li Map - 21D102Opokere PūkāwaMap Li Map - 21D102Opokere PūkāwaMap Li Map - 21D104Oraukawa PūkāwaMap Li Map - 21D106Te Kuta PūkāwaMap Li Map - 21D107Awawaroa PūkāwaMap Li Map - 21	Orana <b>Pūkāwa</b>	000
D100       Taupata Pūkāwa       Map Li         D101       Patarakini Pūkāwa       Map Li         D102       Opokere Pūkāwa       Map Li         D104       Oraukawa Pūkāwa       Map Li         D106       Te Kuta Pūkāwa       Map Li         D107       Awawaroa Pūkāwa       Map Li         D107       Awawaroa Pūkāwa       Map Li	Grapa i unawa	077
Map - 21         D101       Patarakini Pūkāwa         D102       Opokere Pūkāwa         D104       Oraukawa Pūkāwa         D106       Te Kuta Pūkāwa         D107       Awawaroa Pūkāwa	Taupata Dikāwa	D100
D101       Patarakini Pūkāwa       Map Li         D102       Opokere Pūkāwa       Map Li         D104       Oraukawa Pūkāwa       Map Li         D106       Te Kuta Pūkāwa       Map Li         D107       Awawaroa Pūkāwa       Map Li	raupata <b>Pukawa</b>	DTUU
D102       Opokere Pūkāwa       Map - 1         D102       Opokere Pūkāwa       Map - 1         D104       Oraukawa Pūkāwa       Map - 1         D106       Te Kuta Pūkāwa       Map - 1         D107       Awawaroa Pūkāwa       Map - 1		Dict
D102       Opokere Pūkāwa       Map Li         D104       Oraukawa Pūkāwa       Map Li         D104       Oraukawa Pūkāwa       Map Li         D106       Te Kuta Pūkāwa       Map Li         D107       Awawaroa Pūkāwa       Map Li	Patarakını <b>Pükāwa</b>	D101
Map - 1       D104     Oraukawa Pūkāwa       D106     Te Kuta Pūkāwa       D107     Awawaroa Pūkāwa		
D104     Oraukawa Pūkāwa     Map Li       D106     Te Kuta Pūkāwa     Map Li       D107     Awawaroa Pūkāwa     Map Li	Opokere Pūkāwa	D102
D106 Te Kuta <b>Pūkāwa</b> Map - D107 Awawaroa <b>Pūkāwa</b> Map - Map - Map -		
D106     Te Kuta Pūkāwa     Map Li       Map - I     Map Li       D107     Awawaroa Pūkāwa	Oraukawa <b>Pūkāwa</b>	D104
D107     Awawaroa Pūkāwa     Map Li		
D107 Awawaroa Pūkāwa Map Li	Te Kuta <b>Pūkāwa</b>	D106
D107 Awawaroa Pūkāwa Map Li		
	Awawaroa Pūkāwa	D107
IVIAU		

D108 D109 D51 D60 D50 D53 D57 D61 D63	D108
D51 D60 D50 D53 D57 D61	D100
D51 D60 D50 D53 D57 D61	D102
D60 D50 D53 D57 D61	D109
D60 T D50 Ngato D53 Moko D57 Tuira D61 Tara	
D50 Ngātokama D53 Mokotunu D57 Tuiraho T D61 Tarakihi T	D51
D50Ngātokamaon WD53Mokotunu TaD57Tuiraho TauD61Tarakihi Tau	
Waka     D53     Mokotunu Taura     D57     Tuiraho Taura     D61	D60
Waka       D53     Mokotunu Tauran       D57     Tuiraho Tauran       D61     Tarakihi Tauran	
D53Mokotunu TauraD57Tuiraho TauranD61Tarakihi Tauran	D50
D57 Tuiraho Taurang D61 Tarakihi Taurang	
D61 Tarakihi Tauranga	D53
D61 Tarakihi Tauranga V	
	D57
D63 Te Opuopu Tauranga W	D61
D63 Te Opuopu Tauranga Wa	
	D63
	D69
D69 Te Mapua/Te Awaatutean Tauranga Waka	D76
Tauranga Waka D76 Te Awa Akuaku Tauranga	
Tauranga Waka	D79
Tauranga Waka D76 Te Awa Akuaku Tauranga Waka	
D76 Te Awa Akuaku Tauranga Waka	D83
Tauranga WakaD76Te Awa Akuaku Tauranga WakaD79Tipoka Tauranga Waka	
Tauranga WakaD76Te Awa Akuaku Tauranga WakaD79Tipoka Tauranga Waka	D103
Tauranga Waka         D76       Te Awa Akuaku Tauranga         Waka         D79       Tipoka Tauranga Waka         D83       Tokaroa Tauranga Waka	

Te Opuopu Tauranga Ika	
Ka Manu Mauri Kabatu	
Ko Manu Mouri Kohatu	
Cape Egmont Site B	
Cape Egmont Site B	0136
Cape Egnion Sile B	20
Cape Egmont Site B	
ce to M <b>a</b> ori within the CMA	fsianific
Description	iber
Te Tuahu <b>Urupā</b>	
Dukakakatu Dē ///=:	
Pukekohatu Pā/Kāinga	
Mātaikahawai Pā/Kāinga	
Moutoti <b>Pūkāwa</b>	
Ōtūparaharore Pūkāwa	12
Ngāmotu Pūkāwa	
<b>U</b>	
Waiwiri <b>Pūkāwa</b>	6
Arawhata <b>Pūkāwa</b>	

COASTAL PLAN FOR TARANAKI

Otahi <b>Pūkāwa</b>	D120
	DIZU
Taumatakahawai <b>Pūkāwa</b>	D122
raumatakanawai <b>Pukawa</b>	DIZZ
Data	D 100
Pūkāwa	D123
Mangahume Pūkāwa	D125
Pukekohatu Pūkāwa	D126
Waiteika <b>Pūkāwa</b>	D127
Oaonui Stream	D114
Otahi Stream	D119
Waitakiato Tauranga Waka	D111
Arawhata Tauranga Waka	D117
U	
Otahi Tauranga Waka	D121
Utani Lauranda Waka	

## Ngāruahine

The domain of Tangaroa extends from the source of these awa, "te piki ake o Maunga Taranaki" to the sea. As a result the relationship the various hapū have with these rivers relates to the entire catchment. The tangible linkages provide them with a system of pathways throughout their takiwa enabling hapū access inland. River travel was important to all hapū for both economic and social reasons.

Area	Commentary	Sites of signific	cance to M <b>ā</b> ori within the CMA	Values associated with	Map reference
Aled	Continentary	TRC Number	Description	sites	
Taungatara Stream	This stream marks the northern boundary for Ngāruahine and the hapū Ngāti Tamaahuroa–Titahi. The hapū are descendants of the people who landed at Oeo on the waka captained by Whiro in the fourteenth century and also of the waka Aotea captained by Turi as well as a common ancestry with Taranaki Iwi. This stream also had an abundance of fish species resources including tunaheke, piharau, kahawai, <b>īnanga, pakotea, and kōkopu</b> .	E1	Taungatara Stream	Mahinga kai	<u>Map Link</u> Map - 25
Otumatua		E2	Otumatua Pā	Historic site	<u>Map Link</u> Map - 26
		E3	Otumatua Tauranga waka	Structure	<u>Map Link</u> Map - 26
Puketapu	Located at the end of Puketapu Road this area continues to be used by the local people to gather kaimoana, <b>kōura</b> etc and in past times was where fishing waka were launched. The tauranga waka is still evident today.	E4	Puketapu Tauranga waka	Structure	<u>Map Link</u> Map - 26
Ōhunuku	Located on the west coast adjacent to Otakeho settlement in the South Taranaki District. This site features horticulture sites, a stream, a pathway, and an anchorage on the Ōhunuku foreshore and koiwi tangata in the cliffs. The local people of Tawhitinui Marae, Ngāti Haua and Ngāti Manuhiakai hapū of Ngāruahine lwi continue to use the area as a whare waka and tauranga waka today.	E5	<b>Ō</b> hunuku Tauranga waka	Structure	<u>Map Link</u> Map - 27
Ahikuku		E6	Ahikuku Tauranga waka	Sructure	<u>Map Link</u> Map - 28
Kaūpokonui Stream	This stream was named by Turi, the captain of the Aotea waka, who also named the flat land adjacent Maraekura where a special ceremony representing the mana of Turi was performed.	E7	Kaūpokonui Stream	Mahinga kai	<u>Map Link</u> Map - 28
	Hence, this awa has great cultural and spiritual importance for Ngāti Tu hapū. Like other awa	E8	Otamare Pā	Historic site	<u>Map Link</u> Map - 28

Area	Commentary	Sites of significance to Māori within the CMA		Values associated with	Map reference
/ lica		TRC Number	Description	sites	
	within the rohe of Ngāruahine this stream was abundant with tunaheke, piharau, kahawai, īnanga,	E9	Otamare Tauranga waka	Structure	Map Link
	pakotea and kōkopu.				Map - 28
Motumate		E10	Motumate Tauranga waka	Structure	Map Link
					Map - 28
Waiohata		E11	Waiohata Tauranga waka	Structure	Map Link
					Map - 29
Kapuni Stream	The stream marks the boundary between the takiwa of Ngāti Manuhiakai and Ngāti Tu hapū. The	E12	Kapuni Stream	Mahinga kai	Map Link
	hapū have cultural, spiritual, traditional and historic associations with the river and associated land, flora and fauna. The river was abundant with tunaheke, piharau, kahawai, <b>īnanga</b> pakotea and kōkopu.				Map - 29
		E13	Ōrangituapeka Pā/Waimate	Historic site	Map Link
			Pā		Map - 29
		E14	Ōrangituapeka/ Waimate	Structure	Map Link
			Tauranga waka		Map - 29
Inaha		E15	Inaha Pā	Structure	Map Link
					Map - 29
		E16	Inaha Tauranga waka	Structure	Map Link
					Map - 29
Waingongoro River	The river was named by Turi the commander of the Aotea Utanganui waka as he travelled south	E17	Waingongoro river	Mahinga kai	Map Link
	with his wife Rongorongo and his people. The Kanihi-Umutahi and Okahu-Inuawai hapū who have				Map - 30
	historically resided on the western and eastern banks of the Waingongoro River are descendants from the tangata whenua tribes that landed at Te Rangatapu on the Te Rangiuamutu waka	E18	Te Rangatapu Pā	Historic site	Map Link
	captained by Tamatea-Rokai and also from the Aotea Utanganui waka. This river also had an				Map - 30
	abundance of fish species resources including tunaheke, piharau, īnanga, pakotea and kōkopu.	E19	Te Rangatapu Tauranga	Structure	Map Link
			waka		Map - 30
		E20	Te Kawau Pā	Historic site	Map Link
					Map - 30
		E21	Te Kawau Tauranga waka	Structure	<u>Map Link</u>
					Map - 30

## Ngāti Ruanui

The resources found within Te Moananui a Kupe since time immemorial, provided the people of Ngāti Ruanui with a constant supply of food resources. The hidden reefs provided kōura, pāua, kina, pupu, papaka, pipi, tuatua, and many other reef inhabitants. Hapuka, moki, kanae, mako, and patiki swim feely between the many reefs that can be found stretching out into the spiritual waters of Te Moananui a Kupe and along the Ngāti Ruanui coastline.

Names such as Rangatapu, Ohawe, Tokotoko, Waihī, Waukena, Tangaahoe, Manawapou, Taumaha, Manutahi, Pipiri, Kaikura, Whitikau, Kenepuru, Te Pou a Turi, Rangitaawhi and Whenuakura denote the whereabouts of either a fishing ground or a reef.

All along the shoreline from Rangatapu to Whenuakura food can be gathered depending on the tides, weather and time of year. Tragedies of the sea are also linked to these reefs. Ngāti Ruanui oral history records the sinking off Tāngāhoe of a Chinese trade ship that had just been loaded with a cargo of flax. When the bodies were recovered and brought to shore none of them had any eyes. The people of Ngāti Hine believe that they did something wrong and in turn were punished by the taniwha named Toi, kaitiaki of the fishing reefs and grounds who is renowned to this day for eating the eyes of his victims.

These reefs are widely recognised to contain a broad range of values that contribute to the natural character, indigenous biodiversity, amenity and recreational values across the wider coastal marine area.<sup>(61)</sup>

Area	Commentary		ficance to M <b>ā</b> ori the CMA	Values associated with sites	Map reference
Waingongoro River to T <b>â</b> ng <b>â</b> hoe River		TRC Number	Description <u>Te Rangatapu Pā</u>	<u>Historic site</u>	<u>Map Link</u> <u>Map - 30</u>
	Turi of the Aotea caone. These earlier people knew the rivers as Wai-aro-riri, 'the angry waters', and the mountain as Puke-haupapa, 'ice hill' before the men of the Heke renamed them as Waingongoro and Taranaki.	<u>F29</u>	Rangatapu Reef	<u>Mahinga kai</u>	<u>Map Link</u> <u>Map - 30</u>
		<u>F48</u>	Unnamed reef 1		<u>Map Link</u> <u>Map - 30</u>
		<u>F30</u>	Ohawe Reef		<u>Map Link</u> <u>Map - 30</u>
		<u>F31</u>	<u>Tokotoko Reef</u>		<u>Map Link</u> <u>Map - 30</u>

Area	Commentary		ficance to M <b>ā</b> ori the CMA Description	Values associated with sites	Map reference
		<u>F32</u>	Pukeoha Reef		<u>Map Link</u> <u>Map - 30</u>
	Pukeoha Pā, also known as Pukeawha Pā, sits atop a prominent stack overlooking the left bank of the mouth of the Waihi Stream. The site is covered with harakeke and heavily eroded due to the exposed	<u>F49</u>	Unnamed reef		<u>Map Link</u> <u>Map - 46</u>
	seaward faces and action of ocean waves. <u>Pukeoha was a highly valued as an important access way to the moana, where waka could be launched</u> to access the plentiful resources along the reef and further out to the moana.	<u>F50</u>	Unnamed reef		<u>Map Link</u> <u>Map - 46</u>
	Pukeoha was occupied by Ngati Ruanui tupuna at the time of the arrival of the first European missionaries in South Taranaki and was recorded as an important meeting place by Reverend William Hough, a Wesley lay preacher appointed to Pātea in 1846. Situated above the right bank of the Waihi Stream, an unnamed Pā which has all but eroded. A small	<u>F17</u>	Unnamed Kainga	Historic site	<u>Map Link</u> <u>Map - 30</u>
		<u>F5</u>	<u>Unnamed Pā</u>		<u>Map Link</u> <u>Map - 30</u>
	remnant of the defensive earth works remain and is typical of prehistoric coastal pā. Pukeoha Fishing Station was located to the mouth of the Waihi Stream and belonged to Puketarata, Ngati Tanewai and Ahitahi Hapū. Access to the traditional fishing stations was denied during the confiscations.	<u>F6</u>	Pukeoha Pā		<u>Map Link</u> <u>Map - 30</u>
		<u>F33</u>	<u>Waihi Reef</u>	<u>Mahinga kai</u>	<u>Map Link</u> <u>Map – 30, 31</u>
	1	<u>F51</u>	Unnamed reef 4		<u>Map Link</u> <u>Map - 46</u>
	This is the location of one of Ngati Ruanui's destroyed Kainga. In 1961, an adze and midden were unearthed on the sea cliff south of Nowell Road Hawera. The area includes Lake Whitianga.	<u>F7</u>	Unnamed Pā	Historic site	<u>Map Link</u> <u>Map - 31</u>
		<u>F18</u>	Unnamed Kainga		<u>Map Link</u> <u>Map - 31</u>
	The Waokena Pā was situated on the sea cliffs. A man made cutting into the cliff face on the eastern bank of the stream provided access to the beach and is still partially visible. The tablelands above the	<u>F34</u>	Waokena Reef	<u>Mahinga kai</u>	<u>Map Link</u> <u>Map - 31</u>
tupuna settle	sea cliffs contain a number of surface depressions, most likely in-filled storage pits and evidence of tupuna settlement. In some cases, these pits are isolated single features, which may indicate peripheral settlements associated with Waokena, or a more extensive settlement that has been covered by	<u>F52</u>	Unnamed reef 5		<u>Map Link</u> <u>Map - 46</u>
	agricultural activities. A particularly obvious cluster of in-filled pits is located on the ridge line above the tableland, suggestion the location of a kainga or Pā site.	<u>F8</u>	<u>Waoken<b>a Pā</b></u>	Historic site	<u>Map Link</u> <u>Map - 31</u>

Area	Commentary	Sites of significance to Maori within the CMA		Values associated with	Map reference
		TRC Number	Description	sites	
	Waokena was notably the home of the Māori Christian preachers Te Manihera and Kereopa, known as the first Ngati Ruanui Christian martyrs after their deaths at the hands of Ngati Tuwharetoa in 1847. The Reverend Richard Taylor also baptised (1847) and married the important Ngati Ruanui leader Te Rei Te Hanataua at Waokena (1849). The site of Waokena was set aside as a Māori Fishing Reserve in 1883.	<u>F19</u>	Waokena Kainga		<u>Map Link</u> <u>Map - 31</u>
		<u>F35</u>	<u>Koutu Reef</u>	<u>Mahinga kai</u>	<u>Map Link</u> <u>Map – 31, 32</u>
		<u>F53</u>	Unnamed reef 6		<u>Map Link</u> <u>Map - 46</u>
	On the cliff edge of the left bank of the mouth of the Tangahoe River is the location of one of Ngati Ruanuis destroyed Pā. The site includes exposed middens of stone and various pits.	<u>F20</u>	<u>Unnamed Kainga</u>	<u>Historic site</u>	<u>Map Link</u> <u>Map – 32</u> <sup>(61)</sup>
Tāngāhoe River to the Manawapou River	The Tāngāhoe River has been a major supply of food and water resources to its people both prior to and since the arrival of the Aotea Waka. The valley like the rest of the southern lands was a fertile paradise and because of the mild temperatures, promoted lush vegetation that was checked only by the occasional	F1	Tängähoe River	Mahinga kai	<u>Map Link</u> Map 32
THVCI	equinoctial weather patterns. Birds such as the manunui, kereru, pīngao, pukeko, tiwaiwaka, kahu, kakapo, kiwi, korimako, miromiro and the pipiwharauroa flourished in the berry filled trees, like the koromiko, kohia, hinau, piripiri, mamaku, and Rewarewa at the side of the eel, and kõura filled creeks. Fish such as the piharau, kõkopu, tunaheke, patiki, and shellfish were abundant in the waters and on the reefs at the mouth of the river.Image: Comparison of the origin of the name Tāngāhoe is because of an incident that occurred, whereby the steering oar was lost from a large deep sea fishing waka as it attempted to return to the tauranga wakaImage: Comparison of the origin of the tauranga waka	<u>F36</u>	Tangahoe and Hingahape Reefs	<u>Mahinga kai</u>	<u>Map Link</u> <u>Map - 32</u>
		<u>F9</u>	Unnamed Pā	Historic site	<u>Map Link</u> <u>Map - 32</u>
		<u>F10</u>	Unnamed Pā		<u>Map Link</u> <u>Map - 32</u>
	and the comment made was made that "if there were two steering oars like that of the Aotea waka then its flight to its resting place would remain true".	<u>F21</u>	Unnamed Kainga		<u>Map Link</u> <u>Map - 32</u>
Manawapou River to Kaikura Stream		<u>F22</u>	<u>Manawapou Pā</u>		<u>Map Link</u> <u>Map - 32</u>

Area	Commentary		ficance to M <b>ā</b> ori the CMA Description	Values associated with sites	Map reference
		<u>F37</u>	Manawapou Reef	<u>Mahinga kai</u>	<u>Map Link</u> <u>Map – 32, 33</u>
		<u>F38</u>	Taumaha Reef		<u>Map Link</u> <u>Map - 33</u>
		F39	<u>Manutahi Reef</u>		<u>Map Link</u> <u>Map – 33, 34</u>
		F40	<u>Pipiri Reef</u>		<u>Map Link</u> <u>Map - 34</u>
		F41	<u>Kaikura Reef</u>		<u>Map Link</u> <u>Map - 34</u>
		F42	Whitikau Reef		<u>Map Link</u> <u>Map - 34</u>
<u>Kaikura Stream to</u> Pātea River	The people of the Aotea caone, after their arrival in Aotaroa in about 1350 A.D., made their first home at Pātea. It was at Pātea that trouble broke out which divided the people into the main tribes of Ngati Ruanui and Ngaa Rauru. The story says that, Turi, the leader of the Aotea migration, had a number of children, among whome were Turanga-i-mea (son) and Tane-roroa (daughter). Tane-roroa married Uenga Puanake, a man of high rank if the Takitimu people. At the instigation of Tane-roroa, Uenga Puanake	<u>F16</u>	<u>Whitikau</u>	Historic site	<u>Map Link</u> <u>Map – 34, 35</u>
	killed some dogs belonging to Turanga-i-mua which they cooked and ate. The story says that at that time Tane-roroa was expecting a child and craved the flesh of dogs. Turanga-i-mua soon found out about this and the thieves were exposed. Tane-roroa and her husband could no longer remain in their home so they	<u>F43</u>	Kaitangata Reef	<u>Mahinga kai</u>	<u>Map Link</u> <u>Map - 35</u>
	crossed the river and settled to the north a place called Whitikau. In later years, Whitikau became famous as the birth place of Tane-roroa's child Ruanui. Tuanui founded	<u>F44</u>	Kenepuru Reef		<u>Map Link</u> <u>Map - 35</u>
	the tribe that even today carries his name. At Whitikau there was a famous place of learning called Kaikapo and it was in Kaikapo that a guarrel broke out which further divided of the people. Some of Type proved tribe left Toropoli offer this guarrel	<u>F45</u>	<u>Te Pou a Tuuri</u> <u>Reef</u>		<u>Map Link</u> <u>Map - 35</u>
	broke out which further divided of the people. Some of Tane-roroa's tribe left Taranaki after this quarrel and went, it is believed, to Wairarapa. South of the Pātea River, the people of Turanga-i-mua spread over the countryside, building kainga and pā sites, mainly in the coastal strip but also inland in some places.	<u>F24</u>	<u>Te Pou a <b>Turi Pā</b></u>	<u>Historic site</u> <u>Mahinga kai</u>	<u>Map Link</u> <u>Map - 35</u>
		<u>F23</u>	<u>Te Pou a Turi</u> <u>Kainga</u>		<u>Map Link</u> <u>Map – 35</u> <sup>(61)</sup>

Area	Commentary		ficance to M <b>ā</b> ori the CMA Description	Values associated with sites	Map reference
Pātea River to Whenuakura River	<ul> <li>The full name of the river is "Pâtea nui a Turi". It was named by Turi on his arrival overland after leaving the Aotea Waka at Kawhia. Since the arrival the river has played an important part in the lifestyles of the Aotea people. Turi Ariki at Te Pou a Turi laid claim to the surrounding territory and the river which until then had been known as Te Awanui o Taikehu, as belonging to him and his descendants. Upon completing the respective rituals to protect the newly gained lands from unwanted entities he then proceeded to spiritually purify the rest of the area. The river was traversed and spiritual kaitiaki sown in every location that was to become significant to the Aotea people along the total length of the river. These rituals continued to the source of the river (named Whakapou Karakia) on the mountain. It was at this locality upon the mountain that the final karakia of protection was done to unite all the kaitiaki as one in protection of the waters and resources pertaining to the river hence:</li> <li>Whaka: to do</li> <li>Pou: pillar of strength</li> <li>Karakia: invocation.</li> </ul>	F2	Pātea River	<u>Historic site</u> <u>Mahinga kai</u>	<u>Map Link</u> Map 35
	Rangitawhi Pā was located in the left side of the Patea river. The Pā was built by Turi and his followers when they arrived in Patea in the 1300's. No trace if it can now be seen as it has completely eroded away	<u>F45</u>	Rangitawhi Reef		<u>Map Link</u> <u>Map - 35</u>
	with sand drifts. <u>Associated with Rangitawhi Pā is the Kurawhao Kainga. The Parakiteuru Stream runs out of the kainga</u> and eventually joins the swampland below.	<u>F11</u>	<u>Rangitawhi Pā</u>		<u>Map Link</u> <u>Map - 35</u>
	The Kurawhao Kainga also included cultivation sites known as Hekehekeipapa which were located where the current Harbour Masters house.	<u>F25</u>	<u>Kurawhao Kainga</u>		<u>Map Link</u> <u>Map - 35</u>
	Wai-o-turi was built on the south side of the Pātea River, near the site of Turi's original settlleent. During the land wars of the 1960's, the pā was part of the mass land confiscations by the Government.         Upon his return from imprisonment in Dunedin with other Māori Prisoners in 1872, Ngawaka Taurua fought to have this sacred place returned to his people. In 1876 Wai-o-turi was allocated back to Taurua and his people, but was not legally dated on the Crown Map until 1882.	<u>F15</u>	<u>Wai-o-<b>turi Pā</b></u>		<u>Map Link</u> <u>Map - 35</u>
	Hare Hau Pā was a fortified clifftop pā on the south side of the Pātea River. EJ Wakefied also stayed here when he travelled through in 1840.	<u>F13</u>	<u>Haere Hau Pā</u>		<u>Map Link</u> <u>Map - 35</u>

Area	Commentary		ficance to M <b>ā</b> ori the CMA Description	Values associated with sites	Map reference
		<u>F47</u>	Whenuakura Reef	<u>Mahinga kai</u>	<u>Map Link</u> <u>Map – 35, 36</u>
	Potakataka is the site of an ancient lake know as Lake Potakataka. A story associated with this land links the Ngati Ruanui whakapapa to Ture and Kupe. The story tells that Ruaputahanga, a maiden of renowned beauty and daughter of Keru (descendant of Turi) was in the habit of bathing at the lake. Turongo, son of Tawhao chief of Kawhia, came to Patea to woo the maiden but was unsuccessful. One day when Ruaputahanga came to bathe at the lake, Turongo hid himself in the scrub at the water's edge and watched her unrobe and then slipped out and picked up her clothes. Ruaputahanga hid herself in the water and asked him what he wanted, his reply was that she should be his wife. Seeing no way out of the compromising situation she agreed and, at a later time, followed Turongo to Kawhia. However, Ruaputahanga did not marry Turongo but instead wed Whatihau, Turongo's half-brother. They had two sons, but Whatithua's first wife did not agree and Ruaputahanga eventually left Kawhia despite Whatihua beseeching her to stay.	<u>F14</u>	Potakataka	<u>Historic site</u>	<u>Map Link</u> <u>Map - 36</u>
	Tihoi was a fortified Pā on the cliff overlooking the Whenuakura River mouth from the Patea side. It is though that the Pā was built by Keru, a descendant of Turi.	<u>F12</u>	<u>Tihoi Pā</u>		<u>Map Link</u> <u>Map - 36</u>
	It is probable that Te Rauparaha modified the pā for musket warfare around 1823. In 1840, EJ Wakefied described the Pā as having a double row of palisades with the space between filled with earth, leaving small holes level with the ground through which muskets could be fired from a trench behind.	<u>F26</u>	<u>Unnamed Kainga</u>		<u>Map Link</u> <u>Map - 36</u>
	Adjacent to Tihoi wasTe Oho or Te O, the fishing kainga site is adjacent to Tihoi Pā and associated with Paranui Pā.	<u>F27</u>	<u>Te oho Kainga</u>		<u>Map Link</u> <u>Map – 36</u> <sup>(61)</sup>
Whenuakura River	The name of this river originated during the time that Turi Arikinui, Kaihautu of the waka tipua Aotea and his wife Rongorongo Tapaairu, who lived with their families between the two rivers, Pātea nui a Turi and Whomakura, Turi was the Ariki (Rangatira of the highest rank) of the Aotea waka	F3	Whenuakura River	Mahinga kai	<u>Map Link</u> Map 36
Like	Whenuakura. Turi was the Ariki (Rangatira of the highest rank) of the Aotea waka. Like the Tāngāhoe River, this river provided the people of the Aotea waka and later the people of Ngāti Hine and Ngāti Tupito with all the resources of life they required to survive.	<u>F28</u>	<u>Unnamed Kainga</u>	Historic site	<u>Map Link</u> <u>Map - 36</u> <sup>(61)</sup>

### Ngaa Rauru Kiitahi

Ngaa Rauru Kiitahi used the entire coastal area from Te Awanui o Taikehu (Patea River) to Te Kaihau-a-Kupe (Whanganui River mouth) and inland for food gathering, and as a means of transport.

The coastal area was a rich source of all kai moana and bird life. Ngaa Rauru Kiitahi exercised the values of Ngaa Rauru Kiitahitanga in both harvesting and conserving kai moana, birds and other living things. This relationship and use continues today. In particular, there are holders of ahi kaa within the coastal rohe. Ahi kaa are the burning fires of occupation. There are areas of continuous occupation, generally over a long period of time, and the group is able to, through the use of whakapapa, trace back to primary ancestors who lived on the land. They held influence over the land through their military strength and successfully defended against challenges, thereby keeping their fires burning.

Within this coastal area between Rangitaawhi and Wai-o-Turi Marae is "Te Kiri o Rauru", the skin of Rauru. Te Kiri o Rauru is an important life force that has contributed to the physical and spiritual well-being of Ngaa Rauru Kiitahi.

Between Te Awanui-a-Taikehu (Patea River) and Te Kaihau-a-Kupe (Whanganui River), there are numerous tauranga waka (mooring), kawaa (reef) and tauranga ika (fishing ground) between the two rivers with each mooring having its own unique reef and fishing grounds. Ngaa Rauru Kiitahi do not separate tauranga waka from all its taonga on land and out at sea.

Ngaa Rauru Kiitahi used the entire coastal area from Te Awanui o Taikehu (Pātea River) to the mouth of the Whanganui River and inland for food gathering, and as a means of transport. The coastal area was a rich source of all kai moana. Ngaa Rauru Kiitahi exercised the values of Ngā Raurutanga in both harvesting and conserving kai moana.

Oral accounts have identified the following kaimoana as being available in the coastal area: shark, stingray, snapper, pupu (cats eye), kakahi (freshwater mussels), kotoretore (sea anemone), rori (sea cucumber), rori – includes ngutungutukaka (shield shell), kuku (seawater mussel, green lipped mussel), waikoura (freshwater crayfish), hāpuka, pātiki (flounder), sole, kanae (yellow eyed mullet), para (frost fish), whake (octopus), kingfish, Tuangi (NZ cockle), scallops, pipi and crab.

Under the Ngaa Rauru Kiitahi Claims Settlement Act 2005, the whole coastal marine area is recognised as a Statutory Acknowledgement Area. This reflects the nature of the relationship between Ngaa Rauru Kiitahi and the entire coastline and related areas. These special places were not separate from each other. While some specific sites are described in the following table due to their significance, the surrounding areas feed into and are connected to these sites.

The principle documented in the Ngaa Rauru Kiitahi Deed of Settlement (2003) reinforces this view: "mai te rangi ki te whenua, mai uta ki tai, ko nga mea katoa e tapu ana, Ngaa Rauru Kiitahi ki a mau, ki a ita" – from the sky to the land, from inland to the coast, everything is sacred, hold fast to this.

The following values held by Ngaa Rauru whaanau, hapuu, marae and drawn from the Ngaa Rauru Kiitahi Deed of Settlement apply to the whole coastal marine area (and beyond) including the scheduled sites of significance. They reinforce the Plan's own guiding principles but are unique to Ngaa Rauru Kiitahi:

- a) **Te Reo** Waiata and koorero relating to the coastal marine area are preserved in the native language of Ngaa Rauru Kiitahi.
- b) Wairuatanga The relationship between Ngaa Rauru Kiitahi and the coastal marine area is expressed in waiata, koorero, and karakia. Karakia, in particular, have always been used when harvesting kai. Wairua impacts upon the way in which individuals conduct themselves around kai, the harvesting of kai and the tikanga around the eating of kai.
- c) Maatauranga Maatauranga was passed on from one generation to another through karakia (prayer), waananga (symposiums), and mihimihi (tributes). The knowledge that has been passed on includes the history of the coastal marine area and conservation methods exercised by Ngaa Rauru Kiitahi as kaitiaki of areas.

- d) Kaitiakitanga Kaitiakitanga has been continuously practised through sustainable land and resource management methods. It was the responsibility of the hapuu to harvest only enough kai to sustain their own, and other Ngaa Rauru Kiitahi hapuu, and ensure the ongoing health and sustainability of Sites of Significance.
- e) Waiora Waiora manifests itself in individuals through the practice of te reo, wairuatanga, maatauranga, and kaitiakitanga, and in the fulfilment of an individual's responsibilities in relation to the coastal marine area and all of Ngaa Rauru Kiitahi.

f) Whakapapa - The relationship with the coastal marine area has been fostered through whaanau/hapuu use, occupation and conservation knowledge that has been passed on throughout the generations.

Ensuring that the interconnected values of a site or place with the wider environment is an essential consideration when assessing the cultural effects of activities within the Ngaa Rauru Kiitahi rohe. However, the following specific sites and places identify sites with special cultural, spiritual, historical and traditional associations located within the coastal marine area, including values specific to the site or place.

Tauranga waka (mooring) have kawaa (reef) and tauranga ika (fishing grounds) associated with it. Ngaa Rauru do not separate tauranga waka from all its taonga on land and out at sea. <sup>(60)</sup> **Note:** In addition to the values shown in the following table, the values of wairuatanga, kaitiakitanga, mauri, whakapapa and whanaungatanga also apply to all sites. All values are addressed through the policies within this Plan and will be further considered through consenting processes. <sup>(60)</sup>

Area	Commentary		ance to M <b>ā</b> ori within the	Values associated with sites	Map reference
<u>Te Awanui-a-</u> <u>Taikehu (<b>Pātea</b> River)</u>	Ngaa Rauru Kiitahi knows the Pātea River as Te Awanui o Taikehu. The hapuu that have settled along Te Awanui o Taikehu include Rangitaawhi, Pukorokoro, Ngaati Hine, Kairakau, Ngaati Maika 1 and Manaia. Wai-o-Turi Marae is situated above the south bank towards the mouth of Te Awanui o Taikehu is the landing site of Turi (commander of the Aotea Waka) who came ashore to drink from the puna wai, hence the name of the marae, Wai-o-Turi. The entire length of Te Awanui o Taikehu was used for food gathering. Sources of food included kaakahi, kuku, tuna, kanae, piharau, whitebait, smelt, flounder, place, sole, kahawai, taamure, shark, and stingray. It remains actively used today. <sup>(60)</sup>	G1	Description Pātea River	Mahinga kai	<u>Map Link</u> Map 35
<u>Te Aarei o Rauru</u> (Whenuakura River)	The Whenuakura River is the life force that sustained all Ngaa Rauru Kiitahi whaanau and hapuu that resided along and within its area, and is known by Ngaa Rauru Kiitahi as Te Aarei o Rauru. The area along the Whenuakura River is known to Ngaa Rauru Kiitahi as Paamatangi. One of the oldest known Ngaa Rauru Kiitahi boundaries was recited as "Mai Paamatangi ki Piraunui, mai Piraunui ki Ngawaierua, mai Ngawaierua ki Paamatangi". Ngaati Hine Waiata is the main Ngaa Rauru Kiitahi hapu of Paamatangi. Ngaa Rauru Kiitahi hapuu used the entire length of Te Aarei o Rauru and Waipipi for food gathering. Sources of food included tuna, whitebait, smelt, flounder, and sole. Te Aarei o Rauru remains significant to Ngaa Rauru Kiitahi not only as a source of kai that sustains its physical well-being, but also as a life force throughout the history of Paamatangi and for the people of Ngaati Hine Waiata over the generations.	G2	Whenuakura River	Mahinga kai	<u>Map Link</u> Map 36
Waipipi and Okahu Oika and Te Poho- o-Maru	Waipipi and Okahu are tauranga waka and "Marae-ki-tai" (ocean restaurant) where hapuu gathered food from October through to March. The Waipipi and Okahu territory stretches seaward to the many kawaa like Rangitaawhi and tauranga ika like Oika and Te Poho-o-Maru (Northern and Southern Traps). Sources of food included kaakahi, pipi, kuku, tuna, kanae, piharau whitebait, smelt, sole, kina, paua kahawai, taamure, shark, and stingray. <u>These areas remain important places to Ngaa Rauru Kiitahi.</u> <sup>(60)</sup>	G3	Tauranga ika (fishing ground) including Oika and Te Poho-o-Maru (North and South Traps)	Mahinga kai	<u>Map Link</u> Map 41

Area	Commentary	Sites of significance to Maori within the CMA		Values associated with sites	Map reference
Waitootara River	The Waitootara River is the life force that sustains Ngaa Rauru. Many Ngaa Rauru <u>Kiitahi</u> hapuu are located either along or near the Waitootara River. These include Ngaa Ariki (Waipapa Marae), Ngaati Pourua (Takirau Marae), Ngaati Hine Waiatarua (Parehungahunga Marae), and Ngaati Hou Tipua (Whare Tapapa, Kaipo Marae). Ngaati Hou Tipua is known by Ngaa Rauru Kiitahi as Te Puu-o-te-Wheke (head of the octopus), or the Ngaa Rauru Kiitahi headquarters. Ngaa Rauru Kiitahi used the entire length of the Waitotara River for food gathering. Sources of food included kaakahi (fresh water mussels), tuna, whitebait, <u>piharau</u> smelt, kahawai, flounder, and sole. Historically, Ngaa Rauru Kiitahi also utilised the Waitootara River as a means of transport. The Waitootara River remains significant to Ngaa Rauru Kiitahi as a <del>symbol of a past</del> mahinga kai source from which the physical well-being of Ngaa Rauru Kiitahi <u>Iswas</u> sustained, and the spiritual well-being nourished.	G4	Description Waitootara River	Mahinga kai	<u>Map Link</u> Map 39
Tapuarau Conservation Area	An ancient fishing village Tapuarau is located on the northern bank of the Waitootara River about a half a kilometre from the river mouth. This fishing village was usually only occupied during the fishing seasons from Mahuru through to Haratua. Immediately below are low-lying river banks where the fishing canoes could be easily drawn up towards the drving racks. Hāpuka (groper) and Tāmure (snapper) were caught from the local fishing grounds. Tuna-heke (miqratory eel) was caught from the Lagoon further inland which was also named Tapuarau and set upon these racks for drying. During the wet season the rains would flush out the Tapuarau Lagoon and the Tuna-heke would run out of the lagoon, across land, through Hauriri and eventually out at Tapuarau at the water's edge. Paatiki (flounder) and Puupuu (sea snail) were abundant. The Waitootara river mouth was plentiful with kai and resources that would sustain the hapuu. Tapuarau was a commonly shared fishing village for the people of the Waitootara awa especially for the Ngaati Hinewaiatarua, Ngaati Hoou and Ngaa Wairiki hapuu. Each hapuu would work this or one of the other fishing villages in the area and share the spoils with each other before returning to their home kaainga for winter and returning again the following season.	<u>G6</u>	<u>Fishing village, fishing</u> grounds	<u>Mahinga kai</u> <u>Historic site</u> <sup>(60)</sup>	<u>Map Link</u> <u>Map - 38</u>

Waikaramih	Waikaramihi is the name given to the marae tawhito that is situated within the Nukumaru Recreation Reserve, on the coast between Waiinu and Tuaropaki. Ngaa Rauru Kiitahi traditionally camped at Waikaramihi from October to March each year. The main food gathering area was between the Waitootara river mouth and Tuaropaki.	G5	Tauranga ika (fishing ground)	Mahinga kai	<u>Map Link</u> Map 40
	The sources of food include kaakahi (fresh water mussels), sea mussels, kina, <b>pāua</b> , papaka (crabs), karingo (seaweed), and very small octopus stranded in the small rock pools from the receding tides. While Ngaati Maika and Ngaati Ruaiti were the main hapuu that used Waikaramihi, all Ngaa Rauru Kiitahi hapuu traditionally gathered kai moana in accordance with the values of Ngaa Rauru.				
	The Karewaonui canoe (over 100 years old) was until 1987 housed at Waikaramihi and was used by Ngaa Rauru Kiitahi (mainly Ngaati Maika and Ngaati Ruaiti) to catch stingray, shark, snapper, and hapuka about ten miles off the coast. Karakia were used when Karewaonui was "put to sea", and an offering of the first fish caught on Karewaonui was always given to the deity of the sea, "Maru", on its return to shore.				
	The area is still significant to Ngaa Rauru Kiitahi as a mahinga kai source from which the physical well-being of Ngaa Rauru Kiitahi is sustained, and the spiritual well-being nourished.				

# Schedule 6 - Coastal sites with significant amenity values

This schedule identifies those coastal sites that have significant amenity values. Amenity values refer to those natural or physical qualities and characteristics of an area that contribute to a people's appreciation of its pleasantness, aesthetic coherence, and cultural and recreational attributes. Amenity values may apply throughout the coastal marine area. However, the following sites have been identified as having 'regionally' significant amenity values.

Table 1 contains sites with significant amenity values not identified within other schedules of this Plan.

For completeness **Table 2** refers to sites with significant amenity values which **have been identified within other schedules of this Plan**.

Site	Amenity values	Site		Amenity values	
Beaches		Reefs	(excluding those in Schedule 2)		
Waiiti Beach	Bird watching, surf casting, walking, scenic/aesthetic	Mōhakatino		Fishing, mahinga kai	
Waitara Beach	Walking, swimming, surf casting, whitebaiting,	Tonga	porutu	Fishing, mahinga kai	
Bell Block Beach	Walking, swimming	Pariok	ariwa Reef	Diving	
Fitzroy Beach	Walking, scenic/aesthetic, swimming, surf life saving	Opourapa Island		Diving	
East End Beach	Walking, swimming, surf life saving	Waiiti		Mahinga kai	
Ngāmotu Beach	Walking, swimming, windsurfing, paddle boarding, snorkelling, triathlons, volleyball, sailing	Papar	08	Mahinga kai	
Paritūtū/Back Beach	Walking, scenic/aesthetic, swimming, horse riding	Onaer	0	Mahinga kai	
Tapuae Beach	Walking, scenic/aesthetic	Waipa	i	Mahinga kai	
Oākura Beach	Walking, swimming, surf life saving	Turan	gi	Fishing, mahinga kai	
Ahuahu Road Beach	Swimming, surf casting, horse riding	Epiha		Fishing, mahinga kai	
Weld Road Beach	Swimming, surf casting, horse riding		Titirangi	Fishing, mahinga kai	
Timaru Road Beach	Walking, surf casting	Waitara	Te Puna, Taioma/ Airdale	Fishing, mahinga kai	
Pitone Road Beach	Walking, surf casting, kyaking	Wai	Orapa	Fishing, mahinga kai	
Kaihihi Road Beach	Walking, surf casting		Tauranga	Fishing, mahinga kai	

#### Table 1: Sites with significant amenity values (not identified in other schedules)

Site	Amenity values	Site		Amenity values
Komene Road Beach	Bird watching, surf casting, walking, scenic/aesthetic		Tokataratara	Fishing, mahinga kai
Rahutu	Bird watching, surf casting, swimming		Otira	Fishing, mahinga kai
Middleton Bay	Walking, surf casting, swimming,	Waion	gana	Fishing, mahinga kai, bird watching
Opunake Beach	Walking, swimming, surf life saving,	Puketa	ари	Fishing, mahinga kai
Kaupokanui Beach	Walking, swimming, surf casting	Manga	atī	Fishing, mahinga kai
Ohawe Beach	Walking, surf casting		Waiwakaiho	Fishing, mahinga kai
Waverley Beach	Walking, surf casting, scenic/aesthetic	-C	Kawau	Fishing, mahinga kai
Waiinu Beach	Walking, surf casting, scenic/aesthetic, swimming	New Plymouth	Kaweroa	Snorkelling, mahinga kai, rock pooling
		v Ply	Ng <b>ā</b> Motu/ Sugar Loaf Islands	Mahinga kai, diving
Estuaries and Rivers	(excluding those in Schedule 2)	Ne	Ng <b>ā</b> motu Port	Snorkelling
Urenui	Whitebaiting, scenic/aesthetic, bird watching, swimming	Ahuah	u (Bulters)	Fishing, mahinga Kai
Onaero	Whitebaiting, scenic/aesthetic, swimming	Timarı	u/Weld Rd	Fishing, mahinga kai
Waitara	Whitebaiting, swimming, surf casting	Fort S	t George	Fishing, mahinga kai
Waiongana	Whitebaiting, bird watching	Komer	ne Road	Fishing, mahinga kai, diving
Waiwhakaiho	Whitebaiting, bird watching, surf casting	Puniho	o Road	Fishing, mahinga kai, diving
Oākura	Whitebaiting, swimming, surf casting	Grave	yards/Rocky Point	Fishing, mahinga kai, diving
Timaru	Whitebaiting, swimming	Cape	Road	Fishing, mahinga kai
Tangahoe	Whitebaiting	Cape	Egmont Road	Fishing, mahinga kai
Manawapou	Waitbaiting	Bayly	Road	Fishing, mahinga kai
Pātea	Whitebaiting, surf casting	Mānih	i Road	Fishing, mahinga kai
		Kina R	Road	Fishing, mahinga kai
		Oaonu	li	Fishing, mahinga kai
		Witiora	3	Fishing, mahinga kai
		Arawh	ata	Fishing, mahinga kai
		0	Middleton Bay	Fishing, mahinga kai, diving
		Opunake	Opunake Beach	Fishing, mahinga kai, diving
		Opt	Mangahume	Fishing, mahinga kai, diving

Site	Amenity values	Site	Amenity values
		Puketapu	Fishing, mahinga kai
		Tawhitinui	Fishing, mahinga kai
		Four Mile	Fishing, mahinga kai, diving
		Waihī	Fishing, mahinga kai
		Pukeroa	Fishing, mahinga kai, diving
		Pātea	Fishing, mahinga kai, diving
		Waiinu Reef	Fishing, mahinga kai

#### Table 2: Sites identified in other schedules.

Site	Amenity values
Areas of outstanding coastal value Schedule 2	As identified in Schedule 2
Surf breaks identified in Schedule 7	Wave riding recreation including:
	• Surfing - including short boarding, long boarding, knee boarding, body boarding, stand up paddle boarding, foiling and kite surfing
	Wind surfing
	Swimming - body surfing
	Surf life saving
	Scenic/aesthetic values
Sites of significant historic or cultural heritage Schedule 5	Scenic, experiential

# Schedule 7 – Significant surf breaks and Significant Surfing Area

This schedule identifies nationally, regionally and locally significant surf breaks and the Significant Surfing Area. Site locations are approximate only and are not intended to provide a definitive location or extent of a site.

## Schedule 7A – Nationally, regionally and locally significant surf breaks

## Nationally significant surf breaks

Māori Name <sup>(50)</sup>	Common Name (50)	Map reference
Waiweranui	Back of Stent (Backdoor Stent)	<u>Map Link</u> Map - 18
<u>Tuiraho</u>	Farmhouse Stent	<u>Map Link</u> Map - 18
<u>Tuiraho</u>	Stent Road	<u>Map Link</u> Map - 18
	Waiwhakaiho Reef	<u>Map Link</u> Map – 12

## Regionally significant surf breaks

Māori Name <sup>(50)</sup>	Common Name (50)	Map reference
Oraukawa Ahu Ahu Multiple Breaks		<u>Map Link</u> Map - 15
<u>Arawhata</u>	Arawhata Road Point	<u>Map Link</u> Map - 23
<u>Arawhata</u>	Arawhata Road Reef	<u>Map Link</u> Map - 23
<u>Arawhata</u>	Arawhata Road Beach	<u>Map Link</u> Map - 23

Māori Name <sup>(50)</sup>	Common Name (50)	Map reference
<u>Herekawe</u>	Back Beach Breaks	Map Link
<u>Te Opuopu</u>		Map - 13 <u>Map Link</u>
	Bayly Road Breaks	Map - 19
<u>Te Opuopu</u>	Bayly Road North	<u>Map Link</u> Map - 18
<u>Mangatai</u>	Bell Block Reef	<u>Map Link</u> Map - 12
Paparoa	Belt Road Left	Map Link
Kawaroa	Belt Road Right	Map - 13 <u>Map Link</u>
		Map - 13
	Bird's Nest	<u>Map Link</u> Map - 17
Tarakihi	BJ's Left	<u>Map Link</u> Map - 18
<u>Mokotuna</u>	Boat Ramps	<u>Map Link</u> Map - 17
	Bog Works	Map Link Map - 12

Māori Name <sup>(50)</sup>	Common Name (50)	Map reference
	Boilers	<u>Map Link</u> Map – 10
<u>Arakaitai</u>	Boulters (Boulder Bay)	<u>Map Link</u> Map - 12
<u>Waiweranui</u>	Brazils	<u>Map Link</u> Map - 18
	Breakwater (32)	<u>Map Link</u> Map – 13 <sup>(32)</sup>
<u>Te Ruaatumanu</u>	Butlers Reef	<u>Map Link</u> Map – 15
<u>Otahi</u>	Cemetery Point	<u>Map Link</u> Map - 24
<u>Ikaroa</u>	Crushers	<u>Map Link</u> Map - 19
<u>Waiongana</u>	Dread Rock	<u>Map Link</u> Map – 11
<u>Taioma</u>	East Beach	<u>Map Link</u> Map – 10
	East End	<u>Map Link</u> Map – 12
<u>Ōtūparaharore</u>	Far Toos (Kina Road North)	<u>Map Link</u> Map - 22
<u>Okawa</u>	Fin <del>Whaka<u>Wrecker</u> (50)</del>	<u>Map Link</u> Map - 19
	Fitzroy Beach	<u>Map Link</u> Map – 12
	Graveyards	<u>Map Link</u> Map - 17

Māori Name <sup>(50)</sup>	Common Name (50)	Map reference
<u>Mātaikahawai</u>	Greenmeadows	Map Link
		Map - 25
	Greenmeadows Beach	Map Link
		Map - 25
	Inside Fences	Map Link
		Map - 40
	Kaūpokonui Beach	Map Link
To Tucku		Map – 28
<u>Te Tuahu</u>	Kina Point (Kina Road South)	Map Link
N		Map - 23
<u>Ngāmotu</u>	Kina Road	Map Link
		Map - 23
Komene	Komene Road Beach	Map Link
		Map - 17
	Kumera Patch	Map Link
Hangatakua		Map - 17
<u>Hangatahua</u>	Lupins	Map Link
To Kuto		Map - 17
<u>Te Kuta</u>	Mānihi Reef	Map Link
Dukokobatu		Map – 22
Pukekohatu	Mangahume Reef	Map Link
Oākuro		Map - 25
<u>Oākura</u>	Oākura Beach	Map Link Map 15
Oskura		Map - 15
<u>Oākura</u>	Oākura Camp Ground	<u>Map Link</u> Map - 15
Orugriro		
<u>Oruarire</u>	Oākura River Mouth	Map Link Map 14
		Map - 14

Māori Name <sup>(50)</sup>	Common Name (50)	Map reference
<u>Te Tuahu</u>	Oaonui Beach	Map Link
		Map - 23
	Oats	Map Link
		Map – 10
	Ohawe Beach	Map Link
Ōnunaliā		Map - 30
<u>Ōpunakē</u>	Opunake Reef and Beach	<u>Map Link</u> Map - 24
		Map - 24 Map Link
	Pātea River Beach	Map - 35
		Map Unk
	Pātea River North Side	Map - 35
		Map Link
	Pātea River South Side	Map - 35
		Map Link
	Pohutakawas	Map – 24
	Dukatanu	Map Link
	Puketapu	Map - 26
<u>Tokapiko</u>	Rahotu Multiple Beach Breaks	Map Link
	Kanolu Multiple Deach Dreaks	Map - 21
Parawaha	Rifle Range	Map Link
	Kine Kange	Map <b>-</b> 16
<u>Mokotuna</u>	Rocky Lefts	<u>Map Link</u>
		Map - 17
	Rocky Rights	<u>Map Link</u>
		Map - 17
	Secret Sandy's	Map Link
		Map - 12

Māori Name <sup>(50)</sup>	Common Name (50)	Map reference
	Secrets	<u>Map Link</u> Map – 11
<u>Mangahume</u>	Sky Williams	<u>Map Link</u> Map - 24
<u>Taihua</u>	Sluggo's	<u>Map Link</u> Map - 17
	South Point	<u>Map Link</u> Map - 26
	Spot X	<u>Map Link</u> Map – 11
<u>Heimama</u>	Stepladders Left and Right	<u>Map Link</u> Map – 24
<u>Ikaroa</u>	Sundays	<u>Map Link</u> Map - 20
<u>Waiwiri</u>	Tai Road	<u>Map Link</u> Map – 23
	The Dump (Dumps)	<u>Map Link</u> Map - 24
	The Gap (at Fitzroy)	<u>Map Link</u> Map - 12
	The Groyne	<u>Map Link</u> Map - 12
	The Pipe	<u>Map Link</u> Map - 12
	The Point (Fences)	<u>Map Link</u> Map - 40
	The Wedge	<u>Map Link</u> Map – 13

Māori Name (50)	Common Name (50)	Map reference
	Trap Doors	<u>Map Link</u> Map - 17
	Undisclosed	<u>Map Link</u> Map - 17
	Waiongana Reef	<u>Map Link</u> Map - 11
	Waitara Bar	<u>Map Link</u> Map - 10

Māori Name (50)	Common Name (50)	Map reference
	Waiwhakaiho River Mouth	<u>Map Link</u> Map - 12
<u>Hauranga</u>	Weld Road Breaks	<u>Map Link</u> Map - 15
<u>Parahuka</u>	Wind Wand	<u>Map Link</u> Map - 13

## Locally significant surf breaks

Māori Name <sup>(50)</sup>	Common Name (50)	Map reference
<u>Kohoki</u>	Antunovic's <sup>DD</sup>	<u>Map Link</u>
		<u>Map – 15</u>
	Black Rocks <sup>DD</sup>	Map Link
		<u>Map – 19</u>
	Breakwater (32)	Map Link
		<u>Map – 13</u>
<u>Waikaramihi</u>	Cabins <sup>DD</sup>	Map Link
		<u>Map – 40</u>
<u>Tiromoana</u>	Cliffs <sup>DD</sup>	<u>Map Link</u>
		<u>Map – 11</u>
<u>Te Putatuapō</u>	Coast Road Bach	<u>Map Link</u>
		<u>Map – 19</u>
	Cortez Bank <sup>DD</sup>	Map Link
		<u>Map – 15</u>
	Crow's Nest	Map Link
		<u>Map – 18</u>

Common Name (50)	Map reference
DDT'sdd	Map Link
	<u>Map – 14</u>
Denby Road <sup>DD</sup>	Map Link
	<u>Map – 30</u>
Desperation Point	Map Link
	<u>Map – 24</u>
Epiha Road	Map Link
	<u>Map – 9</u>
Fort St George	Map Link
	<u>Map – 15</u>
Hammer Heads <sup>DD</sup>	Map Link
	<u>Map – 16</u>
Hole 9	Map Link
	<u>Map – 12</u>
House for Karen <sup>DD</sup>	Map Link
	<u>Map – 20</u>
Jeffery's	Map Link
	<u>Map – 14</u>
	DDT's <sup>DD</sup> Denby Road <sup>DD</sup> Desperation Point Epiha Road Fort St George Hammer Heads <sup>DD</sup> Hole 9 House for Karen <sup>DD</sup>

Māori Name (50)	Common Name (50)	Map reference
	Kawaroa	Map Link
		<u>Map – 13</u>
	Komene Left	Map Link
		<u>Map – 17</u>
<u>Waiaua</u>	Lawrie's Memorial <sup>DD</sup>	Map Link
		<u>Map – 15</u>
<u>Maitahi</u>	Leith Road	Map Link
		<u>Map – 16</u>
	Long Reef <sup>DD</sup>	Map Link
		<u>Map – 13</u>
	Middletons Bay	Map Link
		<u>Map – 24</u>
	Montgomery Beach <sup>DD</sup>	Map Link
		<u>Map – 8</u>
	Motunui (Oataroa	Map Link
	Road)	<u>Map – 10</u>
<u>Waiteika</u>	Mussels	Map Link
		<u>Map – 25</u>

Māori Name (50)	Common Name (50)	Map reference
<u>Orapa</u>	O T Dub <sup>DD</sup>	<u>Map Link</u> <u>Map – 10</u>
	Onaero Beach <sup>DD</sup>	<u>Map Link</u> <u>Map – 9</u>
	Onaero Surf camp <sup>DD</sup>	<u>Map Link</u> <u>Map – 8</u>
<u>Papataniwha</u>	Outside Corner <sup>DD</sup>	<u>Map Link</u> <u>Map – 14</u>
	Outsides (Cape Egmont Boat Club/Ramp Reef)	<u>Map Link</u> <u>Map – 18</u>
<u>Waipipi</u>	Pid's Point (Waipipi)	<u>Map Link</u> <u>Map – 37</u>
	Porikapa Road	<u>Map Link</u> <u>Map – 18</u>
	Putts Beach <sup>DD</sup>	<u>Map Link</u> <u>Map – 16</u>
<u>Te Kawau/Kai-arohi</u>	Railways 2 <sup>DD</sup>	<u>Map Link</u> <u>Map – 13</u>
	Rewa Rewa	<u>Map Link</u> <u>Map – 12</u>
	Rongomai Road	<u>Map Link</u> <u>Map – 18</u>

Māori Name (50)	Common_Name (50)	Map reference
<u>Te Tuahu</u>	Sandy Bay	Map Link
		<u>Map – 23</u>
<u>Kaihihi</u>	Shark Pit	Map Link
		<u>Map – 16</u>
<u>Ūpoko ngāruru</u>	Shipwrecks	Map Link
		<u>Map – 15</u>
	Slaughterhouse Left	Map Link
	and Right	<u>Map – 24</u>
<u>Purakau</u>	Slimey Rocks	Map Link
		<u>Map – 12</u>
	Stones <sup>DD</sup>	Map Link
		<u>Map – 23</u>
<u>Te Parapara</u>	Tank Farms	Map Link
		<u>Map – 13</u>
<u>Tarakatea</u>	Tapuae Beach Breaks	Map Link
		<u>Map – 14</u>
Kohinetaupea	Tapuae Left	Map Link
		<u>Map – 14</u>
	Tapus <sup>DD</sup>	<u>Map Link</u>
		<u>Map – 17</u>
	Tasman	Map Link
		<u>Map – 13</u>
	Te Hēnui Right	Map Link
(Reform)	(Reform)	<u>Map – 12</u>

Māori Name (50)	Common Name (50)	Map reference
	Te Namu Reef	Map Link
		<u>Map – 24</u>
Motuotamatea	The Islands	Map Link
		<u>Map – 13</u>
<u>Tuiraho</u>	Three Amigos <sup>DD</sup>	Map Link
		<u>Map – 18</u>
	Tongaporutu <sup>DD</sup>	Map Link
		<u>Map – 3</u>
	Turangi Reef	Map Link
		<u>Map – 9</u>
Taupata	Twin Peaks <sup>DD</sup>	Map Link
		<u>Map – 21</u>
	Urenui Bar	Map Link
		<u>Map – 8</u>
	Waiinu Reef	Map Link
		<u>Map – 40</u>
	Waitoetoe <sup>DD</sup>	Map Link
		<u>Map – 7</u>
<u>Epiha</u>	WaterfallsDD	Map Link
		<u>Map – 9</u>
	Waverley Beach	Map Link
		<u>Map – 38</u>

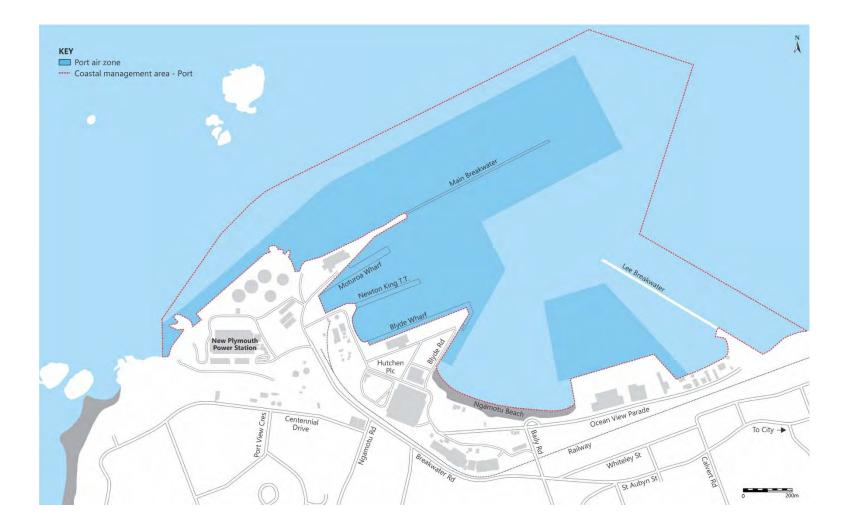
<sup>DD</sup> indicates that insufficient data was available to make an assessment of regional significance

### Schedule 7B – Significant Surfing Area

The Significant Surfing Area extends from Cape Road in the south to Kaihihi road in the north, Map Link Maps 16, 17, 18, 19.

# Schedule 8 – Port air zone





# Schedule 8AA – Hazardous substance thresholds (53)

Classification description	Hazard classification (HSNO) of substance	Emergency response plan and secondary containment threshold
Flammable gases	<u>2.1.1A</u>	300 kg non-permanent gas or 200 m3 permanent gas
Flammable gases	<u>2.1.1B</u>	1,000 kg non-permanent gas or 600 m3 permanent gas
Elammable aerosols	<u>2.1.2A</u>	3,000 L aggregate water capacity
Flammable liquids	<u>3.1A</u>	<u>100 L</u>
Flammable liquids	<u>3.1B</u>	<u>1,000 L</u>
Flammable liquids	<u>3.1C, 3.1D</u>	<u>10,000 L</u>
Liquid desensitised explosives	<u>3.2A, 3.2B, 3.2C</u>	<u>100 L</u>
Flammable solids	<u>4.1.1A</u>	<u>1,000 kg</u>
Flammable solids	<u>4.1.1B</u>	<u>10,000 kg</u>
Self-reactive flammable solids	<u>4.1.2A, 4.1.2B</u>	<u>50 kg or 50 L</u>
Self-reactive flammable solids	<u>4.1.2C, 4.1.2D</u>	<u>100 kg solid or 100 L</u>
Self-reactive flammable solids	<u>4.1.2E, 4.1.2F, 4.1.2G</u>	200 kg or 200 L
Desensitised explosive	<u>4.1.3A, 4.1.3B, 4.1.3C</u>	<u>100 kg or 100 L</u>
Spontaneously combustible substances	<u>4.2A</u>	<u>100 kg or 100 L</u>
Spontaneously combustible substances	<u>4.2B</u>	<u>1,000 kg</u>
Spontaneously combustible substances	<u>4.2C</u>	<u>10,000 kg</u>
Substances dangerous when wet	<u>4.3A</u>	<u>100 kg or 100 L</u>
Substances dangerous when wet	<u>4.3B</u>	<u>1,000 kg or 1,000 L</u>
Substances dangerous when wet	<u>4.3C</u>	<u>10,000 kg or 10,000 L</u>
Oxidising liquid/solid	<u>5.1.1A</u>	<u>50 kg or 50 L</u>
Oxidising liquid/solid	<u>5.1.1B</u>	500 kg or 500 L
Oxidising liquid/solid	<u>5.1.1C</u>	5,000 kg or 5,000 L
Oxidising gas	<u>5.1.2A</u>	100 kg non-permanent gas or 100 m3 permanent gas

Classification description	Hazard classification (HSNO) of substance	Emergency response plan and secondary containment threshold	
Organic peroxide	<u>5.2A, 5.2B</u>	<u>10 kg or 10 L</u>	
Organic peroxide	<u>5.2C, 5.2D</u>	<u>25 kg or 25 L</u>	
Organic peroxide	<u>5.2E, 5.2F</u>	<u>100 kg or 100 L</u>	
Acute toxicity	6.1A, 6.1B, 6.1C	5 kg non-permanent gas or 2.5 m3 permanent gas	
	<u>0.17, 0.15, 0.16</u>	<u>100 kg or 100 L</u>	
Acute toxicity/Respiratory sensitiser/Contact sensitiser/Carcinogen	<u>6.1D, 6.5A, 6.5B, 6.7A</u>	50 kg non-permanent gas or 25 m3 permanent gas	
		Aerosol 3,000 L aggregate water capacity	
		<u>1,000 kg or 1,000 L</u>	
Mutagen/Carcinogen/Reproductive or developmental toxicity/Target organ or systemic toxicity	<u>6.6A, 6.7B, 6.8A, 6.9A</u>	<u>10,000 kg or 10,000 L</u>	
		5 kg non-permanent gas or 2.5 m3 permanent gas	
Skin corrosive	<u>8.2A</u>	<u>100 kg or 100 L</u>	
		50 kg non-permanent gas or 25 m3 permanent gas	
Skin corrosive	<u>8.2B</u>	1,000 kg or 1,000 L Aerosol – 3,000 L water capacity	
		<u>10,000 kg or 10,000 L</u>	
Skin corrosive/Eye corrosive	<u>8.2C, 8.3A</u>	Aerosol – 3,000 L water capacity	
Aquatic ecotoxic	<u>9.1A</u>	<u>100 kg or 100 L</u>	
Aquatic ecotoxic	<u>9.1B, 9.1C</u>	<u>1,000 kg or 1,000 L</u>	
Aquatic ecotoxic	<u>9.1D</u>	<u>10,000 kg or 10,000 L</u>	

# Schedule 9 – Documents incorporated by reference

The documents referenced in Plan rules and general standards are listed below, along with any website addresses that provide access to the documents.

### Discharges from seismic surveying (Rule 12A)

2013 Code of Conduct for Minimising Acoustic Disturbance to Marine Mammals from Seismic Survey Operations http://www.doc.govt.nz/Documents/conservation/native-animals/marine-mammals/seismic-survey-code-of-conduct.pdf.

### New Zealand standards (General standards)

NZS 6809:1999 Acoustics – Port Noise and Land Use Planning NZS 6807:1994 Noise Management and Land Use Planning for Helicopter Landing Areas NZS 6803:1999 Acoustics – Construction noise NZS 6801:2008 Acoustics – Measurement of Environmental Sound NZS 6802:2008 Acoustics – Environmental Noise Note: the New Zealand Standards are subject to copyright and are not available to be viewed on-line and may be inspected, by appointment, at the Council premises. <sup>(48)</sup>

# Appendix 1 – Agreed river mouths and landward boundary of the coastal marine area

This appendix describes the location of the mouths of the rivers named in this appendix. The positions of the coastal marine area landward boundary (calculated on the basis of five times the width at the river mouth) are included for reference purposes. Both boundaries are agreed to be a line perpendicular to the flow of the river through the reference point. Where a grid reference is used, it is taken in the middle of the main river channel.

New Zealand Transverse Mercator (NZTM) co-ordinates for river mouth and CMA landward boundaries locations based on the above legal agreement, Agreement for Definition of River Mouths and Landward Boundary of coastal marine area

Name River 1 NZTM X	River Mouth		CMA Landward Boundary	
	NZTM Y	NZTM X	NZTM Y	
Mõhakatino River	1739866	5711520	1740712	5711024
Tongaporutu River	1738740	5702130	1739007	5701865
Mimi River	1724879	5686194	1725038	5686337
Urenui River	1720318	5683495	1720598	5682915
Onaero River	1718115	5683127	1718277	5682680
Waitara River	1706402	5683863	1706858	5683007
Waiongana Stream	1702499	5683091	1702607	5682752
Waiwhakaiho River	1695755	5678550	1696574	5678378
Te <b>Hēnui</b> Stream	1694265	5677102	1694231	5677024
Huatoki Stream	1692790	5676490	1692793	5676468
Oākura River	1682659	5670537	1682891	5670372
Kaūpokonui Stream	1691074	5619683	1691126	5619928
Tāngāhoe River	1715332	5609933	1715426	5610216
Manawapou River	1715766	5609507	1715940	5609688
Pātea River	1727540	5596335	1727183	5598187
Whenuakura River	1729652	5595185	1730083	5595736
Waitōtara River	1744168	5587419	1745830	5588436

### Appendix 2 – Statutory acknowledgements

### Overview

A statutory acknowledgement is a means by which the Crown has formally acknowledged the statements made by the iwi of the particular cultural, spiritual, historical, and traditional association of the iwi with the statutory areas. The purposes of statutory acknowledgements are—

- (a) to require consent authorities, the Environment Court and the Historic Places Trust to have regard to the statutory acknowledgements;
- (b) to require relevant consent authorities to forward summaries of resource consent applications for activities that would affect the area to which the statutory acknowledgement applies to the governance entity; and
- (c) to enable the governance entity and any member of the relevant iwi to cite a statutory acknowledgement as evidence of the association of the iwi with the area to which the statutory acknowledgement relates.

Consent authorities must have regard to a statutory acknowledgement relating to a statutory area in forming an opinion in accordance with sections 93 to 94C of the RMA as to whether the governance entity is a person who may be adversely affected by the granting of a resource consent for activities within, adjacent to, or impacting directly on, the statutory area.

Details of the statutory areas for each iwi are included in the relevant regional plan, and more information on each statutory acknowledgement is contained in the relevant iwi deed of settlement legislation.

The limitations on the effect of statutory acknowledgements are, that except as expressly provided in the deed of settlement legislation,—

- (a) statutory acknowledgements do not affect, and are not able to be taken into account by, any person exercising a power or performing a function or duties under any statute, regulation or bylaw;
- (b) no person, in considering a matter or making a decision or recommendation under any statute, regulation or bylaw, may give greater or lesser weight to the association of the iwi with a statutory area than that person would give under relevant statute, regulation or bylaw if a statutory acknowledgement did not exist;
- (c) statutory acknowledgements do not affect the lawful rights or interests of a person who is not a party to the deed of settlement or have the effect of granting, creating or providing evidence of an estate or interest in, or any rights relating to a statutory area.

To date, seven statutory acknowledgements apply to the Taranaki region – these relate to the **Ngāti Ruanui**, **Ngāti Tama**, **Ngaa Rauru Kiitahi**, **Ngāti Mutunga**, **Taranaki**, **Ngāruahine** and **Te Atiawa** deeds of settlement. Information on each statutory acknowledgement, including maps showing the locations of the statutory acknowledgements for these iwi are presented below.

# Appendix 2A: Ngāti Ruanui statutory acknowledgements

### Attachment to the Coastal Plan for Taranaki

In accordance with Section 93 of the Ngāti Ruanui Claims Settlement Act 2003, information recording statutory acknowledgements is hereby attached to the Coastal Plan for Taranaki. The information includes relevant provisions of Subpart 5 of Part 5 of the Ngāti Ruanui Claims Settlement Act 2003 in full, the description of the statutory area and the statement of association as recorded in the statutory acknowledgements.

### Statutory acknowledgements

The statutory acknowledgements are:

- Statutory Acknowledgement for Otoki Gorge Scenic Reserve (Schedule 5 Ngāti ` Ruanui Claims Settlement Act 2003)
- Statutory Acknowledgement for Te Moananui A Kupe O Ngāti Ruanui (Schedule 6 Ngāti Ruanui Claims Settlement Act 2003)
- Statutory Acknowledgement for Tāngāhoe River (Schedule 7 Ngāti Ruanui Claims Settlement Act 2003)
- Statutory Acknowledgement for Whenuakura River (Schedule 8 Ngāti Ruanui Claims Settlement Act 2003)
- Statutory Acknowledgement for Pātea River (Schedule 9 Ngāti Ruanui Claims Settlement Act 2003)

The locations of the above areas are shown in the map below.

### Statutory acknowledgement for Otoki Gorge Scenic Reserve

### Statutory area

The area to which this statutory acknowledgement applies is the area known as the Otoki Gorge Scenic Reserve, as shown on in the map below.

### Preamble

Under section 88, the Crown acknowledges the statement by Ngāti Ruanui of the cultural, spiritual, historical, and traditional association of Ngāti Ruanui with the Otoki Gorge scenic reserve as set out below.

# Cultural, spiritual, historical, and traditional association of Ngāti Ruanui with the Otoki Gorge Scenic Reserve

The Pukemoko Pa site is located within the Otoki Gorge scenic reserve, which can be found within the area of Whakamara. It was within this pa that Wharematangi, a Rangatira of Ngāti Hine (a close fighting ally of Hanataua of Tangahoe), resided before joining Hanataua in his battles with Waikato and Te Rauparaha of Ngāti Raukawa.

The pa was a large ridge pa, which had general usage. Its strategic geographical position made it ideal as a fortified village. During the time of warfare, sharp contoured hills, thick underbrush, hidden man-made traps, and skilled warriors knowledgeable in the surrounding rugged terrain made life a misery for those who attempted to conquer the pa. In modern times, this manner of warfare is commonly recognised as ``guerrilla tactics''.

Within the surrounding valleys, the richness of the soil and waterways provided an abundance of food (birds, animals, fish), building materials, and materials for clothing, gardening, and warfare. Otoki was also used as one of the sites for gathering in times of peace.

The pa remains one of the areas where the footsteps of our Tupuna remain pristine. The area remains uncut, uncultivated, and in its unspoiled state. It is a remote place where the people would be able to sit and reflect on the life of their ancestors sensing the Ihi (power), Wehi (fear), and the Mauri (life force) emanating from the land.

### Purposes of statutory acknowledgement

- (a) to require consent authorities, the New Zealand Historic Places Trust, or the Environment Court to have regard to this statutory acknowledgement in relation to the Otoki Gorge scenic reserve, as provided for in sections 90 to 92; and
- (b) to require consent authorities to forward summaries of resource consent applications to the governance entity, as provided for in section 94; and

- (c) to enable the governance entity and any member of Ngāti Ruanui to cite this statutory acknowledgement as evidence of the association of Ngāti Ruanui with the Otoki Gorge scenic reserve, as provided for in section 95; and
- (d) to provide a statement by Ngāti Ruanui of the association of Ngāti Ruanui with the Otoki Gorge Scenic Reserve for inclusion in a deed of recognition.

### Limitations on effect of statutory acknowledgement

- (1) Except as expressly provided in sections 89 to 92 and 95,—
  - (a) this statutory acknowledgement does not affect, and is not to be taken into account by, any person exercising a power or performing a function or duty under any statute, regulation, or bylaw; and
  - (b) no person, in considering a matter or making a decision or recommendation under any statute, regulation, or bylaw, may give greater or lesser weight to the association of Ngāti Ruanui with the Otoki Gorge Scenic Reserve described in this statutory acknowledgement than that person would give under the relevant statute, regulation, or bylaw if this statutory acknowledgement did not exist in respect of the Otoki Gorge Scenic Reserve.
- (2) Except as expressly provided in subpart 5 of Part 5, this statutory acknowledgement does not affect the lawful rights or interests of a person who is not a party to the deed of settlement.
- (3) Except as expressly provided in subpart 5 of Part 5, this statutory acknowledgement does not have the effect of granting, creating, or providing evidence of an estate or interest in, or any rights relating to, the Otoki Gorge Scenic Reserve.
- (4) Clause (1)(b) does not limit clause (1)(a).

### No limitation on the Crown

This statutory acknowledgement does not preclude the Crown from providing a statutory acknowledgement to a person other than Ngāti Ruanui in respect of the Otoki Gorge scenic reserve.

### Statutory acknowledgement for Te Moananui A Kupe O Ngāti Ruanui

### Statutory area

The area to which this statutory acknowledgement applies is the area known as Te Moananui A Kupe O Ngāti Ruanui (coastal area) as shown on the map below.

### Preamble

Under section 88, the Crown acknowledges the statement by Ngāti Ruanui of the cultural, spiritual, historical, and traditional association of Ngāti Ruanui with Te Moananui A Kupe O Ngāti Ruanui (coastal area) as set out below.

### Cultural, spiritual, historical, and traditional association of Ngāti Ruanui with Te Moananui A Kupe O Ngāti Ruanui

The resources found within Te Moananui A Kupe have, since time immemorial, provided the people of Ngāti Ruanui with a constant supply of food resources. The hidden reefs provided koura, paua, kina, pupu, papaka, pipi, tuatua, and many other species of reef inhabitants. Hapuka, moki, kanae, mako, and patiki swim freely between the many reefs that can be found stretching out into the spiritual waters of Te Moananui A Kupe and along the Ngāti Ruanui coastline.

Names such as Rangatapu, Ohawe, Tokotoko, Waihi, Waokena, Tangahoe, Manawapou, Taumaha, Manutahi, Pipiri, Kaikura, Whitikau, Kenepuru, Te Pou a Turi, Rangitawhi, and Whenuakura depict the whereabouts of either a fishing ground or fishing reef.

All along the shoreline from Rangatapu to Whenuakura food can be gathered, depending on the tides, weather, and time of year.

Tragedies of the sea are also linked to these reefs. Ngāti Ruanui oral history records the sinking off Tāngāhoe of a Chinese trade ship that had just been loaded with a cargo of flax. When the bodies were recovered and brought to shore, none of them had any eyes.

The people of Ngāti Hine believe that they did something wrong and in turn were punished by the Ngāti Ruanui taniwha named Toi, kaitiaki (guardian) of the fishing reefs and grounds, who is renowned to this day to eat the eyes of his victims.

### Purposes of statutory acknowledgement

- to require consent authorities, the New Zealand Historic Places Trust, or the Environment Court to have regard to this statutory acknowledgement in relation to Te Moananui A Kupe O Ngāti Ruanui, as provided for in sections 90 to 92; and
- (b) to require consent authorities to forward summaries of resource consent applications to the governance entity, as provided for in section 94; and
- (c) to enable the governance entity and any member of Ngāti Ruanui to cite this statutory acknowledgement as evidence of the association of Ngāti Ruanui with Te Moananui A Kupe O Ngāti Ruanui, as provided for in section 95.

### Limitations on effect of statutory acknowledgement

- (1) Except as expressly provided in sections 89 to 92 and 95,—
  - (a) this statutory acknowledgement does not affect, and is not to be taken into account by, any person exercising a power or performing a function or duty under any statute, regulation, or bylaw; and
  - (b) no person, in considering a matter or making a decision or recommendation under any statute, regulation, or bylaw, may give greater or lesser weight to the association of Ngāti Ruanui with Te Moananui A Kupe O Ngāti Ruanui described in this statutory acknowledgement than that person would give under the relevant statute, regulation, or bylaw if this statutory acknowledgement did not exist in respect of Te Moananui A Kupe O Ngāti Ruanui.
- (2) Except as expressly provided in subpart 5 of Part 5, this statutory acknowledgement does not affect the lawful rights or interests of a person who is not a party to the deed of settlement.
- (3) Except as expressly provided in subpart 5 of Part 5, this statutory acknowledgement does not have the effect of granting, creating, or providing evidence of an estate or interest in, or any rights relating to, Te Moananui A Kupe O Ngāti Ruanui.
- (4) Clause (1)(b) does not limit clause (1)(a).

### No limitation on the Crown

This statutory acknowledgement does not preclude the Crown from providing a statutory acknowledgement to a person other than Ngāti Ruanui in respect of Te Moananui A Kupe O Ngāti Ruanui.

### Statutory acknowledgement for Tāngāhoe River

### Statutory area

The area to which this statutory acknowledgement applies is the area known as the Tāngāhoe River, as shown on the map below.

### Preamble

Under section 88, the Crown acknowledges the statement by Ngāti Ruanui of the cultural, spiritual, historical, and traditional association of Ngāti Ruanui with the Tāngāhoe River as set out below.

# Cultural, spiritual, historical, and traditional association of Ngāti Ruanui with the Tāngāhoe River

Ngāti Ruanui history informs us that the people of the Kahui Maunga (mountain people of the highest rank) inhabited the South Taranaki area prior to the arrival of the Aotea Waka. They in turn were vanquished and enveloped through warfare and intermarriage into the Aotea, Ruanui-a Pokiwa history. One of the areas in which these people were renowned to have flourished is known as the Tāngāhoe River and valley.

The late Ueroa (Charlie) Ngarewa, an elder of both Tāngāhoe and Ngāti Hine descent, gave one version of the origin of the name Tangahoe. He said the name Tāngāhoe was given to the river because of an incident that occurred, in which the steering oar was lost from a large deep-sea fishing waka as it attempted to return to the Tauranga waka. The comment was made that ``if there were 2 steering oars like that of the Waka Tipua of Turi Ariki, then the flight to its resting place would remain true.'' Turi was the Ariki (Rangatira of highest rank) of the Aotea Waka.

### Tangahoe: the steering oars of Turi Ariki

The Tāngāhoe River has been a major supply of food and water resources to its people both prior to, and since, the arrival of the Aotea Waka. The valley, like the rest of the southern lands, was a fertile paradise. Because of the mild temperatures, it was without extremes and promoted lush vegetation that was checked only by the occasional equinoctial weather patterns. Birds such as manunui (which made its nests amongst the koromiko bushes), kereru (the food of nga Ariki), pukeko (the treasured species brought on the Aotea Waka), tiwaiwaka (the guardian left by Kupe), kahu (the sentinel), kakapo, kiwi, korimako, miromiro (the custodians of the forest), and pipiwharauroa (the heralder of the new year) flourished in the berry-filled trees, like the koromiko, kohia, hinau, piripiri, mamaku, and rewarewa at the side of the eel- and koura-filled creeks. Fish, such as the piharau, kokopu, tunaheke, patiki, and shellfish, were abundant in the waters and on the reefs at the mouth of the river.

During the time of internal warfare, the valley through which the river runs was a trap for the unwary. The many re-entrants and secondary valleys provided natural hiding and attacking areas and, if necessary, places of refuge.

To the people of Ngāti Ruanui, all the rivers and their respective valleys are of the utmost importance because of their physical, spiritual, and social significance in the past, present, and future.

### Purposes of statutory acknowledgement

Under section 89, and without limiting the rest of this schedule, the only purposes of this statutory acknowledgement are—

- to require consent authorities, the New Zealand Historic Places Trust, or the Environment Court to have regard to this statutory acknowledgement in relation to the Tāngāhoe River, as provided for in sections 90 to 92; and
- (b) to require consent authorities to forward summaries of resource consent applications to the governance entity, as provided for in section 94; and
- (c) to enable the governance entity and any member of Ngāti Ruanui to cite this statutory acknowledgement as evidence of the association of Ngāti Ruanui with the Tāngāhoe River as provided for in section 95; and
- (d) to provide a statement by Ngāti Ruanui of the association of Ngāti Ruanui with the Tāngāhoe River for inclusion in a deed of recognition.

#### Limitations on effect of statutory acknowledgement

- (1) Except as expressly provided in sections 89 to 92 and 95,—
  - (a) this statutory acknowledgement does not affect, and is not to be taken into account by, any person exercising a power or performing a function or duty under any statute, regulation, or bylaw; and
  - (b) no person, in considering a matter or making a decision or recommendation under any statute, regulation, or bylaw, may give greater or lesser weight to the association of Ngāti Ruanui with the Tāngāhoe River described in this statutory acknowledgement than that person would give under the relevant statute, regulation, or bylaw if this statutory acknowledgement did not exist in respect of the Tāngāhoe River.

- (2) Except as expressly provided in subpart 5 of Part 5, this statutory acknowledgement does not affect the lawful rights or interests of a person who is not a party to the deed of settlement.
- (3) Except as expressly provided in subpart 5 of Part 5, this statutory acknowledgement does not have the effect of granting, creating, or providing evidence of an estate or interest in, or any rights relating to, the Tāngāhoe River.
- (4) Clause (1)(b) does not limit clause (1)(a).

### No limitation on the Crown

This statutory acknowledgement does not preclude the Crown from providing a statutory acknowledgement to a person other than Ngāti Ruanui in respect of the Tāngāhoe River.

### Statutory acknowledgement for Whenuakura River

#### Statutory area

The area to which this statutory acknowledgement applies is the area known as the Whenuakura River, as shown on the map below.

### Preamble

Under section 88, the Crown acknowledges the statement by Ngāti Ruanui of the cultural, spiritual, historical, and traditional association of Ngāti Ruanui with the Whenuakura River as set out below.

### Cultural, spiritual, historical, and traditional association of Ngāti Ruanui with the Whenuakura River

The name of this river originated during the time of Turi Arikinui, Kaihautu of the Waka Tipua Aotea, and his wife Rongorongo Tapairu. They lived with their families between the two rivers, Pātea nui a Turi and Whenuakura. Turi was the Ariki (Rangatira of highest rank) of the Aotea Waka.

Whenuakura: the land belonging to the people of high rank

Like the Tāngāhoe River, this river provided the people of the Aotea Waka, and later the people of Ngāti Hine and Ngāti Tupito, with all the resources of life they required to survive.

The valley through which the river flowed provided multiple bird life, animals, clothing, building, gardening, and warfare implements, as well as places where social activities,

fishing, and waka racing could take place. Sporting activities took place within and outside the surrounding forests. There were also places that Tohunga, Rangatira, and other whanau/hapu/iwi representatives used for burial, washing, baptising, and special activities. It was a place where people would go to find peace within themselves.

This river, like the others within the rohe, will always be an integral part of the social, spiritual, and physical lifestyle of the Ngāti Ruanui people.

#### Purposes of statutory acknowledgement

Under section 89, and without limiting the rest of this schedule, the only purposes of this statutory acknowledgement are—

- to require consent authorities, the New Zealand Historic Places Trust, or the Environment Court to have regard to this statutory acknowledgement in relation to the Whenuakura River, as provided for in sections 90 to 92; and
- (b) to require consent authorities to forward summaries of resource consent applications to the governance entity, as provided for in section 94; and
- (c) to enable the governance entity and any member of Ngāti Ruanui to cite this statutory acknowledgement as evidence of the association of Ngāti Ruanui with the Whenuakura River as provided for in section 95; and
- (d) to provide a statement by Ngāti Ruanui of the association of Ngāti Ruanui with the Whenuakura River for inclusion in a deed of recognition.

### Limitations on effect of statutory acknowledgement

- (1) Except as expressly provided in sections 89 to 92 and 95,—
  - (a) this statutory acknowledgement does not affect, and is not to be taken into account by, any person exercising a power or performing a function or duty under any statute, regulation, or bylaw; and
  - (b) no person, in considering a matter or making a decision or recommendation under any statute, regulation, or bylaw, may give greater or lesser weight to the association of Ngāti Ruanui with the Whenuakura River described in this statutory acknowledgement than that person would give under the relevant statute, regulation, or bylaw if this statutory acknowledgement did not exist in respect of the Whenuakura River.

- (2) Except as expressly provided in subpart 5 of Part 5, this statutory acknowledgement does not affect the lawful rights or interests of a person who is not a party to the deed of settlement.
- (3) Except as expressly provided in subpart 5 of Part 5, this statutory acknowledgement does not have the effect of granting, creating, or providing evidence of an estate or interest in, or any rights relating to, the Whenuakura River.
- (4) Clause (1)(b) does not limit clause (1)(a).

#### No limitation on the Crown

This statutory acknowledgement does not preclude the Crown from providing a statutory acknowledgement to a person other than Ngāti Ruanui or the governance entity in respect of the Whenuakura River.

### Statutory acknowledgement for Pātea River

#### Statutory area

The area to which this statutory acknowledgement applies is the area known as the Pātea River (excluding Lake Rotorangi), as shown on Figure 1.

#### Preamble

Under section 88, the Crown acknowledges the statement by Ngāti Ruanui of the cultural, spiritual, historical, and traditional association of Ngāti Ruanui with the Pātea River as set out below.

### Cultural, spiritual, historical, and traditional association of Ngāti Ruanui with the Pātea River

The full name of this river is Pātea nui a Turi. It was named by Turi on his arrival overland after leaving the Aotea Waka at Kawhia. The name Pātea was given by Turi Ariki when, upon seeing nga kaitiaki (the guardians) left by Kupe as guides for him and his family, he exclaimed ``Ka Pātea tatou'' - we have arrived at Pātea.

Since that arrival, the river has played an important part in the lifestyles of the Aotea people. The riverbanks have provided the soil for the gardens of Rongorongo Tapairu called Hekeheke I papa, the karaka grove called Papawhero, and the spring of life of Turi and Rongorongo called Parara-ki-te-Uru.

The source of the Pātea River is on the mountain Rua Taranaki and is called Whakapou Karakia. Whakapou Karakia can be found upon the mountain Rua Taranaki within the rohe of Ngāti Ruanui.

Upon the arrival of the Aotea people to South Taranaki from Kawhia, Turi Ariki at Te Pou a Turi laid claim to the surrounding territory and the river, which until then has been known as "Te Awa o Taikehu", as belonging to him and his descendants. Upon completing the respective rituals to protect the newly gained lands from unwanted entities, he then proceeded to spiritually purify the rest of the area.

The newly claimed river, because of its spiritual and life-giving resources, was then traversed and spiritual Kaitiaki sown in every location that was to become significant to the people of the Aotea Waka along the total length of the river. These purifying rituals continued to the source of the river on the mountain. It was at this locality upon the mountain that the final Karakia of protection was performed to unite all the Kaitiaki as one in the protection of the waters and resources pertaining to the river, hence—

whaka:	to do
pou:	pillar of strength
karakia:	invocation

### Purposes of statutory acknowledgement

Under section 89, and without limiting the rest of this schedule, the only purposes of this statutory acknowledgement are—

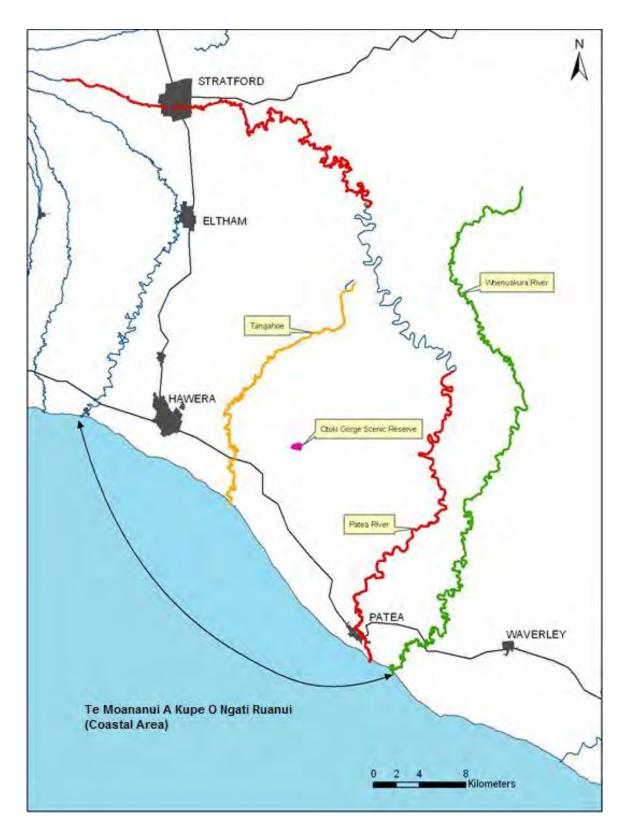
- to require consent authorities, the New Zealand Historic Places Trust, or the Environment Court, to have regard to this statutory acknowledgement in relation to the Pātea River, as provided for in sections 90 to 92; and
- (b) to require consent authorities to forward summaries of resource consent applications to the governance entity, as provided for in section 94; and
- (c) to enable the governance entity and any member of Ngāti Ruanui to cite this statutory acknowledgement as evidence of the association of Ngāti Ruanui with the Pātea River, as provided for in section 95; and
- (d) to provide a statement by Ngāti Ruanui of the association of Ngāti Ruanui with the Pātea River for inclusion in a deed of recognition.

### Limitations on effect of statutory acknowledgement

- (1) Except as expressly provided in sections 89 to 92 and 95,—
  - this statutory acknowledgement does not affect, and is not to be taken into account by, any person exercising a power or performing a function or duty under any statute, regulation, or bylaw; and
  - (b) No person, in considering a matter or making a decision or recommendation under any statute, regulation, or bylaw, may give greater or lesser weight to the association of Ngāti Ruanui with the Pātea River described in this statutory acknowledgement than that person would give under the relevant statute, regulation, or bylaw if this statutory acknowledgement did not exist in respect of the Pātea River.
- (2) Except as expressly provided in subpart 5 of Part 5, this statutory acknowledgement does not affect the lawful rights or interests of a person who is not a party to the deed of settlement.
- Except as expressly provided in subpart 5 of Part 5, this statutory acknowledgement does not have the effect of granting, creating, or providing evidence of an estate or interest in, or any rights relating to, the Pātea River.
- (4) Clause (1)(b) does not limit clause (1)(a).

#### No limitation on the Crown

This statutory acknowledgement does not preclude the Crown from providing a statutory acknowledgement to a person other than Ngāti Ruanui in respect of the Pātea River.



Location of statutory acknowledgements for Ngāti Ruanui

# Appendix 2B: Ngāti Tama statutory acknowledgements

### Attachment to the Coastal Plan for Taranaki

In accordance with Section 58 of the Ngāti Tama Claims Settlement Act 2003, information recording statutory acknowledgements is hereby attached to the Coastal Plan for Taranaki. The information includes relevant provisions of Subpart 4 of Part 5 of the Ngāti Tama Claims Settlement Act 2003 in full, the description of the statutory area and the statement of association as recorded in the statutory acknowledgements.

### Statutory acknowledgements

The statutory acknowledgements are:

- Statutory Acknowledgement for part of Mimi-Pukearuhe coast marginal strip (Schedule 3 Ngāti Tama Claims Settlement Act 2003)
- Statutory Acknowledgement for part of Mount Messenger conservation area in Ngāti Tama area of interest (Schedule 4 Ngāti Tama Claims Settlement Act 2003)
- Statutory Acknowledgement for Moki conservation area (Schedule 5 Ngāti Tama Claims Settlement Act 2003)
- Statutory Acknowledgement for Tongaporutu conservation area (Schedule 6
   Ngāti Tama Claims Settlement Act 2003)
- Statutory Acknowledgement for Möhakatino swamp conservation area (Schedule
   7 Ngāti Tama Claims Settlement Act 2003)
- Statutory Acknowledgement for Pou Tehia historic reserve (Schedule 8 Ngāti Tama Claims Settlement Act 2003)
- Statutory Acknowledgement for Möhakatino River (Schedule 9 Ngāti Tama Claims Settlement Act 2003)
- Statutory Acknowledgement for Tongaporutu River (Schedule 10 Ngāti Tama Claims Settlement Act 2003)

- Statutory Acknowledgement for Mōhakatino River (No 1) marginal strip (Schedule 11 Ngāti Tama Claims Settlement Act 2003)
- Statutory Acknowledgement for Möhakatino River (No 2) marginal strip (Schedule 12 Ngāti Tama Claims Settlement Act 2003)
- Statutory Acknowledgement for coastal marine area adjoining the Ngāti Tama area of interest (Schedule 14 Ngāti Tama Claims Settlement Act 2003).

The locations of the above areas are shown in the map below below.

# Statutory acknowledgement for part of Mimi-Pukearuhe coast margin strip

### Statutory area

The area to which this statutory acknowledgement applies is the area referred to in the deed of settlement as part of the Mimi-Pukearuhe coast marginal strip, the general location of which is indicated on the map below.

### Preamble

Under section 53, the Crown acknowledges the statement by Ngāti Tama of the cultural, spiritual, historical, and traditional association of Ngāti Tama with part of Mimi-Pukearuhe coast marginal strip as set out below.

# Cultural, spiritual, historical, and traditional association of Ngāti Tama with part of Mimi—Pukearuhe coast marginal strip

This is an area of high historic importance to Ngāti Tama and contains some significant pa sites, including Titoki, Whakarewa, Otumatua, and Pukearuhe.

The Papatiki stream is located in the area. It is tapu to Ngāti Tama because of the way in which it was used by northern invaders after a battle in pre-Pakeha times.

There remain important kaitiaki links to the patiki (flounder/sole) and tamure (snapper) breeding grounds, as well as other fish resources.

A very important feature of the area is the presence of high papa rock cliffs. A unique fishing method was developed by Ngāti Tama, using the ledges hewn out by nature at the

bottom of these cliffs. Mako (shark), tamure, and arara (trevalli) were caught off these ledges in abundance.

Koura (freshwater crayfish), kutae (mussels), kina (sea eggs), paua, and other resources also contributed to a reliable and plentiful supply of fish in season from the area. Ngāti Tama developed a number of different ways of preserving these supplies for later consumption, using every part of the fish. This tradition has survived and continues to be used by Ngāti Tama as a form of aroha koha (reciprocal contribution) at special hui.

Where the cliffs incline to sea level, there are a number of tauranga waka (canoe berths) formerly used for fishing canoes. These have special significance to Ngāti Tama in their identification with the area as physical symbols of an historical association with it.

### Purposes of statutory acknowledgement

Under section 54, and without limiting the rest of this schedule, the only purposes of this statutory acknowledgement are—

- to require consent authorities, the Environment Court, or the Historic Places Trust, as the case may be, to have regard to this statutory acknowledgement in relation to part of the Mimi-Pukearuhe coast marginal strip, as provided for in sections 55 to 57; and
- (b) to require consent authorities to forward summaries of resource consent applications to the governance entity, as provided for in section 59; and
- (c) to enable the governance entity and members of Ngāti Tama to cite this statutory acknowledgement as evidence of the association of Ngāti Tama with part of the Mimi-Pukearuhe coast marginal strip, as provided for in section 60; and
- (d) to provide a statement by Ngāti Tama of the association of Ngāti Tama with the Mimi-Pukearuhe coast marginal strip for inclusion in a deed of recognition.

### Limitations on effect of statutory acknowledgement

- 1. Except as expressly provided in subpart 4 of Part 5,—
  - (a) this statutory acknowledgement does not-
    - affect, and must not be taken into account by, a person exercising a power or performing a function or duty under a statute, regulation, or bylaw:

- (ii) affect the lawful rights or interests of a person who is not a party to the deed of settlement:
- (iii) have the effect of granting, creating, or giving evidence of an estate or interest in, or rights relating to, part of the Mini-Pukearuhe coast marginal strip; and
- (b) no person, in considering a matter or making a decision or recommendation under a statute, regulation, or bylaw, may give greater or lesser weight to the association of Ngāti Tama with the part of the Mimi-Pukearuhe coast marginal strip described in this statutory acknowledgement than that person would give under the relevant statute, regulation, or bylaw if this statutory acknowledgement did not exist in respect of that part of the Mimi-Pukearuhe coast marginal strip.
- 2. Clause 1(b) does not limit clause 1(a).

### No limitation on the Crown

This statutory acknowledgement does not preclude the Crown from providing a statutory acknowledgement to a person other than Ngāti Tama or the governance entity in respect of part of the Mimi-Pukearuhe coast marginal strip.

# Statutory acknowledgement for part of Mount Messenger conservation area in Ngāti Tama area of interest

#### Statutory area

The area to which this statutory acknowledgement applies is the area referred to in the deed of settlement as the part of the Mount Messenger conservation area in the Ngāti Tama area of interest, the general location of which is indicated on Figure 2.

#### Preamble

Under section 53, the Crown acknowledges the statement by Ngāti Tama of the cultural, spiritual, historical, and traditional association of Ngāti Tama with the part of the Mount Messenger conservation area in the Ngāti Tama area of interest, as set out below.

**Cultural, spiritual, historical, and traditional association of Ngāti Tama with the part of the Mount Messenger conservation area in the Ngāti Tama area of interest** This is an important area containing Ngāti Tama pa sites and mahinga kai sources of birds and fish. The once great Katikatiaka Pa was located here, inhabited by the descendants of Uerata, who were among the fighting elite of Ngāti Tama. It was an important vantage point, built in 2 divisions, and extending to the seaward clifftops. Tihi Manuka, a refuge pa, also situated in the area, was directly connected to an important inland track.

Kiwi, kahurangi, kereru, eels, inanga, and the paua slug were traditional resources found here. Papa clay types found here were used for dyeing muka. A range of temperate zone flora was also available to Ngāti Tama from this area, including beech, rata, rimu, and a variety of ferns. Important mahinga kai streams include Te Horo, Ruataniwha, Waipingao, and Waikaramarama.

### Purposes of statutory acknowledgement

Under section 54, and without limiting the rest of this schedule, the only purposes of this statutory acknowledgement are—

- (a) to require consent authorities, the Environment Court, or the Historic Places Trust, as the case may be, to have regard to this statutory acknowledgement in relation to the part of the Mount Messenger conservation area in the Ngāti Tama area of interest, as provided for in sections 55 to 57; and
- (b) to require consent authorities to forward summaries of resource consent applications to the governance entity, as provided for in section 59; and
- (c) to enable the governance entity and members of Ngāti Tama to cite this statutory acknowledgement as evidence of the association of Ngāti Tama with the part of the Mount Messenger conservation area in the Ngāti Tama area of interest, as provided for in section 60; and
- (d) to provide a statement by Ngāti Tama of the association of Ngāti Tama with the part of the Mount Messenger conservation area in the Ngāti Tama area of interest for inclusion in a deed of recognition.

#### Limitations on effect of statutory acknowledgement

- 1. Except as expressly provided in subpart 4 of Part 5,—
  - (a) this statutory acknowledgement does not—
    - affect, and must not be taken into account by, a person exercising a power or performing a function or duty under a statute, regulation, or bylaw:

- (ii) affect the lawful rights or interests of a person who is not a party to the deed of settlement:
- (iii) have the effect of granting, creating, or giving evidence of an estate or interest in, or rights relating to, the part of the Mount Messenger conservation area in the Ngāti Tama area of interest; and
- (b) no person, in considering a matter or making a decision or recommendation under a statute, regulation, or bylaw, may give greater or lesser weight to the association of Ngāti Tama with the part of the Mount Messenger conservation area in the Ngāti Tama area of interest described in this statutory acknowledgement than that person would give under the relevant statute, regulation, or bylaw if this statutory acknowledgement did not exist in respect of the part of the Mount Messenger conservation area in the Ngāti Tama area of interest.
- 2. Clause 1(b) does not limit clause 1(a).

### No limitation on the Crown

This statutory acknowledgement does not preclude the Crown from providing a statutory acknowledgement to a person other than Ngāti Tama or the governance entity in respect of the part of the Mount Messenger conservation area in the Ngāti Tama area of interest.

### Statutory acknowledgement for Moki conservation area

### Statutory area

The area to which this statutory acknowledgement applies is the area referred to in the deed of settlement as the Moki conservation area, the general location of which is indicated on the map below.

#### Preamble

Under section 53, the Crown acknowledges the statement by Ngāti Tama of the cultural, spiritual, historical, and traditional association of Ngāti Tama with the Moki conservation area, as set out below.

### Cultural, spiritual, historical, and traditional association of Ngāti Tama with the Moki conservation area

This area is important to Ngāti Tama for the inland walking track that Ngāti Tama used to travel overland to Wanganui and an alternative route from the coast to neighbouring iwi. This area also contains a pa site, the Tihi Manuka pa, of importance to Ngāti Tama.

### Purposes of statutory acknowledgement

Under section 54, and without limiting the rest of this schedule, the only purposes of this statutory acknowledgement are—

- to require consent authorities, the Environment Court, and the Historic Places Trust, as the case may be, to have regard to this statutory acknowledgement in relation to the Moki conservation area, as provided for in sections 55 to 57; and
- (b) to require consent authorities to forward summaries of resource consent applications to the governance entity, as provided for in section 59; and
- (c) to enable the governance entity and members of Ngāti Tama to cite this statutory acknowledgement as evidence of the association of Ngāti Tama with the Moki conservation area, as provided for in section 60; and
- (d) to provide a statement by Ngāti Tama of the association of Ngāti Tama with the Moki conservation area for inclusion in a deed of recognition.

### Limitations on effect of statutory acknowledgement

- 1. Except as expressly provided in subpart 4 of Part 5,—
  - (a) this statutory acknowledgement does not—
    - affect, and must not be taken into account by, a person exercising a power or performing a function or duty under a statute, regulation, or bylaw:
    - (ii) affect the lawful rights or interests of a person who is not a party to the deed of settlement:
    - (iii) have the effect of granting, creating, or giving evidence of an estate or interest in, or rights relating to, the Moki conservation area; and
  - (b) no person, in considering a matter or making a decision or recommendation under a statute, regulation, or bylaw, may give greater

or lesser weight to the association of Ngāti Tama with the Moki conservation area described in this statutory acknowledgement than that person would give under the relevant statute, regulation, or bylaw, if this statutory acknowledgement did not exist in respect of the Moki conservation area.

2. Clause 1(b) does not limit clause 1(a).

### No limitation on the Crown

This statutory acknowledgement does not preclude the Crown from providing a statutory acknowledgement to a person other than Ngāti Tama or the governance entity in respect of the Moki conservation area.

### Statutory acknowledgement for Tongaporutu conservation area

### Statutory area

The area to which this statutory acknowledgement applies is the area referred to in the deed of settlement as the Tongaporutu conservation area, the general location of which is indicated on SO 14708.

### Preamble

Under section 53, the Crown acknowledges the statement by Ngāti Tama of the cultural, spiritual, historical, and traditional association of Ngāti Tama with the Tongaporutu conservation area, as set out below.

# Cultural, spiritual, historical, and traditional association of Ngāti Tama with the Tongaporutu conservation area

Te Umukaha Pa was another important defence link in this area in the chain of Ngāti Tama fighting pa along the coast. Close by, on the opposite bank, stood the mighty Pukeariki, which served as a refuge for the local people in times of war. Pukeariki was also an important beacon point in the coastal network. Beacon fires were lit at strategic points along the coast to carry prearranged messages between settlements.

### Purposes of statutory acknowledgement

- (a) to require consent authorities, the Environment Court, or the Historic Places Trust, as the case may be, to have regard to this statutory acknowledgement in relation to the Tongaporutu conservation area, as provided for in sections 55 to 57; and
- (b) to require consent authorities to forward summaries of resource consent applications to the governance entity, as provided for in section 59; and
- to enable the governance entity and members of Ngāti Tama to cite this statutory acknowledgement as evidence of the association of Ngāti Tama with the Tongaporutu conservation area, as provided for in section 60; and
- (d) to provide a statement by Ngāti Tama of the association of Ngāti Tama with the Tongaporutu conservation area, for inclusion in a deed of recognition.

### Limitations on effect of statutory acknowledgement

- 1. Except as expressly provided in subpart 4 of Part 5,—
  - (a) this statutory acknowledgement does not—
    - affect, and must not be taken into account by, a person exercising a power or performing a function or duty under a statute, regulation, or bylaw:
    - (ii) affect the lawful rights or interests of a person who is not a party to the deed of settlement:
    - (iii) have the effect of granting, creating, or giving evidence of an estate or interest in, or rights relating to, the Tongaporutu conservation area; and
  - (b) no person, in considering a matter or making a decision or recommendation under a statute, regulation, or bylaw, may give greater or lesser weight to the association of Ngāti Tama with the Tongaporutu conservation area described in this statutory acknowledgement than that person would give under the relevant statute, regulation, or bylaw, if this statutory acknowledgement did not exist in respect of the Tongaporutu conservation area.
- 2. Clause 1(b) does not limit clause 1(a).

### No limitation on the Crown

This statutory acknowledgement does not preclude the Crown from providing a statutory acknowledgement to a person other than Ngāti Tama or the governance entity in respect of the Tongaporutu conservation area.

# Statutory acknowledgement for Mōhakatino swamp conservation area

### Statutory area

The area to which this statutory acknowledgement applies is the area referred to in the deed of settlement as the Mōhakatino swamp conservation area, the general location of which is indicated on the map below.

### Preamble

Under section 53, the Crown acknowledges the statement by Ngāti Tama of the cultural, spiritual, historical, and traditional association of Ngāti Tama with the Mōhakatino swamp conservation area, as set out below.

# Cultural, spiritual, historical, and traditional association of Ngāti Tama with the Mōhakatino swamp conservation area

This is an area that has many significant wahi tapu. It is also valuable to Ngāti Tama due to it being an historical garden area where the cultivation of taewa (potato varieties) and kumara (sweet potato) was a specialist activity. The garden kaitiaki were the local people from Pa Hukunui and Pukekarirua. The area was also used by Ngāti Tama for access to mahinga kai and cultivation of other crops.

### Purposes of statutory acknowledgement

- to require consent authorities, the Environment Court, or the Historic Places Trust, as the case may be, to have regard to this statutory acknowledgement in relation to the Möhakatino swamp conservation area, as provided for in sections 55 to 57; and
- (b) to require consent authorities to forward summaries of resource consent applications to the governance entity, as provided for in section 59; and

- to enable the governance entity and members of Ngāti Tama to cite this statutory acknowledgement as evidence of the association of Ngāti Tama with the Möhakatino swamp conservation area, as provided for in section 60; and
- (d) to provide a statement by Ngāti Tama of the association of Ngāti Tama with the Mõhakatino swamp conservation area for inclusion in a deed of recognition.

### Limitations on effect of statutory acknowledgement

- 1. Except as expressly provided in subpart 4 of Part 5,—
  - (a) this statutory acknowledgement does not—
    - affect, and must not be taken into account by, a person exercising a power or performing a function or duty under a statute, regulation, or bylaw:
    - (ii) affect the lawful rights or interests of a person who is not a party to the deed of settlement:
    - (iii) affect the lawful rights or interests of a person who is not a party to the deed of settlement:
  - (b) no person, in considering a matter or making a decision or recommendation under a statute, regulation, or bylaw, may give greater or lesser weight to the association of Ngāti Tama with the Mōhakatino swamp conservation area described in this statutory acknowledgement than that person would give under the relevant statute, regulation, or bylaw, if this statutory acknowledgement did not exist in respect of the Mōhakatino swamp conservation area.
- 2. Clause 1(b) does not limit clause 1(a).

#### No limitation on the Crown

This statutory acknowledgement does not preclude the Crown from providing a statutory acknowledgement to a person other than Ngāti Tama or the governance entity in respect of the Mōhakatino swamp conservation area.

### Statutory acknowledgement for Pou Tehia historic reserve

### Statutory area

The area to which this statutory acknowledgement applies is the area referred to in the deed of settlement as the Pou Tehia historic reserve, the general location of which is indicated on the map below.

#### Preamble

Under section 53, the Crown acknowledges the statement by Ngāti Tama of the cultural, spiritual, historical, and traditional association of Ngāti Tama with the Pou Tehia historic reserve, as set out below.

## Cultural, spiritual, historical, and traditional association of Ngāti Tama with the Pou Tehia historic reserve

Pou Tehia Pā was one of two significant Ngāti Tama fighting pa on the banks of the Tongaporutu. The other pa was the mighty Pukeariki Pā, which provided refuge for the occupants of the area in time of war, as well as being the lookout and beacon point in the Ngāti Tama network of coastal strongholds.

On the northern bank of the Tongaporutu, Umukaha Pā and Omaha Pā formed part of that defence network.

Many urupa (burial sites) are to be found on both sides of the river. These provided the last resting places for the communities and their defenders.

### Purposes of statutory acknowledgement

- to require consent authorities, the Environment Court, or the Historic Places Trust, as the case may be, to have regard to this statutory acknowledgement in relation to the Pou Tehia historic reserve, as provided for in sections 55 to 57; and
- (b) to require consent authorities to forward summaries of resource consent applications to the governance entity, as provided for in section 59; and
- (c) to enable the governance entity and members of Ngāti Tama to cite this statutory acknowledgement as evidence of the association of Ngāti Tama with the Pou Tehia historic reserve, as provided for in section 60; and

(d) to provide a statement by Ngāti Tama of the association of Ngāti Tama with the Pou Tehia historic reserve for inclusion in a deed of recognition.

### Limitations on effect of statutory acknowledgement

- 1. Except as expressly provided in subpart 4 of Part 5,—
  - (a) this statutory acknowledgement does not—
    - affect, and must not be taken into account by, a person exercising a power or performing a function or duty under a statute, regulation, or bylaw:
    - (ii) affect the lawful rights or interests of a person who is not a party to the deed of settlement:
    - (iii) have the effect of granting, creating, or giving evidence of an estate or interest in, or rights relating to, the Pou Tehia historic reserve; and
  - (b) no person, in considering a matter or making a decision or recommendation under a statute, regulation, or bylaw, may give greater or lesser weight to the association of Ngāti Tama with the Pou Tehia historic reserve described in this statutory acknowledgement than that person would give under the relevant statute, regulation, or bylaw, if this statutory acknowledgement did not exist in respect of the Pou Tehia historic reserve.
- 2. Clause 1(b) does not limit clause 1(a).

### No limitation on the Crown

This statutory acknowledgement does not preclude the Crown from providing a statutory acknowledgement to a person other than Ngāti Tama or the governance entity in respect of the Pou Tehia historic reserve.

### Statutory acknowledgement for Mohakatino River

### Statutory area

The area to which this statutory acknowledgement applies is the area referred to in the deed of settlement as the Mōhakatino River, the general location of which is indicated on the map below.

### Preamble

Under section 53, the Crown acknowledges the statement by Ngāti Tama of the cultural, spiritual, historical, and traditional association of Ngāti Tama with the Mōhakatino River, as set out below.

# Cultural, spiritual, historical, and traditional association of Ngāti Tama with the Mōhakatino River

The Mōhakatino River has great significance for Ngāti Tama, being the landing place of the Tokomaru waka and the original site of Ngāti Tama residence. Marae-Rotohia, for centuries the ancient house of learning of Tokomaru descendants, was established in this area by Rakeiora, one of the Tokomaru waka chiefs and tohunga (specialist in traditional knowledge), and faithfully guarded by Ngāti Tama during their dominion.

Te Rangihiroa wrote in loving recollection of his kuia Kapuakore's stories about the area:

"On the edge of the sand .... lapped by the sea which watched over Poutama since the beginning, stands the rock Paroa where 10 Ngāti Tama gaily fishing with their faces turned to the sea marked not the mustering 'taua' [war party] gathering on the beach behind until the rising tide waist-high upon the rock forced them to turn. I verily believe that Pakeha would have drowned themselves, but the naked and unarmed N'Tama grasping the stone sinkers of their lines unhesitatingly waded ashore and fought like war-gods so that relatives in the 'taua' in thrusting, let their spears go. The flying weapons were promptly caught in mid-air and to the valiant ten were armed and slew and slew beneath the shining sun until the enemy were put to flight."

### Purposes of statutory acknowledgement

- to require consent authorities, the Environment Court, or the Historic Places Trust, as the case may be, to have regard to this statutory acknowledgement in relation to the Möhakatino River, as provided for in sections 55 to 57; and
- (b) to require consent authorities to forward summaries of resource consent applications to the governance entity, as provided for in section 59; and
- (c) to enable the governance entity and members of Ngāti Tama to cite this statutory acknowledgement as evidence of the association of Ngāti Tama with the Mōhakatino River, as provided for in section 60; and

(d) to provide a statement by Ngāti Tama of the association of Ngāti Tama with the Mōhakatino River for inclusion in a deed of recognition.

### Limitations on effect of statutory acknowledgement

- 1. Except as expressly provided in subpart 4 of Part 5,—
  - (a) this statutory acknowledgement does not—
    - affect, and must not be taken into account by, a person exercising a power or performing a function or duty under a statute, regulation, or bylaw:
    - (ii) affect the lawful rights or interests of a person who is not a party to the deed of settlement:
    - (iii) have the effect of granting, creating, or giving evidence of an estate or interest in, or rights relating to, the M
       ö
       hakatino River; and
  - (b) no person, in considering a matter or making a decision or recommendation under a statute, regulation, or bylaw, may give greater or lesser weight to the association of Ngāti Tama with the Möhakatino River described in this statutory acknowledgement than that person would give under the relevant statute, regulation, or bylaw, if this statutory acknowledgement did not exist in respect of the Möhakatino River.
- 2. Clause 1(b) does not limit clause 1(a).

### No limitation on the Crown

This statutory acknowledgement does not preclude the Crown from providing a statutory acknowledgement to a person other than Ngāti Tama or the governance entity in respect of the Mōhakatino River.

### Statutory acknowledgement for Tongaporutu River

### Statutory area

The area to which this statutory acknowledgement applies is the area referred to in the deed of settlement as the Tongaporutu River, the general location of which is indicated on the map below.

### Preamble

Under section 53, the Crown acknowledges the statement by Ngāti Tama of the cultural, spiritual, historical, and traditional association of Ngāti Tama with the Tongaporutu River, as set out below.

## Cultural, spiritual, historical, and traditional association of Ngāti Tama with the Tongaporutu River

This area can be considered part of the heart of Poutama country, to whose fighting fame some notable Ngāti Tama warriors contributed. It was the battleground of many a hostile incursion from the north, located between Te Umukaha Pā and Omaha Pā. On the southern bank of the Tongaporutu stood Pou Tehia Pā. A little westward on the headland stood Pukeariki Pa and offshore was Te Kaeaea's island pā, Pā Tangata.

The proximity and quantity of sea and forest resources, the abundance of river and agricultural produce, the subtropical climate, and relatively protected river inlet was a paradise for the closely linked coastal population. Among the most famous of the area was Te Kaeaea, also known as Taringa Kuri, and brother of Te Puoho, their parents being Whangataki II and Hinewairoro, both of whom trace their lineage back to the Tokomaru.

### Purposes of statutory acknowledgement

Under section 54, and without limiting the rest of this schedule, the only purposes of this statutory acknowledgement are—

- to require consent authorities, the Environment Court, or the Historic Places Trust, as the case may be, to have regard to this statutory acknowledgement in relation to the Tongaporutu River, as provided for in sections 55 to 57; and
- (b) to require consent authorities to forward summaries of resource consent applications to the governance entity, as provided for in section 59; and
- (c) to enable the governance entity and members of Ngāti Tama to cite this statutory acknowledgement as evidence of the association of Ngāti Tama with the Tongaporutu River, as provided for in section 60; and
- (d) to provide a statement by Ngāti Tama of the association of Ngāti Tama with the Tongaporutu River for inclusion in a deed of settlement.

### Limitations on effect of statutory acknowledgement

- 1. Except as expressly provided in subpart 4 of Part 5,—
  - (a) this statutory acknowledgement does not—

- affect, and must not be taken into account by, a person exercising a power or performing a function or duty under a statute, regulation, or bylaw:
- (ii) affect the lawful rights or interests of a person who is not a party to the deed of settlement:
- (iii) have the effect of granting, creating, or giving evidence of an estate or interest in, or rights relating to, the Tongaporutu River; and
- (b) no person, in considering a matter or making a decision or recommendation under a statute, regulation, or bylaw, may give greater or lesser weight to the association of Ngāti Tama with the Tongaporutu River described in this statutory acknowledgement than that person would give under the relevant statute, regulation, or bylaw, if this statutory acknowledgement did not exist in respect of the Tongaporutu River.
- 2. Clause 1(b) does not limit clause 1(a).

### No limitation on the Crown

This statutory acknowledgement does not preclude the Crown from providing a statutory acknowledgement to a person other than Ngāti Tama or the governance entity in respect of the Tongaporutu River.

# Statutory acknowledgement for Mohakatino River (No 1) marginal strip

### Statutory area

The area to which this statutory acknowledgement applies is the area referred to in the deed of settlement as the Mōhakatino River (No 1) marginal strip, the general location of which is indicated on the map below.

### Preamble

Under section 53, the Crown acknowledges the statement by Ngāti Tama of the cultural, spiritual, historical, and traditional association of Ngāti Tama with the Mōhakatino River (No 1) marginal strip, as set out below.

# Cultural, spiritual, historical, and traditional association of Ngāti Tama with the Mōhakatino River (No 1) marginal strip

This area is near the site of the landing of the Tokomaru waka and the original site of Ngāti Tama residence. As a consequence, it holds significant value to Ngāti Tama.

The area was also a valuable source of mahinga kai for Ngāti Tama. Tuna (eels), inanga (whitebait), and koura (freshwater crayfish) were among the river resources found here. A diverse range of vegetation such as nikau, beech, rata, rimu, and fern varieties provided food and also building and ornamental materials. Kokako, kereru, kiwi, and kaka were significant among the fauna of the area.

### Purposes of statutory acknowledgement

Under section 54, and without limiting the rest of this schedule, the only purposes of this statutory acknowledgement are—

- to require consent authorities, the Environment Court, or the Historic Places Trust, as the case may be, to have regard to this statutory acknowledgement in relation to the Mōhakatino River (No 1) marginal strip, as provided for in sections 55 to 57; and
- (b) to require consent authorities to forward summaries of resource consent applications to the governance entity, as provided for in section 59; and
- (c) to enable the governance entity and members of Ngāti Tama to cite this statutory acknowledgement as evidence of the association of Ngāti Tama with the Mohakatino River (No 1) marginal strip, as provided for in section 60.

### Limitations on effect of statutory acknowledgement

- 1. Except as expressly provided in subpart 4 of Part 5,—
  - (a) this statutory acknowledgement does not—
    - affect, and must not be taken into account by, a person exercising a power or performing a function or duty under a statute, regulation, or bylaw:
    - (ii) affect the lawful rights or interests of a person who is not a party to the deed of settlement:
    - (iii) have the effect of granting, creating, or giving evidence of an estate or interest in, or rights relating to, the Möhakatino River (No 1) marginal strip; and

- (b) no person, in considering a matter or making a decision or recommendation under a statute, regulation, or bylaw, may give greater or lesser weight to the association of Ngāti Tama with the Mōhakatino River (No 1) marginal strip described in this statutory acknowledgement than that person would give under the relevant statute, regulation, or bylaw, if this statutory acknowledgement did not exist in respect of the Mōhakatino River (No 1) marginal strip.
- 2. Clause 1(b) does not limit clause 1(a).

### No limitation on the Crown

This statutory acknowledgement does not preclude the Crown from providing a statutory acknowledgement to a person other than Ngāti Tama or the governance entity in respect of the Mōhakatino River (No 1) marginal strip.

# Statutory acknowledgement for Mohakatino River (No 2) marginal strip

### Statutory area

The area to which this statutory acknowledgement applies is the area referred to in the deed of settlement as the Mōhakatino River (No 2) marginal strip, the general location of which is indicated on the map below.

#### Preamble

Under section 53, the Crown acknowledges the statement by Ngāti Tama of the cultural, spiritual, historical, and traditional association of Ngāti Tama with the Mōhakatino River (No 2) marginal strip, as set out below.

# Cultural, spiritual, historical, and traditional association of Ngāti Tama with the Mōhakatino River (No 2) marginal strip

This area is important to Ngāti Tama as a mahinga kai reserve. Abundant river resources such as tuna, inanga, and koura were sourced from the area. Forest resources, including the medicinally important kawakawa, were abundant. Kokako, kereru, kiwi, and kaka were key fauna of the area.

### Purposes of statutory acknowledgement

Under section 54, and without limiting the rest of this schedule, the only purposes of this statutory acknowledgement are—

- to require consent authorities, the Environment Court, or the Historic Places Trust, as the case may be, to have regard to this statutory acknowledgement in relation to the Möhakatino River (No 2) marginal strip, as provided for in sections 55 to 57; and
- (b) to require consent authorities to forward summaries of resource consent applications to the governance entity, as provided for in section 59; and
- to enable the governance entity and members of Ngāti Tama to cite this statutory acknowledgement as evidence of the association of Ngāti Tama with the Möhakatino River (No 2) marginal strip, as provided for in section 60.

### Limitations on effect of statutory acknowledgement

- 1. Except as expressly provided in subpart 4 of Part 5,—
  - (a) this statutory acknowledgement does not-
    - affect, and must not be taken into account by, a person exercising a power or performing a function or duty under a statute, regulation, or bylaw:
    - (ii) affect the lawful rights or interests of a person who is not a party to the deed of settlement:
    - (iii) have the effect of granting, creating, or giving evidence of an estate or interest in, or rights relating to, the Möhakatino River (No 2) marginal strip; and
  - (b) no person, in considering a matter or making a decision or recommendation under a statute, regulation, or bylaw, may give greater or lesser weight to the association of Ngāti Tama with the Möhakatino River (No 2) marginal strip described in this statutory acknowledgement than that person would give under the relevant statute, regulation, or bylaw, if this statutory acknowledgement did not exist in respect of the Möhakatino River (No 2) marginal strip.
- 2. Clause 1(b) does not limit clause 1(a).

### No limitation on the Crown

This statutory acknowledgement does not preclude the Crown from providing a statutory acknowledgement to a person other than Ngāti Tama or the governance entity in respect of the Mōhakatino River (No 2) marginal strip.

# Statutory acknowledgement for Mohakatino coastal marginal strip

### Statutory area

The area to which this statutory acknowledgement applies is the area referred to in the deed of settlement as the Mōhakatino coastal marginal strip, the general location of which is indicated on the map below.

### Preamble

Under section 53, the Crown acknowledges the statement by Ngāti Tama of the cultural, spiritual, historical, and traditional association of Ngāti Tama with the Mōhakatino coastal marginal strip, as set out below.

# Cultural, spiritual, historical, and traditional association of Ngāti Tama with the Mōhakatino coastal marginal strip

Along this beach between the Mōhakatino and Mokau Rivers, Ngāti Tama engaged in numerous battles with northern iwi. One of these battles was "Nga-tai-pari-rua" in 1815, which, as its name indicates, was fought during 2 high tides.

Because of such battles and the communities in the area, there are a number of urupa (burial sites) of significance to Ngāti Tama in the vicinity.

The mataitai resources along this beach are of great value to the tribes associated with them and were often a cause for dispute.

### Purposes of statutory acknowledgement

Under section 54, and without limiting the rest of this schedule, the only purposes of this statutory acknowledgement are—

- to require consent authorities, the Environment Court, or the Historic Places Trust, as the case may be, to have regard to this statutory acknowledgement in relation to the Möhakatino coastal marginal strip as provided for in sections 55 to 57; and
- (b) to require consent authorities to forward summaries of resource consent applications to the governance entity, as provided for in section 59; and
- (c) to enable the governance entity and members of Ngāti Tama to cite this statutory acknowledgement as evidence of the association of Ngāti Tama with the Möhakatino coastal marginal strip, as provided for in section 60.

### Limitations on effect of statutory acknowledgement

- 1. Except as expressly provided in subpart 4 of Part 5,—
  - (a) this statutory acknowledgement does not-
    - affect, and must not be taken into account by, a person exercising a power or performing a function or duty under a statute, regulation, or bylaw:
    - (ii) affect the lawful rights or interests of a person who is not a party to the deed of settlement:
    - (iii) have the effect of granting, creating, or giving evidence of an estate or interest in, or rights relating to, the Mōhakatino coastal marginal strip; and
  - (b) no person, in considering a matter or making a decision or recommendation under a statute, regulation, or bylaw, may give greater or lesser weight to the association of Ngāti Tama with the Möhakatino coastal marginal strip described in this statutory acknowledgement than that person would give under the relevant statute, regulation, or bylaw if this statutory acknowledgement did not exist in respect of the Möhakatino coastal marginal strip.
- 2. Clause 1(b) does not limit clause 1(a).

### No limitation on the Crown

This statutory acknowledgement does not preclude the Crown from providing a statutory acknowledgement to a person other than Ngāti Tama or the governance entity in respect of the Mōhakatino coastal marginal strip.

### Statutory acknowledgement for coastal marine area adjoining the Ngāti Tama area of interest

### Statutory area

The area to which this statutory acknowledgement applies is the area referred to in the deed of settlement as the coastal marine area adjoining the Ngāti Tama area of interest, the general location of which is indicated on the map below.

### Preamble

Under section 53, the Crown acknowledges the statement by Ngāti Tama of the cultural, spiritual, historical, and traditional association of Ngāti Tama with the coastal marine area adjoining the Ngāti Tama area of interest, as set out below.

### Cultural, spiritual, historical, and traditional association of Ngāti Tama with the coastal marine area adjoining the Ngāti Tama area of interest

Te Rangihiroa (Sir Peter Buck) wrote of Ngāti Tama's renown throughout the country for their fighting prowess. He recorded the words of an unnamed old man:

" "[O]ther tribes fought for fat lands, for birds and rat preserves, an aruhe rahui [fernroot reserve] but Ngāti Tama fought for the sake of fighting, with a parcel of wet land as take [cause]"."

### Purposes of statutory acknowledgement

Under section 54, and without limiting the rest of this schedule, the only purposes of this statutory acknowledgement are—

- (a) to require consent authorities, the Environment Court, or the Historic Places Trust, as the case may be, to have regard to this statutory acknowledgement in relation to the coastal marine area adjoining the Ngāti Tama area of interest, as provided for in sections 55 to 57; and
- (b) to require consent authorities to forward summaries of resource consent applications to the governance entity as provided for in section 59; and
- (c) to enable the governance entity and members of Ngāti Tama to cite this statutory acknowledgement as evidence of the association of Ngāti Tama with the coastal marine area adjoining the Ngāti Tama area of interest, as provided for in section 60.

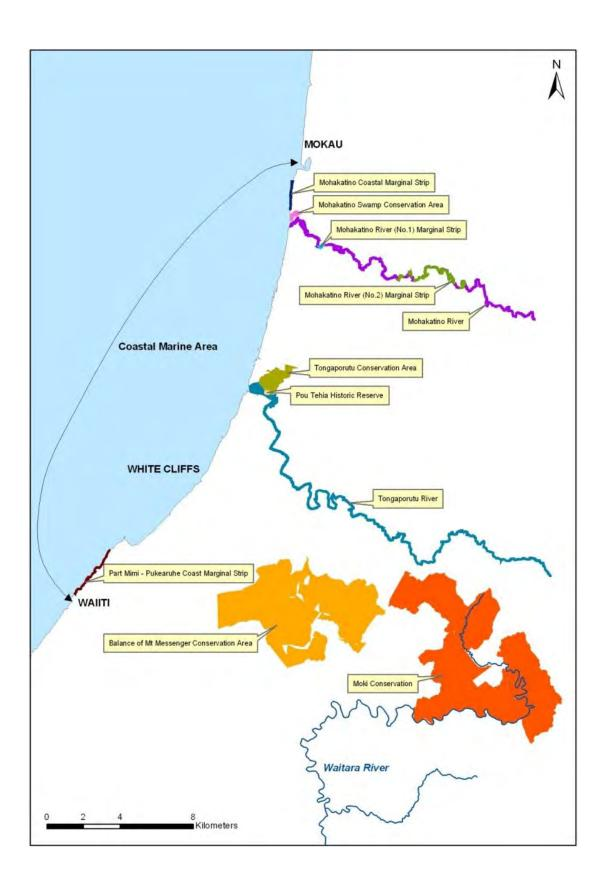
### Limitations on effect of statutory acknowledgement

- 1. Except as expressly provided in subpart 4 of Part 5,—
  - (a) this statutory acknowledgement does not—
    - affect, and must not be taken into account by, a person exercising a power or performing a function or duty under a statute, regulation, or bylaw:

- (ii) affect the lawful rights or interests of a person who is not a party to the deed of settlement:
- have the effect of granting, creating, or giving evidence of an estate or interest in, or rights relating to, the coastal marine area adjoining the Ngāti Tama area of interest; and
- (b) no person, in considering a matter or making a decision or recommendation under a statute, regulation, or bylaw, may give greater or lesser weight to the association of Ngāti Tama with the coastal marine area adjoining the Ngāti Tama area of interest described in this statutory acknowledgement than that person would give under the relevant statute, regulation, or bylaw, if this statutory acknowledgement did not exist in respect of the coastal marine area adjoining the Ngāti Tama area of interest.
- 2. Clause 1(b) does not limit clause 1(a).

### No limitation on the Crown

This statutory acknowledgement does not preclude the Crown from providing a statutory acknowledgement to a person other than Ngāti Tama or the governance entity in respect of the coastal marine area adjoining the Ngāti Tama area of interest.



Appendix 2 – Statutory acknowledgements

Location of statutory acknowledgements for Ngati Tama

# Appendix 2C: Ngaa Rauru Kiitahi statutory acknowledgements

### Attachment to the Coastal Plan for Taranaki

In accordance with Section 45 of the Ngaa Rauru Kiitahi Claims Settlement Act 2005, information recording statutory acknowledgements is hereby attached to the Coastal Plan for Taranaki. The information includes relevant provisions of Subpart 3 of Part 4 of the Ngaa Rauru Kiitahi Claims Settlement Act 2005, in full, the description of the statutory area and the statement of association as recorded in the statutory acknowledgements.

### Statutory acknowledgements

The statutory acknowledgements are:

- Statutory Acknowledgement for Nukumaru Recreation Reserve (Schedule 4 Ngaa Rauru Kiitahi Claims Settlement Act 2005)
- Statutory Acknowledgement for Coastal Marine Area adjoining Ngaa Rauru Kiitahi area of interest (Schedule 5 Ngaa Rauru Kiitahi Claims Settlement Act 2005)
- Statutory Acknowledgement for Hawkens Lagoon Conservation Area (Schedule 6 Ngaa Rauru Kiitahi Claims Settlement Act 2005)
- Statutory Acknowledgement for Lake Beds Conservation Area (Schedule 7 Ngaa Rauru Kiitahi Claims Settlement Act 2005)
- Statutory Acknowledgement for the Pātea River (Schedule 9 Ngaa Rauru Kiitahi Claims Settlement Act 2005)
- Statutory Acknowledgement for Whenuakura River (Schedule 10 Ngaa Rauru Kiitahi Claims Settlement Act 2005)
- Statutory Acknowledgement for Waitotara River (Schedule 11 Ngaa Rauru Kiitahi Claims Settlement Act 2005)

The locations of the above areas are shown in the map below.

### Statutory acknowledgement for Nukumaru Recreation Reserve

### Statutory area

The area to which this statutory acknowledgement applies is the area known as Nukumaru Recreation Reserve, the general location of which is indicated on Figure 3.

### Preamble

Under section 40, the Crown acknowledges the statement by Ngaa Rauru Kiitahi of the cultural, spiritual, historical, and traditional association of Ngaa Rauru Kiitahi with the Nukumaru Recreation Reserve as set out below.

# Cultural, spiritual, historical, and traditional association of Ngaa Rauru Kiitahi with the Nukumaru Recreation Reserve

Waikaramihi is the name given to the marae tawhito that is situated within the Nukumaru Recreation Reserve, on the coast between Waiinu and Tuaropaki. Ngaa Rauru Kiitahi traditionally camped at Waikaramihi from October to March each year. The main food gathering area was between the Waitotara river mouth and Tuaropaki.

The sources of food include kakahi (fresh water mussels), sea mussels, kina, paua, papaka (crabs), karingo (seaweed), and very small octopus stranded in the small rock pools from the receding tides. While Ngāti Maika and Ngāti Ruaiti were the main hapu that used Waikaramihi, all Ngaa Rauru Kiitahi hapu traditionally gathered kai moana in accordance with the values of Ngā Raurutanga.

The Karewaonui canoe (over 100 years old) was until 1987 housed at Waikaramihi and was used by Ngaa Rauru Kiitahi (mainly Ngāti Maika and Ngāti Ruaiti) to catch stingray, shark, snapper, and hapuka about 10 miles off the coast. Karakia were used when Karewaonui was "put to sea", and an offering of the first fish caught on Karewaonui was always given to the Kaitiaki-o-te-moana.

The area is still significant to Ngaa Rauru Kiitahi as a mahinga kai source from which the physical well-being of Ngaa Rauru Kiitahi is sustained, and the spiritual well-being nourished.

### Purposes of statutory acknowledgement

- to require consent authorities, the Environment Court, or the Historic Places Trust, as the case may be, to have regard to this statutory acknowledgement in relation to the Nukumaru Recreation Reserve as provided for in sections 42 to 44; and
- (b) to require consent authorities to forward summaries of resource consent applications to the governance entity as provided for in section 46; and
- (c) to enable the governance entity and members of Ngaa Rauru Kiitahi to cite this statutory acknowledgement as evidence of the association of Ngaa Rauru Kiitahi with the Nukumaru Recreation Reserve as provided for in section 47.

### Exercise of powers, duties, and functions not affected

Under section 54 and except as expressly provided in subpart 3 of Part 4 -

- this statutory acknowledgement does not affect and is not to be taken into account by, a person exercising a power or performing a function or duty under a statute, regulation, or bylaw:
- (b) no person, in considering a matter or making a decision or recommendation under a statute, regulation, or bylaw may give greater or lesser weight to the association of Ngaa Rauru Kiitahi with the Nukumaru Recreation Reserve (as described in this statutory acknowledgement) than that person would give under the relevant statute, regulation, or bylaw if this statutory acknowledgement did not exist in respect of the Nukumaru Recreation Reserve.

Subsection (1)(b) does not affect the operation of subsection (1)(a).

### **Rights not affected**

Under section 55 and except as expressly provided in subpart 3 of Part 4 this statutory acknowledgement does not affect the lawful rights or interests of a person who is not a party to the deed of settlement.

### Limitation of rights

Under section 56 and except as expressly provided in subpart 3 of Part 4 this statutory acknowledgement does not have the effect of granting, creating, or providing evidence of an estate or interest in, or rights relating to the Nukumaru Recreation Reserve.

### Crown not precluded from granting other statutory acknowledgement

Under section 53 the Crown is not precluded from providing a statutory acknowledgement to persons other than Ngaa Rauru Kiitahi or the governance entity with respect of the Nukumaru Recreation Reserve.

### Statutory acknowledgement for Coastal Marine Area adjoining Ngaa Rauru Kiitahi area of interest

### Statutory area

The area to which this statutory acknowledgement applies is the area known as the Coastal Marine Area adjoining the Ngaa Rauru Kiitahi area of interest, the general location of which is indicated on the map below.

### Preamble

Under section 40, the Crown acknowledges the statement by Ngaa Rauru Kiitahi of the cultural, spiritual, historical, and traditional association of Ngaa Rauru Kiitahi with the Coastal Marine Area adjoining the Ngaa Rauru Kiitahi area of interest as set out below.

## Cultural, spiritual, historical, and traditional association of Ngaa Rauru Kiitahi with the Coastal Marine Area adjoining the Ngaa Rauru Kiitahi area of interest

Within this coastal area between Rangitaawhi and Wai-o-Turi Marae is "Te Kiri o Rauru", the skin of Rauru. Te Kiri o Rauru is an important life force that has contributed to the physical and spiritual well-being of Ngaa Rauru Kiitahi.

Ngaa Rauru Kiitahi used the entire coastal area from Te Awanui o Taikehu (Pātea River) to the mouth of the Whanganui River and inland for food gathering, and as a means of transport. The coastal area was a rich source of all kai moana. Ngaa Rauru Kiitahi exercised the values of Ngā Raurutanga in both harvesting and conserving kai moana.

Ngāti Hine Waiata, and Ngāti Tai hapu of the Waipipi (Waverley) area gathered food according to the values of Ngā Raurutanga and kawa along the coast from the Pātea River to Waipipi. Along the wider coastal area Rangitaawhi, Pukorokoro, Ngāti Hine, Kairakau, Ngāti Maika, and Manaia hapu of the Pātea area gathered food according to the values of Ngā Raurutanga and kawa.

Ngā Ariki, Ngāti Hou Tipua, Ngāti Pourua, Ngāti Hine Waiatarua, Ngāti Ruaiti, and Ngāti Maika gathered food according to the values of Ngā Raurutanga and kawa along the coast from Waipipi to Mowhanau and the Kai Iwi stream. Tamareheroto (Ngāti Pukeko and Ngāti Iti) exercised food gathering according to the values of Ngā Raurutanga and kawa along the coast from the Okehu stream to the mouth of the Whanganui River, including from the fishing station of Kaihau a Kupe (at the mouth of the Whanganui River). Ngā Kaainga at Kaihau a Kupe included Kaihokahoka (ki tai), Kokohuia (swampy area at Castlecliff), Te Whare Kakaho (Wordsworth St area), Pungarehu/Te Ahi Tuatini (Cobham bridge), Te Oneheke (between Karamu stream and Churton Creek),

Patupuhou, Nukuiro, and Kaierau (St Johns Hill). There are many sites of cultural, historical, and spiritual significance to Ngaa Rauru Kiitahi along the coastal area from the Pātea River to the mouth of the Whanganui River. Important kaainga are situated along this coastal area. These include

Tihoi Pa (where Te Rauparaha rested), which is situated between Rangitaawhi and the mouth of the Whenuakura River, Poopoia (Te kaainga a Aokehu), and Te Wai o Mahuku (near Te Ihonga). This coastal area includes outlets of streams and rivers that nourish and sustain Ngaa Rauru Kiitahi, such as Waipipi, Waiinu, Tapuarau Lagoon, the Ototoka Stream, the Okehu Stream, and the Kai lwi Stream. Other areas of special significance to Ngaa Rauru Kiitahi include Taipake Tuturu, Tutaramoana (he kaitiaki moana), Tuaropaki, and Waikaramihi Marae along the coast from Tuaropaki.

#### Purposes of statutory acknowledgement

Under section 41, and without limiting the rest of this schedule, the only purposes of this statutory acknowledgement are—

- to require consent authorities, the Environment Court, or the Historic Places Trust, as the case may be, to have regard to this statutory acknowledgement in relation to the Coastal Marine Area adjoining Ngaa Rauru Kiitahi area of interest as provided for in sections 42 to 44; and
- (b) to require consent authorities to forward summaries of resource consent applications to the governance entity as provided for in section 46; and
- (c) to enable the governance entity and members of Ngaa Rauru Kiitahi to cite this statutory acknowledgement as evidence of the association of Ngaa Rauru Kiitahi with the Coastal Marine Area adjoining Ngaa Rauru Kiitahi area of interest as provided for in section 47.

### Exercise of powers, duties, and functions not affected

Under section 54 and except as expressly provided in subpart 3 of Part 4 -

- (a) this statutory acknowledgement does not affect and is not to be taken into account by, a person exercising a power or performing a function or duty under a statute, regulation, or bylaw:
- (b) no person, in considering a matter or making a decision or recommendation under a statute, regulation, or bylaw may give greater or lesser weight to the association of Ngaa Rauru Kiitahi with the Coastal Marine Area adjoining Ngaa Rauru Kiitahi area of interest (as described in this statutory acknowledgement) than that person would give under the relevant statute, regulation, or bylaw if this statutory acknowledgement did not exist in respect of the Coastal Marine Area adjoining Ngaa Rauru Kiitahi area of interest.

Subsection (1)(b) does not affect the operation of subsection (1)(a).

### **Rights not affected**

Under section 55 and except as expressly provided in subpart 3 of Part 4 this statutory acknowledgement does not affect the lawful rights or interests of a person who is not a party to the deed of settlement.

### **Limitation of rights**

Under section 56 and except as expressly provided in subpart 3 of Part 4 this statutory acknowledgement does not have the effect of granting, creating, or providing evidence of an estate or interest in, or rights relating to the Coastal Marine Area adjoining Ngaa Rauru Kiitahi area of interest.

### Crown not precluded from granting other statutory acknowledgement

Under section 53 the Crown is not precluded from providing a statutory acknowledgement to persons other than Ngaa Rauru Kiitahi or the governance entity with respect of the Coastal Marine Area adjoining Ngaa Rauru Kiitahi area of interest.

### Statutory acknowledgement for Hawkens Lagoon Conservation Area

### Statutory area

The area to which this statutory acknowledgement applies is the area known as Hawkens Lagoon Conservation Area, the general location of which is indicated on the map below.

#### Preamble

Under section 40, the Crown acknowledges the statement by Ngaa Rauru Kiitahi of the cultural, spiritual, historical, and traditional association of Ngaa Rauru Kiitahi with the Hawkens Lagoon Conservation Area as set out below.

### Cultural, spiritual, historical, and traditional association of Ngā Rauru Kiitahi with the Hawkens Lagoon Conservation Area

Tapuarau is the name given to the area at the mouth of the Waitotara River within the Tapuarau Conservation Area. The main hapu of Ngaa Rauru Kiitahi that used Tapuarau included Ngāti Hine Waiatarua, Ngāti Hou Tipua, Ngā Ariki, and Ngāti Ruaiti. Ngaa Rauru Kiitahi has used Tapuarau as a seasonal campsite from where it has gathered mahinga kai in accordance with the values of Ngā Raurutanga. Tapuarau extends from the mouth of the Waitotara River to Pukeone and includes several small lagoons, including Tapuarau Lagoon, which are the source of tuna, flounder, mullet, whitebait, and inanga. During flooding, Ngaa Rauru Kiitahi was able to take tuna as it attempted to migrate from the nearby lagoons to the river mouth. The old marae named Hauriri was also situated in this area.

The area is still significant to Ngaa Rauru Kiitahi as a mahinga kai source from which the physical well-being of Ngaa Rauru Kiitahi is sustained, and the spiritual well-being is nourished.

#### Purposes of statutory acknowledgement

Under section 41, and without limiting the rest of this schedule, the only purposes of this statutory acknowledgement are—

- to require consent authorities, the Environment Court, or the Historic Places Trust, as the case may be, to have regard to this statutory acknowledgement in relation to the Hawkens Lagoon Conservation Area as provided for in sections 42 to 44; and
- (b) to require consent authorities to forward summaries of resource consent applications to the governance entity as provided for in section 46; and
- (c) to enable the governance entity and members of Ngaa Rauru Kiitahi to cite this statutory acknowledgement as evidence of the association of Ngaa Rauru Kiitahi with the Hawkens Lagoon Conservation Area as provided for in section 47.

#### Exercise of powers, duties, and functions not affected

Under section 54 and except as expressly provided in subpart 3 of Part 4 -

- (a) this statutory acknowledgement does not affect and is not to be taken into account by, a person exercising a power or performing a function or duty under a statute, regulation, or bylaw:
- (b) no person, in considering a matter or making a decision or recommendation under a statute, regulation, or bylaw may give greater or lesser weight to the association of Ngaa Rauru Kiitahi with the Hawkens Lagoon Conservation Area (as described in this statutory acknowledgement) than that person would give under the relevant statute, regulation, or bylaw if this statutory acknowledgement did not exist in respect of the Hawkens Lagoon Conservation Area.

Subsection (1)(b) does not affect the operation of subsection (1)(a).

#### **Rights not affected**

Under section 55 and except as expressly provided in subpart 3 of Part 4 this statutory acknowledgement does not affect the lawful rights or interests of a person who is not a party to the deed of settlement.

### Limitation of rights

Under section 56 and except as expressly provided in subpart 3 of Part 4 this statutory acknowledgement does not have the effect of granting, creating, or providing evidence of an estate or interest in, or rights relating to the Hawkens Lagoon Conservation Area.

#### Crown not precluded from granting other statutory acknowledgement

Under section 53 the Crown is not precluded from providing a statutory acknowledgement to persons other than Ngaa Rauru Kiitahi or the governance entity with respect of the Hawkens Lagoon Conservation Area.

### Statutory acknowledgement for Lake Beds Conservation Area

#### Statutory area

The area to which this statutory acknowledgement applies is the area known as Lake Beds Conservation Area, the general location of which is indicated on the map below.

#### Preamble

Under section 40, the Crown acknowledges the statement by Ngaa Rauru Kiitahi of the cultural, spiritual, historical, and traditional association of Ngaa Rauru Kiitahi with the Lake Beds Conservation Area as set out below.

# Cultural, spiritual, historical, and traditional association of Ngaa Rauru Kiitahi with the Lake Beds Conservation Area

The Lake Beds Conservation Area is located within the Moumahaki Lakes catchment area, and is situated inland above Kohi. These lakes and the surrounding area have great cultural significance for the Ngaa Rauru Kiitahi hapu, predominantly Ngā Ariki.

These lakes were the main food source for those hapu. Temporary kaainga and tuna weir were dotted along some of the lakes. Other food gathered from the lakes included kakahi and koura.

Special varieties of flaxes from around the lakes were used to make tuna traps and clothing.

### Purposes of statutory acknowledgement

Under section 41, and without limiting the rest of this schedule, the only purposes of this statutory acknowledgement are—

- to require consent authorities, the Environment Court, or the Historic Places Trust, as the case may be, to have regard to this statutory acknowledgement in relation to the Lake Beds Conservation Area, as provided for in sections 42 to 44; and
- (b) to require consent authorities to forward summaries of resource consent applications to the governance entity as provided for in section 46; and
- (c) to enable the governance entity and members of Ngaa Rauru Kiitahi to cite this statutory acknowledgement as evidence of the association of Ngaa Rauru Kiitahi with the Lake Beds Conservation Area, as provided for in section 47.

### Exercise of powers, duties, and functions not affected

Under section 54 and except as expressly provided in subpart 3 of Part 4 –

- this statutory acknowledgement does not affect and is not to be taken into account by, a person exercising a power or performing a function or duty under a statute, regulation, or bylaw:
- (b) no person, in considering a matter or making a decision or recommendation under a statute, regulation, or bylaw may give greater or lesser weight to the association of Ngaa Rauru Kiitahi with the Lake Beds Conservation Area, (as described in this statutory acknowledgement) than that person would give under the relevant statute, regulation, or bylaw if this statutory acknowledgement did not exist in respect of the Lake Beds Conservation Area.

Subsection (1)(b) does not affect the operation of subsection (1)(a).

### **Rights not affected**

Under section 55 and except as expressly provided in subpart 3 of Part 4 this statutory acknowledgement does not affect the lawful rights or interests of a person who is not a party to the deed of settlement.

### Limitation of rights

Under section 56 and except as expressly provided in subpart 3 of Part 4 this statutory acknowledgement does not have the effect of granting, creating, or providing evidence of an estate or interest in, or rights relating to the Lake Beds Conservation Area.

### Crown not precluded from granting other statutory acknowledgement

Under section 53 the Crown is not precluded from providing a statutory acknowledgement to persons other than Ngaa Rauru Kiitahi or the governance entity with respect of the Lake Beds Conservation Area.

### Statutory acknowledgement for Pātea River

### Statutory area

The area to which this statutory acknowledgement applies the area known as Pātea River, the general location of which is indicated and described on the map below.

### Preamble

Under section 40, the Crown acknowledges the statement by Ngaa Rauru Kiitahi of the cultural, spiritual, historical, and traditional association of Ngaa Rauru Kiitahi with the Pātea River as set out below.

# Cultural, spiritual, historical, and traditional association of Ngaa Rauru Kiitahi with the Pātea River

Ngaa Rauru Kiitahi knows the Pātea River by the name of Te Awanui o Taikehu. Te Awanui o Taikehu is the life force that has sustained all whaanau and hapu of Ngaa Rauru Kiitahi who have resided along the banks of the Pātea River, and within this area. Ngā hapu o Ngaa Rauru Kiitahi who settled along Te Awanui o Taikehu include Rangitaawhi, Pukorokoro, Ngāti Hine, Kairakau, Ngāti Maika I, and Manaia.

There are many Pā and kaainga situated along Te Awanui o Taikehu. The Mangaehu Pā is situated near, and nourished by, Te Awanui o Taikehu. Between Te Awanui o Taikehu and the Whenuakura River (Te Aarei o Rauru) are Maipu Pā and Hawaiki Pā. Along the Pātea

River are Owhio, Kaiwaka, Arakirikiri, Ngapapa-tara-iwi, Tutumahoe Pā and kaainga. Further along Te Awanui o Taikehu sits Parikarangaranga,

Rangitaawhi, and Wai-o-Turi Marae at the mouth of Te Awanui o Taikehu.

Wai-o-Turi Marae, which is situated above the south bank towards the mouth of Te Awanui o Taikehu, is the landing site of Turi (commander of the Aotea Waka) who came ashore to drink from the puni wai, hence the name of the marae, Wai-o-Turi.

Ngaa Rauru Kiitahi used the entire length of Te Awanui o Taikehu for food gathering. Sources of food included kakahi (fresh water mussels), tuna, whitebait, smelt, flounder, and sole. Te Awanui o Taikehu remains significant to Ngaa Rauru Kiitahi as a mahinga kai source from which the physical well-being of Ngaa Rauru Kiitahi is sustained, and the spiritual well-being nourished.

### Purposes of statutory acknowledgement

Under section 41, and without limiting the rest of this schedule, the only purposes of this statutory acknowledgement are—

- to require consent authorities, the Environment Court, or the Historic Places Trust, as the case may be, to have regard to this statutory acknowledgement in relation to the Pātea River, as provided for in sections 42 to 44; and
- (b) to require consent authorities to forward summaries of resource consent applications to the governance entity as provided for in section 46; and
- (c) to enable the governance entity and members of Ngaa Rauru Kiitahi to cite this statutory acknowledgement as evidence of the association of Ngaa Rauru Kiitahi with the Pātea River, as provided for in section 47.

### Exercise of powers, duties, and functions not affected

Under section 54 and except as expressly provided in subpart 3 of Part 4 -

- (a) this statutory acknowledgement does not affect and is not to be taken into account by, a person exercising a power or performing a function or duty under a statute, regulation, or bylaw:
- (b) no person, in considering a matter or making a decision or recommendation under a statute, regulation, or bylaw may give greater or lesser weight to the association of Ngaa Rauru Kiitahi with the Pātea River, (as described in this statutory acknowledgement) than that person would give under the relevant

statute, regulation, or bylaw if this statutory acknowledgement did not exist in respect of the Pātea River.

Subsection (1)(b) does not affect the operation of subsection (1)(a).

### **Rights not affected**

Under section 55 and except as expressly provided in subpart 3 of Part 4 this statutory acknowledgement does not affect the lawful rights or interests of a person who is not a party to the deed of settlement.

### Limitation of rights

Under section 56 and except as expressly provided in subpart 3 of Part 4 this statutory acknowledgement does not have the effect of granting, creating, or providing evidence of an estate or interest in, or rights relating to the Pātea River.

### Crown not precluded from granting other statutory acknowledgement

Under section 53 the Crown is not precluded from providing a statutory acknowledgement to persons other than Ngaa Rauru Kiitahi or the governance entity with respect of the Pātea River.

### Statutory acknowledgement for Whenuakura River

### Statutory area

The area to which this statutory acknowledgement applies is the area known as the Whenuakura River, the general location of which is indicated and described on the map below.

### Preamble

Under section 40, the Crown acknowledges the statement by Ngaa Rauru Kiitahi of the cultural, spiritual, historical, and traditional association of Ngaa Rauru Kiitahi with the Whenuakura River as set out below.

# Cultural, spiritual, historical, and traditional association of Ngaa Rauru Kiitahi with the Whenuakura River

The Whenuakura River is the life force that sustained all Ngaa Rauru Kiitahi whaanau and hapu that resided along and within its area, and is known by Ngaa Rauru Kiitahi as Te Aarei o Rauru. The area along the Whenuakura River is known to Ngaa Rauru Kiitahi as Paamatangi. One of the oldest known Ngaa Rauru Kiitahi boundaries was recited as "Mai

Paamatangi ki Piraunui, mai Piraunui ki Ngawaierua, mai Ngawaierua ki Paamatangi". Ngāti Hine Waiata is the main Ngaa Rauru Kiitahi hapu of Paamatangi.

The Maipu Pā is situated near the western bank of Te Aarei o Rauru. There are many urupa sites and wahi tapu situated along Te Aarei o Rauru. Whenuakura Marae is also located on the banks of Te Aarei o Rauru.

Ngaa Rauru Kiitahi hapu used the entire length of Te Aarei o Rauru for food gathering. Sources of food included tuna, whitebait, smelt, flounder, and sole.

Te Aarei o Rauru remains significant to Ngaa Rauru Kiitahi not only as a source of kai that sustains its physical well-being, but also as a life force throughout the history of Paamatangi and for the people of Ngāti Hine Waiata over the generations.

### Purposes of statutory acknowledgement

Under section 41, and without limiting the rest of this schedule, the only purposes of this statutory acknowledgement are—

- to require consent authorities, the Environment Court, or the Historic Places Trust, as the case may be, to have regard to this statutory acknowledgement in relation to the Whenuakura River, as provided for in sections 42 to 44; and
- (b) to require consent authorities to forward summaries of resource consent applications to the governance entity as provided for in section 46; and
- (c) to enable the governance entity and members of Ngaa Rauru Kiitahi to cite this statutory acknowledgement as evidence of the association of Ngaa Rauru Kiitahi with the Whenuakura River, as provided for in section 47.

#### Exercise of powers, duties, and functions not affected

Under section 54 and except as expressly provided in subpart 3 of Part 4 -

- (a) this statutory acknowledgement does not affect and is not to be taken into account by, a person exercising a power or performing a function or duty under a statute, regulation, or bylaw:
- (b) no person, in considering a matter or making a decision or recommendation under a statute, regulation, or bylaw may give greater or lesser weight to the association of Ngaa Rauru Kiitahi with the Whenuakura River, (as described in this statutory acknowledgement) than that person would give under the relevant statute, regulation, or bylaw if this statutory acknowledgement did not exist in respect of the Whenuakura River.

Subsection (1)(b) does not affect the operation of subsection (1)(a).

#### **Rights not affected**

Under section 55 and except as expressly provided in subpart 3 of Part 4 this statutory acknowledgement does not affect the lawful rights or interests of a person who is not a party to the deed of settlement.

### **Limitation of rights**

Under section 56 and except as expressly provided in subpart 3 of Part 4 this statutory acknowledgement does not have the effect of granting, creating, or providing evidence of an estate or interest in, or rights relating to the Whenuakura River.

#### Crown not precluded from granting other statutory acknowledgement

Under section 53 the Crown is not precluded from providing a statutory acknowledgement to persons other than Ngaa Rauru Kiitahi or the governance entity with respect of the Whenuakura River.

### Statutory acknowledgement for Waitōtara River

#### Statutory area

The area to which this statutory acknowledgement applies is the area known as the Waitotara River, the general location of which is indicated and described on the map below.

#### Preamble

Under section 40, the Crown acknowledges the statement by Ngaa Rauru Kiitahi of the cultural, spiritual, historical, and traditional association of Ngaa Rauru Kiitahi with the Waitotara River as set out below.

# Cultural, spiritual, historical, and traditional association of Ngaa Rauru Kiitahi with the Waitōtara River

The Waitotara River is the life force that sustains Ngaa Rauru Kiitahi. Many Ngaa Rauru Kiitahi hapu are located either along or near the Waitotara River. These include Ngā Ariki (Waipapa Marae), Ngāti Pourua (Takirau Marae), Ngāti Hine Waiatarua (Parehungahunga Marae), Te Ihupuku Marae, and Ngāti Hou Tipua (Whare Tapapa, Kaipo Marae). Ngāti Hou Tipua (Whare Tapapa, Kaipo Marae) is known by Ngaa Rauru Kiitahi as Te Pu-o-te-Wheke (head of the octopus), or the Ngaa Rauru Kiitahi headquarters.

Ngaa Rauru Kiitahi used the entire length of the Waitotara River for food gathering. Sources of food included kakahi (fresh water mussels), tuna, whitebait, smelt, flounder, and sole. Historically, NgāRauru Kiitahi also utilised the Waitotara River as a means of transport.

The Waitotara River remains significant to Ngaa Rauru Kiitahi as a symbol of a past mahinga kai source from which the physical wellbeing of Ngaa Rauru Kiitahi was sustained, and the spiritual wellbeing nourished.

### Purposes of statutory acknowledgement

Under section 41, and without limiting the rest of this schedule, the only purposes of this statutory acknowledgement are—

- to require consent authorities, the Environment Court, or the Historic Places Trust, as the case may be, to have regard to this statutory acknowledgement in relation to the Waitotara River, as provided for in sections 42 to 44; and
- (b) to require consent authorities to forward summaries of resource consent applications to the governance entity as provided for in section 46; and
- (c) to enable the governance entity and members of Ngaa Rauru Kiitahi to cite this statutory acknowledgement as evidence of the association of Ngaa Rauru Kiitahi with the Waitotara River, as provided for in section 47.

### Exercise of powers, duties, and functions not affected

Under section 54 and except as expressly provided in subpart 3 of Part 4 -

- (a) this statutory acknowledgement does not affect and is not to be taken into account by, a person exercising a power or performing a function or duty under a statute, regulation, or bylaw:
- (b) no person, in considering a matter or making a decision or recommendation under a statute, regulation, or bylaw may give greater or lesser weight to the association of Ngaa Rauru Kiitahi with the Waitotara River, (as described in this statutory acknowledgement) than that person would give under the relevant statute, regulation, or bylaw if this statutory acknowledgement did not exist in respect of the Waitotara River.

Subsection (1)(b) does not affect the operation of subsection (1)(a).

### **Rights not affected**

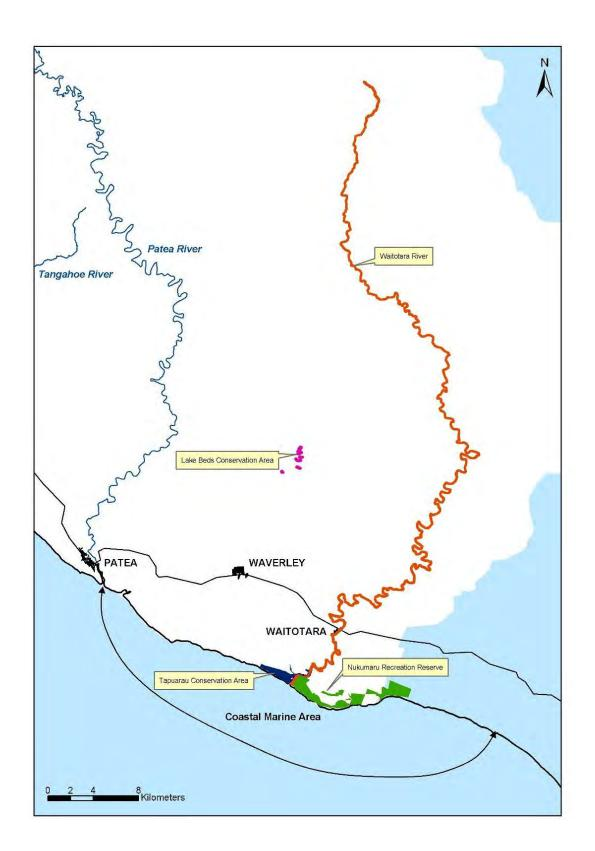
Under section 55 and except as expressly provided in subpart 3 of Part 4 this statutory acknowledgement does not affect the lawful rights or interests of a person who is not a party to the deed of settlement.

### Limitation of rights

Under section 56 and except as expressly provided in subpart 3 of Part 4 this statutory acknowledgement does not have the effect of granting, creating, or providing evidence of an estate or interest in, or rights relating to the Waitotara River.

### Crown not precluded from granting other statutory acknowledgement

Under section 53 the Crown is not precluded from providing a statutory acknowledgement to persons other than Ngaa Rauru Kiitahi or the governance entity with respect of the Waitotara River.



Location of statutory acknowledgements for Ngaa Rauru Kiitahi

# Appendix 2D: Ngāti Mutunga statutory acknowledgements

## Attachment to the Coastal Plan for Taranaki

In accordance with Section 53 of the Ngāti Mutunga Claims Settlement Act 2006, information recording statutory acknowledgements is hereby attached to the Coastal Plan for Taranaki. The information includes relevant provisions of Subpart 3 of Part 2 of the Ngāti Mutunga Claims Settlement Act 2006, in full, the description of the statutory area and the statement of association as recorded in the statutory acknowledgements.

### Statutory acknowledgements

The statutory acknowledgements are:

- Statutory Acknowledgement for Part of Mimi-Pukearuhe Coast Marginal Strip
- Statutory Acknowledgement for Waitoetoe Beach Recreation Reserve
- Statutory Acknowledgement for Mimi Scenic Reserve
- Statutory Acknowledgement for Mimi Gorge Scientific Reserve
- Statutory Acknowledgement for Mataro Scenic Reserve
- Statutory Acknowledgement for Mt Messenger Conservation Area within the area of interest
- Statutory Acknowledgement for Taramoukou Conservation Area
- Statutory Acknowledgement for Onaero River Scenic Reserve
- Statutory Acknowledgement for Onaero Coast Marginal Strip
- Statutory Acknowledgement for Onaero River Marginal Strip
- Statutory Acknowledgement for Urenui River Marginal Strip
- Statutory Acknowledgement for Coastal Marine Area adjoining the area of interest
- Statutory Acknowledgement for Tangitu Conservation Area and Miro Scenic Reserve

- Statutory Acknowledgement for Onaero River
- Statutory Acknowledgement for Urenui River
- Statutory Acknowledgement for Waitara River within the area of interest
- Statutory Acknowledgement for Mimi River within the area of interest.

The locations of the above areas are shown in the map below.

# Statutory acknowledgement for Part of Mimi-Pukearuhe Coast Marginal Strip

#### Statutory area

The area to which this statutory acknowledgement applies is the area known as Part of Mimi-Pukearuhe Coast Marginal Strip, the general location of which is indicated on the map below.

#### Preamble

Under section 48, the Crown acknowledges the statement by Ngāti Mutunga of the cultural, spiritual, historical, and traditional association of Ngāti Mutunga with Part of Mimi-Pukearuhe Coast Marginal Strip as set out below.

# Cultural, spiritual, historical, and traditional association of Ngāti Mutunga with Part of Mimi-Pukearuhe Coast Marginal Strip

The traditions of Ngāti Mutunga illustrate the cultural, historical and spiritual association of Ngāti Mutunga to the Mimi-Pukearuhe Coast Marginal Strip. For Ngāti Mutunga, traditions such as these represent the links between the world of the gods and present generations. These histories reinforce tribal identify, connection and continuity between generations and confirm the importance of the Mimi-Pukearuhe Coast Marginal Strip to Ngāti Mutunga.

This is an area of high historic importance to Ngāti Mutunga and contains some significant pā sites including Titoki, Ruataki, Pukekarito and Whakarewa. Regulation rūnanga (meetings) were held in this area at Wai-iti.

Pukekarito in prior times was the home of Tarapounamu the ancestor of Ngai Tarapounamu. Later Taihuru occupied this pā. Taihuru was a great warrior. His fame reaching his mother's people (Taranaki Tūturu) they sent a war party against him to nip his powers in the bud. He was attached at Pukekarito while he was making his paepae tuatara (toilet). Several messengers were dispatched to his house to alarm him but he coolly went on decking his hair with plumes and a whale bone comb. Having completed his paepae tuatara, he took up his taiaha and came forth. His appearance was greeted by his mother's kin who by this time had almost secured the entrance of the pā, with a yell "Aha! Ka put ate mokomoko nei, te keakea a Tukemata". (Aha! Now the lizard comes forth, the offspring of Tukemata). Taihuru replied by making an attack on the enemy, slaying two men at each blow of his taiaha, so that before long his kinsmen took flight. Taihuru fought in many other battles, and was in the end mortally wounded in a campaign against Taranaki Tūturu.

The Papatiki Stream is located in the area. It is tapu to Ngāti Mutunga because of the way in which it was used by northern invaders after a battle in pre-Pakeha times.

There remain important kaitaki links to the pātiki (flounder/sole) and tāmure (snapper) breeding grounds, as well as other fish sources.

A very important feature of the area is the presence of high papa rock cliffs. A particular fishing method was employed by Ngāti Mutunga which used the ledges hewn out by nature at the bottom of these cliffs. Mako (shark), tāmure and araara (trevally) were caught from these ledges in abundance.

Koura (fresh water crayfish), kutae (mussels), kina (sea eggs), pua and other resources also contributed to a reliable and plentiful supply of seasonal fish from the area. Ngāti Mutunga developed a number of different ways of preserving these supplies for later consumption, using every part of the fish. This tradition has survived and continues to be used by Ngāti Mutunga as form of aroha koha (receptable contribution) at special hui.

Where the cliffs incline to sea level there are a number of tauranga waka (canoe berths) formerly used for fishing canoes. These have special significance to Ngāti Mutunga in their identification with the area as physical symbols of an historical association with it.

#### Purposes of statutory acknowledgement

Under section 49, the only purposes of this statutory acknowledgement are-

- to require consent authorities, the Environment Court, or the Historic Places Trust to have regard to the statutory acknowledgements in relation to Part of Mimi-Pukearuhe Coast Marginal Strip as provided for in sections 50 to 52; and
- (b) to require relevant consent authorities to forward summaries of resource consent applications to the trustees, as provided for in section 54; and

(c) to enable the trustees and a member of Ngāti Mutunga to cite the statutory acknowledgement as evidence of the association of Ngāti Mutunga with Part of Mimi-Pukearuhe Coast Marginal Strip as provided for in section 55.

Exercise of powers and performance of functions and duties not affected.

Under section 59 -

- (1) Except as expressly provided in this subpart,
  - this statutory acknowledgement does not affect, and is not to be taken into account by, a person exercising a power or performing a function or duty under a statute, regulation, or bylaw:
  - (b) no person, in considering a matter or making a decision or recommendation under a statute, regulation, or bylaw may give greater or lesser weight to the association of Ngāti Mutunga with Part of Mimi-Pukearuhe Coast Marginal Strip (as described in the relevant statutory acknowledgement) than that person would give under the relevant statute, regulation, or bylaw if this statutory acknowledgement did not exist in respect of Part of Mimi-Pukearuhe Coast Marginal Strip.
- (2) Subsection (1)(b) does not affect the operation of subsection (1)(a).

#### **Rights not affected**

Under section 60 and except as expressly provided in subpart 3 of Part 2 this statutory acknowledgement does not affect the lawful rights or interests of a person who is not a party to the deed of settlement.

#### Limitation of rights

Under section 61 and except as expressly provided in subpart 3 of Part 2 this statutory acknowledgement does not have the effect of granting, creating, or providing evidence of an estate or interest in, or rights relating to Part of Mimi-Pukearuhe Coast Marginal Strip.

#### Crown not precluded from granting other statutory acknowledgement

Under section 58 the Crown is not precluded from providing a statutory acknowledgement to persons other than Ngāti Mutunga or the trustees with respect to Part of Mimi-Pukearuhe Coast Marginal Strip.

# Statutory acknowledgement for Waitoetoe Beach Recreation Reserve

#### Statutory area

The area to which this statutory acknowledgement applies is the area known as Waitoetoe Beach Recreation Reserve, the general location of which is indicated on the map below.

#### Preamble

Under section 48, the Crown acknowledges the statement by Ngāti Mutunga of the cultural, spiritual, historical, and traditional association of Ngāti Mutunga with Waitoetoe Beach Recreation Reserve as set out below.

# Cultural, spiritual, historical, and traditional association of Ngāti Mutunga with Waitoetoe Beach Recreation Reserve

The traditions of Ngāti Mutunga illustrate the cultural, historical and spiritual association of Ngāti Mutunga to the Waitoetoe Beach Recreation Reserve. For Ngāti Mutunga, traditions such as these represent the links between the world of the gods and present generations. These histories reinforce tribal identify, connection and continuity between generations and confirm the importance of the Waitoetoe Beach Recreation Reserve to Ngāti Mutunga.

The Waitoetoe Beach Recreation Reserve is situated near Arapawanui which was the pā of the brothers Tukutahi and Rehetaia (Mutunga's grandsons). Other important pā include Te Teketeke-o-Terehua (which is now an urupā), Omihi and Whakaahu. Ngāti Mutunga cultivated the area in former times. Waitoetoe was also a favourite fishing place and reef of Ngāti Mutunga. Tuatua, pipi, kūtae (mussels) and a number of fish species were caught off the coast here.

The coastal area was also generally known as Wai-roa (long waters) or Wai-ki-roa, which was the name of the long stretch of coastline from Waitoetoe to Tikoki in the north. At low tide Ngāti Mutunga would walk along the beach from Waitoetoe to Wai-iti.

Ngāti Mutunga have always maintained a considerable knowledge of the lands of Waitoetoe Beach Recreation Reserve and surrounding area, its history, the traditional trails of the tūpuna in the area, the places for gathering kai and other taonga, and the ways in which to use the resources of the Waitoetoe Beach Recreation Reserve. Proper and sustainable resource management has always been at the heart of the relationship of Ngāti Mutunga with the Waitoetoe Beach Recreation Reserve.

#### Purposes of statutory acknowledgement

Under section 49, the only purposes of this statutory acknowledgement are—

- to require consent authorities, the Environment Court, or the Historic Places Trust to have regard to the statutory acknowledgements in relation to Waitoetoe Beach Recreation Reserve as provided for in sections 50 to 52; and
- (b) to require relevant consent authorities to forward summaries of resource consent applications to the trustees, as provided for in section 54; and
- (c) to enable the trustees and a member of Ngāti Mutunga to cite the statutory acknowledgement as evidence of the association of Ngāti Mutunga with Waitoetoe Beach Recreation Reserve as provided for in section 55.

Exercise of powers and performance of functions and duties not affected

Under section 59 –

- (1) Except as expressly provided in this subpart,--
  - (a) this statutory acknowledgement does not affect, and is not to be taken into account by, a person exercising a power or performing a function or duty under a statute, regulation, or bylaw:
  - (b) no person, in considering a matter or making a decision or recommendation under a statute, regulation, or bylaw may give greater or lesser weight to the association of Ngāti Mutunga with Waitoetoe Beach Recreation Reserve (as described in the relevant statutory acknowledgement) than that person would give under the relevant statute, regulation, or bylaw if this statutory acknowledgement did not exist in respect of Waitoetoe Beach Recreation Reserve.
- (2) Subsection (1)(b) does not affect the operation of subsection (1)(a).

#### **Rights not affected**

Under section 60 and except as expressly provided in subpart 3 of Part 2 this statutory acknowledgement does not affect the lawful rights or interests of a person who is not a party to the deed of settlement.

#### Limitation of rights

Under section 61 and except as expressly provided in subpart 3 of Part 2 this statutory acknowledgement does not have the effect of granting, creating, or providing evidence of an estate or interest in, or rights relating to Waitoetoe Beach Recreation Reserve.

#### Crown not precluded from granting other statutory acknowledgement

Under section 58 the Crown is not precluded from providing a statutory acknowledgement to persons other than Ngāti Mutunga or the trustees with respect to Waitoetoe Beach Recreation Reserve.

### Statutory acknowledgement for Mimi Scenic Reserve

#### Statutory area

The area to which this statutory acknowledgement applies is the area known as Mimi Scenic Reserve, the general location of which is indicated on the map below.

#### Preamble

Under section 48, the Crown acknowledges the statement by Ngāti Mutunga of the cultural, spiritual, historical, and traditional association of Ngāti Mutunga with Mimi Scenic Reserve as set out below.

# Cultural, spiritual, historical, and traditional association of Ngāti Mutunga with Mimi Scenic Reserve

The traditions of Ngāti Mutunga illustrate the cultural, historical and spiritual association of Ngāti Mutunga to the Mimi Scenic Reserve. For Ngāti Mutunga, traditions such as these represent the links between the world of the gods and present generations. These histories reinforce tribal identify, connection and continuity between generations and confirm the importance of the Mimi Scenic Reserve to Ngāti Mutunga.

#### Purposes of statutory acknowledgement

Under section 49, the only purposes of this statutory acknowledgement are-

- to require consent authorities, the Environment Court, or the Historic Places Trust to have regard to the statutory acknowledgements in relation to Mimi Scenic Reserve as provided for in sections 50 to 52; and
- (b) to require relevant consent authorities to forward summaries of resource consent applications to the trustees, as provided for in section 54; and

(c) to enable the trustees and a member of Ngāti Mutunga to cite the statutory acknowledgement as evidence of the association of Ngāti Mutunga with Mimi Scenic Reserve as provided for in section 55.

Exercise of powers and performance of functions and duties not affected

Under section 59 –

- (1) Except as expressly provided in this subpart,--
  - (a) this statutory acknowledgement does not affect, and is not to be taken into account by, a person exercising a power or performing a function or duty under a statute, regulation, or bylaw:
  - (b) no person, in considering a matter or making a decision or recommendation under a statute, regulation, or bylaw may give greater or lesser weight to the association of Ngāti Mutunga with Mimi Scenic Reserve (as described in the relevant statutory acknowledgement) than that person would give under the relevant statute, regulation, or bylaw if this statutory acknowledgement did not exist in respect of Mimi Scenic Reserve.
- (2) Subsection (1)(b) does not affect the operation of subsection (1)(a).

#### **Rights not affected**

Under section 60 and except as expressly provided in subpart 3 of Part 2 this statutory acknowledgement does not affect the lawful rights or interests of a person who is not a party to the deed of settlement.

#### **Limitation of rights**

Under section 61 and except as expressly provided in subpart 3 of Part 2 this statutory acknowledgement does not have the effect of granting, creating, or providing evidence of an estate or interest in, or rights relating to Mimi Scenic Reserve.

#### Crown not precluded from granting other statutory acknowledgement

Under section 58 the Crown is not precluded from providing a statutory acknowledgement to persons other than Ngāti Mutunga or the trustees with respect to Mimi Scenic Reserve.

### Statutory acknowledgement for Mimi Gorge Scientific Reserve

#### Statutory area

The area to which this statutory acknowledgement applies is the area known as Mimi Gorge Scientific Reserve, the general location of which is indicated on the map below.

#### Preamble

Under section 48, the Crown acknowledges the statement by Ngāti Mutunga of the cultural, spiritual, historical, and traditional association of Ngāti Mutunga with Mimi Gorge Scientific Reserve set out below.

#### Cultural, spiritual, historical, and traditional association of Ngāti Mutunga with Mimi Gorge Scientific Reserve

The traditions of Ngāti Mutunga illustrate the cultural, historical and spiritual association of Ngāti Mutunga to the Mimi Gorge Scientific Reserve. For Ngāti Mutunga, traditions such as these represent the links between the world of the gods and present generations. These histories reinforce tribal identify, connection and continuity between generations and confirm the importance of the Mimi Gorge Scientific Reserve to Ngāti Mutunga.

#### Purposes of statutory acknowledgement

Under section 49, the only purposes of this statutory acknowledgement are-

- to require consent authorities, the Environment Court, or the Historic Places Trust to have regard to the statutory acknowledgements in relation to Mimi Gorge Scientific Reserve as provided for in sections 50 to 52; and
- (b) to require relevant consent authorities to forward summaries of resource consent applications to the trustees, as provided for in section 54; and
- (c) to enable the trustees and a member of Ngāti Mutunga to cite the statutory acknowledgement as evidence of the association of Ngāti Mutunga with Mimi Gorge Scientific Reserve as provided for in section 55.

#### **Exercise of powers and performance of functions and duties not affected** Under section 59 –

(1) Except as expressly provided in this subpart,--

- (a) this statutory acknowledgement does not affect, and is not to be taken into account by, a person exercising a power or performing a function or duty under a statute, regulation, or bylaw:
- (b) no person, in considering a matter or making a decision or recommendation under a statute, regulation, or bylaw may give greater or lesser weight to the association of Ngāti Mutunga with Mimi Gorge Scientific Reserve (as described in the relevant statutory acknowledgement) than that person would give under the relevant statute, regulation, or bylaw if this statutory acknowledgement did not exist in respect of Mimi Gorge Scientific Reserve.
- (2) Subsection (1)(b) does not affect the operation of subsection (1)(a).

#### **Rights not affected**

Under section 60 and except as expressly provided in subpart 3 of Part 2 this statutory acknowledgement does not affect the lawful rights or interests of a person who is not a party to the deed of settlement.

#### Limitation of rights

Under section 61 and except as expressly provided in subpart 3 of Part 2 this statutory acknowledgement does not have the effect of granting, creating, or providing evidence of an estate or interest in, or rights relating to Mimi Gorge Scientific Reserve.

#### Crown not precluded from granting other statutory acknowledgement

Under section 58 the Crown is not precluded from providing a statutory acknowledgement to persons other than Ngāti Mutunga or the trustees with respect to Mimi Gorge Scientific Reserve.

## Statutory acknowledgement for Mataro Scenic Reserve

#### Statutory area

The area to which this statutory acknowledgement applies is the area known as Mataro Scenic Reserve, the general location of which is indicated on the map below.

#### Preamble

Under section 48, the Crown acknowledges the statement by Ngāti Mutunga of the cultural, spiritual, historical, and traditional association of Ngāti Mutunga with Mataro Scenic Reserve set out below.

# Cultural, spiritual, historical, and traditional association of Ngāti Mutunga with Mataro Scenic Reserve

The traditions of Ngāti Mutunga illustrate the cultural, historical and spiritual association of Ngāti Mutunga to the Mataro Scenic Reserve. For Ngāti Mutunga, traditions such as these represent the links between the world of the gods and present generations. These histories reinforce tribal identify, connection and continuity between generations and confirm the importance of the Mataro Scenic Reserve to Ngāti Mutunga.

#### Purposes of statutory acknowledgement

Under section 49, the only purposes of this statutory acknowledgement are-

- to require consent authorities, the Environment Court, or the Historic Places Trust to have regard to the statutory acknowledgements in relation to Mataro Scenic Reserve as provided for in sections 50 to 52; and
- (b) to require relevant consent authorities to forward summaries of resource consent applications to the trustees, as provided for in section 54; and
- (c) to enable the trustees and a member of Ngāti Mutunga to cite the statutory acknowledgement as evidence of the association of Ngāti Mutunga with Mataro Scenic Reserve as provided for in section 55.

#### **Exercise of powers and performance of functions and duties not affected** Under section 59 –

- (1) Except as expressly provided in this subpart,--
  - (a) this statutory acknowledgement does not affect, and is not to be taken into account by, a person exercising a power or performing a function or duty under a statute, regulation, or bylaw:
  - (b) no person, in considering a matter or making a decision or recommendation under a statute, regulation, or bylaw may give greater or lesser weight to the association of Ngāti Mutunga with Mataro Scenic Reserve (as described in the relevant statutory acknowledgement) than that person would give under the relevant statute, regulation, or bylaw if this statutory acknowledgement did not exist in respect of Mataro Scenic Reserve.
- (2) Subsection (1)(b) does not affect the operation of subsection (1)(a).

#### **Rights not affected**

Under section 60 and except as expressly provided in subpart 3 of Part 2 this statutory acknowledgement does not affect the lawful rights or interests of a person who is not a party to the deed of settlement.

#### Limitation of rights

Under section 61 and except as expressly provided in subpart 3 of Part 2 this statutory acknowledgement does not have the effect of granting, creating, or providing evidence of an estate or interest in, or rights relating to Mataro Scenic Reserve.

#### Crown not precluded from granting other statutory acknowledgement

Under section 58 the Crown is not precluded from providing a statutory acknowledgement to persons other than Ngāti Mutunga or the trustees with respect to Mataro Scenic Reserve.

## Statutory acknowledgement for Mt Messenger Conservation Area within the area of interest

#### Statutory area

The area to which this statutory acknowledgement applies is the area known as Mt Messenger Conservation Area within the area of interest, the general location of which is indicated on the map below.

#### Preamble

Under section 48, the Crown acknowledges the statement by Ngāti Mutunga of the cultural, spiritual, historical, and traditional association of Ngāti Mutunga with Mt Messenger Conservation Area within the area of interest set out below.

#### Cultural, spiritual, historical, and traditional association of Ngāti Mutunga with Mt Messenger Conservation Area within the area of interest

The traditions of Ngāti Mutunga illustrate the cultural, historical and spiritual association of Ngāti Mutunga to the Mt Messenger Conservation Area within the area of interest. For Ngāti Mutunga, traditions such as these represent the links between the world of the gods and present generations. These histories reinforce tribal identify, connection and continuity between generations and confirm the importance of the Mt Messenger Conservation Area within the area of interest to Ngāti Mutunga.

The Mt Messenger Conservation Area and its surrounding area of of great cultural significance to Ngāti Mutunga. Mt Messenger Conservation Area was a significant mahinga kai source from which the physical wellbeing of Ngāti Mutunga was sustained and the spiritual wellbeing nourished.

The medicinal qualities of the plant life in the Mt Messenger Conservation Area were also important to Ngāti Mutunga. These cultural aspects of the Area constitute an essential part of the heritage of Ngāti Mutunga.

Kaka, kiwi, kahurangi kererū, tuna inanga (whitebait) and the pāua slug were traditional resources found here. To ensnare some of the abundant bird life within the area known today as Mt Messenger Conservation Area, the people of Ngāti Mutunga would hollow out miro longs as drinking troughs for the birds such as kererū and wait in hiding for them.

Papa clay types found here were used for dying muka. A range of temperate zone flora was also available to Ngāti Mutunga from this area including beech, rata, rimu, and a variety of ferns. A range of materials was also collected from the area for waka, building and clothing.

Ngāti Mutunga have always maintained a considerable knowledge of the lands of the Mt Messenger Conservation Area and surrounding area, its history, the traditional trails of the tūpuna in the area, the places for gathering kai and other taonga, and the ways in which to use the resources of the Mt Messenger Conservation Area. Proper and sustainable resource management has always been at the heart of the relationship with Ngāti Mutunga with the Mt Messenger Conservation Area. The sustainable management of the resources of the Area remains important to Ngāti Mutunga today.

The traditional values of mana, mauri, whakapapa and tapu are central to the relationship of Ngāti Mutunga with the Mt Messenger Conservation Area. One of the roles of Ngāti Mutunga as tangata whenua is to protect the mauri of the Mt Messenger Conservation Area. Whakapapa defines the genealogical relationship of Ngāti Mutunga to the Area. Tapu describes the sacred nature of the Area to Ngāti Mutunga. Mana, mauri, whakapapa and tapu are all important spiritual elements of the relationship of Ngāti Mutunga with the Mt Messenger Conservation Area. All of these values remain important to the people of Ngāti Mutunga.

#### Purposes of statutory acknowledgement

Under section 49, the only purposes of this statutory acknowledgement are-

(a) to require consent authorities, the Environment Court, or the Historic Places Trust to have regard to the statutory acknowledgements in relation to Mt Messenger Conservation Area within the area of interest as provided for in sections 50 to 52; and

- (b) to require relevant consent authorities to forward summaries of resource consent applications to the trustees, as provided for in section 54; and
- (c) to enable the trustees and a member of Ngāti Mutunga to cite the statutory acknowledgement as evidence of the association of Ngāti Mutunga with Mt Messenger Conservation Area within the area of interest as provided for in section 55.

#### **Exercise of powers and performance of functions and duties not affected** Under section 59 –

- (1) Except as expressly provided in this subpart,--
  - this statutory acknowledgement does not affect, and is not to be taken into account by, a person exercising a power or performing a function or duty under a statute, regulation, or bylaw:
  - (b) no person, in considering a matter or making a decision or recommendation under a statute, regulation, or bylaw may give greater or lesser weight to the association of Ngāti Mutunga with Mt Messenger Conservation Area within the area of interest (as described in the relevant statutory acknowledgement) than that person would give under the relevant statute, regulation, or bylaw if this statutory acknowledgement did not exist in respect of Mt Messenger Conservation Area within the area of interest.
- (2) Subsection (1)(b) does not affect the operation of subsection (1)(a).

#### **Rights not affected**

Under section 60 and except as expressly provided in subpart 3 of Part 2 this statutory acknowledgement does not affect the lawful rights or interests of a person who is not a party to the deed of settlement.

#### **Limitation of rights**

Under section 61 and except as expressly provided in subpart 3 of Part 2 this statutory acknowledgement does not have the effect of granting, creating, or providing evidence of an estate or interest in, or rights relating to Mt Messenger Conservation Area within the area of interest.

#### Crown not precluded from granting other statutory acknowledgement

Under section 58 the Crown is not precluded from providing a statutory acknowledgement to persons other than Ngāti Mutunga or the trustees with respect to Mt Messenger Conservation Area within the area of interest.

### Statutory acknowledgement for Taramoukou Conservation Area

#### Statutory area

The area to which this statutory acknowledgement applies is the area known as Onaero River Scenic Reserve, the general location of which is indicated on the map below.

#### Preamble

Under section 48, the Crown acknowledges the statement by Ngāti Mutunga of the cultural, spiritual, historical, and traditional association of Ngāti Mutunga with Taramoukou Conservation Area set out below.

# Cultural, spiritual, historical, and traditional association of Ngāti Mutunga with Taramoukou Conservation Area

The traditions of Ngāti Mutunga illustrate the cultural, historical and spiritual association of Ngāti Mutunga to the Taramoukou Conservation Area. For Ngāti Mutunga, traditions such as these represent the links between the world of the gods and present generations. These histories reinforce tribal identify, connection and continuity between generations and confirm the importance of the Taramoukou Conservation Area to Ngāti Mutunga.

The Taramoukou Conservation and its surrounding area are of great cultural significance to Ngāti Mutunga. Taramoukou was a significant mahinga kai source from which the physical wellbeing of Ngāti Mutunga was sustained and their spiritual wellbeing nourished. Kiwi, kaka, kererū, miro and a range of other plants were gathered as food and for medicinal purposes. The Mangahewa, Makara and Taramoukou streams also supplied tuna (eels) and koura (freshwater crayfish). A range of materials was also collected from the area for waka, building and clothing.

Important Ngāti Mutunga pā sites in an nearby the area include Ruahine, Whakairongo, Takapuikaka and Tikorangi. These inland pā were used as places of refuge in times of war. They were also important seasonal food gathering pā. Many other temporary kāinga and campsites can be found throughout the conservation area.

Ngāti Mutunga have always maintained a considerable knowledge of the lands of the Taramoukou Conservation Area and surrounding area, its history, the traditional trails of

the tūpuna in the area, the places for gathering kai and other taonga, and the ways in which to use the resources of the Taramoukou Conservation Area. Proper and sustainable resource management has always been at the heart of the relationship with Ngāti Mutunga with the Taramoukou Conservation Area. The sustainable management of the resources of the area remains important to Ngāti Mutunga today.

#### Purposes of statutory acknowledgement

Under section 49, the only purposes of this statutory acknowledgement are-

- to require consent authorities, the Environment Court, or the Historic Places Trust to have regard to the statutory acknowledgements in relation to Taramoukou Conservation Area within the area of interest as provided for in sections 50 to 52; and
- (b) to require relevant consent authorities to forward summaries of resource consent applications to the trustees, as provided for in section 54; and
- to enable the trustees and a member of Ngāti Mutunga to cite the statutory acknowledgement as evidence of the association of Ngāti Mutunga with Taramoukou Conservation Area within the area of interest as provided for in section 55.

#### **Exercise of powers and performance of functions and duties not affected** Under section 59 –

- (1) Except as expressly provided in this subpart,--
  - this statutory acknowledgement does not affect, and is not to be taken into account by, a person exercising a power or performing a function or duty under a statute, regulation, or bylaw:
  - (b) no person, in considering a matter or making a decision or recommendation under a statute, regulation, or bylaw may give greater or lesser weight to the association of Ngāti Mutunga with Taramoukou Conservation Area within the area of interest (as described in the relevant statutory acknowledgement) than that person would give under the relevant statute, regulation, or bylaw if this statutory acknowledgement did not exist in respect of Taramoukou Conservation Area.
- (2) Subsection (1)(b) does not affect the operation of subsection (1)(a).

#### **Rights not affected**

Under section 60 and except as expressly provided in subpart 3 of Part 2 this statutory acknowledgement does not affect the lawful rights or interests of a person who is not a party to the deed of settlement.

#### Limitation of rights

Under section 61 and except as expressly provided in subpart 3 of Part 2 this statutory acknowledgement does not have the effect of granting, creating, or providing evidence of an estate or interest in, or rights relating to Taramoukou Conservation Area.

#### Crown not precluded from granting other statutory acknowledgement

Under section 58 the Crown is not precluded from providing a statutory acknowledgement to persons other than Ngāti Mutunga or the trustees with respect to Taramoukou Conservation Area.

## Statutory acknowledgement for Onaero River Scenic Reserve

#### Statutory area

The area to which this statutory acknowledgement applies is the area known as Onaero River Scenic Reserve, the general location of which is indicated on the map below.

#### Preamble

Under section 48, the Crown acknowledges the statement by Ngāti Mutunga of the cultural, spiritual, historical, and traditional association of Ngāti Mutunga with Onaero River Scenic Reserve set out below.

# Cultural, spiritual, historical, and traditional association of Ngāti Mutunga with Onaero River Scenic Reserve

The traditions of Ngāti Mutunga illustrate the cultural, historical and spiritual association of Ngāti Mutunga to the Onaero River Scenic Reserve. For Ngāti Mutunga, traditions such as these represent the links between the world of the gods and present generations. These histories reinforce tribal identify, connection and continuity between generations and confirm the importance of the Onaero River Scenic Reserve to Ngāti Mutunga.

#### Purposes of statutory acknowledgement

Under section 49, the only purposes of this statutory acknowledgement are-

- (a) to require consent authorities, the Environment Court, or the Historic Places Trust to have regard to the statutory acknowledgements in relation to Onaero River Scenic Reserve within the area of interest as provided for in sections 50 to 52; and
- (b) to require relevant consent authorities to forward summaries of resource consent applications to the trustees, as provided for in section 54; and
- to enable the trustees and a member of Ngāti Mutunga to cite the statutory acknowledgement as evidence of the association of Ngāti Mutunga with Onaero River Scenic Reserve within the area of interest as provided for in section 55.

#### **Exercise of powers and performance of functions and duties not affected** Under section 59 –

- (1) Except as expressly provided in this subpart,--
  - this statutory acknowledgement does not affect, and is not to be taken into account by, a person exercising a power or performing a function or duty under a statute, regulation, or bylaw:
  - (b) no person, in considering a matter or making a decision or recommendation under a statute, regulation, or bylaw may give greater or lesser weight to the association of Ngāti Mutunga with Onaero River Scenic Reserve within the area of interest (as described in the relevant statutory acknowledgement) than that person would give under the relevant statute, regulation, or bylaw if this statutory acknowledgement did not exist in respect of Onaero River Scenic Reserve.
- (2) Subsection (1)(b) does not affect the operation of subsection (1)(a).

#### **Rights not affected**

Under section 60 and except as expressly provided in subpart 3 of Part 2 this statutory acknowledgement does not affect the lawful rights or interests of a person who is not a party to the deed of settlement.

#### Limitation of rights

Under section 61 and except as expressly provided in subpart 3 of Part 2 this statutory acknowledgement does not have the effect of granting, creating, or providing evidence of an estate or interest in, or rights relating to Onaero River Scenic Reserve.

#### Crown not precluded from granting other statutory acknowledgement

Under section 58 the Crown is not precluded from providing a statutory acknowledgement to persons other than Ngāti Mutunga or the trustees with respect to Onaero River Scenic Reserve.

## Statutory acknowledgement for Onaero Coast Marginal Strip

#### Statutory area

The area to which this statutory acknowledgement applies is the area known as Onaero Coast Marginal Strip, the general location of which is indicated on the map below.

#### Preamble

Under section 48, the Crown acknowledges the statement by Ngāti Mutunga of the cultural, spiritual, historical, and traditional association of Ngāti Mutunga with Onaero Coast Marginal Strip set out below.

# Cultural, spiritual, historical, and traditional association of Ngāti Mutunga with Onaero Coast Marginal Strip

The traditions of Ngāti Mutunga illustrate the cultural, historical and spiritual association of Ngāti Mutunga to the Onaero Coast Marginal Strip. For Ngāti Mutunga, traditions such as these represent the links between the world of the gods and present generations. These histories reinforce tribal identify, connection and continuity between generations and confirm the importance of the Onaero Coast Marginal Strip to Ngāti Mutunga.

#### Purposes of statutory acknowledgement

Under section 49, the only purposes of this statutory acknowledgement are-

- to require consent authorities, the Environment Court, or the Historic Places Trust to have regard to the statutory acknowledgements in relation to Onaero Coast Marginal Strip within the area of interest as provided for in sections 50 to 52; and
- (b) to require relevant consent authorities to forward summaries of resource consent applications to the trustees, as provided for in section 54; and
- to enable the trustees and a member of Ngāti Mutunga to cite the statutory acknowledgement as evidence of the association of Ngāti Mutunga with Onaero Coast Marginal Strip within the area of interest as provided for in section 55.

#### **Exercise of powers and performance of functions and duties not affected** Under section 59 –

- (1) Except as expressly provided in this subpart,--
  - this statutory acknowledgement does not affect, and is not to be taken into account by, a person exercising a power or performing a function or duty under a statute, regulation, or bylaw:
  - (b) no person, in considering a matter or making a decision or recommendation under a statute, regulation, or bylaw may give greater or lesser weight to the association of Ngāti Mutunga with Onaero Coast Marginal Strip within the area of interest (as described in the relevant statutory acknowledgement) than that person would give under the relevant statute, regulation, or bylaw if this statutory acknowledgement did not exist in respect of Onaero Coast Marginal Strip.
- (2) Subsection (1)(b) does not affect the operation of subsection (1)(a).

#### **Rights not affected**

Under section 60 and except as expressly provided in subpart 3 of Part 2 this statutory acknowledgement does not affect the lawful rights or interests of a person who is not a party to the deed of settlement.

#### Limitation of rights

Under section 61 and except as expressly provided in subpart 3 of Part 2 this statutory acknowledgement does not have the effect of granting, creating, or providing evidence of an estate or interest in, or rights relating to Onaero Coast Marginal Strip.

#### Crown not precluded from granting other statutory acknowledgement

Under section 58 the Crown is not precluded from providing a statutory acknowledgement to persons other than Ngāti Mutunga or the trustees with respect to Onaero Coast Marginal Strip.

## Statutory acknowledgement for Onaero River Marginal Strip

#### Statutory area

The area to which this statutory acknowledgement applies is the area known as Onaero River Marginal Strip, the general location of which is indicated on the map below

#### Preamble

Under section 48, the Crown acknowledges the statement by Ngāti Mutunga of the cultural, spiritual, historical, and traditional association of Ngāti Mutunga with Onaero River Marginal Strip set out below.

# Cultural, spiritual, historical, and traditional association of Ngāti Mutunga with Onaero River Marginal Strip

The traditions of Ngāti Mutunga illustrate the cultural, historical and spiritual association of Ngāti Mutunga to the Onaero River Marginal Strip. For Ngāti Mutunga, traditions such as these represent the links between the world of the gods and present generations. These histories reinforce tribal identify, connection and continuity between generations and confirm the importance of the Onaero River Marginal Strip to Ngāti Mutunga.

#### Purposes of statutory acknowledgement

Under section 49, the only purposes of this statutory acknowledgement are-

- to require consent authorities, the Environment Court, or the Historic Places Trust to have regard to the statutory acknowledgements in relation to Onaero River Marginal Strip within the area of interest as provided for in sections 50 to 52; and
- (b) to require relevant consent authorities to forward summaries of resource consent applications to the trustees, as provided for in section 54; and
- (c) to enable the trustees and a member of Ngāti Mutunga to cite the statutory acknowledgement as evidence of the association of Ngāti Mutunga with Onaero River Marginal Strip within the area of interest as provided for in section 55.

### Exercise of powers and performance of functions and duties not affected

Under section 59 -

- (1) Except as expressly provided in this subpart,--
  - (a) this statutory acknowledgement does not affect, and is not to be taken into account by, a person exercising a power or performing a function or duty under a statute, regulation, or bylaw:
  - (b) no person, in considering a matter or making a decision or recommendation under a statute, regulation, or bylaw may give greater or lesser weight to the association of Ngāti Mutunga with Onaero River Marginal Strip within the area of interest (as described in the relevant statutory acknowledgement) than that person would give under the relevant statute,

regulation, or bylaw if this statutory acknowledgement did not exist in respect of Onaero River Marginal Strip.

(2) Subsection (1)(b) does not affect the operation of subsection (1)(a).

#### **Rights not affected**

Under section 60 and except as expressly provided in subpart 3 of Part 2 this statutory acknowledgement does not affect the lawful rights or interests of a person who is not a party to the deed of settlement.

#### Limitation of rights

Under section 61 and except as expressly provided in subpart 3 of Part 2 this statutory acknowledgement does not have the effect of granting, creating, or providing evidence of an estate or interest in, or rights relating to Onaero River Marginal Strip.

#### Crown not precluded from granting other statutory acknowledgement

Under section 58 the Crown is not precluded from providing a statutory acknowledgement to persons other than Ngāti Mutunga or the trustees with respect to Onaero River Marginal Strip.

### Statutory acknowledgement for Urenui River Marginal Strip

#### Statutory area

The area to which this statutory acknowledgement applies is the area known as Urenui River Marginal Strip, the general location of which is indicated on the map below.

#### Preamble

Under section 48, the Crown acknowledges the statement by Ngāti Mutunga of the cultural, spiritual, historical, and traditional association of Ngāti Mutunga with Urenui River Marginal Strip set out below.

# Cultural, spiritual, historical, and traditional association of Ngāti Mutunga with Urenui River Marginal Strip

The traditions of Ngāti Mutunga illustrate the cultural, historical and spiritual association of Ngāti Mutunga to the Urenui River Marginal Strip. For Ngāti Mutunga, traditions such as these represent the links between the world of the gods and present generations. These histories reinforce tribal identify, connection and continuity between generations and confirm the importance of the Urenui River Marginal Strip to Ngāti Mutunga.

#### Purposes of statutory acknowledgement

Under section 49, the only purposes of this statutory acknowledgement are-

- to require consent authorities, the Environment Court, or the Historic Places Trust to have regard to the statutory acknowledgements in relation to Urenui River Marginal Strip within the area of interest as provided for in sections 50 to 52; and
- (b) to require relevant consent authorities to forward summaries of resource consent applications to the trustees, as provided for in section 54; and
- to enable the trustees and a member of Ngāti Mutunga to cite the statutory acknowledgement as evidence of the association of Ngāti Mutunga with Urenui River Marginal Strip within the area of interest as provided for in section 55.

#### **Exercise of powers and performance of functions and duties not affected** Under section 59 –

- (1) Except as expressly provided in this subpart,--
  - (a) this statutory acknowledgement does not affect, and is not to be taken into account by, a person exercising a power or performing a function or duty under a statute, regulation, or bylaw:
  - (b) no person, in considering a matter or making a decision or recommendation under a statute, regulation, or bylaw may give greater or lesser weight to the association of Ngāti Mutunga with Urenui River Marginal Strip within the area of interest (as described in the relevant statutory acknowledgement) than that person would give under the relevant statute, regulation, or bylaw if this statutory acknowledgement did not exist in respect of Urenui River Marginal Strip.
- (2) Subsection (1)(b) does not affect the operation of subsection (1)(a).

#### **Rights not affected**

Under section 60 and except as expressly provided in subpart 3 of Part 2 this statutory acknowledgement does not affect the lawful rights or interests of a person who is not a party to the deed of settlement.

#### **Limitation of rights**

Under section 61 and except as expressly provided in subpart 3 of Part 2 this statutory acknowledgement does not have the effect of granting, creating, or providing evidence of an estate or interest in, or rights relating to Urenui River Marginal Strip.

#### Crown not precluded from granting other statutory acknowledgement

Under section 58 the Crown is not precluded from providing a statutory acknowledgement to persons other than Ngāti Mutunga or the trustees with respect to Urenui River Marginal Strip.

# Statutory acknowledgement for Coastal Marine Area adjoining the area of interest

#### Statutory area

The area to which this statutory acknowledgement applies is the area known as Coastal Marine Area adjoining the area of interest, the general location of which is indicated on the map below.

#### Preamble

Under section 48, the Crown acknowledges the statement by Ngāti Mutunga of the cultural, spiritual, historical, and traditional association of Ngāti Mutunga with Coastal Marine Area adjoining the area of interest set out below.

#### Cultural, spiritual, historical, and traditional association of Ngāti Mutunga with Coastal Marine Area adjoining the area of interest

The traditions of Ngāti Mutunga illustrate the cultural, historical and spiritual association of Ngāti Mutunga to the Coastal Marine Area. For Ngāti Mutunga, traditions such as these represent the links between the world of the gods and present generations. These histories reinforce tribal identify, connection and continuity between generations and confirm the importance of the Coastal Marine Area to Ngāti Mutunga.

A taniwha named Rangitotohu protects the Taranaki coastline. This taniwha is remembered in the whakatāuakī "Ka kopa, me kopa, kit e ana o Rangitotohu" (Gone, disappeared as if into the cave of Rangitotohu). Rangitotohu would snatch passers-by and draw them into his cave. If a person was to violate rahui (temporary restrictions) or be disrespectful when fishing or gathering kaimoana they would be snatched by Rangitotohu. The resources found along the coast of Nga Tai a Kupe (the tides of Kupe) have, since time immemorial, provided the people of Ngāti Mutunga with a constant supply of food resources. The pūpū (cats eye), pāpaka (crabs), pipi, tuatua and many other species of reef inhabitants. Hāpuku (groper), moki (trumpeter fish), kanae (mullet), mako (shark), pātiki (flounder) and tāmure (snapper) swim freely between the many reefs that can be found stretching out into the waters of Nga Tai a Kupe and along the Ngāti Mutunga coastline.

Names such as Pakihi, Maruwehi, Onepoto, Waitoetoe, Waikiroa, Paparoa, Kukuriki, and Owei depict the whereabouts of either a fishing ground or fishing reef.

A very important feature of the coastline is the presence of high perpendicular papa rock cliffs. These cliffs were broken by the Mimi, Urenui and Onaero rivers which forced their way out into the wide expanse of Nga Tai a Kupe. A unique fishing method was developed by Ngāti Mutunga using the ledges hewn out by nature at the bottom of these cliffs. Mako, tāmure, kahawai, and araara (trevally) were caught off these ledges in abundance.

The cliffs on the shores also provided a plentiful supply of titi (mutton bird) and karoro (seagull). Kororā (penguin) were also harvested at certain times of the year. Ngāti Mutunga referred to Ngā Tai a Kupe as "te pātaka o te iwi" (the cupboard of food of the people). The coastline was Ngāti Mutunga's livelihood in prior times. It provided Ngāti Mutunga with all the resources of life they required to survive.

All along the shoreline from Titoki to Waiau food can be gathered depending on the tides, weather and time of the year.

Ngāti Mutunga has, and continues to exercise, its customary rights on the coastline from Titoki in the north to Waiau in the south. Ngāti Mutunga iwi and whānau have, and continue to exercise, food gathering according to the values and tikanga of Ngāti Mutunga.

Where the cliffs incline to sea level there are a number of tauranga waka (canoe berths) formerly used for fishing canoes. These have special significance to Ngāti Mutunga in their identification with the area as physical symbols of an historical association with it.

There are many sites of cultural, historical and spiritual significance to Ngāti Mutunga along the coastal area from Titoki to Waiau. Important kāinga are situated along this coastal area. These include Pihanga (originally the home of Uenuku), Maruwehi (the pē of Kahukura) and Te Kaweka (the birth place of Mutunga) which are situated on the cliffs near the mouth of the Urenui River, Oropapa, Te Mutu-o-Tauranga which is on the coast north of the Urenui River, Pukekohe, Arapawanui, Omihi, Hurita (near Mimi), Ruataki, Pukekaritoa and Titoki (Wai-iti). Ngāti Mutunga people were often cremated, rather than buried in urupā. Many of the points jutting out into the sea along the Ngāti Mutunga coastline are tapu as they were sites used for this ritual.

Throughout the years Ngāti Mutunga has exercised custodianship over the Coastal Marine Area and has imposed rahui (temporary restrictions) when appropriate, restricting the taking of mussels, pipi, tuatua and other kaimoana. Proper and sustainable management of the Coastal Marine Area has always been at the heart of the relationship between Ngāti Mutunga and the Coastal Marine Area.

#### Purposes of statutory acknowledgement

Under section 49, the only purposes of this statutory acknowledgement are-

- to require consent authorities, the Environment Court, or the Historic Places Trust to have regard to the statutory acknowledgements in relation to Coastal Marine Area adjoining the area of interest within the area of interest as provided for in sections 50 to 52; and
- (b) to require relevant consent authorities to forward summaries of resource consent applications to the trustees, as provided for in section 54; and
- (c) to enable the trustees and a member of Ngāti Mutunga to cite the statutory acknowledgement as evidence of the association of Ngāti Mutunga with Coastal Marine Area adjoining the area of interest within the area of interest as provided for in section 55.

Exercise of powers and performance of functions and duties not affected

Under section 59 –

- (1) Except as expressly provided in this subpart,--
  - this statutory acknowledgement does not affect, and is not to be taken into account by, a person exercising a power or performing a function or duty under a statute, regulation, or bylaw:
  - (b) no person, in considering a matter or making a decision or recommendation under a statute, regulation, or bylaw may give greater or lesser weight to the association of Ngāti Mutunga with Coastal Marine Area adjoining the area of interest within the area of interest (as described in the relevant statutory acknowledgement) than that person would give under the relevant statute, regulation, or bylaw if this

statutory acknowledgement did not exist in respect of Coastal Marine Area adjoining the area of interest.

(2) Subsection (1)(b) does not affect the operation of subsection (1)(a).

#### **Rights not affected**

Under section 60 and except as expressly provided in subpart 3 of Part 2 this statutory acknowledgement does not affect the lawful rights or interests of a person who is not a party to the deed of settlement.

#### Limitation of rights

Under section 61 and except as expressly provided in subpart 3 of Part 2 this statutory acknowledgement does not have the effect of granting, creating, or providing evidence of an estate or interest in, or rights relating to Coastal Marine Area adjoining the area of interest.

#### Crown not precluded from granting other statutory acknowledgement

Under section 58 the Crown is not precluded from providing a statutory acknowledgement to persons other than Ngāti Mutunga or the trustees with respect to Coastal Marine Area adjoining the area of interest.

# Statutory acknowledgement for Tangitu Conservation Area and Miro Scenic Reserve

#### Statutory area

The area to which this statutory acknowledgement applies is the area known as Coastal Marine Area adjoining the area of interest, the general location of which is indicated on the map below.

#### Preamble

Under section 48, the Crown acknowledges the statement by Ngāti Mutunga of the cultural, spiritual, historical, and traditional association of Ngāti Mutunga with Tangitu Conservation Area and Miro Scenic Reserve set out below.

Cultural, spiritual, historical, and traditional association of Ngāti Mutunga with Tangitu Conservation Area and Miro Scenic Reserve

The traditions of Ngāti Mutunga illustrate the cultural, historical and spiritual association of Ngāti Mutunga to the Tangitu Conservation Area and Miro Scenic Reserve. For Ngāti

Mutunga, traditions such as these represent the links between the world of the gods and present generations. These histories reinforce tribal identify, connection and continuity between generations and confirm the importance of the Tangitu Conservation Area and Miro Scenic Reserve to Ngāti Mutunga.

Ngāti Mutunga have always maintained a considerable knowledge of the lands of the Tangitu Conservation Area, the Miro Scenic Reserve and the surrounding area, its history, the traditional trails of the tūpuna in the area, the places for gathering kai, and other taonga and ways in which to use the resources of the Tangitu Conservation Area and the Miro Scenic Reserve. Proper and sustainable resource management has always been at the heart of the relationship of Ngāti Mutunga with the Tangitu Conservation Area and the Miro Scenic Reserve. The sustainable management of the resources of the area remains important to Ngāti Mutunga today.

#### Purposes of statutory acknowledgement

Under section 49, the only purposes of this statutory acknowledgement are-

- to require consent authorities, the Environment Court, or the Historic Places Trust to have regard to the statutory acknowledgements in relation to Tangitu Conservation Area and Miro Scenic Reserve within the area of interest as provided for in sections 50 to 52; and
- (b) to require relevant consent authorities to forward summaries of resource consent applications to the trustees, as provided for in section 54; and
- to enable the trustees and a member of Ngāti Mutunga to cite the statutory acknowledgement as evidence of the association of Ngāti Mutunga with Tangitu Conservation Area and Miro Scenic Reserve within the area of interest as provided for in section 55.

#### **Exercise of powers and performance of functions and duties not affected** Under section 59 –

- (1) Except as expressly provided in this subpart,--
  - this statutory acknowledgement does not affect, and is not to be taken into account by, a person exercising a power or performing a function or duty under a statute, regulation, or bylaw:
  - (b) no person, in considering a matter or making a decision or recommendation under a statute, regulation, or bylaw may give greater

or lesser weight to the association of Ngāti Mutunga with Tangitu Conservation Area and Miro Scenic Reserve within the area of interest (as described in the relevant statutory acknowledgement) than that person would give under the relevant statute, regulation, or bylaw if this statutory acknowledgement did not exist in respect of Tangitu Conservation Area and Miro Scenic Reserve.

(2) Subsection (1)(b) does not affect the operation of subsection (1)(a).

#### **Rights not affected**

Under section 60 and except as expressly provided in subpart 3 of Part 2 this statutory acknowledgement does not affect the lawful rights or interests of a person who is not a party to the deed of settlement.

#### Limitation of rights

Under section 61 and except as expressly provided in subpart 3 of Part 2 this statutory acknowledgement does not have the effect of granting, creating, or providing evidence of an estate or interest in, or rights relating to Tangitu Conservation Area and Miro Scenic Reserve.

#### Crown not precluded from granting other statutory acknowledgement

Under section 58 the Crown is not precluded from providing a statutory acknowledgement to persons other than Ngāti Mutunga or the trustees with respect to Tangitu Conservation Area and Miro Scenic Reserve.

## Statutory acknowledgement for Onaero River

#### Statutory area

The area to which this statutory acknowledgement applies is the area known as Onaero River, the general location of which is indicated on the map below.

#### Preamble

Under section 48, the Crown acknowledges the statement by Ngāti Mutunga of the cultural, spiritual, historical, and traditional association of Ngāti Mutunga with Onaero River set out below.

# Cultural, spiritual, historical, and traditional association of Ngāti Mutunga with Onaero River

The traditions of Ngāti Mutunga illustrate the cultural, historical and spiritual association of Ngāti Mutunga to the Onaero River. For Ngāti Mutunga, traditions such as these represent the links between the world of the gods and present generations. These histories reinforce tribal identify, connection and continuity between generations and confirm the importance of the Onaero River to Ngāti Mutunga.

The Onaero River was important to Ngāti Uenuku (also known as Ngāti Tupawhenua). Ruaoneone had Ruawahia and from Ruawahia came Uenuku, the ancestor of Ngāti Uenuku. Kaitangata also has a strong association with the Onaero River.

Puketapu and Pukemiro pā are situated at the mouth of the river. Other pā along the banks of the Onaero River include Pukemapou, Moerangi, Te Ngaio, Tikorangi, Kaitangata and Ruahine which are all located upstream. Pukemapou was the home of Uenuku's two grandsons Pouwhakarangona and Poutitia. Pourangahau was the name of their famous whata kai.

Ngāti Mutunga utilised the entire length of the Onaero River for food gathering. The mouth of the river provided a plentiful supply of pipi, pūpū (cats eyes), pātiki (flounder), kahawai and other fish. Inanga (whitebait) were caught along the banks of the river. Tuna (eel) and piharau (lamprey eel) were caught in the upper reaches of the river. Piharau (lamprey eel) were caught using whakaparu which was a technique developed by placing rarauhe (bracken fern) in therapids of the river in times of flood.

Ngāti Mutunga people have used the Onaero River to access sacred sites along its banks. The Onaero River and its banks have been occupied by the ancestors of Ngāti Mutunga since before the arrival of the Tokomaru and Tahatuna waka. The Onaero River was a spiritual force for the ancestors of Ngāti Mutunga and remains so today.

The tūpuna had considerable knowledge of whakapapa, traditional trails and tauranga waka, places for gathering kai and other taonga, ways in which to use the resources of the Onaero River, the relationship of people with the river and their dependence on it, and tikanga for the proper and sustainable utilisation of resources. All of these values remain important to the people of Ngāti Mutunga today.

All elements of the natural environment possess a life force and all forms of life are related. Mauri is a critical element of the spiritual relationship of Ngāti Mutunga whanui to the Onaero River. The Onaero River has always been an integral part of the social, spiritual and physical lifestyle of the Ngāti Mutunga people. There are specific areas of the Onaero River that Ngāti Mutunga people would bathe in when they were sick. The river was also used for baptising babies.

#### Purposes of statutory acknowledgement

Under section 49, the only purposes of this statutory acknowledgement are-

- to require consent authorities, the Environment Court, or the Historic Places Trust to have regard to the statutory acknowledgements in relation to Onaero River within the area of interest as provided for in sections 50 to 52; and
- (b) to require relevant consent authorities to forward summaries of resource consent applications to the trustees, as provided for in section 54; and
- to enable the trustees and a member of Ngāti Mutunga to cite the statutory acknowledgement as evidence of the association of Ngāti Mutunga with Onaero River within the area of interest as provided for in section 55.

# Exercise of powers and performance of functions and duties not affected

Under section 59 -

- (1) Except as expressly provided in this subpart,--
  - this statutory acknowledgement does not affect, and is not to be taken into account by, a person exercising a power or performing a function or duty under a statute, regulation, or bylaw:
  - (b) no person, in considering a matter or making a decision or recommendation under a statute, regulation, or bylaw may give greater or lesser weight to the association of Ngāti Mutunga with Onaero River within the area of interest (as described in the relevant statutory acknowledgement) than that person would give under the relevant statute, regulation, or bylaw if this statutory acknowledgement did not exist in respect of Onaero River.
- (2) Subsection (1)(b) does not affect the operation of subsection (1)(a).

#### **Rights not affected**

Under section 60 and except as expressly provided in subpart 3 of Part 2 this statutory acknowledgement does not affect the lawful rights or interests of a person who is not a party to the deed of settlement.

#### Limitation of rights

Under section 61 and except as expressly provided in subpart 3 of Part 2 this statutory acknowledgement does not have the effect of granting, creating, or providing evidence of an estate or interest in, or rights relating to Onaero River.

#### Crown not precluded from granting other statutory acknowledgement

Under section 58 the Crown is not precluded from providing a statutory acknowledgement to persons other than Ngāti Mutunga or the trustees with respect to Onaero River.

### Statutory acknowledgement for Urenui River

#### Statutory area

The area to which this statutory acknowledgement applies is the area known as Urenui River, the general location of which is indicated on the map below.

#### Preamble

Under section 48, the Crown acknowledges the statement by Ngāti Mutunga of the cultural, spiritual, historical, and traditional association of Ngāti Mutunga with Urenui River set out below.

# Cultural, spiritual, historical, and traditional association of Ngāti Mutunga with Urenui River

The traditions of Ngāti Mutunga illustrate the cultural, historical and spiritual association of Ngāti Mutunga to the Urenui River. For Ngāti Mutunga, traditions such as these represent the links between the world of the gods and present generations. These histories reinforce tribal identify, connection and continuity between generations and confirm the importance of the Urenui River to Ngāti Mutunga.

The name Urenui derives from Tu-Urenui the son of Manaia who commanded the Tahatuna waka. Upon landing Manaia named the river after his son Tu-Urenui as an acknowledgement of his mana in the area. Upon his arrival the descendants of Pohokura and Pukearuhe were residing in the area. The river was also known as Te Wai o Kura. Kura

was the ancestor of the Ngāti Kura hapū who in prior times occupied this area. This name is depicted in the Ngāti Mutunga pepeha:

Mai Te Wai o Mihirau (Mimi River) ki Te Wai o Kuranui (Urenui), koia tera ko te whakararunga taniwha

The Urenui River has been a treasured taonga and resource of Ngāti Mutunga. Traditionally the Urenui River and, in times past, the associated wetland area have been a source of food as well as a communication waterway.

The people of Ngāti Mutunga lived in many pā located along the banks of the Urenui River. The Urenui River was referred to as "he wai here Taniwha this figurative expression was used because of the large number of pā along the banks of the river. These pā included Pihanga, Pohokura, Maruehi, Urenui, Kumarakaiamo, Ohaoko, Pa-oneone, Moeariki, Horopapa, Te Kawa, Pa-wawa, Otumoana, Orongowhiro, Okoki, Pukewhakamaru and Tutumanuka. The riverbanks thus became the respository of many koiwi tangata.

Ngāti Mutunga utilized the entire length of the Urenui River for food gathering. The mouth of the river provided a plentiful supply of kutae (mussels), pipi, and pūpū (cats eye). Patiki (flounder) kahawai and other fish were caught throughout the year depending on the tide and the moon. Inanga (whitebait) were caught by the kete full. Tuna (eel) and piharau (lamprey eel) were caught in the upper reaches of the river. Piharau were caught using whakaparu, which was a technique developed by placing rarauhe (bracken fern) in the rapids of the river in times of flood.

Ngāti Mutunga people have used the Urenui River to access sacred sites along its banks. The Urenui River and its banks have been occupied by the ancestors of Ngāti Mutunga since before the arrival of the Tokomaru and Tahatuna. Such ancestors included the descendants of Tokatea. The Urenui River was a spiritual force for the ancestors of Ngāti Mutunga and remains so today.

The tūpuna had considerable knowledge of whakapapa, traditional trails and tauranga waka, places for gathering kai and other taonga, ways in which to use the resources of the Urenui River, the relationship of the people with the river and their dependence on it, and tikanga for the proper and sustainable utilization of resources. All of these values remain important to Ngāti Mutunga today.

All elements of the natural environment possess a life force and all forms of life are related. Māui is a critical element of the spiritual relationship of Ngāti Mutunga to the Urenui River. Ngāti Mutunga also used the Urenui River for baptizing babies. When members of Ngāti Mutunga were sick or had skin problems they were taken to the river to be healed. The Urenui River has always been an integral part of the social, spiritual and physical lifestyles of Ngāti Mutunga.

#### Purposes of statutory acknowledgement

Under section 49, the only purposes of this statutory acknowledgement are-

- to require consent authorities, the Environment Court, or the Historic Places Trust to have regard to the statutory acknowledgements in relation to Urenui River within the area of interest as provided for in sections 50 to 52; and
- (b) to require relevant consent authorities to forward summaries of resource consent applications to the trustees, as provided for in section 54; and
- to enable the trustees and a member of Ngāti Mutunga to cite the statutory acknowledgement as evidence of the association of Ngāti Mutunga with Urenui River within the area of interest as provided for in section 55.

#### **Exercise of powers and performance of functions and duties not affected** Under section 59 –

- (1) Except as expressly provided in this subpart,--
  - this statutory acknowledgement does not affect, and is not to be taken into account by, a person exercising a power or performing a function or duty under a statute, regulation, or bylaw:
  - (b) no person, in considering a matter or making a decision or recommendation under a statute, regulation, or bylaw may give greater or lesser weight to the association of Ngāti Mutunga with Urenui River within the area of interest (as described in the relevant statutory acknowledgement) than that person would give under the relevant statute, regulation, or bylaw if this statutory acknowledgement did not exist in respect of Urenui River.
- (2) Subsection (1)(b) does not affect the operation of subsection (1)(a).

#### **Rights not affected**

Under section 60 and except as expressly provided in subpart 3 of Part 2 this statutory acknowledgement does not affect the lawful rights or interests of a person who is not a party to the deed of settlement.

#### Limitation of rights

Under section 61 and except as expressly provided in subpart 3 of Part 2 this statutory acknowledgement does not have the effect of granting, creating, or providing evidence of an estate or interest in, or rights relating to Urenui River.

#### Crown not precluded from granting other statutory acknowledgement

Under section 58 the Crown is not precluded from providing a statutory acknowledgement to persons other than Ngāti Mutunga or the trustees with respect to Urenui River.

# Statutory acknowledgement for Waitara River within the area of interest

#### Statutory area

The area to which this statutory acknowledgement applies is the area known as Waitara River within the area of interest, the general location of which is indicated on the map below.

#### Preamble

Under section 48, the Crown acknowledges the statement by Ngāti Mutunga of the cultural, spiritual, historical, and traditional association of Ngāti Mutunga with Waitara River within the area of interest set out below.

# Cultural, spiritual, historical, and traditional association of Ngāti Mutunga with Waitara River within the area of interest

The traditions of Ngāti Mutunga illustrate the cultural, historical and spiritual association of Ngāti Mutunga to the Waitara River within the Area of interest. For Ngāti Mutunga, traditions such as these represent the links between the world of the gods and present generations. These histories reinforce tribal identify, connection and continuity between generations and confirm the importance of the Waitara River within the Area of interest to Ngāti Mutunga.

The Waitara River takes its name from Te Whaitara-nui-ā-Wharematangi-i-te-kimi-i-tanamatua-i-ā-Ngarue. The Waitara River is important to Ngāti Mutunga as a boundary marker between Ngāti Mutunga and Ngāti Maru-Wharanui.

#### Purposes of statutory acknowledgement

Under section 49, the only purposes of this statutory acknowledgement are-

- require consent authorities, the Environment Court, or the Historic Places Trust to have regard to the statutory acknowledgements in relation to Waitara River within the area of interest as provided for in sections 50 to 52; and
- (b) to require relevant consent authorities to forward summaries of resource consent applications to the trustees, as provided for in section 54; and
- to enable the trustees and a member of Ngāti Mutunga to cite the statutory acknowledgement as evidence of the association of Ngāti Mutunga with Waitara River within the area of interest as provided for in section 55.

#### **Exercise of powers and performance of functions and duties not affected** Under section 59 –

- (1) Except as expressly provided in this subpart,--
  - this statutory acknowledgement does not affect, and is not to be taken into account by, a person exercising a power or performing a function or duty under a statute, regulation, or bylaw:
  - (b) no person, in considering a matter or making a decision or recommendation under a statute, regulation, or bylaw may give greater or lesser weight to the association of Ngāti Mutunga with Waitara River within the area of interest (as described in the relevant statutory acknowledgement) than that person would give under the relevant statute, regulation, or bylaw if this statutory acknowledgement did not exist in respect of Waitara River within the area of interest.
- (2) Subsection (1)(b) does not affect the operation of subsection (1)(a).

#### **Rights not affected**

Under section 60 and except as expressly provided in subpart 3 of Part 2 this statutory acknowledgement does not affect the lawful rights or interests of a person who is not a party to the deed of settlement.

#### Limitation of rights

Under section 61 and except as expressly provided in subpart 3 of Part 2 this statutory acknowledgement does not have the effect of granting, creating, or providing evidence of an estate or interest in, or rights relating to Waitara River within the area of interest.

#### Crown not precluded from granting other statutory acknowledgement

Under section 58 the Crown is not precluded from providing a statutory acknowledgement to persons other than Ngāti Mutunga or the trustees with respect to Waitara River within the area of interest.

# Statutory acknowledgement for Mimi River within the area of interest

#### Statutory area

The area to which this statutory acknowledgement applies is the area known as Mimi River within the area of interest, the general location of which is indicated on the map below.

#### Preamble

Under section 48, the Crown acknowledges the statement by Ngāti Mutunga of the cultural, spiritual, historical, and traditional association of Ngāti Mutunga with Mimi River within the area of interest set out below.

# Cultural, spiritual, historical, and traditional association of Ngāti Mutunga with Mimi River within the area of interest

The traditions of Ngāti Mutunga illustrate the cultural, historical and spiritual association of Ngāti Mutunga to the Mimi River within the Area of interest. For Ngāti Mutunga, traditions such as these represent the links between the world of the gods and present generations. These histories reinforce tribal identify, connection and continuity between generations and confirm the importance of the Mimi River within the area of interest to Ngāti Mutunga.

The tūpuna had considerable knowledge of whakapapa, traditional trails and tauranga waka, places for gathering kai and other taonga, ways in which to use the resources of the Mimi River, the relationship of people with the river and their dependence on it, and tikanga for the proper and sustainable utilisation of resources. All of these values remain important to the people of Ngāti Mutunga today.

The full name of the Mimi River is Mimitangiatua. The river was also known as Te Wai o Mihirau. Mihirau was an ancestress of the Te Kekerewai hapū and was a prominent women of her time. The name Te Wai o Mihirau is referred to in the Ngāti Mutunga pepeha:

Mai Te Wai o Mihirau (Mimi River) ki Te Wai o Kuranui (Urenui), koia tera ko te whakararunganui taniwha

There are a number of pā and kāinga located along the banks of the Mimi River. These include Mimi-Papahutiwai, Omihi, Arapawanui, Oropapa, Pukekohe, Toki-kinikini and Tupari. There were also a number of taupā (cultivations along the banks of the river.

Arapawanui was the pāof Mutunga's famous grandsons Tukutahi and Rehetaia. They were both celebrated warriors, especially Rehetaia who took the stronghold of Kohangamouku belonging to Ngāti Mutunga's southern neighbours Ngāti Rahiri.

The Mimi River and associated huhi (swampy valleys), ngahere (large swamps) and repo (muddy swamps) were used by Ngāti Mutunga to preserve taonga. The practice of keeping wooden taonga in swamps was a general practice of the Ngāti Mutunga people.

The Mimi River has nourished the people of Ngāti Mutunga for centuries. Pipi, Pūpū (cats eye), tio (oyster) and pātiki (flounder) were found in abundance at the mouth of the river. Inanga (whitebait) were caught all along the banks of the river.

The Mimi River has always been an integral part of the social, spiritual and physical lifestyle of the Ngāti Mutunga people. Ngāti Mutunga also used the Mimi River for baptizing babies. When members of Ngāti Mutunga were sick or had skin problems they were taken to the river to be healed.

All elements of the natural environment possess a life force and all forms of life are related. Mauri is a critical element of the spiritual relationship of Ngāti Mutunga whanau to the Mimi River.

To the people of Ngāti Mutunga, all the rivers and their respective valleys are of the utmost importance because of their physical, spiritual and social significance in the past, present and future.

#### Purposes of statutory acknowledgement

Under section 49, the only purposes of this statutory acknowledgement are-

- to require consent authorities, the Environment Court, or the Historic Places Trust to have regard to the statutory acknowledgements in relation to Mimi River within the area of interest as provided for in sections 50 to 52; and
- (b) to require relevant consent authorities to forward summaries of resource consent applications to the trustees, as provided for in section 54; and
- (c) to enable the trustees and a member of Ngāti Mutunga to cite the statutory acknowledgement as evidence of the association of Ngāti Mutunga with Mimi River within the area of interest as provided for in section 55.

297

#### **Exercise of powers and performance of functions and duties not affected** Under section 59 –

- (1) Except as expressly provided in this subpart,--
  - (a) this statutory acknowledgement does not affect, and is not to be taken into account by, a person exercising a power or performing a function or duty under a statute, regulation, or bylaw:
  - (b) no person, in considering a matter or making a decision or recommendation under a statute, regulation, or bylaw may give greater or lesser weight to the association of Ngāti Mutunga with Mimi River within the area of interest (as described in the relevant statutory acknowledgement) than that person would give under the relevant statute, regulation, or bylaw if this statutory acknowledgement did not exist in respect of Mimi River within the area of interest.

(2) Subsection (1)(b) does not affect the operation of subsection (1)(a).

#### **Rights not affected**

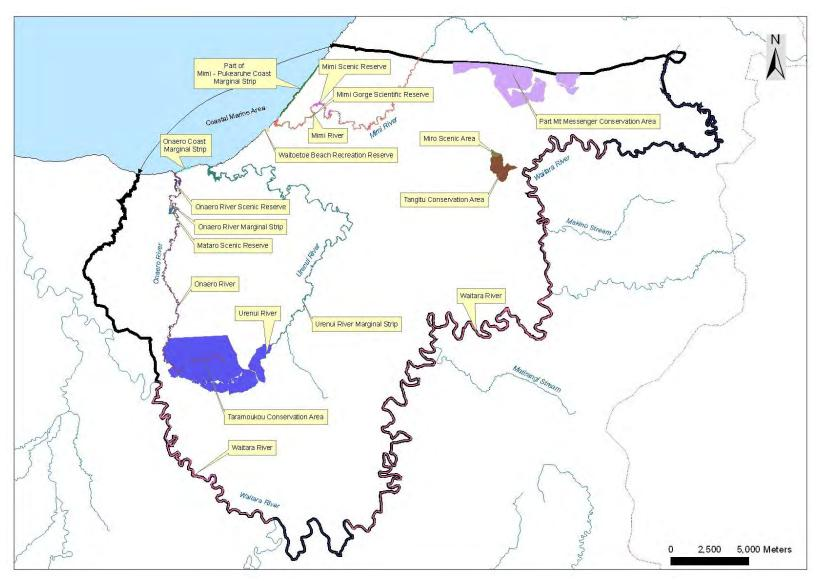
Under section 60 and except as expressly provided in subpart 3 of Part 2 this statutory acknowledgement does not affect the lawful rights or interests of a person who is not a party to the deed of settlement.

#### Limitation of rights

Under section 61 and except as expressly provided in subpart 3 of Part 2 this statutory acknowledgement does not have the effect of granting, creating, or providing evidence of an estate or interest in, or rights relating to Mimi River within the area of interest.

#### Crown not precluded from granting other statutory acknowledgement

Under section 58 the Crown is not precluded from providing a statutory acknowledgement to persons other than Ngāti Mutunga or the trustees with respect to Mimi River within the area of interest.



Location of statutory acknowledgements for Ngāti Mutunga

# Appendix 2E: Taranaki statutory acknowledgements

## 1. Attachment to the Coastal Plan for Taranaki

In accordance with Section 93 of the Taranaki Claims Settlement Act 2003, information recording statutory acknowledgements is hereby attached to the Coastal Plan for Taranaki. The information includes relevant provisions of Subpart 5 of Part 5 of the Taranaki Claims Settlement Act 2003 in full, the description of the statutory area and the statement of association as recorded in the statutory acknowledgements.

# 2. Statutory acknowledgements

The statutory acknowledgements are:

- Statutory Acknowledgement for Otoki Gorge Scenic Reserve (Schedule 5 Ngāti Ruanui Claims Settlement Act 2003)
- Statutory Acknowledgement for Te Moananui A Kupe O Ngāti Ruanui (Schedule 6 Ngāti Ruanui Claims Settlement Act 2003)
- Statutory Acknowledgement for Tāngāhoe River (Schedule 7 Ngāti Ruanui Claims Settlement Act 2003)
- Statutory Acknowledgement for Whenuakura River (Schedule 8 Ngāti Ruanui Claims Settlement Act 2003)
- Statutory Acknowledgement for Pātea River (Schedule 9 Ngāti Ruanui Claims Settlement Act 2003).

The statements of association of Taranaki lwi are set out below. These are statements of Taranaki lwi's particular cultural, spiritual, historical and traditional association with identified areas.

### Coastal marine area

The statements of association of Taranaki lwi are set out below. These are statements of Taranaki lwi's particular cultural, spiritual, historical and traditional association with identified areas.

Statutory Area	Location
Taranaki lwi coastal marine area	(as shown on deed plan OTS-053-55

The following statement of association by Taranaki lwi applies to the above statutory area.

Taranaki lwi exercise mana whenua and mana moana from Paritutu in the north around the western coast of Taranaki Maunga to Rāwa o Turi stream in the south and from these boundary points out to the outer extent of the exclusive economic zone.

The traditions of Taranaki Iwi illustrate the ancestral, cultural, historical and spiritual association of Taranaki Iwi to the coastal marine area within the Taranaki Iwi rohe ("**Coastal Marine Area**"). The seas that bound the Coastal Marine Area are known by Taranaki Iwi as Ngā Tai a Kupe (the shores and tides of Kupe). The coastal lands that incline into the sea are of high importance to Taranaki Iwi and contain kāinga (villages), pā (fortified villages), pūkāwa (reefs) for the gathering of mātaitai (seafood), tauranga waka or awa waka (boat channels), tauranga ika (fishing grounds) and mouri kōhatu (stone imbued with spiritual significance). The importance of these areas reinforces the Taranaki Iwi tribal identity and provides a continuous connection between those Taranaki Iwi ancestors that occupied and utilised these areas.

Prior to the proclamation and enforcement of the confiscation of lands within the Taranaki lwi rohe (area of interest), Taranaki lwi hapū occupied, cultivated, fished, harvested and gathered mataitai in the Coastal Marine Area. The entire shoreline from Paritūtū to the Rāwa o Turi was critical to daily life such as fishing, food gathering, cultivations and ceremonies. The sea and coastal reefs provided a staple food source with fertile volcanic soils providing excellent growing conditions for large community cultivations. Food preparation and harvesting was ultimately dependant on the lunar calendar that controlled tides and other environmental conditions, but the best times for gathering and harvesting are known by Taranaki lwi as Ngā Tai o Mākiri (the tides of Mākiri). These generally occur in March and September.

The small boulder reefs are possibly one of the most unique features of the Taranaki lwi coastline providing special habitat for all matters of marine life. Resources found along the extent of the coastline of Ngā Tai a Kupe provide Taranaki lwi with a constant supply of food. The reefs provide pāua (abalone), kina (sea urchin), kōura (crayfish), kūkū (mussels), pūpū (mollusc), ngākihi (limpets), pāpaka (crab), toretore (sea anemone) and many other

reef species, while tāmure (snapper), kahawai, pātiki (flounder), mako (shark) and other fish are also caught along the coastline in nets and on fishing lines.

Also evident in the reefs are the monolithic tauranga waka or awa waka where large boulders were moved aside by hand to create channels in the reef. These provided access to offshore fishing grounds and prevented boats from being smashed onto rocks by the heavy surf. Large kāinga were also built around the tauranga waka providing Taranaki lwi hapū with the infrastructure for efficient fishing operations. Whenever possible, fishing nets were also set in the tauranga waka. Fishing also took the form of separate, smaller pool like structures, or tauranga ika. They were baited and had a small opening on the seaward end of the structure to attract fish. On an incoming tide fish would enter the pools to feed and would then be chased out to be caught by a net placed over the small entranceway.

Taranaki lwi oral traditions recount that in former times, the extent of large boulder reefs in the central part of Taranaki lwi was much larger than those seen today. The large sandy areas in the central part of the Taranaki lwi rohe is an occurrence attributed to Mangohuruhuru. Mangohuruhuru was from the South Island and was bought here by Taranaki lwi rangatira Pōtikiroa and his wife Puna-te-rito, who was Mangohuruhuru's daughter. Mangohuruhuru settled on the coastal strip between Tipoka and Wairua and built a house there called Te Tapere o Tūtahi. However, the large rocky Taranaki coastline was foreign to him and he longed for the widespread sandy beaches of his homeland. He warned Taranaki lwi and told them he was calling the sands of Tangaroa. This phenomenon came as a large tsunami and totally buried Mangohuruhuru and his kāinga. His final words to Taranaki lwi were:

'ka oti taku koha ki a koutou e ngā iwi nei, ko ahau anō hei papa mō taku mahi, hei papa anō hoki mō koutou - This will be my parting gift for you all, that it will come at the cost of my life, but will provide a future foundation'

The sands brought by Mangohuruhuru continue to provide excellent growing conditions for many of the low lying seaside kāinga within the central part of the Taranaki lwi rohe.

The Coastal Marine Area was also the main highway for many Taranaki lwi uri (descendants) when travelling between communities, as most of the coastal lands were free of the thick bush found a little higher towards the mountain. Coastal boundary stones and mouri kōhatu are another unique cultural feature within the Taranaki lwi rohe and they form a highly distinctive group, not commonly found elsewhere in the country. Many of these were invariably carved with petroglyphs in spiral form and were often located in accessible areas, within pā earthworks and open country. However, most of them were nestled in the reef on the seashore alongside tauranga waka, tauranga ika, pūkāwa, pūaha (river mouths) and below or adjacent to well-known pā sites.

Tahu and Turi the twin kaitiaki (guardians) mark the mouth of the Tapuae River, Te Pou o Tamaahua in Ōākura, Te Toka a Rauhoto (originally located a little inland on the south side Hangātāhua River mouth) Opu Opu (also a tauranga waka and tauranga ika) in the bay off Te Whanganui Reserve, Kaimaora, Tuha, Tokaroa and Omanu in the reefs at Rahotū and Matirawhati the stone boundary marker between Ngāti Haua (a hapū of Ngāruahine) and Taranaki Iwi on the reef of the Rāwa o Turi river mouth. These mouri kōhatu continue to be revered by Taranaki Iwi hapū.

Although access to many areas along the Coastal Marine Area was discontinued as a consequence of confiscation, Taranaki lwi have continued to exercise custodianship over those areas accessible to Taranaki lwi. Many Taranaki lwi hapū have imposed rāhui (temporary restrictions) over sites, restricting the taking of kūkū, kina, pāua and other mātaitai. Proper and sustainable management of the Coastal Marine Area has always been at the heart of the relationship between Taranaki lwi and the Taranaki lwi coastline.

The names of some of the Taranaki lwi Coastal Marine Area sites of significance such as pūkāwa, tauranga ika and tauranga waka are listed in Appendix A.

#### Appendix A

From Paritutu to the Oākura River		
Name of site	Classification	lwi interests
Paritūtū	He maunga (mountain)	Te <b>Ā</b> tiawa
Motu-o-Tamatea	He moutere (island)	Te <b>Ā</b> tiawa
Tokatapu	He moutere	Te <b>Ā</b> tiawa
Koruanga	He moutere	Te <b>Ā</b> tiawa
Waikaranga	He moutere	Te <b>Ā</b> tiawa
Tokamapuna	He moutere	Te <b>Ā</b> tiawa
Motumahanga	He moutere	Te <b>Ā</b> tiawa
Moturoa	He moutere	Te <b>Ā</b> tiawa
Mataora	He moutere	Te <b>Ā</b> tiawa
Pararaki	He moutere	Te <b>Ā</b> tiawa
Ōnukutaipari	He oneroa (long stretch of beach)	Te <b>Ā</b> tiawa
Te Parapara	He urupā/ He onepū (burial ground/sandy dune)	
Waioratoki (Waiorotoki)	He p <b>ū</b> k <b>ā</b> wa (reef)	
Papataniwha	He p <b>ūkā</b> wa	

	From Paritutu to the Oākura River	
Name of site	Classification	Iwi interests
Ōmata	He p <b>ūkā</b> wa / He k <b>ā</b> inga (reef/ <i>village</i> )	
Tokatapu	He p <b>ū</b> k <b>ā</b> wa	
Kapowairua	He p <b>ū</b> k <b>ā</b> wa	
Te Papahineroa	He p <b>ū</b> k <b>ā</b> wa	
Omuna	He pā (fortified village)	
Haurangi	He k <b>ā</b> inga	
Ōtete	He <b>pā</b>	
Huataua	He k <b>ā</b> inga	
Rangiuru	He k <b>ā</b> inga	
Paerewa	He k <b>ā</b> inga	
Ng <b>ā</b> tokat <b>ū</b> rua	He p <b>ū</b> k <b>ā</b> wa	
Te Arawaire	He p <b>ū</b> k <b>ā</b> wa	
Wāhitere	He p <b>ū</b> k <b>ā</b> wa	
Tarakatea	He p <b>ū</b> k <b>ā</b> wa	
K <b>ā</b> whiaiti	He <b>pā</b> / He k <b>ā</b> inga	
Te Awahahae	He pā	
Tauwhare	He p <b>ū</b> k <b>ā</b> wa	
Kereata	He p <b>ū</b> k <b>ā</b> wa	
Ko Hinetaupea	He p <b>ū</b> k <b>ā</b> wa	
Kekeorangi	He p <b>ā</b>	
Waikukakuka	He tauranga waka (boat channel)	
Ōmuna	He pā	
Tokataratara	He p <b>ū</b> k <b>ā</b> wa	
Te Kahakaha	He k <b>ā</b> inga	
Oruarire	He p <b>ū</b> k <b>ā</b> wa	

From the Oākura River to Hangatahua River		
Name of site	Classification	lwi interests
Okorotua	He k <b>ā</b> inga/ He p <b>ā</b>	
Te Ruatahi	He oneroa	
Te Patunga	He oneroa	
Te Ahu a Tama	He oneroa	

	From the Oākura River to Hangatahua River	
Name of site	Classification	lwi interests
Ahipaka	He k <b>ā</b> inga	
Pukeariki	He k <b>ā</b> inga	
Te Ruaatumanu	He p <b>ū</b> k <b>ā</b> wa	
Oau	He p <b>ā</b> / He k <b>ā</b> inga	
Hāhāwai	He k <b>ā</b> inga	
Ōraukawa	He p <b>ūkā</b> wa	
Te Pangaterangi	He k <b>ā</b> inga	
Tūrakitoa	He k <b>ā</b> inga	
Hauranga	He p <b>ā</b>	
Ūpoko ngāruru	He k <b>ā</b> inga / He p <b>ū</b> k <b>ā</b> wa	
Te Wahanga	He p <b>ūkā</b> wa	
Te Mutu	He p <b>ū</b> k <b>ā</b> wa	
Poatamakino	He p <b>ū</b> k <b>ā</b> wa	
Te Rapa	He p <b>ūkā</b> wa	
Kaipāpaka	He p <b>ū</b> k <b>ā</b> wa	
Te Waiho	He p <b>ūkā</b> wa	
Kohoki	He p <b>ū</b> k <b>ā</b> wa	
Tarare	He p <b>ū</b> k <b>ā</b> wa	
Puketahu	He p <b>ū</b> k <b>ā</b> wa	
Pirirata	He p <b>ūkā</b> wa	
Rataua	He k <b>ā</b> inga	
Moanatairi	He k <b>ā</b> inga / <b>He māra</b> ( <i>village / garden</i> )	
Pukehou	He k <b>ā</b> inga / He m <b>ā</b> ra	
Tataraimaka	He pā/ tauranga waka	
Haurapari	He k <b>ā</b> inga	
Puketehe	He k <b>ā</b> inga / He m <b>ā</b> ra	
Kaiwekaweka	He p <b>ū</b> k <b>ā</b> wa	
Tukitukipapa	He pā	
Maitahi	He kāinga / he tauranga waka / he pūkāwa	
Takaipakea	He k <b>ā</b> inga	
Waikoukou	He k <b>ā</b> inga	
Te Raroa	He k <b>ā</b> inga	
Tiroa	He k <b>ā</b> inga	

From the Oākura River to Hangatahua River		
Name of site	Classification	lwi interests
Huakiremu	He k <b>ā</b> inga	
Piritakini	He k <b>ā</b> inga	
Parawaha	He pa/ He k <b>ā</b> inga / He urup <b>ā</b>	
Kaihihi	He k <b>ā</b> inga	
Puketarata	He k <b>ā</b> inga	
Mounu Kahawai	Не р <b>ā</b>	
Totoaro	He huhi/ He repo (swamp/ marsh)	
Whareatea	He p <b>ā /</b> He k <b>ā</b> inga / He tauranga waka	

Hangatahua River to Kapoaiaia River		
Name of site	Classification	lwi interests
Whakapohau	He onep <b>ū</b>	
Ngātokamaomao	He tauranga waka	
Mokotunu	He k <b>ā</b> inga / He tauranga waka / He urup <b>ā</b> / He p <b>ū</b> k <b>ā</b> wa	
Taihua	He k <b>ā</b> inga / He tauranga waka / He urup <b>ā</b> / He p <b>ū</b> k <b>ā</b> wa	
Kaihamu	He k <b>a</b> inga	
Wareware	He k <b>a</b> inga	
Tuiraho	He k <b>ā</b> inga / He tauranga waka / He urup <b>ā</b> / He p <b>ū</b> k <b>ā</b> wa	
Warea Redoubt/Bradys Grave	He urup <b>ā</b>	
Warea	He k <b>a</b> inga	
Tarakihi	He k <b>a</b> inga / He tauranga waka	
Te Whanganui	He k <b>a</b> inga	
Те Ориори	He tauranga waka / He tauranga ika / He tokatūmoana	
Te Putatuap <b>ō</b>	He k <b>ā</b> inga / He p <b>ū</b> k <b>ā</b> wa	
Waikauri	He Tauranga ika	
Ihutangi	He k <b>ā</b> inga / He p <b>ū</b> k <b>ā</b> wa	
Okawa	He k <b>ā</b> inga / He p <b>ū</b> k <b>ā</b> wa	
Ikaroa	He k <b>ā</b> inga / He p <b>ū</b> k <b>ā</b> wa	
Te Mapua / Te Awaatuteangi	He tauranga waka / He Tauranga ika	

	Kapoaiaia River to Moutoti River	
Name of site	Classification	lwi interests
Mataurukuhia	He k <b>ā</b> inga / He p <b>ū</b> k <b>ā</b> wa	
Te Awa Akuaku	He tauranga waka	
Ko Manu	He tokatūmoana (rock of significance)	
Tipoka	He k <b>ā</b> inga / He tauranga waka /He m <b>ār</b> a	
Tokaroa	He tauranga waka /He p <b>ū</b> k <b>ā</b> wa	
Waitaha	He k <b>ā</b> inga / He p <b>ūkā</b> wa	
Wairua (Wairuangangana)	He k <b>ā</b> inga / He p <b>ū</b> k <b>ā</b> wa	
Ōtūkorewa	He k <b>ā</b> inga	
Kaimaora	He p <b>ūkā</b> wa	
Otamaariki	He p <b>ūkā</b> wa	
Aratetarai	He k <b>ā</b> inga	
Opoe	He p <b>ū</b> k <b>ā</b> wa	
Urupiki	He p <b>ū</b> k <b>ā</b> wa	
Tokapiko	He whanga / He p <b>ū</b> k <b>ā</b> wa	
Owhae	He p <b>ūkā</b> wa	
Pukerimu	He k <b>ā</b> inga	
Papanui	He p <b>ū</b> k <b>ā</b> wa	
Okopiri (Okopere)	He k <b>ā</b> inga	
Kapukapu	He p <b>ūkā</b> wa	
Okahu	He p <b>ūkā</b> wa	
Kairoa	He urup <b>ā</b>	
Matawhero	He whanga/ He p <b>ū</b> k <b>ā</b> wa ( <i>bay / reef</i> )	
Orapa	He p <b>ūkā</b> wa	
Taupata	He p <b>ūkā</b> wa	
Patarakini	He p <b>ūkā</b> wa	
Opokere	He p <b>ūkā</b> wa	
Oraukawa	He k <b>ā</b> inga / He tauranga waka / He p <b>ū</b> k <b>ā</b> wa	
Ōtūwhenua	He k <b>ā</b> inga	
Te Kuta	He p <b>ūkā</b> wa	
Awawaroa	He p <b>ūkā</b> wa	
Tangihāpu	He p <b>ūkā</b> wa	
Te Karangi	He p <b>ūkā</b> wa	

	Kapoaiaia River to Moutoti River	
Name of site	Classification	lwi interests
Paparoa	He urup <b>ā</b>	
Moutoti River to R <b>ā</b> wa O Tu	uri River	
Name of site	Classification	lwi interests
Moutoti	He tauranga waka	
Pukawa	He p <b>ūkā</b> wa	
Waitakiato	He k <b>ā</b> inga / He tauranga waka	
Ōtūparaharore	He p <b>ūkā</b> wa	
Pukeariki	He k <b>ā</b> inga	
Kaiaho	He rua taniwha ( <i>taniwha lair</i> )	
Ng <b>ā</b> motu	He p <b>ūkā</b> wa	
Te Tuahu	He urup <b>ā</b>	
Waiwiri	He tauranga waka / He p <b>ū</b> k <b>ā</b> wa	
Arawhata	He tauranga waka / He p <b>ū</b> k <b>ā</b> wa	
Otahi (Te Namu)	He tauranga waka / He p <b>ūkā</b> wa	
Taura harakeke	He tauranga waka	
Te Namu Iti	He p <b>ā</b> / He k <b>ā</b> inga	
Te Namu	He p <b>ā</b> / He urup <b>ā</b>	
Te Moua	He k <b>ā</b> inga	
T <b>ū</b> kapo	He k <b>ā</b> inga	
Taumatakahawai	He p <b>ū</b> k <b>ā</b> wa / He p <b>ā</b>	
Tukutukumanu	He k <b>ā</b> inga	
Matakaha	He p <b>ā</b> / He k <b>ā</b> inga	
Pukekohatu	He p <b>ā</b> /He k <b>ā</b> inga / He p <b>ū</b> k <b>ā</b> wa	
Mangahume	He p <b>ū</b> k <b>ā</b> wa	
Waiteika	He p <b>ū</b> k <b>ā</b> wa	
Hingaimotu	He k <b>ā</b> inga	
M <b>ā</b> taikahawai	He p <b>ā</b> /He k <b>ā</b> inga	
Kororanui	He roto ( <i>lake</i> )	Ng <b>ā</b> ruahine
Oruapea	He k <b>ā</b> inga	Ng <b>ā</b> ruahine
P <b>ū</b> hara te rangi	He p <b>ā</b>	Ng <b>ā</b> ruahine
Watino	He k <b>ā</b> inga	Ng <b>ā</b> ruahine
Papaka (Papakakatiro)	He p <b>ā /</b> He k <b>ā</b> inga	Ng <b>a</b> ruahine
Ōtūmatua	He p <b>ā /</b> He k <b>ā</b> inga / He p <b>ū</b> k <b>ā</b> wa	Ng <b>ā</b> ruahine

Kapoaiaia River to Moutoti River		
Name of site	Classification	lwi interests
Puketapu	He p <b>ū</b> k <b>ā</b> wa	Ng <b>ā</b> ruahine
Mangamaire	He p <b>ā /</b> He k <b>ā</b> inga	Ng <b>ā</b> ruahine
Kawatapu	He k <b>ā</b> inga / He p <b>ā</b>	Ng <b>ā</b> ruahine
Mataawa (Mataaho)	He p <b>ā</b>	Ng <b>ā</b> ruahine
Te Pou o Matirawhati	He tokatūmoana	Ng <b>ā</b> ruahine

#### WATERWAYS

Statutory Area	Location
Mangawarawara Stream Marginal Strip	(as shown on deed plan OTS-053-48)
Waiweranui Stream Marginal Strip	(as shown on deed plan OTS-053-56)
Tapuae Stream Marginal Strip	(as shown on deed plan OTS-053-54)
Pungarehu Marginal Strip	(as shown on deed plan OTS-053-52)
Otahi Stream No 1 Marginal Strip	(as shown on deed plan OTS-053-49)
Otahi Stream No 2 Marginal Strip	(as shown on deed plan OTS-053-50)
Heimama Stream Gravel Local Purpose Reserve	(as shown on deed plan OTS-053-46)
Ouri Stream Marginal Strip	(as shown on deed plan OTS-053-51)
Mangahume Stream Conservation Area	(as shown on deed plan OTS-053-32)
Waiongana Stream and its tributaries	(as shown on deed plan OTS-053-43)
Ngatoronui Stream and its tributaries	(as shown on deed plan OTS-053-33)
Oākura River and its tributaries	(as shown on deed plan OTS-053-34)
Warea River (Te Ikaparua) and its tributaries	(as shown on deed plan OTS-053-45)
Kapoaiaia Stream and its tributaries	(as shown on deed plan OTS-053-31)
Otahi Stream and its tributaries	(as shown on deed plan OTS-053-36)
Pungaereere Stream and its tributaries	(as shown on deed plan OTS-053-39)
Waiaua River and its tributaries	(as shown on deed plan OTS-053-41)
Mangahume Stream and its tributaries	(as shown on deed plan OTS-053-32)
Waiteika Stream and its tributaries	(as shown on deed plan OTS-053-44)
Taungatara Stream and its tributaries	(as shown on deed plan OTS-053-40)
Punehu Stream and its tributaries	(as shown on deed plan OTS-053-38)
Ouri Stream and its tributaries	(as shown on deed plan OTS-053-37)
Oeo Stream and its tributaries	(as shown on deed plan OTS-053-35)

The following statement of association by Taranaki lwi applies to the above statutory areas.

Taranaki lwi exercise mana whenua and mana moana from Paritūtū in the north around the western coast of Taranaki Maunga to Rawa o Turi stream in the south and from these boundary points out to the outer extent of the exclusive economic zone.

The traditions of Taranaki lwi confirm the ancestral, cultural, historical and spiritual importance of the waterways to Taranaki lwi within the Taranaki lwi rohe. The rivers and tributaries that bound and flow through the Taranaki lwi rohe (area of interest) are of high importance to Taranaki lwi, as many of them flow directly from Taranaki Maunga. These waterways contain adjacent kāinga (villages), pā (fortified villages), important sites for the gathering of kai (food), tauranga ika (fishing areas) and mouri kōhatu (stones imbued with spiritual significance). The importance of these waterways reinforces the Taranaki lwi tribal identity and provides a continuous connection between those ancestors that occupied and utilised these areas and their many deeds.

Waterways, rivers and streams within the Taranaki lwi rohe were and continue to be vital to the well-being, livelihood and lifestyle of Taranaki lwi communities. As kaitiaki (guardians), Taranaki lwi closely monitored their health and water quality to ensure there was an abundant source of food, materials and other resources to sustain their livelihoods. A diverse range of food sources, such as piharau (lamprey eel), tuna (eel), kōkopu (native trout), inanga (whitebait), kōaro (small spotted freshwater fish) and kōura (freshwater crayfish) were a staple harvest with large numbers of kahawai and pātiki (flounder) also caught on the river mouths along the Taranaki lwi coastline. Although access to many of the age old fishing spots for piharau has become a challenge, many are still caught in the months of June, July and August by Taranaki lwi families.

Relatively high rainfall up on the mountain quickly drains through these river systems, contributing to high water flows and the swift clearance of excessive sedimentation. This has resulted in, clean, clear water accessible to generations of Taranaki lwi. The river courses, waterfalls and pools were also ceremonial sites used for baptism and other forms of consecration including tohi (child dedication ceremony), pure (tapu removal ceremony) and hahunga (exhumation ceremony). The practice of hahunga involved the scraping and cleansing of bones after being laid on a whata (stage), or suspended from trees to allow for the decomposition of the flesh from the body. The bones were then painted with kököwai (red ochre) wrapped and interred in caves, some of these were on the banks of rivers on the plains while others were high up on the mountain. The natural resources along the edges of the rivers and large swamp systems commonly provided materials for everyday community life, waka (boats), housing, construction, medicine, food and clothing. Large

deposits of kōkōwai were also abundant in the river beds higher up on the mountain. Te Ahitītī was a famous Kōkōwai deposit located along the banks of the Hangatāhua River with other known sites on the Kaitake range and Waiwhakaiho River valley above Karakatonga Pā. These sites were fiercely guarded by Taranaki Iwi.

The waterways within the Taranaki Iwi rohe also traditionally provided the best access routes to inland cultivations and village sites further up on the mountain and the ranges. Some of these routes became celebrated and were conferred names that confirmed the importance of the places they led to. Te Arakaipaka was a route that followed the Pitoone, Timaru and Waiorehu streams up onto various sites on the Kaitake and Pouākai ranges. Tararua was another route that followed the Whenuariki Stream to Te Iringa, Pirongia, Pukeiti and Te Kōhatu on the Kaitake range. The Hangatāhua River was also a key route up onto the Ahukawakawa swamp basin. The Kapoaiaia River also provided a pathway for Taranaki Iwi hapū, Ngāti Haupoto. This began at Pukehāmoamoa (close to the Cape Lighthouse on the sea coast) and went to Te Umupua, Orokotehe, Te Ahitahutahu, Ongaonga and onto the Ahukawakawa Swamp where a whare was situated. The Ōkahu River was another well-known route to Te Apiti and onto Te Maru, a fortified pā high up on Taranaki Maunga. Te Maru Pā had extensive cultivations and satellite kāinga before it was attacked by Ngāpuhi and Waikato war parties in the early 1800's with great slaughter.

Taniwha also protected many of the rivers and waterways along the Taranaki lwi coast. Te Rongorangiataiki was resident along the Ōākura River along with the famed taniwha Tuiau of Matanehunehu, who was said to have caused a fishing tragedy at Mokotunu in the late 1800s. There was also Te Haiata, the taniwha who resided at Ngauhe, and Kaiaho on the Pungaereere and Ōāoiti streams. He would move from these two places from time to time to protect the people and the rivers. Taniwha are still revered by many Taranaki lwi families and form the basis of tikanga (practices) for which the sustainable harvesting and gathering of food for Taranaki lwi continues today.

The names of significant waterways within the Taranaki Iwi rohe are listed in Appendix B.

### Appendix B

# Taranaki lwi waterways

Waterway	Main tributaries	lwi interests
Herekawe Stream and its tributaries	Mangahererangi Stream	Te <b>Ā</b> tiawa
Te Hēnui Stream (Headwaters and Upper Reaches)	Pukekotahuna Stream	Te <b>Ā</b> tiawa
Huatoki Stream ( <i>Headwaters and Upper Reaches</i> )		Te <b>Ā</b> tiawa
Mangorei Stream (Headwaters and Upper Reaches)	Taruawakanga Stream Korito Stream Mangakarewarewa Stream	Te <b>Ā</b> tiawa
Mangamahoe Stream (Headwaters and Upper Reaches)		Te <b>Ā</b> tiawa
Waiwhakaiho River (Headwaters and Upper Reaches)	Mangakōtukutuku Stream Mangawarawara Stream Kokowai Stream Karakatonga Stream	Te <b>Ā</b> tiawa
Waiongana River ( <i>Headwaters and Upper</i> Reaches)	Waionganaiti Stream	Te <b>Ā</b> tiawa
Ngātoro Stream (Headwaters and Upper Reaches)		Te <b>Ā</b> tiawa
Ngātoronui Stream (Headwaters and Upper Reaches)		Te <b>Ā</b> tiawa
Piakau Stream (Headwaters and Upper Reaches)		Te <b>Ā</b> tiawa
Little Maketawa Stream (Headwaters and Upper Reaches)		Te <b>Ā</b> tiawa
Maketawa Stream (Headwaters and Upper reaches		Te <b>Ā</b> tiawa
Mangamāwhete Stream (Headwaters and Upper Reaches)		Te <b>Ā</b> tiawa
Waipuku Stream (Headwaters and Upper Reaches)		Te <b>Ā</b> tiawa

Waterway	Main tributaries	lwi interests
Waireka Stream and its tributaries	Wairere Stream	Te <b>Ā</b> tiawa
	Pirongia Stream	
Ökurukuru Stream and its tributaries	Paopaohaoanui Stream	
	Ngākara Stream	
Tapuae Stream and its tributaries	Ōraukawa Stream	
Ōākura River and its tributaries	Momona Stream	
	Kiri Stream	
Wairau Stream and its tributaries		
Waimoku Stream and its tributaries		
Ōtūpoto Stream and its tributaries		
Whenuariki Stream and its tributaries		
Timaru Stream and its tributaries		
Pitoone Stream and its tributaries		
Waiaua Stream		
Hurumangu Stream and its tributaries		
Katikara Stream and its tributaries		
Maitahi Stream and its tributaries	Moakura Stream	
Waikoukou Stream and its tributaries	Mangakino Stream	
Kaihihi Stream and its tributaries	Waihi Stream	
	Horomanga Stream	
Hangatahua (Stoney) River and its tributaries	Waikirikiri Stream	
Werekino Strem and its tributaries	Waitetarata Stream	
	Otaipane Stream	
	Waitapuae Stream	
Matanehunehu Stream and its tributaries		
Waiorongomai Stream and its tributaries		
Pūremunui Stream		
Waiweranui Stream and its tributaries		
Te Ikaparua (Warea) River and its tributaries	Whanganui Stream	
	Mangaone Stream	
	Waitekaure Stream	
	Te Mahau Stream	
	Oneroa Stream	
Kapoaiaia Stream and its tributaries	Wairere Stream	
	Waiohau Stream	

Waterway	Main tributaries	lwi interests
Otahi Stream and its tributaries	Moukoro Stream	
Waitotoroa Stream and its tributaries	Waiare(Waiari) Stream	
	Pehu Stream	
Waitaha Stream and its tributaries		
Pungaereere Stream and its tributaries	Rautini Stream	
Okahu Stream and its tributaries		
Manganui Stream		
Ōtūwhenua Stream		
Tangihāpū Stream		
Moutoti Stream and its tributaries	Maungahoki Stream	
	Waitakiato Stream	
<b>Daoiti Stream and its tributaries</b>		
<b>Daonui Stream and</b> its tributaries	Maunganui Stream	
	Teikiwanui Stream	
	Ngapirau Stream	
Arawhata Stream		
Ōkaweu Stream and its tributaries	Mouhanga Stream	
	Waikārewarewa Stream	
	Wai <b>ā</b> niwaniwa Stream	
Heimama Stream and its tributaries	Mangamutu Stream	
Otahi Stream and its tributaries		
Hihiwera Stream and its tributaries		
Waiaua River and its tributaries	Otaki Stream	
	Waipapa Stream	
Mangahume Stream and its tributaries		
Waiteika Stream and its tributaries	Ng <b>ā</b> rika Stream	
	Te Waka Stream	
Taungātara Stream and its tributaries	Rāhuitoetoe Stream	Ng <b>ā</b> ruahine
Pūnehu Stream and its tributaries	Mangatawa Stream	Ng <b>ā</b> ruahine
Ouri Stream and its tributaries	Waipaepaeiti Stream	Ng <b>ā</b> ruahine
Oeo Stream and its tributaries	Mangatoromiro Stream	Ng <b>ā</b> ruahine
	Waihi Stream	
Wahamoko Stream and its tributaries	Waimate Stream	Ng <b>ā</b> ruahine
Rāwa o Turi Stream and its tributaries		Ng <b>ā</b> ruahine

Statutory Area	Location
Ratapihipihi Scenic Reserve	(as shown on deed plan OTS-053-53)

Ratapihipihi area is of cultural, historical and spiritual significance to Taranaki lwi. Ratapihipihi takes its name from the extent of the growth of Rata in and around the area in former times. The domain reserve and surrounding area includes the following sites of significance: Ratapihipihi kāinga / pā, Te Rangihinga, Ongaruru, Rotokare, Kororako pā and Kaikākāriki. These pā and kāinga were widely occupied by Taranaki lwi and sections of Te Ātiawa.

In 1847, the wider Ratapihipihi area was designated one of two native reserves during the purchase of the Ōmata Block (4856 hectares) on 30th August 1847. As a designated Native Reserve (371 acres), Ratapihipihi then became the home of many Potikitaua and Ngāti Tairi people following their relocation from the seaside kāinga of Ōmata. Many people lived for a time at Ratapihipihi pā / kāinga located south west of the current Rotokare Lagoon. Subsequently, Ratapihipihi became a prominent village and settlement up until the 1860s when Crown and Māori conflict began and, on 4 September 1860, a powerful military, naval and militia force started out from New Plymouth under the command of Major-General Pratt and attacked the kāinga. The pā and surrounding cultivations were levelled and razed by fire.

In June 1872, Ihaia Porutu, Rōpata Ngārongomate, Henare Piti Porutu and Wiremu Rangiāwhio received a Crown Grant under the Native Reserves Act 1856 for 140 acres 1 rood 38 perches, being part Native Reserve No 5, Ratapihipihi. The grant was issued under the Native Reserves Act 1856.

On 29 May 1906, 50 acres of this grant was taken for scenic purposes under the Public Works Act 1905 and the Scenery Preservation Act 1903. On 2 April 1909, the Native Land Court ruled the Public Trustee pay six Māori owners £345 compensation.

# Appendix 2F: Ngāruahine statutory acknowledgements

## Attachment to the Coastal Plan for Taranaki

In accordance with Section 53 of the Ngāruahine Claims Settlement Act 2006, information recording statutory acknowledgements is hereby attached to the Coastal Plan for Taranaki. The information includes relevant provisions of Subpart 3 of Part 2 of the Ngāruahine Claims Settlement Act 2006, in full, the description of the statutory area and the statement of association as recorded in the statutory acknowledgements.

### Statutory acknowledgements

#### The statutory acknowledgements are:

The statements of association of Ngāruahine are set out below. These are statements of the particular cultural, spiritual, historical and traditional association of Ngāruahine with identified areas.

- Awatuna Stream and its tributaries (as shown on deed plan OTS-023–18);
- Inaha Stream and its tributaries (as shown on deed plan OTS-023–35);
- Kahouri Stream and its tributaries (as shown on deed plan OTS-023–36);
- Kapuni Stream and its tributaries (as shown on deed plan OTS-023-37);
- Kapuni Stream-Ohawe Marginal Strip (as shown on deed plan OTS-023-06);
- Kaupokonui-a-Turi (being Kaupokonui Recreation Reserve) (as shown on deed plan OTS-023–08);
- Kaupokonui-Manaia Marginal Strip (as shown on deed plan OTS-023–07);
- Kaupokonui Stream and its tributaries (as shown on deed plan OTS-023-19);
- Kaupokonui Stream Marginal Strip (as shown on deed plan OTS-023–12);
- Konini Stream and its tributaries (as shown on deed plan OTS-023–38);
- Manganui River and its tributaries (as shown on deed plan OTS-023–20);
- Mangarangi Stream and its tributaries (as shown on deed plan OTS-023–39);

- Mangatawa Stream and its tributaries (as shown on deed plan OTS-023-21);
- Mangatoki Stream and its tributaries (as shown on deed plan OTS-023–40);
- Mangatoromiro Stream and its tributaries (as shown on deed plan OTS-023-41);
- Mangawhero Stream and its tributaries (as shown on deed plan OTS-023–22);
- Mangawhero Stream Marginal Strip (as shown on deed plan OTS-023–13);
- Motumate Stream and its tributaries (as shown on deed plan OTS-023-42);
- Ngāruahine Coastal Marine Area (as shown on deed plan OTS-023–56);
- Oeo-Kaupokonui Marginal Strip (as shown on deed plan OTS-023–09);
- Oeo Stream and its tributaries (as shown on deed plan OTS-023-23);
- Ohawe-Hawera Marginal Strip (as shown on deed plan OTS-023–10);
- Omiti Stream and its tributaries (as shown on deed plan OTS-023-24);
- Opuhi Stream and its tributaries (as shown on deed plan OTS-023-43);
- Otakeho Stream and its tributaries (as shown on deed plan OTS-023-25);
- Ouri Stream and its tributaries (as shown on deed plan OTS-023–26);
- Ouri Stream Marginal Strip (as shown on deed plan OTS-023–14);
- Paetahi Stream and its tributaries (as shown on deed plan OTS-023–27);
- Pātea River and its tributaries (as shown on deed plan OTS-023-28);
- Piakau Stream and its tributaries (as shown on deed plan OTS-023-44);
- Punehu Stream and its tributaries (as shown on deed plan OTS-023–29);
- Raoa Stream and its tributaries (being Rawa Stream and its tributaries) (as shown on deed plan OTS-023–30);
- Taikatu Stream and its tributaries (as shown on deed plan OTS-023-31);
- Taungatara Stream and its tributaries (as shown on deed plan OTS-023-32);
- Tawhiti Stream and its tributaries (as shown on deed plan OTS-023-45);
- Te Popo Stream and its tributaries (as shown on deed plan OTS-023-46);

- Tuikonga Stream and its tributaries (as shown on deed plan OTS-023–47);
- Wahamoko Stream and its tributaries (as shown on deed plan OTS-023–48);
- Waihi Stream (Hawera) and its tributaries (as shown on deed plan OTS-023-49);
- Waihi Stream (Oeo) and its tributaries (as shown on deed plan OTS-023-50);
- Waikaretu Stream and its tributaries (as shown on deed plan OTS-023–51);
- Waimate Stream and its tributaries (as shown on deed plan OTS-023–52);
- Waingongoro River and its tributaries (as shown on deed plan OTS-023-33);
- Waingongoro River No 1 Marginal Strip (as shown on deed plan OTS-023–15);
- Waingongoro River No 2 Marginal Strip (as shown on deed plan OTS-023–16);
- Waingongoro River No 4 Marginal Strip (as shown on deed plan OTS-023–11);
- Waingongoro Stream Marginal Strip (as shown on deed plan OTS-023–17);
- Waiokura Stream and its tributaries (as shown on deed plan OTS-023–53);
- Waipaepaeiti Stream and its tributaries (as shown on deed plan OTS-023–54);
- Waipaepaenui Stream and its tributaries (as shown on deed plan OTS-023–34); and
- Waipuku Stream and its tributaries (as shown on deed plan OTS-023–55).

### STATEMENTS OF ASSOCIATION

#### Kanihi-Umutahi

The tuturu takiwa of the Kanihi-Umutahi hapū is described as:

"E tu e tu ki tai e tu e tu ki uta mai Tangaroa ki Hawaikinui Tawhitinui, Hawaikiroa Tawhitiroa, Hawaikipamamao Tawhitipamamao

tai noa ki te ngutu awa o Waingongoro ki Wairere

piki ake ki te tihi o Maunga Taranaki

huri noa ki te Tonga haere tonu ki te awa o Waingongoro"

Likewise the hapū describe their whanaungatanga takiwa as:

#### "E tu e tu ki tai e tu e tu ki uta

mai Tangaroa ki Hawaikinui Tawhitinui, Hawaikiroa Tawhitiroa, Hawaikipamamao Tawhitipamamao

tai noa ki te ngutu awa o Waihi ki Inaha

piki ake ki te tihi o Maunga Taranaki

#### huri noa ki te Tonga haere tonu ki te awa o Waihi"

According to tribal history, the people of this hapū are the descendants of the tangata whenua tribes who landed at Te Rangatapu on the Te Rangiuamutu waka, captained by Tamatea-Rokai. The tangata whenua tribes were known as Te Kahui-Maunga, Te Kahui-Toka, Te Kahui-Rere, Te Kahui-Tuu, Te Maru-Iwi and Te Tini-o-Tai-Tawaro, Te -ahui-Ruu Te-Kahui-Po and Te-Kahui-Tawake.

They also claim ancestry from the Aotea Utanganui waka which was captained by Turi-te-Ariki-nui. During the fourteenth century, Turi, with his wife Rongorongo and their people, travelled south along the coast naming many places as they went including the Waingongoro River.

Kanihi-Umutahi has a very close relationship with the people of Okahu-Inuawai, not only because of the physical proximity to one another, but because of their shared inter hapū ancestry. Puawhato was a warrior chief and tupuna of the Kanihi people. His sister Hinekoropanga was an important tupuna kuia of the Okahu-Inuawai people. Each resided in their own Pā which were along the Waingongoro river, Tau-te-one belonging to Puawhato and his people and Okahutiti belonging to his sister and her people.

The Kanihi-Umutahi people have historically resided on both the western and eastern banks of the Waingongoro River. The ancient Pā Kanihi, takes its name from the tribes people and is located on the eastern bank of the river on a block of land known as Te Rua o Te Moko. They have been variously known or referred to as the 'Umutahi', 'Ketetahi' and 'Mawhitiwhiti' people, but choose to identify themselves today as 'Kanihi'.

> Ko Te Rangatapu te Takutaimoana Ko Te Rangatapu me Te Kawau nga Tauranga Waka Ko Waingongoro te Awa Ko Umutahi me Te Rua O Te Moko nga Whenua Ko Kanihi te tangata

COASTAL PLAN FOR TARANAKI

The various awa located within the takiwa of Kanihi has great spiritual importance and are "the blood and veins of the takutaimoana". The wai that flows through these awa symbolises the link between the past and the present, each with its own mauri and wairua which connects hapū with the awa and the spiritual world providing both physical and spiritual sustenance to its people.

The domain of Tangaroa extends from the source of these awa, "te piki ake o Maunga Taranaki" to the moana. They are linked and together form an entity that includes its source, and the moana. As a result, the relationship the various hapū have with these awa relates to the entire catchment. The tangible linkages provide them with a system of ara, or pathways throughout their takiwa enabling hapū access in inland. River travel was important to all hapū for both economic and social reasons.

#### Mahinga kai

The rivers in the takiwa of Kanihi were abundant with fish species resources, including tunaheke, piharau, kahawai, inanga, pakotea and kokopu. Pa tuna and hinaki were constructed all along the rivers and there was much tribal lore and skill pertaining to the catching of tuna. Gathering and processing tuna was a customary practice that strengthened cultural systems and whanaungatanga. Customary management practices followed the lifecycle of the tuna, and harvesting was regulated according to the seasons. A complex system of hapū and whanau rights operated and the places were tupuna harvested their tuna were important cultural and social sites.

The resources of the wetlands including harakeke along with the abundant birdlife also provided a crucial element of hapū sustenance systems. Harekeke supplied material for rongoa, weaving, construction and trading. It also provided a habitat for many forms of life. Pukeko and native ducks were caught in the wetlands and were not only an important food source but provided the hapū with feathers which were used for many purposes.

The hapū regard all natural resources as being gifts from Atua kaitiaki. Tangaroa-i-te-Rupetu is the spiritual guardian of the moana and other water bodies and all that lives within them. Tane-nui-a-rangi is the spiritual guardian of the ngahere and all life forms that abound within his domain. These guardians were central to the lives of hapū tupuna and remain culturally significant to the hapū whanau living in the present day.

Matauranga associated with the collection of resources from these awa and ngahere was central to the lives of the hapū tupuna and remains a significant part of the cultural identity of the hapū today. Matauranga and associated tikanga, kawa and karakia are all essential

for maintaining customary traditions - the ritual and tapu associated with gathering and utilising resources.

The hapū have cultural, spiritual, traditional and historic associations with the rivers and their environs, associated lands, flora and fauna. The hapū have a responsibility as kaitiaki in accordance with their kawa and tikanga to restore, protect and manage all those natural and historic resources and sites. This relationship is as important to present day whanau as it was to their tupuna. The continued recognition of the hapū, their identity, traditions and status as kaitiaki is entwined with the rivers in their rohe along with the associated lands and natural resources.

The rivers and streams which are located within the Kanihi-Umutahi takiwa are the following:

- Paetahi Stream
- Tuikonga Stream
- Mangarangi Stream
- Mangatoki Stream
- Inaha Stream (boundary with Ngāti Manuhiakai)
- Waingongoro
- Waihi Stream (Hawera)
- Tawhiti Stream

- Waipuku Stream
- Te Popo Stream
- Piakau Stream
- Konini Stream
- Pātea River
- Ngaere Stream
- Mangimangi Stream
- Kaitimako Stream
- Kahori Stream, Manapukeakea Stream

Okahu-Inuawai

The tuturu takiwa of the Okahu-Inuawai hapū extends, "from seaward on the eastern mouth of the Waingongoro awa to the Maunga, thence turning following the western side of the Wairere Stream back to seaward, Tawhiti-nui, Hawaiki-nui, Tawhiti-roa, Hawaiki-roa, Tawhiti-pamamao, Hawaiki-pamamao. The hapū claim that their whanaungatanga takiwa begins "from the mouth of the Waihi Stream of Ngāti Ruanui Iwi in the east, and extends to the mouth of the Inaha Stream of Ngāti Manuhiakai in the west, back to seaward".

According to tribal history, the people of Okahu are the descendants of the tangata whenua tribes who arrived at Te Rangatapu aboard the waka Te Rangiuamutu, captained by Tamatea-Rokai. The tangata whenua tribes were known as Kahui-maunga, Kahui toka, Kahui-rere, Te Kahui Tuu, Maru-iwi and Te Tini-o-tai-tawaro, Te Kahui-Ruu and Te Kahui Tawake. This hapū also claims ancestry from the Aotea Utanganui waka which was captained by Turi-te-Ariki-nui. During the fourteenth century, Turi, with his wife Rongorongo and their people, travelled south along the coast naming many places as they went including the Waingongoro River.

The relationship between the Okahu and Kanihi hapū is very strong, not only because of their physical proximity to one another, but because of their shared ancestry. Hinekoropanga the tupuna of the hapū was an important kuia not only to her hapū but she played a significant role within the tribe of Ngāruahine. Her brother was Puawhato a warrior chief and tupuna of the Kanihi-Umutahi people. Both sister and brother resided on the Waingongoro River, their Pā being adjacent to one and other. Okahutiti, which became an important Pā during the intertribal skirmishes with the Ngapuhi tribe, was the stronghold of Hinekoropanga and her people. The hapū have historically resided on the western and eastern banks of the Waingongoro river. Although they choose to identify their hapū with the name 'Okahu' they are also referred to as the Inuawai people.

Ko Te Rangatapu te Takutaimoana Ko Te Rangatapu me Te Kawau nga Tauranga Waka Ko Waingongoro te Awa

Ko Okahu me Inuawai nga Whenua

Ko Okahu te tangata

Several lores abound relating to Tamawhero another well known chief of this hapū. His reputation of being a person steeped in knowledge was unrivalled. One such lore relates to a taua of Nga Puhi who were making their way down the west coast of the north island with the intent to take the lands of Taranaki and in particular the Waimate Plains. Nga Puhi had heard about Tamawhero and were known to have said, "if we cannot match him in knowledge, we will defeat him in battle". The taua set about making plans to cross the Plains and in so doing taking the various Pa that stood in their way, first attacking Waimate Pa while the men were all away at a fishing expedition. Once defeated they set forth for Okahutiti. The tupuna kuia of Okahu hapū Hinekoropanga, was married to a chief of one of the neighbouring Pa that had been attacked. She was able to escape and warn the men at sea and her people of Okahutiti. A taua was formed using the menfolk of neighbouring Ngāruahine Pā, and together they defeated the Nga Puhi at Okahutiti. The name given to this battle was, Huru-pari, "the turning of the cliff".

According to traditional lore, another significant event relating to Tamawhero was the chiefs discovery of Aniwaniwa, a descendant of Takarangi and Rau-mahora. Tamawhero found Aniwaniwa, as a baby, lying in a harakeke bush. He was wrapped in a topuni, a dogskin cloak, which signified his high rank. The baby was adopted by Tamawhero and raised alongside his biological son Tonga Awhikau. Aniwanwa married Tawhirikura and a son of this marriage was the second to bear the name Te Whiti. This second Te Whiti married Whakairi and their son was named Tohu-kakahi who in turn married Rangi-kawau and their son, the third to bear the name Te Whiti, became the prophet of Parihaka.

The awa that are located within the Okahu takiwa have great spiritual importance, they are, "the blood and veins of the takutaimoana, each of them with a story to tell." The wai that flows through these awa symbolises the link between the past and the present. Each awa has its own mauri and wairua which connect the hapū with the river and the spiritual world. They are significant taonga with each providing both physical and spiritual sustenance.

The domain of Tangaroa extends from the source of these awa "te piki ake o Maunga Taranaki" to the moana. Each awa is linked and together form an entity that includes its source, and the moana. As a result the relationship the hapū have with these awa relates to the entire catchment. The tangible linkages between these awa provide the hapū with a system of ara, or pathways throughout their respective takiwa, allowing access inland. River travel was important to hapū for both economic and social reasons.

#### Mahinga kai

The rivers in the Okahu takiwa were abundant with fish species resources, including tunaheke, piharau, kahawai, inanga, pakotea and kōkopu.

Pā tuna and hinaki were constructed all along the rivers in the Okahu takiwa, and there was much tribal lore and skill pertaining to the catching of tuna. Gathering and processing tuna was a customary practice that strengthened cultural systems and whanaungatanga. Customary management practices followed the lifecycle of the tuna, and harvesting was regulated according to the seasons. A complex system of hapū and whanau rights operated and the places where tupuna harvested their tuna were important cultural and social sites.

The resources of the wetlands including harakeke and much birdlife were also a crucial element of hapū sustenance systems. Harekeke supplied material for rongoa, weaving, construction, and trading. They also provided a habitat for many forms of life. Pukeko and native ducks were caught in the wetlands and were not only an important food source but provided the hapū with feathers which were used for many purposes.

The hapū regard all natural resources as being gifts from Atua kaitiaki. Tangaroa-i-te-Rupetu Tangaroa is the spiritual guardian of the moana and other water bodies and all that lives within them. Tane-nui-a-rangi is the spiritual guardian of the ngahere and all life forms within this environment. These guardians were central to the lives of hapū tupuna and remain culturally significant to the hapū whanau living in the present day.

Matauranga associated with the collection of resources from various awa and ngahere were central to the lives of the hapū tupuna and remains a significant part of the cultural identity of the hapū today. Matauranga and associated tikanga, kawa and karakia are all essential for maintaining customary traditions, including the ritual and tapu associated with gathering.

The hapū have cultural, spiritual, traditional and historic associations with the rivers and their environs, associated land, flora and fauna. The hapū have a responsibility as kaitiaki in accordance with their kawa and tikanga to restore, protect and manage all those natural and historic resources and sites. This relationship is as important to present day whanau as it was to their tupuna. The continued recognition of the hapū, their identity, traditions and status as kaitiaki is entwined with the rivers in their takiwa, associated lands, and associated resources.

•

The rivers and streams which are located within the Okahu takiwa are the following:

• Paetahi Stream

٠

Te Popo StreamPiakau Stream

Konini Stream

Ngaere Stream

Mangimangi Stream

Manapukeakea Stream

Kaitimako Stream

Kahori Stream

Pātea River

- Tuikonga Stream
- Mangarangi Stream
- Mangatoki Stream
- Inaha Stream (boundary with Ngāti Manuhiakai)
- Waingongoro
- Waihi Stream (Hawera)
- Tawhiti Stream
- Waipuku Stream

#### Ngāti Manuhiakai

The takiwa of the Ngāti Manuhiakai extends from the tip of Maunga Taranaki into Te Moana O Tangaroa taking in Te Rere o Kapuni and Inaha Rivers. From east to west, the boundary extends from the western banks of the Waingongoro River to the eastern banks of the Raoa Stream.

Ngateko on the Kapuni stream is one of the original landing places of the Wakaringaringa waka, captained by Mawakeroa, the other being Kaupokonui. Many of the people on that waka took up settlement here. The Kapuni stream marks the boundary between the takiwa of Ngāti Manuhiakai and Ngāti Tu hapū.

Ngāti Manuhiakai also claim ancestry from the Aotea Utanganui waka which was captained by Turi-te-Ariki-nui. During the fourteenth century, Turi, with his wife Rongorongo and their people, travelled south along the coast naming many places as they went.

> Ko Aotea te Waka Taranaki te Maunga Te Rere O Kapuni me Inaha nga Awa Te Aroha O Titokowaru Ki Toona Marae Ngāti Manuhiakai te hapū Ngaruahine-Rangi te Iwi Inaha te Tauranga-waka. Aotea is our waka Taranaki our mountain Te Rere O Kapuni and Inaha our Rivers Te Aroha O Titokowaru Ki Toona our marae Ngāti Manuhiakai our sub-tribe Ngaruahine-Rangi our Tribe Inaha our Tauranga-waka.

The various awa that are located within the takiwa of Ngāti Manuhiakai have great spiritual importance, they are, "the blood and veins of the takutaimoana, each of them with a story to tell." The wai that flows through these awa symbolises the link between the past and the present. Each awa has its own mauri and wairua which connect the hapū with the river and the spiritual world. They are significant taonga that provide both physical and spiritual sustenance.

The domain of Tangaroa extends from the source of these awa "te piki ake o Maunga Taranaki" to the moana. Each awa is linked and together form an entity that includes its source, and the moana. As a result the relationship the hapū have with these awa relates to the entire catchment. The tangible linkages between these awa provide the hapū with a system of ara, or pathways throughout their respective takiwa, allowing access inland. River travel was important to hapū for both economic and social reasons.

The tangible linkages between these awa provided the hapū with a system of ara, or pathways throughout the takiwa, whereby allowing hapū access inland. River travel was important to hapū for both economic and social reasons.

#### Mahinga kai

The rivers flowing through Ngāti Manuhiakai were abundant with fish species resources, including tunaheke, piharau, kahawai, inanga, pakotea and kōkopu.

Pa tuna and hinaki were constructed all along the river, and there was much tribal lore and skill pertaining to the catching of tuna. Gathering and processing tuna was a customary practice that strengthened cultural systems and whanaungatanga. Customary management practices followed the lifecycle of the tuna, and harvesting was regulated according to the seasons. A complex system of hapū and whanau rights operated and the places were tupuna harvested their tuna were important cultural and social sites.

The resources of the wetlands including harakeke along with the birdlife which were crucial to the hapū sustenance systems. Harekeke supplied material for rongoa, weaving, construction, and trading. It also provided a habitat for many forms of life. Both pukeko and native ducks were caught in the wetlands and were not only an important food source but provided the hapū with feathers which were used for many purposes.

The hapū regard all natural resources as being gifts from Atua kaitiaki. Tangaroa-i-te-Rupetu Tangaroa is the spiritual guardian of the moana, other water bodies and all that lives within them. Tane-nui-a-rangi is the spiritual guardian of the ngahere and all life forms within the ngahere. These guardians were central to the lives of hapū tupuna and remain culturally significant to the hapū whanau living in the present day.

Matauranga associated with the collection of resources from the various awa and ngahere were central to the lives of the hapū tupuna and remains a significant part of the cultural identity of the hapū today. Matauranga and associated tikanga, kawa and karakia are essential for maintaining customary traditions along with the ritual and tapu associated with gathering and utilising resources.

The hapū have cultural, spiritual, traditional and historic associations with the rivers and their environs, and associated land, flora and fauna. The hapū have a responsibility as kaitiaki in accordance with their kawa and tikanga to restore, protect and manage all those natural and historic resources and sites. This relationship is as important to present day whanau as it was to their tupuna. The continued recognition of the hapū, their identity, traditions and status as kaitiaki is entwined with the rivers in their rohe and associated lands and associated resources.

The rivers which are located within the Ngāti Manuhiakai rohe are the following:

Kapuni Stream (boundary with Ngāti Tu)

Inaha Stream (boundary with Umutahi Inuawai).

#### Ngāti Tu

Ngateko on the Kapuni Stream was one of the original landing places of the Wakaringaringa waka captained by Mawakeroa, the other being Kaupokonui. Many of the people on that waka took up settlement there with the Kapuni stream acting as a marker between for the boundary between the takiwa of Ngāti Manuhiakai and Ngāti Tu hapū.

Ngāti Tu also claim ancestry from the Aotea Utanganui waka which was captained by Turite-Ariki-nui. Aotea Utanganui set off from Hawaiki and traversed via Rangitahau (Kermadec Islands) and Tamaki before landing at the Aotea harbour. During the fourteenth century, Turi, with his wife Rongorongo and their people, travelled south along the coast naming many places as they went including the Kaupokonui River and Maraekura.

The name of the flat lands adjacent to the Kaupokonui River and lying between Pukekohe Pa and the Taoratai kāinga is Maraekura, 'courtyard of the precious heirloom Huna-kiko' Turi had brought with him from Hawaiki-Rangiatea. This cloak was used for ceremonial purposes on multiple occasions during Turi and his people's time in Taranaki and it was during one of these occasions that Mareakura was named. According to sources Turi and his companions who included his son Turangaimua, and the tohunga Tapo, Kauika, Tuau, Hau-pipi, and Rakeiora, constructed an altar on Maraekura and spread the cloak upon it. The name therefore refers to this ceremony and the spreading of this 'precious heirloom' which represented the mana of Turi.

The various awa that are located within the takiwa of Ngāti Tu have great spiritual importance, they are, "the blood and veins of the takutaimoana, each of them with a story to tell." The wai that flows through these awa symbolises the link between the past and the present. Each awa has its own mauri and wairua which connect the hapū with the river and

the spiritual world. They are significant taonga that provide both physical and spiritual sustenance.

The domain of Tangaroa extends from the source of these awa "te piki ake o Maunga Taranaki" to the moana. Each awa is linked and together form an entity that includes its source, and the moana. As a result the relationship the hapū have with these awa relates to the entire catchment. The tangible linkages between these awa provide the hapū with a system of ara, or pathways throughout their respective takiwa, allowing access inland. River travel was important to hapū for both economic and social reasons.

The tangible linkages between these awa provided the hapū with a system of ara, or pathways throughout the takiwa, whereby allowing hapū access inland. River travel was important to hapū for both economic and social reasons.

### Mahinga kai

The rivers flowing through Ngāti Tu were abundant with fish species resources, including tunaheke, piharau, kahawai, inanga, pakotea and kōkopu.

Pā tuna and hinaki were constructed all along the river, and there was much tribal lore and skill pertaining to the catching of tuna. Gathering and processing tuna was a customary practice that strengthened cultural systems and whanaungatanga. Customary management practices followed the lifecycle of the tuna, and harvesting was regulated according to the seasons. A complex system of hapū and whanau rights operated and the places were tupuna harvested their tuna were important cultural and social sites.

The resources of the wetlands including harakeke along with the birdlife which were crucial to the hapū sustenance systems. Harekeke supplied material for rongoa, weaving, construction, and trading. It also provided a habitat for many forms of life. Both pukeko and native ducks were caught in the wetlands and were not only an important food source but provided the hapū with feathers which were used for many purposes.

The hapū regard all natural resources as being gifts from Atua kaitiaki. Tangaroa-i-te-Rupetu Tangaroa is the spiritual guardian of the moana, other water bodies and all that lives within them. Tane-nui-a-rangi is the spiritual guardian of the ngahere and all life forms within the ngahere. These guardians were central to the lives of hapū tupuna and remain culturally significant to the hapū whanau living in the present day.

Matauranga associated with the collection of resources from the various awa and ngahere were central to the lives of the hapū tupuna and remains a significant part of the cultural identity of the hapū today. Matauranga and associated tikanga, kawa and karakia are

essential for maintaining customary traditions along with the ritual and tapu associated with gathering and utilising resources.

The hapū have cultural, spiritual, traditional and historic associations with the rivers and their environs, and associated land, flora and fauna. The hapū have a responsibility as kaitiaki in accordance with their kawa and tikanga to restore, protect and manage all those natural and historic resources and sites. This relationship is as important to present day whanau as it was to their tupuna. The continued recognition of the hapū, their identity, traditions and status as kaitiaki is entwined with the rivers in their rohe and associated lands, and associated resources.

The rivers which are located within the Ngāti Tu rohe are the following:

- Kaupokonui Stream
- Mangawhero Stream
- Motumate Stream
- Waiokura Stream
- Otakeho Stream (boundary with Ngāti Haua)
- Kapuni Stream (boundary with Ngāti Manuhiakai).

## Ngāti Haua

The Ngāti Haua hapū claim that their tuturu rohe extends "seaward from the mouth of the Otakeho Stream following it inland to the Maunga, thence turning and following the eastern side of the Raoa Stream back to seaward, Tawhiti-nui, Hawaiki-nui, Tawhiti-roa, Hawaiki-roa, Tawhiti-pamamao, Hawaiki-pamamao. They claim that their whanaungatanga rohe extends from the western side of the Kaupokonui River of the Ngāti Tu hapū, to the eastern side of the Wahamoko Stream.

The hapū traces their origin to the union between the tupuna of Ngāti Haua, Te Auroa, and Hinengakau, the great ancestress of Atihaunui-a-Parangi from Whanganui. They also claim ancestry from the Aotea Utanganui waka, captained by Turi-te-Ariki-nui. During the fourteenth century, Turi, with his wife Rongorongo and their people, travelled south along the coast naming many places as they went including the Raoa River.

The Raoa takes its name from an incident which involved Turi during his travels throughout the motu. After catching and cooking some tuna from the river, Turi being extremely hungry, devoured the tuna so quickly that a number of tuna bones became lodged in his throat. His wife, Rongorongo, asked the gods to save her husband. Turi, angry for this happening lay a curse upon the creek, proclaiming that no tuna should henceforth live in the river. He subsequently named it Raoa, to choke. Centuries later, a tupuna koro, Te Hui removed the curse and tuna once again returned to the river.

The various awa that are located within the takiwa of Ngāti Haua have great spiritual importance, they are, "the blood and veins of the takutaimoana, each of them with a story to tell." The wai that flows through these awa symbolises the link between the past and the present. Each awa has its own mauri and wairua which connect the hapū with the river and the spiritual world. They are significant taonga that provide both physical and spiritual sustenance.

The domain of Tangaroa extends from the source of these awa "te piki ake o Maunga Taranaki" to the moana. Each awa is linked and together form an entity that includes its source, and the moana. As a result the relationship the hapū have with these awa relates to the entire catchment. The tangible linkages between these awa provide the hapū with a system of ara, or pathways throughout their respective takiwa, allowing access inland. River travel was important to hapū for both economic and social reasons.

The tangible linkages between these awa provided the hapū with a system of ara, or pathways throughout the takiwa, whereby allowing hapū access inland. River travel was important to hapū for both economic and social reasons.

## Mahinga kai

The rivers flowing through Ngāti Haua were abundant with fish species resources, including tunaheke, piharau, kahawai, inanga, pakotea and kokopu.

Pa tuna and hinaki were constructed all along the river, and there was much tribal lore and skill pertaining to the catching of tuna. Gathering and processing tuna was a customary practice that strengthened cultural systems and whanaungatanga. Customary management practices followed the lifecycle of the tuna, and harvesting was regulated according to the seasons. A complex system of hapū and whanau rights operated and the places were tupuna harvested their tuna were important cultural and social sites.

The resources of the wetlands including harakeke along with the birdlife which were crucial to the hapū sustenance systems. Harekeke supplied material for rongoa, weaving, construction, and trading. It also provided a habitat for many forms of life. Both pukeko and native ducks were caught in the wetlands and were not only an important food source but provided the hapū with feathers which were used for many purposes.

The hapū regard all natural resources as being gifts from Atua kaitiaki. Tangaroa-i-te-Rupetu Tangaroa is the spiritual guardian of the moana, other water bodies and all that lives within them. Tane-nui-a-rangi is the spiritual guardian of the ngahere and all life forms within the ngahere. These guardians were central to the lives of hapū tupuna and remain culturally significant to the hapū whanau living in the present day.

Matauranga associated with the collection of resources from the various awa and ngahere were central to the lives of the hapū tupuna and remains a significant part of the cultural identity of the hapū today. Matauranga and associated tikanga, kawa and karakia are essential for maintaining customary traditions along with the ritual and tapu associated with gathering and utilising resources.

The hapū have cultural, spiritual, traditional and historic associations with the rivers and their environs, and associated land, flora and fauna. The hapū have a responsibility as kaitiaki in accordance with their kawa and tikanga to restore, protect and manage all those natural and historic resources and sites. This relationship is as important to present day whanau as it was to their tupuna. The continued recognition of the hapū, their identity, traditions and status as kaitiaki is entwined with the rivers in their rohe and associated lands and resources.

The rivers which are located within the Ngāti Haua rohe are the following:

- Raoa Stream
- Wahamoko Stream (boundary with Ngāti Tamaahuroa-Titahi
- Opuhi Stream
- Waikaretu Stream
- Otakeho Stream (boundary with Ngāti Tu)
- Taikatu Stream
- Awatuna Stream.

## Ngāti Tamaahuroa-Titahi

The Ngāti Tamaahuroa-Titahi takiwa extends from the mouth of the Taungatara Stream in the west to the mouth of the Raoa stream in the east, and thence from the moana to the Maunga. The Ngati-Tamaahuroa-Titahi hapū are descendants of the people who landed at Oeo on the waka captained by Whiro in the fourteenth century.

Ngāti Tamaahuroa-Titahi share common ancestry with the Taranaki iwi. The eponymous ancestor Rua Taranaki came, originated from Taupo but he re-settled on the Hangatahua River, and was the first in a long line of Taranaki rangatira.

Ngāti Tamaahuroa-Titahi also claim ancestry from the Aotea Utanganui waka which was captained by Turi. During the fourteenth century, Turi, with his wife Rongorongo and their people, travelled south along the coast naming many places as they went.

Ngāti Tamaahuroa-Titahi have occupied their takiwa for generations, and throughout their history they have for the most part, co-existed peacefully with neighbouring hapū and iwi around them. There have been some occasions of conflict however, and one of these occurred when the people of Rangatapu Pa sent out a war party who sought fugitives from an iwi who had caused them offense. They came into the Ngāti Tamaahuroa lands and said to the people, "Live in peace; we have no guarrel with you". Ngāti Tamaahuroa had in fact met with and been influenced by the offending fugitives and took up arms against the Rangatapu people to avenge them. They were summarily defeated and their lands taken, but because they were strong in numbers they were able to once again become a powerful tribe.

The various awa that are located within the takiwa of Ngāti Tamaahuroa-Titahi have great spiritual importance and are "the blood and veins of the takutaimoana, each of them with a story to tell". The wai that flows through these awa symbolises the link between the past and the present. Each awa has its own mauri and wairua which connect the hapu with the river and the spiritual world. They are significant taonga that provide both physical and spiritual sustenance.

The domain of Tangaroa extends from the source of these awa "te piki ake o Maunga Taranaki" to the moana. Each awa is linked and together form an entity that includes its source, and the moana. As a result the relationship the hapu have with these awa relates to the entire catchment. The tangible linkages between these awa provide the hapu with a system of ara, or pathways throughout their respective takiwa, allowing access inland. River travel was important to hapu for both economic and social reasons.

The tangible linkages between these awa provided the hapu with a system of ara, or pathways throughout the takiwa, whereby allowing hapū access inland. River travel was important to hapu for both economic and social reasons.

#### Mahinga kai

The rivers flowing through Ngāti Tamahuroa-Titahi were abundant with fish species resources, including tunaheke, piharau, kahawai, inanga, pakotea and kokopu.

Pa tuna and hinaki were constructed all along the river, and there was much tribal lore and skill pertaining to the catching of tuna. Gathering and processing tuna was a customary practice that strengthened cultural systems and whanaungatanga. Customary management

practices followed the lifecycle of the tuna, and harvesting was regulated according to the seasons. A complex system of hapū and whanau rights operated and the places were tupuna harvested their tuna were important cultural and social sites.

The resources of the wetlands including harakeke along with the birdlife which were crucial to the hapū sustenance systems. Harekeke supplied material for rongoa, weaving, construction, and trading. It also provided a habitat for many forms of life. Both pukeko and native ducks were caught in the wetlands and were not only an important food source but provided the hapu with feathers which were used for many purposes.

The hapū regard all natural resources as being gifts from Atua kaitiaki. Tangaroa-i-te-Rupetu Tangaroa is the spiritual guardian of the moana, other water bodies and all that lives within them. Tane-nui-a-rangi is the spiritual guardian of the ngahere and all life forms within the ngahere. These guardians were central to the lives of hapū tupuna and remain culturally significant to the hapū whanau living in the present day.

Matauranga associated with the collection of resources from the various awa and ngahere were central to the lives of the hapū tupuna and remains a significant part of the cultural identity of the hapū today. Matauranga and associated tikanga, kawa and karakia are essential for maintaining customary traditions along with the ritual and tapu associated with gathering and utilising resources.

The hapū have cultural, spiritual, traditional and historic associations with the rivers and their environs, and associated land, flora and fauna. The hapū have a responsibility as kaitiaki in accordance with their kawa and tikanga to restore, protect and manage all those natural and historic resources and sites. This relationship is as important to present day whanau as it was to their tupuna. The continued recognition of the hapu, their identity, traditions and status as kaitiaki is entwined with the rivers in their takiwa and associated lands and associated resources.

The rivers which are located within the Ngāti Tamaahuroa-Titahi rohe are the following:

Taungatara River Punehu Stream

- Mangatawa Stream
- Manganui Stream
- Waipaepaenui Stream
- Waipaepaeiti Stream
- Mangatoromiro Stream

- Oeo Stream
- Wahamoko Stream
- Waimate Stream
- Ouri Stream
- Raoa Stream (boundary with Ngāti Haua).

.

## Statements of association for marginal strip sites

Kaupokonui Stream No 2 Marginal Strip (as shown on deed plan OTS-023-12)		
Site Type		Ngāruahine association (history, significance)
Location		Kaupokonui is the name of both a river and
Description of Site	Strip	settlement. In the twelfth century this area was one of the original landing sites of the
Ngāruahine Tupuna association		ancestral waka Wakaringiringi captained by Mawakeroa. The people of this waka were known to have taken up settlement here.
Ngāruahine hapū association		Kaupokonui is a coastal waahi where Ngāti Tu resided, cultivated, hunted, gathered food
Pepeha, waiata or whakatauki		and fished. The river continues to be used by the people of the hapū right up to this present time.

Mangawhero Stream Marginal Strip (as shown on deed plan OTS-023-13)		
Site Type		Ngāruahine association (history, significance)
Location		The Ngāti Haua hapū claim that their tuturu rohe extends "seaward from the mouth of the Otakeho Stream following it inland to the Maunga, thence turning and following the eastern side of the Raoa Stream back to seaward". Their whanaungatanga rohe extends from the western side of the Kaupokonui river of the Ngāti Tu hapū, to the eastern side of the Wahamoko Stream. The various river environs that are located within the takiwa of Ngāti Haua and Ngāti Tu

	have great spiritual importance, they are, "the blood and veins, each with a story to tell." The wai that flows through these areas symbolises the link between the past and the present. Each has its own mauri and wairua which connect these two hapū with the river environs and the spiritual world. They are significant taonga that provide both physical and spiritual sustenance.

Site Type		Ngāruahine association (history, significance)
Location		According to tribal history, the people of these two hapū are the descendant
Description of Site	Marginal Strip	of the tangata whenua tribes who
Ngāruahine Tupuna association		<ul> <li>landed at Te Rangatapu on the Te Rangiuamutu waka, captained by Tamatea-Rokai. The tangata whenua tribes were known as Te Kahui- Maunga, Te Kahui-Toka, Te Kahui- Rere, Te Kahui-Tuu, Te Maru-Iwi and Te Tini-o-Tai-Tawaro, Te -ahui-Ruu Te-Kahui-Po and Te-Kahui-Tawake.</li> <li>They also claim ancestry from the Aotea Utanganui waka which was captained by Turi-te-Ariki-nui. Aotea Utanganui set off from Hawaiki and travelled via Rangitahau (Kermadec Islands) and Tamaki before landing a the Aotea harbour.</li> <li>During the fourteenth century, Turi, with his wife Rongorongo and their people, travelled south along the coa naming many places as they went</li> </ul>
Ngāruahine hapū association	Kanihi-Umutahi (me etehi) Okahu-Inuawai (me etehi)	
Pepeha, waiata or whakatauki	Tuturu "E tu e tu ki tai e tu e tu ki uta mai Tangaroa ki Hawaikinui Tawhitinui, Hawaikiroa Tawhitiroa, Hawaikipamamao Tawhitipamamao tai noa ki te ngutu awa o Waingongoro ki Wairere piki ake ki te tihi o Maunga Taranaki huri noa ki te Tonga haere tonu ki te awa o Waingongoro"	
	Whanaungatanga "E tu e tu ki tai e tu e tu ki uta mai Tangaroa ki Hawaikinui	including the Waingongoro River.
	Tawhitinui, Hawaikiroa Tawhitiroa,	

Waingongoro River No1 Marginal Strip (as shown on deed plan OTS-023-15)		
Site Type		Ngāruahine association (history, significance)
	Hawaikipamamao Tawhitipamamao tai noa ki te ngutu awa o Waihi ki Inaha piki ake ki te tihi o Maunga Taranaki huri noa ki te Tonga haere tonu ki te awa o Waihi"	

Waingongoro River No 2 Marginal Strip (as shown on deed plan OTS-023-16)		
Site Type		Ngāruahine association (history, significance)
Location		According to tribal history, the people of these two hapū are the
Description of Site	Marginal Strip	descendants of the tangata whenua tribes who landed at Te Rangatapu on
Ngāruahine Tupuna association		the Te Rangiuamutu waka, captained by Tamatea-Rokai. The tangata whenua tribes were known as Te
Ngāruahine hapū	Kanihi-Umutahi (me etehi)	Kahui-Maunga, Te Kahui-Toka, Te Kahui-Rere, Te Kahui-Tuu, Te Maru-
association	Okahu-Inuawai (me etehi)	Iwi and Te Tini-o-Tai-Tawaro, Te - ahui-Ruu Te-Kahui-Po and Te-Kahui-
Pepeha, waiata or	Tuturu	Tawake.
whakatauki	"E tu e tu ki tai e tu e tu ki uta	They also claim ancestry from the
	mai Tangaroa ki Hawaikinui	Aotea Utanganui waka which was captained by Turi-te-Ariki-nui. Aotea
	Tawhitinui, Hawaikiroa	Utanganui set off from Hawaiki and
	Tawhitiroa, Hawaikipamamao	travelled via Rangitahau (Kermadec
	Tawhitipamamao	Islands) and Tamaki before landing at the Aotea harbour.
	tai noa ki te ngutu awa o	
	Waingongoro ki Wairere	During the fourteenth century, Turi,
		with his wife Rongorongo and their

Site Type		Ngāruahine association (history, significance)
	piki ake ki te tihi o Maunga Taranaki huri noa ki te Tonga haere tonu ki te awa o Waingongoro" Whanaungatanga "E tu e tu ki tai e tu e tu ki uta mai Tangaroa ki Hawaikinui Tawhitinui, Hawaikiroa Tawhitiroa, Hawaikipamamao Tawhitipamamao tai noa ki te ngutu awa o Waihi ki Inaha piki ake ki te tihi o Maunga Taranaki huri noa ki te Tonga haere tonu ki te awa o Waihi"	people, travelled south along the coast naming many places as they went including the Waingongoro River.

Waingongoro River No 4 Marginal Strip (as shown on deed plan OTS-023-11)		
Site Type		Ngāruahine association (history, significance)
Location		According to tribal history, the people of these two hapū are the
Description of Site	Marginal Strip	descendants of the tangata whenua tribes who landed at Te Rangatapu on
Ngāruahine Tupuna association		the Te Rangiuamutu waka, captained by Tamatea-Rokai. The tangata

Kanihi-Umutahi (me etehi) Okahu-Inuawai (me etehi)	Ngāruahine association (history, significance) whenua tribes were known as Te Kahui-Maunga, Te Kahui-Toka, Te
Tuturu	Kahui-Maunga, Te Kahui-Toka, Te Kahui-Rere, Te Kahui-Tuu, Te Maru- Iwi and Te Tini-o-Tai-Tawaro, Te -
Tuturu "E tu e tu ki tai e tu e tu ki uta mai Tangaroa ki Hawaikinui Tawhitinui, Hawaikipaa Tawhitipaa, Hawaikipamamao Tawhitipamamao tai noa ki te ngutu awa o Waingongoro ki Wairere piki ake ki te tihi o Maunga Taranaki huri noa ki te Tonga haere tonu ki te awa o Waingongoro" Whanaungatanga "E tu e tu ki tai e tu e tu ki uta mai Tangaroa ki Hawaikinui Tawhitinui, Hawaikiroa Tawhitiroa, Hawaikipamamao Tawhitipamamao tai noa ki te ngutu awa o Waihi ki Inaha piki ake ki te tihi o Maunga Taranaki	ahui-Ruu Te-Kahui-Po and Te-Kahui- Tawake. They also claim ancestry from the Aotea Utanganui waka which was captained by Turi-te-Ariki-nui. Aotea Utanganui set off from Hawaiki and travelled via Rangitahau (Kermadec Islands) and Tamaki before landing at the Aotea harbour. During the fourteenth century, Turi, with his wife Rongorongo and their people, travelled south along the coast naming many places as they went including the Waingongoro River.
	Tuturu "E tu e tu ki tai e tu e tu ki uta mai Tangaroa ki Hawaikinui Tawhitinui, Hawaikipaa Tawhitipaa, Hawaikipamamao Tawhitipamamao tai noa ki te ngutu awa o Waingongoro ki Wairere piki ake ki te tihi o Maunga Taranaki huri noa ki te Tonga haere tonu ki te awa o Waingongoro" Whanaungatanga "E tu e tu ki tai e tu e tu ki uta mai Tangaroa ki Hawaikinui Tawhitinui, Hawaikiroa Tawhitipamamao tai noa ki te ngutu awa o Waihi ki Inaha piki ake ki te tihi o Maunga

Ouri Stream Marginal Strip (as shown on deed plan OTS-23-14)		
Site Type		Ngāruahine association (history, significance)
Location		Kaupokonui is the name of both a river
Description of Site	Marginal Strip	and settlement. In the twelfth century this area was one of the original landing
Ngāruahine Tupuna association		sites of the ancestral waka Wakaringiringi captained by Mawakeroa. The people of this waka
Ngāruahine hapū association	<b>Ngāti</b> ⊺u	were known to have taken up settlement here.
Pepeha, waiata or whakatauki		Kaupokonui is a coastal waahi where Ngāti Tu resided, cultivated, hunted, gathered food and fished. The river continues to be used by the people of the hapū right up to this present time.

Oeo-Kaupokonui Marginal Strip (as shown on deed plan OTS-023-09)		
Site Type		Ngāruahine association (history, significance)
Location		The river environs shared between all
Description of Site	Marginal Strip	<ul> <li>three hapū were abundant with fish species resources, including tunaheke,</li> </ul>
Ngāruahine Tupuna		piharau, kahawai, inanga, pakotea and
association		kokopu.
Ngāruahine hapū	Ngāti Tamaahuroa me Titahi	Pa tuna and hinaki were constructed all
association	Ngāti Haua	along the rivers of each hapū and there
	<b>Ngāti</b> Tu	was much tribal lore and skill pertaining
Pepeha, waiata or whakatauki		to the catching of tuna. Gathering and processing tuna was a customary practice that strengthened cultural systems and whanaungatanga.

	A complex system of hapū and whanau rights operated and the places were tupuna harvested their tuna were important cultural and social sites.
	Matauranga and associated tikanga, kawa and karakia are essential for maintaining customary traditions along with the ritual and tapu associated with gathering and utilising resources and remains as significant and important today as it was to their tupuna.

Kaupokonui-Manaia Marginal Strip (as shown on deed plan OTS-023-07)			
Site Type		Ngāruahine association (history, significance)	
Location		Kaupokonui is the name of both a river	
Description of Site	Marginal Strip	and settlement. In the twelfth century this area was one of the original landing	
Ngāruahine Tupuna association		sites of the ancestral waka Wakaringiringi captained by Mawakeroa.	
Ngāruahine hapū association	Ngāti Tu	The people of this waka were known to have taken up settlement here.	
Pepeha, waiata or whakatauki		Kaupokonui is a coastal waahi where Ngāti Tu resided, cultivated, hunted, gathered food and fished. The river continues to be used by the people of the hapū right up to this present time.	

Site Type		Ngāruahine association (history, significance)
Location		According to tribal history, the people
Description of Site	Marginal Strip	of these two hapū are the descendard of the tangata whenua tribes who
Ngāruahine Tupuna association		landed at Te Rangatapu on the Te Rangiuamutu waka, captained by
Ngāruahine hapū	Kanihi-Umutahi (me etehi)	<ul> <li>Tamatea-Rokai. The tangata whenua tribes were known as Te Kahui-</li> </ul>
association	Okahu-Inuawai (me etehi) Maunga, Te Kahui-Toka,	
Pepeha, waiata or whakatauki	Tuturu "E tu e tu ki tai e tu e tu ki uta mai Tangaroa ki Hawaikinui Tawhitinui, Hawaikiroa Tawhitipamamao Tawhitipamamao tai noa ki te ngutu awa o Waingongoro ki Wairere piki ake ki te tihi o Maunga Taranaki huri noa ki te Tonga haere tonu ki te awa o Waingongoro" Whanaungatanga "E tu e tu ki tai e tu e tu ki uta mai Tangaroa ki Hawaikinui Tawhitinui, Hawaikiroa Tawhitipamamao Tawhitipamamao tai noa ki te ngutu awa o Waihi ki Inaha piki ake ki te tihi o Maunga Taranaki	Rere, Te Kahui-Tuu, Te Maru-Iwi a Te Tini-o-Tai-Tawaro, Te -ahui-Rut Te-Kahui-Po and Te-Kahui-Tawaka They also claim ancestry from the Aotea Utanganui waka which was captained by Turi-te-Ariki-nui. Aotea Utanganui set off from Hawa and travelled via Rangitahau (Kermadec Islands) and Tamaki be landing at the Aotea harbour. During the fourteenth century, Turi, with his wife Rongorongo and their people, travelled south along the co naming many places as they went including the Waingongoro River.

Ohawe-Hawera Marginal Strip (as shown on deed plan OTS-023-10)			
Site Type		Ngāruahine association (history, significance)	
	huri noa ki te Tonga haere tonu ki te awa o Waihi"		

# Appendix 2G: Te Atiawa statutory acknowledgements

## Attachment to the Coastal Plan for Taranaki

In accordance with Section 53 of the Te Atiawa Claims Settlement Act 2006, information recording statutory acknowledgements is hereby attached to the Coastal Plan for Taranaki. The information includes relevant provisions of Subpart 3 of Part 2 of the Te Atiawa Claims Settlement Act 2006, in full, the description of the statutory area and the statement of association as recorded in the statutory acknowledgements.

The statements of association of Te Atiawa are set out below. These are statements of the particular cultural, spiritual, historical, and traditional association of Te Atiawa with identified areas.

## Awa te Take Pa Historic Reserve (as shown on deed plan OTS-043-08)

This site is in the rohe of Otaraua Hapū and is located on the banks of the Waitara River. Awa Te Take is an ancient site and was a papakāinga and defensive pā. As a defensive pā, the steep jagged riverside cliffs afforded perfect protection. Significant features such as earthwork defenses (ditch bank) and the remnants of prehistoric lowland forest remain visible today.

The social, cultural and historical importance of Awe Te Take Historic Reserve is illustrated through Te Atiawa traditions and histories. The traditions and histories also represent the spiritual links and an unbroken continuity with Te Atiawa tipuna and present generations and reinforce tribal identity.

## Awa te Take Scenic Reserve (as shown on deed plan OTS-043-09)

Awa te Take Awa te Take Scenic Reserve is on the banks of Waitara River and is in the rohe of Otaraua Hapu.

The social, cultural, historical and spiritual importance of Awa te take Pa is illustrated through Te Atiawa traditions and histories. The traditions and histories also represent the spiritual links and an unbroken continuity with Te Atiawa tipuna and present generations and reinforce Te Atiawa tribal identity.

Bayly Road Conservation Area (as shown on deed plan OTS-043-23).

The site is located at the edge of Waitapu Urupa at Nga Motu (islands) beach, New Plymouth and is in the rohe of Ngāti Te Whiti.

Waitapu is named after the stream which takes its name from an incident which arose during the siege of Otaka Pa by neighbouring northern iwi in 1832. When discussing terms for peace a chief from the neighbouring iwi, sought permission to go into Otaka to hold a tangi for his dead warriors. One inhabitant, Te Whau, ran out towards the taua, was killed and her body dismembered and thrown into the stream. The stream was then called Waitapu - wai (water) and tapu (sacred). This stream still runs through Waitapu Urupa today.

In 1923 Ngāti Te Whiti members petitioned the government for the return of the urupa this occurred in 1927 when the land was vested as an urupa through the Māori Land Court. Waitapu was the first cemetery in New Plymouth and the first recorded burial was Mary Ann Barrett in 1840. In 1847 the whaler Richard Barrett died after an accident and was also buried at Waitapu. During the excavations for the New Plymouth power station in 1970s ko iwi (bones) were uncovered at Paritutu and were reinterred at Waitapu. The ko iwi were carbon dated to the 1600s.

Over the years many Māori and Pakeha have been laid to rest at Waitapu. Waitapu remains open as an urupa and is the final resting place for many Ngāti Te Whiti members. The value of the site today is its proximity to Waitapu Urupa and its current use as an access way in to the Waitapu Urupa.

## Everett Park Scenic Reserve (as shown on deed plan OTS-043-10)

Everett Park is located on the banks of the Maunganui River in the rohe of Pukerangiora Hapu.

The social, cultural, historical and spiritual importance of Everett Park is illustrated through Te Atiawa traditions and histories. The traditions and histories also represent the spiritual links and an unbroken continuity with Te Atiawa tipuna and present generations and reinforce Te Atiawa tribal identity.

## Huatoki Stream marginal strip (as shown on deed plan OTS-043-33)

The sites are in the rohe of Ngāti Te Whiti Hapu and take their name from the Huatoki River and their close proximity to it. The Huatoki is named after the titoki tree which grows profusely in the area.

The Huatoki River, and surrounding environment were important for their resources. Along and near its banks were solid stands of timber, flax and raupo. Aside from providing a

source of water, the river was plentiful in fish, whitebait, and lamprey. The banks were used as a walkway to other papakāinga and as a highway to the coast. Several papakāinga were located along the river including Te Kawau, Pukaka, Mawhera, Maripu and Okoare. Nohoanga were also located in key resource gathering areas and were used by hapu members in the summer months to gather resources and escape the heat. Disputes/competition for these resources caused several battles between Te Atiawa hapu. Two such battles are remembered today in Korero tawhito. The first was a dispute over piharau fishing rights between Te Rangi Apiti Rua of Puke Ariki, and of Manu Kino of Waimanu. The other occurred when the rangatira. Koronerea, ambushed and attacked a taua who were hunting on the banks of the Huatoki. The battle was named Pakirikiri because the bodies resembled pakirikiri, the rock eyed cod.

During the Land Wars, British soldiers used a track along the Huatoki from Pukaka/Marsland Hill to the centre of town which was named Red Coat Lane. The river today is valued because of its rich bush stands, its conservation values and landscape aesthetics.

## Huirangi Recreation Reserve (as shown on deed plan OTS-043-25)

The Huirangi Recreation Reserve is located on inland and is in the rohe of Pukerangiora Hapū.

The social, cultural, historical and spiritual importance of the Huirangi Recreation Reserve is illustrated through Te Atiawa traditions and histories. The traditions and histories also represent the spiritual links and an unbroken continuity with Te Atiawa tipuna and present generations and reinforce Te Atiawa tribal identity.

## Katere Scenic Reserve (as shown on deed plan OTS-043-11)

Katere is located in Fitzroy, New Plymouth and is in the rohe of Ngāti Tawhirikura Hapū.

The social, cultural, historical and spiritual importance of Katere is illustrated through Te Atiawa traditions and histories. The traditions and histories also represent the spiritual links and an unbroken continuity with Te Atiawa tipuna and present generations and reinforce Te Atiawa tribal identity.

## Mahoetahi Historic Reserve (as shown on deed plan OTS-043-12)

Mahoetahi is located at the junction of the highway north and Mountain Road, Bell Block and is in the rohe of Puketapu hapū. Historically it was a pa site located on a small hill surrounded on three sides by a flax and raupo swamp. The approach to the pā was by a ridge from a plain on the north east side. It closely identified with another nearby pa called Nga Puke Turua.

During the land wars it was a site of a major battle involving local and neighbouring iwi against a force of about 1000 soldiers, and colonial militia. Outnumbered and on a site which was ill equipped for battle, the taua was quickly defeated and about fifty were killed and another third wounded. The chiefs were buried at St Mary's Church, New Plymouth and the others at Mahoetahi.

Mahoetahi is important to Puketapu because of its cultural and historical significance. It is a former pā, a Land Wars Site and an urupa. The significance of Mahoetahi is recognised nationally through its NZ Wars Graves rating.

## Makara Scenic Reserve (as shown on deed plan OTS-043-13)

This site is located on the banks of the Waitara river and is in the rohe of Otaraua and Pukerangiora hapū.

The social, cultural, historical and spiritual importance of Makara Scenic Reserve illustrated through Te Atiawa traditions and histories. The traditions and histories also represent the spiritual links and an unbroken continuity with Te Atiawa tipuna and present generations and reinforce Te Atiawa tribal identity.

## Mangahinau Esplanade Reserve (as shown on deed plan OTS-043-26)

This site is on the Waitara River and is in the rohe of Otaraua Hapū.

The social, cultural, historical and spiritual importance of Mangahinau Esplanade Reserve is illustrated through Te Atiawa traditions and histories. The traditions and histories also represent the spiritual links and an unbroken continuity with Te Atiawa tipuna and present generations and reinforce Te Atiawa tribal identity.

## Ngahere Scenic Reserve (as shown on deed plan OTS-043-27)

Te Ngahere was a small pa on the outer reaches of the great Ngāti Tuparikino papapkāinga, Tūpare. Tūparewas located on the banks of the Waiwhakaiho River and was built to the landscape which rose steadily from the river. This site is named Te Ngahere because it was covered in bush.

Tupare and Te Ngahere were abandoned in the wake of the 1830s invasion by a northern iwi and the habitants fled to Otaka at Nga Motu. In the 1830s Ngāti Tuparikino returned to the area to live but did so in small whanau villages, rather than big pā sites. The only remainder of the original pa sites today are their names. Today, Te Ngahere is a reserve in a small sheltered steep gully. In the mid-twentieth century lit was replanted in exotics to replace the original bush, most of which had gone. Te Ngahere still attracts bird life, especially fantail, pigeon and tui. The value of Te Ngahere is its ancestral connection and historical association with the great Tupare papakāinga.

## Ngangana Pa (being Manukorihi Recreation Reserve)

(as shown on deed plan OTS-043-14)

The site is located on the east side of the Waitara River in the rohe of Otaraua and Manukorihi hapū.

The social, cultural, historical and spiritual importance of the Manukorihi Recreation reserve is illustrated through Te Atiawa traditions and histories. The traditions and histories also represent the spiritual links and an unbroken continuity with Te Atiawa tipuna and present generations and reinforce Te Atiawa tribal identity.

## Papamoa (being Meeting of the Waters Scenic Reserve)

(as shown on deed plan OTS-043-15)

Papamoa is located on the banks of the Waiwakaiho River in the rohe of Ngāti Te Whiti. The site is above a river bend which was later named the meeting of the waters because of the turbulent river flow at that point. The site was named Papamoa because the land around which it was located was as soft as a garden bed.

Papamoa was also a nohoanga, a camping site inhabited at certain times of the year to gather seasonal resources such as mahinga kai (kei kei, fish, eels, tii) and as a retreat to escape the heat of the summer. Kei kei and Tii were still being harvested from this site by Ngāti Te Whiti people in the 1950s. Papamoa was also used as a defensive lookout point and the site of several inter iwi battles. Papamoa was considered a tapu site because of the battles and many drownings in the turbulent river.

For Ngāti Te Whiti the site still retains its tapu nature. Today the site is a significant example of extensive ring plain forests and is important for its biodiversity, conservation and recreational values.

## Puketakauere Pa Historic Reserve (as shown on deed plan OTS-043-16)

This site is in the rohe of Otaraua Hapu. Puketakauere is an ancient pa site with a history characterised by both peaceful occupation and warfare. It was the site of one of the first battles of the first Taranaki War. At this time, the site included a ring ditch pa with an escape route through the nearby swamp, and an identical paa, Onukukaitara, which had

covered passages and rifle pits. Due to the victory of Te Atiawa fighters over a large British military force at Puketakauere, the site, serves as a constant reminder for Te Atiawa of the courage and strength of Otaraua and Te Atiawa tupuna. The British built a Blockhouse on Onukukaitara once it had been abandoned by Te Atiawa. The site and the Battle of Puketakauere has an important place in the history of the Taranaki Wars and the New Zealand Wars, and continues to have significant educational, historical and symbolic value for Te Atiawa.

## Robe Street Conservation Area (as shown on deed plan OTS-043-17)

The Ngāti Te Whiti name for this area is Maramamao. Maramamao was located on the outer reaches of Puke Ariki Pa. Puke Ariki was a huge pa which stretched from the coast inland and was probably built by Te Rangi Apiti Rua sometime in the 1700s. In building the pa, Te Rangi Apiti Rua retained the landscape, a hill sloping upwards from the sea to a large flat area. The large flat area became the cultivation area Maramamao through which the stream, Mangaotuku, ran. The food resources of Maramamao supplied the people of Puke Ariki and nearby pa such as Mawhero and Pukaka.

There were other cultivation areas but Maramamao was the largest and most distant from the centre of the pa. Puke Ariki contained many marae and several urupa. One of the urupa, was located close to Maramamao where at least three chiefs, including Te Rangi Apiti Rua, are buried.

Puke Ariki, its constituent marae, urupa and cultivation area remain significant to Ngāti Te Whiti and are expressed and remembered through constant Korero tawhito/oral history and daily cultural practices.

## Sentry Hill Conservation Area (as shown on deed plan OTS-043-18)

Te Morere is an ancient pa located on a hill on the banks of the Waiongona. It was named Te Morere (the swing), because of the tall swing tree which stood on the site and from which the youth used to swing out and dive into the nearby river. It is located in the rohe of Puketapu hapu.

During the first Taranaki war, Te Morere was a lookout by Puketapu warriors to observe British military movements. In 1863 the British built a redoubt on Te Morere and called the site Sentry Hill. In 1864 Taranaki warriors, including from Te Atiawa, attacked the British redoubt at Te Morere resulting in the deaths of over 50 Māori. The battle of Te Morere is remembered through a haunting poem of mourning composed by Tamati Hone. The poem ends with a comparison of the dead at Te Morere to a wrecked and shattered fleet of waka:

"How vain your valour, how vain your charge against Morere's walls

Lost on that rocky coast of death are all my crews

Tanui, Tokomaru, Kurahaupo, Aotea

Aue, my brave canoes, Lie broken on the shores."

Today, the site is dissected by the road. Although there is very little physical evidence of its former glory, Te Morere remains in the cultural memory of Puketapu and Te Atiawa.

## Sentry Hill Redoubt Historic Reserve (as shown on deed plan OTS-043-19)

Te Morere is an ancient pa located on a hill on the banks of the Waiongona. It was named Te Morere (the swing), because of the tall swing tree which stood on the site and from which the youth used to swing out and dive into the nearby river. It is located in the rohe of Puketapu hapu.

During the first Taranaki war, Te Morere was a lookout by Puketapu warriors to observe British military movements. In 1863 the British built a redoubt on Te Morere and called the site Sentry Hill. In 1864 Taranaki warriors, including from Te Atiawa, attacked the British redoubt at Te Morere resulting in the deaths of over 50 Māori. The battle of Te Morere is remembered through a haunting poem of mourning composed by Tamati Hone. The poem ends with a comparison of the dead at Te Morere to a wrecked and shattered fleet of waka:

"How vain your valour, how vain your charge against Morere's walls

Lost on that rocky coast of death are all my crews

Tanui, Tokomaru, Kurahaupo, Aotea

Aue, my brave canoes, Lie broken on the shores."

Today, the site is dissected by the road. Although there is very little physical evidence of its former glory, Te Morere remains in the cultural memory of Puketapu and Te Atiawa.

## Te Henui Stream Conservation Area (as shown on deed plan OTS-043-28)

The site is on the banks of the Te Henui River, close to three papakāinga, Pukewarangi, Puketarata and Parihamore and in the rohe of Ngāti Te Whiti Hapu.

Te Henui means "the huge mistake" and refers to an incident that is no longer remembered. The Te Henui River and nearby papakāinga were very important to Ngāti Te Whiti. The three papakāinga were close to each other and their occupants shared resources and strategies in times of conflict with other Hapu or Iwi. All sites are situated on the Te Henui River which was used for transport to the papakāinga down river and on the coast.

The papakāinga on the coast at the Te Henui river mouth were Purakau, Autere and Kerau. Fish and kaimoana were collected from the river and the nearby reef, Arakaiai and these provided staple as well as gourmet food. Kaimoana and fish were gathered according to strict protocols to ensure sustainability and good health and customary practices such as manaakitanga. Although the resources were important for physical survival and customary practises were important, the land was always important for without it the Hapu had nothing. The relationship with the land and the landscape was that of kaitiakiguardianship, survival and heritage. The land and its constituent resources were perceived in physical terms as ability to survive and secondly in spiritual terms as turangawaewae/birth right. The ultimate aim was communal well being and balance. From 1841 the land at the mouth of the Te Henui was set aside as reserves for the use of Ngāti Te Whiti. During the construction for the sea wall the shape of the mouth of the Te Henui was changed so that the river flows to the sea in a straight line.

Today, the only physical remains are those of the papakāinga above as well as the reef, Arakaitai, from which Hapu members still gather kaimoana.

## Waiongana Stream Conservation Area (as shown on deed plan OTS-043-29)

The resources of the lower reaches of the Waiongana supported many papakāinga, such as Nga Puke Turua, Mahoetahi, Te Morere and Manutahi. The river itself provided an abundance of large tuna, koura, inanga and piharau. The banks of the river provided flax, manuka and raupo.

The reefs at the mouth of the Waiongana provided pipi, paua, kina. mussels, crab and seaweed. Hapu members would camp at the papakāinga at the river mouth during the spring and summer specifically to gather kaimoana and larger ocean fish. The men would go out to fishing if the day and weather was right and only caught one species each day. Sometimes the fishing party met with disaster, as related in the following Korero tawhito (oral history). One morning about twenty waka and two hundred men prepared to set off to the Hapuka fishing grounds known as Waitawhetawheta. A dispute arose between two members about a particular seat on a particular waka during which fishing gear was thrown into the water. The offended party was the tohunga Mokeuhi who then refused to go out fishing. Whilst the fleet was at sea Mokeuhi conjured up an immense storm which devastated the fleet. There were only two survivors, Kawenui who beached at Urenui and Te Kohita who beached at Motupipi in the South Island.

## Waipapa Road Conservation Area (as shown on deed plan OTS-043-30

Waipapa is located on the banks of the Waitara River and is in the rohe of Otaraua and Manukorihi Hapu.

The social, cultural, historical and spiritual importance of the Waipapa Road Conservation Area is illustrated through Te Atiawa traditions and histories. The traditions and histories also represent the spiritual links and an unbroken continuity with Te Atiawa tipuna and present generations and reinforce Te Atiawa tribal identity.

## Waitara River No 1 Marginal Strip (as shown on deed plan OTS-043-20)

The site is part of the Waipapa Road Conservation Area/Nganana and is in the rohe of Otaraua hapu.

The social, cultural, historical and spiritual importance of the Waitara River No.1 Marginal Strip is illustrated through Te Atiawa traditions and histories. The traditions and histories also represent the spiritual links and an unbroken continuity with Te Atiawa tipuna and present generations and reinforce Te Atiawa tribal identity.

## Waitara West Marginal Strip (as shown on deed plan OTS-043-31

The site is located on the coast at the mouth of the Waitara River and is in the rohe of Puketapu and Otaraua Hapu.

The social, cultural, historical and spiritual importance of the Waitara West Marginal Strip is illustrated through Te Atiawa traditions and histories. The traditions and histories also represent the spiritual links and an unbroken continuity with Te Atiawa tipuna and present generations and reinforce Te Atiawa tribal identity.

## Waiwhakaiho River Mouth (Crown Land Conservation Area) (as shown on deed plan OTS-043-21)

This site is at the mouth of the Waiwhakaiho River on the edges of the great pa, Rewa Rewa. The site is located in the rohe of Ngāti Tawhirikura and Ngāti Te Whiti. The river mouth, the wetlands and associated water bodies were important because of its resources such as raupo (for thatching) water, ferns (for food and blankets) berries, birds, fish, flax (for clothing) and kaimoana reefs. Fish and whitebait, were caught from particular purpose built sites called whakaparu and these remain and continue to be used today. The sand dunes were used as gardens for food crops such as kumara and plants such as pingau, which was used to colour clothing flax. The sand dunes were also used as a temporary urupa because the heat of the sand assists the breaking down of the flesh. Often the ko iwi/bones were removed and interred elsewhere. Rewa Rewa was located on a hill above the river mouth and was an ancient pa which over the generations housed a large population.

The Waiwakaiho River supported many papakāinga from its river mouth to its source on Taranaki, such as Rewa Rewa, Waiwhakaiho, Raiomiti, Te Ngaere, Pukemapo, Te Renega,

Pukeotepua and Papamoa. The river was used as a means of transport to nearby papakāinga to trade food and taonga and to maintain whanaungatanga. The river is the boundary marker between Ngāti Te Whiti and Ngāti Tawhirikura and is embodied in pepeha, waiata and Korero tawhito.

## **Rivers and tributaries**

## Herekawe Stream and tributaries (as shown on deed plan OTS-043-32)

The Herekawe is located to the south of New Plymouth and springs from the land and heads to the Tasman Sea. At its source it is very narrow but widens as it flows to the sea. The Herekawe is located with the rohe of the Ngāti Te Whiti Hapu.

The Herekawe was, and is, socially and culturally important because of the freshwater and coastal mahinga kai resources it provided to generations of the Hapu and the many papkāinga nearby such as Onuku Taipari, Te Mahoe, Moturoa, Mikotahi, Ruataka, Papawhero.

Two events of more recent times provide evidence of the continuing importance of the Herekawe as a boundary marker. In 2004, the Herekawe is used as one of the boundary indicators between Te Atiawa and Taranaki for their respective 2004 Fisheries Settlements. In 2008 the Herekawe was decided as one of the boundary markers for the Tapuae Marine Reserve after Te Atiawa refused to give up its customary rights to collect kaimoana from the nearby reefs.

## Te Atiawa acknowledges the Taranaki lwi interest in the Herekawe.

Huatoki Stream and tributaries (as shown on deed plan OTS-043-33)

The Huatoki runs through the centre of New Plymouth. The Huatoki springs from the land and heads to the Tasman Sea. At its source it is very narrow but widens as it flows to the sea. The Huatoki is within the rohe of the Ngāti Te Whiti Hapu.

The name Huatoki was coined because of the abundance of the titoki tree, which grew, and still grows, along its banks. A product from the titoki tree, oil, was valued for its cosmetic qualities.

The Huatoki was also important for its running freshwater source and mahinga kai, flax, raupo and timber. The food resources along with the kaimoana from nearby reefs provided ample sustenance for and sustained the papakāinga along the banks of the Huatoki, papakāinga such as Puke Ariki, Te Kawau, Pukaka, Mawhera, Maripu and Okoare. Most of the papakāinga existed peacefully with the others and shared nohonga (places to stay)

along the banks of the Huatoki, especially in the summer months, to gather and store resources.

The abundance of resources, however, did not prevent the odd dispute. One such dispute remembered today in Korero tawhito was between Te Rangi Apiti Rua of Puke Ariki and of Manu Kino of Waimanu over the latter's piharau fishing rights. This resulted in Te Rangi Apiti Rua's attacking Waimanu in revenge and the people of Waimanu being rescued by Potaka of Nga Puke Turua.

Another battle occurred when Koronerea, ambushed and defeated a taua from a neighbouring iwi who were advancing up the Huatoki. This battle was named pakirikiri because the bodies of the slain resembled pakirikiri, the rock eyed cod.

The banks were a walkway to other papakāinga whilst the river was used as a highway to the coast and inland. Several known tauranga waka sites remain today.

During the Land Wars, British soldiers used a track along the Huatoki from Pukaka/Marsland Hill to the centre of town which was named Red Coat Lane.

The Huatoki retains its historic, cultural and traditional value to Te Atiawa who continue to exercise kaitiakitanga over the river and its conservation and aesthetic values.

## Kowhangamoku Stream and tributaries (as shown on deed plan OTS-043-34)

The Kowhangamoku is located north of Waitara and springs from the land and flows to the Tasman Sea. It is located in the rohe of Ngāti Rahiri Hapu.

The social, cultural, historical and spiritual importance of the Kowhangamoku is illustrated through Te Atiawa traditions and histories. The traditions and histories also represent the spiritual links and an unbroken continuity with Te Atiawa tipuna and present generations and reinforce Te Atiawa tribal identity.

## Manganui River and tributaries (as shown on deed plan OTS-043-35)

The Manganui springs from Taranaki Maunga and flows into the Waitara. It is in the rohe of Pukerangiora and Otaraua Hapu.

The social, cultural, historical and spiritual importance of the Manganui River is illustrated through Te Atiawa traditions and histories. The traditions and histories also represent the spiritual links and an unbroken continuity with Te Atiawa tipuna and present generations and reinforce Te Atiawa tribal identity and manawhenua.

#### MaNgāti Stream and tributaries (as shown on deed plan OTS-043-36)

The MaNgāti is located at Bell Block and springs from the land and flows to the Tasman Sea. It is within the rohe of Puketapu Hapu.

The social, cultural, historical and spiritual importance of MaNgāti stream is illustrated through Te Atiawa traditions and histories. The traditions and histories also represent the spiritual links and an unbroken continuity with Te Atiawa tipuna and present generations and reinforce Te Atiawa tribal identity and manawhenua.

### Manu Stream and tributaries (as shown on deed plan OTS-043-37)

The Manu is located north of Waitara and springs from the land and flows to the Tasman Sea. It is located in the rohe of Ngāti Rahiri Hapu.

The social, cultural, historical and spiritual importance of the Manu Stream illustrated through Te Atiawa traditions and histories. The traditions and histories also represent the spiritual links and an unbroken continuity with Te Atiawa tipuna and present generations and reinforce Te Atiawa tribal identity.

## Motukari Stream and tributaries (as shown on deed plan OTS-043-38)

The Motukari is located north of Waitara and springs from the land and flows to the Tasman Sea. It is located in the rohe of Ngāti Rahiri Hapu.

The social, cultural, historical and spiritual importance of the rivers, streams, lakes and waterways is illustrated through Te Atiawa traditions and histories. The traditions and histories also represent the spiritual links and an unbroken continuity with Te Atiawa tipuna and present generations and reinforce Te Atiawa tribal identity and manawhenua.

## Onaero River and tributaries (as shown on deed plan OTS-043-22)

Part of the Onaero flows through the rohe of Ngāti Rahiri Hapu.

The social, cultural, historical and spiritual importance of the Onaero River is illustrated through Te Atiawa traditions and histories. The traditions and histories also represent the spiritual links and an unbroken continuity with Te Atiawa tipuna and present generations and reinforce Te Atiawa tribal identity.

## Parahaki Stream and tributaries (as shown on deed plan OTS-043-39)

The Parahaki is located north of Waitara and springs from the land and flows to the Tasman Sea. It is located in the rohe of Ngāti Rahiri Hapu.

The social, cultural, historical and spiritual importance of the Parahaki Stream is illustrated through Te Atiawa traditions and histories. The traditions and histories also represent the spiritual links and an unbroken continuity with Te Atiawa tipuna and present generations and reinforce Te Atiawa tribal identity.

## Tapuae Stream and tributaries (as shown on deed plan OTS-043-40)

Part of the Tapuae flows through the rohe of Ngāti Te Whiti Hapu.

The social, cultural, historical and spiritual importance of the Tapuae River is illustrated through Te Atiawa traditions and histories. The traditions and histories also represent the spiritual links and an unbroken continuity with Te Atiawa tipuna and present generations and reinforce Te Atiawa tribal identity.

## Te Henui Stream and tributaries (as shown on deed plan OTS-043-41)

The Te Henui is located in east New Plymouth. It springs from the land and runs to the Tasman Sea. At its source it is very narrow but widens as it flows to the sea. The Te Henui is in the rohe of Ngāti Te Whiti Hapu. Te Henui means "the huge mistake" and refers to an incident which is no longer remembered.

The Te Henui was very important because of the abundant resources which sustained the physical and metaphysical needs of the papakāinga and communities along its banks, such as Purakau, Autere and Kerau. Autere was also a fishing village from which Hapu would launch their waka and sail to offshore fishing grounds. Fish and kaimoana were collected from the river and the nearby reef, Arakaitai, and these provided staple as well as gourmet foods. Kaimoana and fish were gathered according to strict protocols to ensure sustainability and good health. Kaimoana and gourmet foods were important to uphold customs such as manaakitanga. Although the resources were important for physical survival and customary practises were important, the land was always important for without it the Hapu had nothing.

Further up river were the papakāinga of Pukewarangi, Puketarata and Parihamore. These papakāinga were located close to each other and shared resources and strategies in times of conflict with other Hapu or lwi. Pukewarangi and Parihamore were settlements as well as defensive strongholds whilst Puketarata was a settlement which stored food reserves.

## Waiau Stream and tributaries (as shown on deed plan OTS-043-42)

The Waiau is located north of Waitara and springs from the land and flows to the Tasman Sea. It is in the rohe of Ngāti Rahiri.

The social, cultural, historical and spiritual importance of the Waiau Stream illustrated through Te Atiawa traditions and histories. The traditions and histories also represent the spiritual links and an unbroken continuity with Te Atiawa tipuna and present generations and reinforce Te Atiawa tribal identity.

Apart from its other important aspects the Waiau is important as a boundary marker between Te Atiawa and Ngāti Mutunga. The Te Atiawa northern coastal boundary point, Te Rau O Te Huia, is on the banks of the Waiau.

### Waihi Stream and tributaries (as shown on deed plan OTS-043-43)

The Waihi is located north of Waitara and springs from the land and flows to the Tasman Sea. It is located in the rohe of Ngāti Rahiri Hapu.

The social, cultural, historical and spiritual importance of Waihi Stream is illustrated through Te Atiawa traditions and histories. The traditions and histories also represent the spiritual links and an unbroken continuity with Te Atiawa tipuna and present generations and reinforce Te Atiawa tribal identity.

## Waihowaka Stream and tributaries as shown on deed plan OTS-043-44)

The Waihowaka is located in Bell Block and springs from the land and flows to the Tasman Sea. It is within the rohe of Puketapu Hapu.

The social, cultural, historical and spiritual importance of the Waihowaka Stream is illustrated through Te Atiawa traditions and histories. The traditions and histories also represent the spiritual links and an unbroken continuity with Te Atiawa tipuna and present generations and reinforce Te Atiawa tribal identity.

## Waiongana Stream and tributaries (as shown on deed plan OTS-043-45)

The Waiongana flows from Taranaki Maunga to the Tasman Sea and is in the rohe Puketapu Hapu.

The social, cultural, historical and spiritual importance of the Waiongana Stream is illustrated through Te Atiawa traditions and histories. The traditions and histories also represent the spiritual links and an unbroken continuity with Te Atiawa tipuna and present generations and reinforce Te Atiawa tribal identity.

## Waipapa Stream and tributaries (as shown on deed plan OTS-043-45)

The Waipapa is located north of Waitara and springs from the land and flows to the Tasman Sea. It is located in the rohe of Ngāti Rahiri Hapu.

The social, cultural, historical and spiritual importance of the Waipapa Stream is illustrated through Te Atiawa traditions and histories. The traditions and histories also represent the spiritual links and an unbroken continuity with Te Atiawa tipuna and present generations and reinforce Te Atiawa tribal identity.

### Waipu Stream and tributaries (as shown on deed plan OTS-043-46)

The Waipu Lagoons are located on the coast and are within the rohe of Puketapu Hapu.

The social, cultural, historical and spiritual importance of the Waipu is illustrated through Te Atiawa traditions and histories. The traditions and histories also represent the spiritual links and an unbroken continuity with Te Atiawa tipuna and present generations and reinforce Te Atiawa tribal identity.

## Waitaha Stream and tributaries (as shown on deed plan OTS-043-48)

The Waitaha is located in Bell Block and springs from the land and flows to the Tasman Sea. It is in the rohe of Puketapu Hapu.

The social, cultural, historical and spiritual importance of the Waitaha Stream is illustrated through Te Atiawa traditions and histories. The traditions and histories also represent the spiritual links and an unbroken continuity with Te Atiawa tipuna and present generations and reinforce Te Atiawa tribal identity.

## Waitara River and tributaries (as shown on deed plan OTS-043-49)

The Waitara River is one of the major rivers in the Te Atiawa rohe and takes its name from the legend of Te Whaitara-nui-a-Wharematangi-i-te-kimi-i-tana-matua-i-a-Ngarue. The Waitara flows through the rohe of the Hapu of Manukorihi, Otaraua, Pukerangiora and Ngāti Rahiri.

The Waitara River, unlike other substantial rivers within Taranaki, does not flow directly from Maunga Taranaki but springs from the Manganui River which flows off the mountain and converges with the Waitara River.

The Waitara river mouth was one of the first areas to be settled in Aotearoa and life was sustained here by the abundant resources provided by the reefs and wetlands. There were many kainga and tauranga waka at the mouth of the Waitara and the kainga later became seasonal fishing villages as Te Atiawa spread along and inhabited the entire length of the Waitara River, One of the streams, Mangahinau, was the mooring site for the largest Te Atiawa war waka, Eanganui.

There were many papakāinga along the banks of the Waitara, such as Ngangana, Kuikui, Te Whanga, Huirapa, Werohia, Aorangi, Puketapu, Mamaku, Tokitahi, Purimu, Karaka, Te Awaiotetaki, Manukorihi, Pukerangiora, Mangaemiemi / Te Ahikaroa, Wakatete, Kerepapaka, Tahunakau, and Taumaatene. The Waitara River provided an abundance of fish, inanga, tuna/eel, piharau, kahawai, yellow eyed mullet, flounder, herrings, kokopu, weka, pukeko, ducks. One of the river's tributaries, the Tangaroa, was an important spawing area for inanga and native fish. The Hapu fished from purpose built platforms and this technique continues today to describe customary fishing locations on the river. Each whakaparu was named and these names remain and continue to be used by Te Atiawa today. The mara / gardens along the river included Te Rore, Mangahinau, Panekeneke, Opakaru, Te Ramarama and Mangaemiemi. The ururpaa include Te Rohutu, Manaaiti, Pukehou, Teremutu and Ngangana. The natural defences and height provided by the cliffs provided control of the Waitara Rriver. Aorangi along with Pukekohe and Manukorihi, formed a triangle of strongly defended paa in the valley. In its upper reaches, its cliffs provided defence for Pukerangora Pa and in one battle many Pukerangiora people jumped from the cliffs into the Waitara River.

The river continues to be, an important resource for mahinga kai. Contemporary uses of the site include cultural harvesting (fish, whitebait) and the site is valued because of its biodiversity and conservation values.

Te Atiawa has a physical, historical and spiritual relationship with the Waitara River. All elements of the natural environment possess a life force, or mauri. This is a critical element of the spiritual relationship of Te Atiawa to the Waitara River which has a spiritual force and personality of its own.

The Waitara River has been, and continues to be an integral part of the social, spiritual and physical fabric of Te Atiawa and is celebrated in karakia, waiata and pepeha.

#### Waiwhakaiho River and tributaries (as shown on deed plan OTS-043-50)

The Waiwhakaiho River is located in the suburb of Fitzroy, New Plymouth and flows from Taranaki Maunga to the Tasman Sea. It is one of the largest rivers in the Te Atiawa rohe and has several tributaries including the Mangaone and Mangorei. At its mouth today there is a man made waterway, Lake Rotomanu which was created in the 1960s to provide a habitat and refuge for wildlife and is also used for recreational purposes.

The Waiwhakaiho River is the ancient boundary marker between Ngāti Te Whiti and Ngāti Tawhirikura and is embodied in pepeha and korero tawhito. In former times the

Waiwhakaiho River marked the boundary of the rohe of Puketapu, Ngāti Tawhirikura and Ngāti Te Whiti.

The Waiwahakaiho River was very important because of the abundant resources which sustained the physical and metaphysical needs of the papakāinga and communities along its banks, papakāinga such as Rewa Rewa, Waiwhakaiho River, Raiomiti, Te Ngaere, Pukemapo, Te Renega, Pukeotepua and Papamoa.

The Waiwhakaiho River mouth, the wetlands and associated water bodies were important because of resources such as raupo, water, ferns, berries, birds, fish, flax and kaimoana. The river fish and whitebait were caught from particular purpose built sites called whakaparu and these remain and continue to be used today.

There were several papakāinga on the river from its mouth to further inland. Rewa Rewa was located on a hill above the river mouth and was an ancient paa which, over the generations, housed a large population. Other papakāinga along the river were Waiwhakaiho River, Raiomiti, Te Ngaere, Pukemapo, Te Rerenga, Puke O Te Pua and Papamoa. The river was also used as a means of transport to nearby papakāinga to trade food and taonga and to maintain whanaungatanga.

The Waiwhakaiho River remains an important river today. Te Atiawa has a physical, historical and spiritual relationship with the Waiwhakaiho River. All elements of the natural environment possess a life force, or mauri. This is a critical element of the spiritual relationship of Te Atiawa to the Waiwhakaiho River which has a spiritual force and personality of its own.

The Waiwhakaiho River has been, and continues to be an integral part of the social, spiritual and physical fabric of Te Atiawa and is celebrated in karakia, waiata and pepeha.

## From Herekawe Stream to Onaero River (referred to in clause 5.11.1(rr) of the deed as Te Atiawa Coastal Marine Area (as shown on deed plan OTS-043-51)

This statement describes the Te Atiawa association and values in relation to its coastal marine area.

The Te Atiawa rohe commences from Te Rau O Te Huia, along the coast westward to the Herekawe, inland to Tahuna Tutawa, thence to Whakangeregere, continuing to Taramoukou, thence turning northwards to Te Rau O Te Huia.

The coastal marine area was part of the natural world which encompassed the expanses of Ranginui, the immensity of Papatuanuku, and the vastness of Tangaroa. It was an important part of the tribal rohe and included land, outlets, streams, rivers, lagoons, reefs, beaches

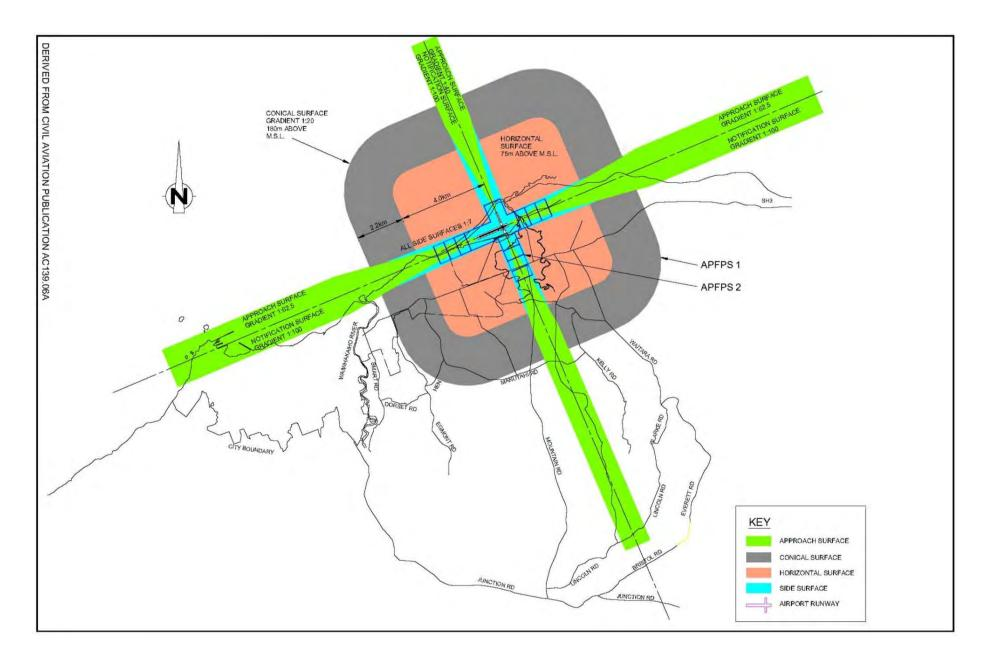
and sand hills. Just as hapu exercised mana over the whenua, so it exercised mana over the moana.

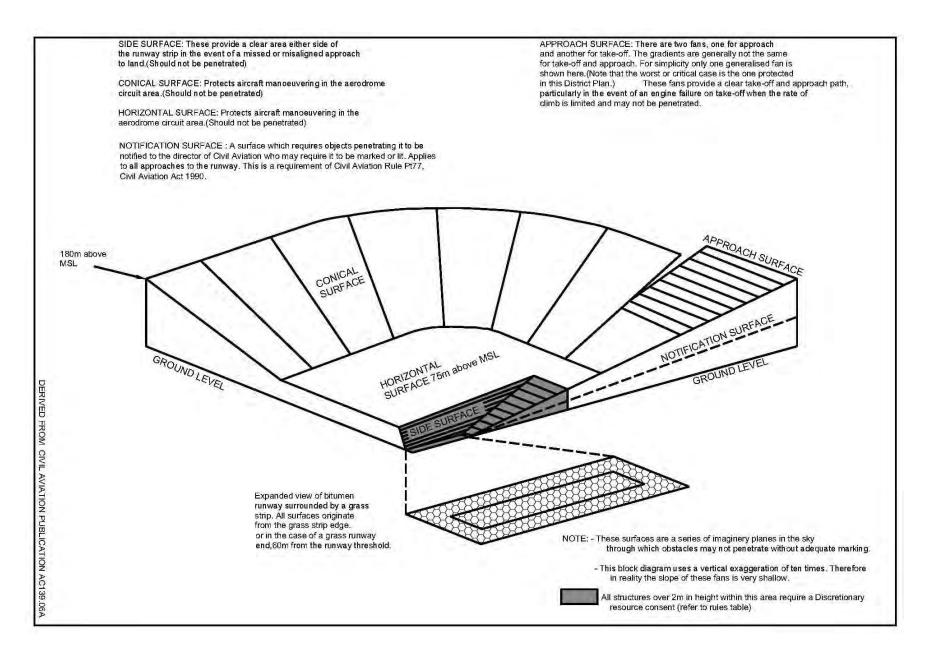
The Te Atiawa social, cultural and spiritual relationship with the coastal marine area was very important and is one of long-standing which began with the first Te Atiawa tupuna and has continued through the centuries to the present day. Many of the first settlements in the rohe, such as Nga Motu and the Waitara River, were on the coast. The papakāinga was the centre of social, cultural, economic and spiritual wellbeing. Papapakāinga such as Puke Ariki, Purakau, Rewa Rewa and MaNgāti were located on the coast close to the valued resources of water, mahinga kai and kaimoana. The resources sustained and nourished the lwi and were important to ensure survival and to maintain the spiritual, cultural and economic prosperity of Te Atiawa. The spiritual relationship was embodied in the ideologies, kawa, karakia and tikanga such as rahui. Every reef and lagoon was named and these names remain and the resources are harvested and customary rights continue to be exercised. Examples of the reefs are Papamoa, Tarawhata, Kawaroa, Arakaitai and Mangati. The sites also include urupa and tauranga waka, such as Autere. Te Atiawa has and continues to exercise, its kaitiakitanga on the coastline from the Herekawe to Te Rau O Te Huia.

The cultural and spiritual importance of the coastline and marine area continues to be embodied in waiata pepeha, traditions and histories and continues to underpin the mana and mauri of the Te Atiawa hapu. These ideologies and histories reinforce the connection, tribal identity and continuity between the generations to th

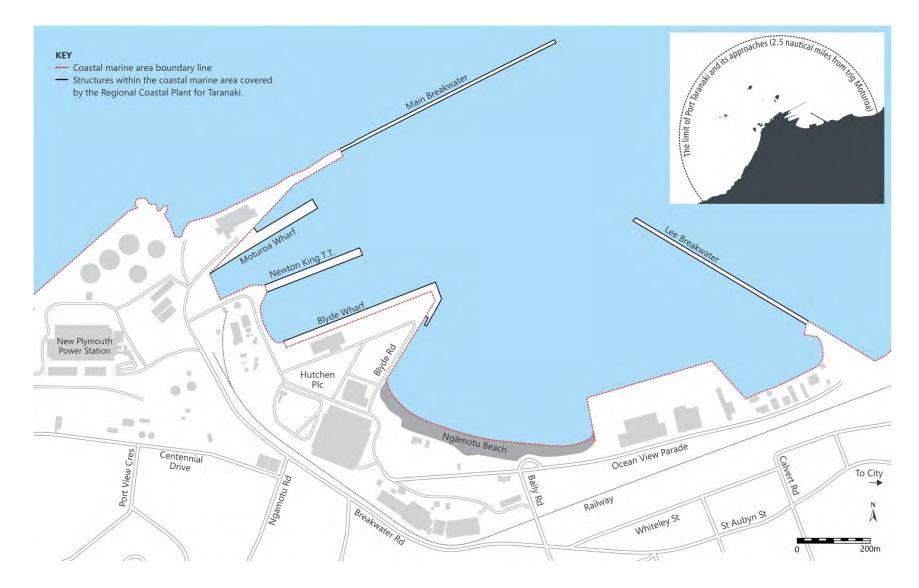
## Appendix 3 – New Plymouth airport flight path protection surfaces

The flight path protection surfaces are given effect through Policy 6.





## Appendix 4 – Port Taranaki and its approaches



COASTAL PLAN FOR TARANAKI

## Appendix 5 – Resource Management (Marine Pollution) Regulations 1998

## Appendix 6 – New Plymouth District Council port noise control boundaries

