# Todd Petroleum Mining Company Ltd Kapuni Production Station

Monitoring Programme
Annual Report
2020-2021

Technical Report 2021-36





Taranaki Regional Council Private Bag 713 Stratford

ISSN: 1178-1467 (Online) Document: 2840373 (Word) Document: 2850912 (Pdf)

March 2022

# Todd Petroleum Mining Company Kapuni Production Station

Monitoring Programme
Annual Report
2020-2021

Technical Report 2021-36

# Todd Petroleum Mining Company Ltd Kapuni Production Station

Monitoring Programme
Annual Report
2020-2021

Technical Report 2021-36

Taranaki Regional Council Private Bag 713 Stratford

ISSN: 1178-1467 (Online) Document: 2840373 (Word) Document: 2850912 (Pdf)

March 2022

# **Executive summary**

Todd Petroleum Mining Company Ltd (Todd Petroleum) operates the Kapuni Production Station located on Palmer Road in the Kapuni catchment. This report for the period July 2020 to June 2021 describes the monitoring programme implemented by the Taranaki Regional Council (the Council) to assess Todd Petroleum's environmental and consent compliance performance during the period under review. The report also details the results of the monitoring undertaken and assesses the environmental effects of Todd Petroleum's activities.

# During the monitoring period, Todd Petroleum Mining Company Ltd demonstrated an overall high level of environmental performance.

Todd Petroleum holds four resource consents for the production station, which includes a total of 36 conditions setting out the requirements that Todd Petroleum had to satisfy. Todd Petroleum holds one consent to discharge stormwater into the Kapuni stream, one consent to discharge emissions into the air, and two consents relating to structures in the Kapuni Stream. Todd Petroleum also hold a further 26 resource consents for production activities at wellsites associated with the Kapuni Production Station.

The Council's monitoring programme for the year under review included four inspections, six water samples collected for physicochemical analysis, one biomonitoring survey of receiving waters, and two ambient air quality analyses.

Receiving water inspections, in conjunction with sampling conducted by both the Council and Todd Petroleum during the 2020-2021 period, showed that the site discharges were not causing any adverse effects in the Kapuni Stream. This was supported by the findings of the macroinvertebrate survey.

There were no adverse effects on the environment resulting from the exercise of the air discharge consents. Ambient air quality monitoring at the Kapuni Production Station showed that levels of carbon monoxide, combustible gases,  $PM_{10}$  particulates, and nitrogen oxides were all below levels of concern at the time of sampling. No offensive or objectionable odours were detected beyond the boundary during inspections and there were no complaints in relation to air emissions from the site.

During the period under review, Todd Petroleum demonstrated an overall high level of both environmental performance and administrative compliance with the resource consents. There were no unauthorised incidents recorded by the Council in relation to Todd Petroleum's activities. The Kapuni Production Station was well managed and maintained.

For reference, in the 2020-2021 year, consent holders were found to achieve a high level of environmental performance and compliance for 86% of the consents monitored through the Taranaki tailored monitoring programmes, while for another 11% of the consents, a good level of environmental performance and compliance was achieved.

In terms of overall environmental and compliance performance by the consent holder over the last several years, this report shows that the consent holder's performance remains at a high level.

This report includes recommendations for the 2021-2022 year.

# **Table of contents**

					Page
1		Introduction	on		1
	1.1	Complia	nce monito	ring programme reports and the Resource Management Act 1991	1
		1.1.1	Introduct	ion	1
		1.1.2	Structure	of this report	1
		1.1.3	The Reso	urce Management Act 1991 and monitoring	1
		1.1.4	Evaluatio	n of environmental and administrative performance	2
	1.2	Process	description		3
	1.3	Resource	e consents		4
		1.3.1	Kapuni Pr	oduction Station	4
		1.3.2	Associate	d wellsites	5
	1.4	Monitor	ing prograr	nme	7
		1.4.1	Introduct	ion	7
		1.4.2	Programn	ne liaison and management	7
		1.4.3	Site inspe	ections	7
		1.4.4	Chemical	sampling	7
		1.4.5	Biomonit	oring surveys	8
2		Results			9
	2.1	Water			9
		2.1.1	Inspection	ns	9
		2.1.2	Results of	f discharge monitoring	9
		2.1.3	Provision	of consent holder data	10
		2.1.4	Results of	f receiving environment monitoring	11
			2.1.4.1	Chemical	11
			2.1.4.2	Biomonitoring	11
		2.1.5	Consente	d water abstractions	12
	2.2	Air			13
		2.2.1	Inspection	ns	13
		2.2.2	Results of	f receiving environment monitoring	13
			2.2.2.1	Carbon monoxide and combustible gases	13
			2.2.2.2	PM <sub>10</sub> particulates	14
			2.2.2.3	Nitrogen oxides	15
		2.2.3	Summary	of flaring volumes reported by Todd Petroleum	16

2.3	incidents, investigations, and interventions	16
3	Discussion	18
3.1	Discussion of site performance	18
3.2	Environmental effects of exercise of consents	18
3.3	Evaluation of performance	18
3.4	Recommendations from the 2019-2020 Annual Report	22
3.5	Alterations to monitoring programmes for 2021-2022	22
4	Recommendations	23
Glossary o	f common terms and abbreviations	24
Bibliograp	ny and references	26
Appendix	Resource consents held by Todd Petroleum Mining Company Ltd	
	List of tables	
Table 1	Resource consents relating to the Kapuni Production Station	4
Table 2	Resource consents for production activities at the Kapuni wellsites	5
Table 3	Results of discharge monitoring at Kapuni Production Station (STW002014)	10
Table 4	Kapuni Production Station stormwater discharge results summary for 2020-2021	10
Table 5	Receiving environment results for Kapuni Stream	11
Table 6	Results of carbon monoxide and LEL monitoring at Kapuni Production Station	14
Table 7	Daily averages of PM <sub>10</sub> results from monitoring at Kapuni Production Station	15
Table 8	Summary of performance for consent 0633-3	18
Table 9	Summary of performance for consent 4054-6	19
Table 10	Summary of performance for consent 5960-1	20
Table 11	Summary of performance for Consent 9555-1	21
Table 12	Evaluation of environmental performance over time	21
	List of figures	
Figure 1	Kapuni Production Station and associated sampling sites	9
Figure 2	Biomonitoring sites in the Kapuni Stream	12
Figure 3	Air monitoring sites at Kapuni Production Station for 2020-2021	13
Figure 4	Ambient carbon monoxide levels in the vicinity of Kapuni Production Station	14
Figure 5	$PM_{10}$ concentrations ( $\mu g/m^3$ ) at Kapuni Production Station	15
Figure 6	Monthly gas flaring for Kapuni Production Station under consent 4054-6	16
	List of photos	
Photo 1	Kapuni Production Station	4

#### 1 Introduction

# 1.1 Compliance monitoring programme reports and the Resource Management Act 1991

#### 1.1.1 Introduction

This report is for the period July 2020 to June 2021 by the Taranaki Regional Council (the Council) on the monitoring programme associated with resource consents held by Todd Petroleum Mining Company Ltd (Todd Petroleum). Todd Petroleum operates the Kapuni Production Station situated on Palmer Road, Kapuni, together with its associated wellsites.

The report includes the results and findings of the monitoring programme implemented by the Council in respect of the consents held by Todd Petroleum that relate to discharges of water within the Kapuni catchment, structures in the Kapuni Stream, and emissions to air from the production station site.

One of the intents of the *Resource Management Act 1991* (RMA) is that environmental management should be integrated across all media, so that a consent holder's use of water, air, and land should be considered from a single comprehensive environmental perspective. Accordingly, the Council generally implements integrated environmental monitoring programmes and reports the results of the programmes jointly. This report discusses the environmental effects of Todd Petroleum's use of water, land and air, and is the 30<sup>th</sup> combined annual report by the Council for the Kapuni Production Station.

#### 1.1.2 Structure of this report

Section 1 of this report is a background section. It sets out general information about:

- consent compliance monitoring under the RMA and the Council's obligations;
- the Council's approach to monitoring sites though annual programmes;
- the resource consents held by Todd Petroleum in the Kapuni catchment;
- the nature of the monitoring programme in place for the period under review; and
- a description of the activities and operations conducted at the Kapuni Production Station.

**Section 2** presents the results of monitoring during the period under review, including scientific and technical data.

Section 3 discusses the results, their interpretations, and their significance for the environment.

**Section 4** presents recommendations to be implemented in the 2021-2022 monitoring year.

A glossary of common abbreviations and scientific terms, and a bibliography, are presented at the end of the report.

#### 1.1.3 The Resource Management Act 1991 and monitoring

The RMA primarily addresses environmental 'effects' which are defined as positive or adverse, temporary or permanent, past, present or future, or cumulative. Effects may arise in relation to:

- a. the neighbourhood or the wider community around an activity, and may include cultural and socialeconomic effects;
- b. physical effects on the locality, including landscape, amenity and visual effects;
- c. ecosystems, including effects on plants, animals, or habitats, whether aquatic or terrestrial;

- d. natural and physical resources having special significance (for example recreational, cultural, or aesthetic); and
- e. risks to the neighbourhood or environment.

In drafting and reviewing conditions on discharge permits, and in implementing monitoring programmes, the Council is recognising the comprehensive meaning of 'effects' in as much as is appropriate for each activity. Monitoring programmes are not only based on existing permit conditions, but also on the obligations of the RMA to assess the effects of the exercise of consents. In accordance with Section 35 of the RMA, the Council undertakes compliance monitoring for consents and rules in regional plans, and maintains an overview of the performance of resource users and consent holders. Compliance monitoring, including both activity and impact monitoring, enables the Council to continually re-evaluate its approach and that of consent holders to resource management and, ultimately, through the refinement of methods and considered responsible resource utilisation, to move closer to achieving sustainable development of the region's resources.

#### 1.1.4 Evaluation of environmental and administrative performance

Besides discussing the various details of the performance and extent of compliance by the Company, this report also assigns them a rating for their environmental and administrative performance during the period under review.

Environmental performance is concerned with <u>actual or likely effects</u> on the receiving environment from the activities during the monitoring year. Administrative performance is concerned with the Company's approach to demonstrating consent compliance <u>in site operations and management</u> including the timely provision of information to Council (such as contingency plans and water take data) in accordance with consent conditions.

Events that were beyond the control of the consent holder <u>and</u> unforeseeable (that is a defence under the provisions of the RMA can be established) may be excluded with regard to the performance rating applied. For example loss of data due to a flood destroying deployed field equipment.

The categories used by the Council for this monitoring period, and their interpretation, are as follows:

#### **Environmental Performance**

**High:** No or inconsequential (short-term duration, less than minor in severity) breaches of consent or regional plan parameters resulting from the activity; no adverse effects of significance noted or likely in the receiving environment. The Council did not record any verified unauthorised incidents involving environmental impacts and was not obliged to issue any abatement notices or infringement notices in relation to such impacts.

**Good:** Likely or actual adverse effects of activities on the receiving environment were negligible or minor at most. There were some such issues noted during monitoring, from self-reports, or during investigations of incidents reported to the Council by a third party but these items were not critical, and follow-up inspections showed they have been dealt with. These minor issues were resolved positively, co-operatively, and quickly. The Council was not obliged to issue any abatement notices or infringement notices in relation to the minor non-compliant effects; however abatement notices may have been issued to mitigate an identified potential for an environmental effect to occur.

#### For example:

- High suspended solid values recorded in discharge samples, however the discharge was to land or to receiving waters that were in high flow at the time;
- Strong odour beyond boundary but no residential properties or other recipient nearby.

**Improvement required**: Likely or actual adverse effects of activities on the receiving environment were more than minor, but not substantial. There were some issues noted during monitoring, from self-reports, or during investigations of incidents reported to the Council by a third party. Cumulative adverse effects of a persistent minor non-compliant activity could elevate a minor issue to this level. Abatement notices and infringement notices may have been issued in respect of effects.

**Poor:** Likely or actual adverse effects of activities on the receiving environment were significant. There were some items noted during monitoring, from self-reports, or during investigations of incidents reported to the Council by a third party. Cumulative adverse effects of a persistent moderate non-compliant activity could elevate an 'improvement required' issue to this level. Typically there were grounds for either a prosecution or an infringement notice in respect of effects.

#### Administrative performance

**High:** The administrative requirements of the resource consents were met, or any failure to do this had trivial consequences and were addressed promptly and co-operatively.

**Good:** Perhaps some administrative requirements of the resource consents were not met at a particular time, however this was addressed without repeated interventions from the Council staff. Alternatively adequate reason was provided for matters such as the no or late provision of information, interpretation of 'best practical option' for avoiding potential effects, etc.

**Improvement required:** Repeated interventions to meet the administrative requirements of the resource consents were made by Council staff. These matters took some time to resolve, or remained unresolved at the end of the period under review. The Council may have issued an abatement notice to attain compliance.

**Poor:** Material failings to meet the administrative requirements of the resource consents. Significant intervention by the Council was required. Typically there were grounds for an infringement notice.

For reference, in the 2020-2021 year, consent holders were found to achieve a high level of environmental performance and compliance for 86% of the consents monitored through the Taranaki tailored monitoring programmes, while for another 11% of the consents, a good level of environmental performance and compliance was achieved. <sup>1</sup>

# 1.2 Process description

The Kapuni Production Station is located approximately in the middle of the Kapuni gas field, and adjacent to the Kapuni Gas Treatment Plant (KGTP). Exploration of the Kapuni Field began in 1959, and production began at Kapuni in 1969.

The function of the Kapuni Production Station is to gather the gas and condensate from the wellsites. The gas is delivered to KGTP for processing. The condensate gathered at the production station is treated and stabilised for storage and export to the Paritutu Tank Farm.

Three flares operate continuous pilots, which burn as yellow flames and are visible at night. The Kapuni Stream separates two of the flares from the remainder of the Kapuni Production Station site. The flares are linked to the main site by high and low pressure piping systems carried on a single span girder bridge with vehicular access via a ford through the Kapuni Stream. The flares are surrounded by farmland and the

<sup>&</sup>lt;sup>1</sup> The Council has used these compliance grading criteria for more than 17 years. They align closely with the 4 compliance grades in the MfE Best Practice Guidelines for Compliance, Monitoring and Enforcement, 2018

nearest dwelling is more than 300 m from the flare stacks. The other flare is located in the north eastern corner of the site.



Photo 1 Kapuni Production Station

#### 1.3 Resource consents

# 1.3.1 Kapuni Production Station

Todd Petroleum holds four resource consents relating to the Kapuni Production Station, the details of which are summarised in Table 1 below. Summaries of the conditions attached to each permit are set out in Section 3 of this report.

A summary of the various consent types issued by the Council is included in Appendix I, as are copies of all permits held by Todd Petroleum during the period under review.

Table 1 Resource consents relating to the Kapuni Production Station

Consent number	Purpose	Granted	Review	Expires			
	Water discharge permit						
0633-3	To discharge treated stormwater from the Kapuni Production Station into the Kapuni Stream.	August 2011	June 2023	June 2029			
	Air discharge permit						
4054-6	To discharge emissions into the air from combustion involving flaring of petroleum products and miscellaneous emissions incidental to the treatment of gas at the Kapuni Production Station	November 2017	June 2023	June 2035			
	Land use permits						
5960-1	To erect, place, use and maintain a concrete ford on the bed of the Kapuni Stream for access purposes.	February 2002	-	June 2023			

Consent number	Purpose	Granted	Review	Expires
9555-1	To disturb the bed of the Kapuni Stream for the purpose of undertaking maintenance work on the fire water intake chamber	April 2013	June 2023	June 2029

#### 1.3.2 Associated wellsites

Todd Petroleum also holds consents for production activities at wellsites associated with the Kapuni Production Station and these are summarised in Table 2.

Table 2 Resource consents for production activities at the Kapuni wellsites

Wellsite	Consent	Purpose	Issue Date	Expiry
	6200-2	To discharge treated stormwater from hydrocarbon exploration and production operations at the KA-1/7/19/20 wellsite onto and into land	17/11/2017	2035
KA-1/7/19/20	6646-1	To take and use groundwater from a bore as a contingency backup supply for fire fighting, well killing, workover and domestic purposes at the KA-1/7 wellsite	18/07/2005	2023
	6822-1	To discharge emissions into the air from well workovers and in emergency situations and miscellaneous emissions associated with production activities at the KA-1/7 wellsite	21/03/2006	2023
	0611-3	To take and use groundwater from a bore as a contingency backup supply for fire fighting, well killing, workover and domestic purposes at the KA-2 wellsite	18/07/2005	2023
KA-2	3267-3	To discharge stormwater from the KA-2 wellsite into the Kapuni Stream	02/08/2011	2029
	6823-1	To discharge emissions into the air from well workovers and in emergency situations and miscellaneous emissions associated with production activities at the KA-2 wellsite	21/03/2006	2023
	0610-3	To take and use groundwater from a bore as a contingency backup supply for fire fighting, well killing, workover and domestic purposes at the KA-3 wellsite	18/07/2005	2023
KA-3	3268-3	To discharge stormwater from the KA-3 wellsite into an unnamed tributary of the Inaha Stream	02/08/2011	2029
	6824-1	To discharge emissions into the air from well workovers and in emergency situations and miscellaneous emissions associated with production activities at the KA-3 wellsite	21/03/2006	2023
	2365-3	To discharge stormwater from the KA-4/14 wellsite into an unnamed tributary of the Waiokura Stream	02/08/2011	2029
KA-4/14	6645-1	To take and use groundwater from a bore as a contingency backup supply for fire fighting, well killing, workover and domestic purposes at the KA-4/14 wellsite	18/07/2005	2023

Wellsite	Consent	Purpose	Issue Date	Expiry
	6825-1	To discharge emissions into the air from well workovers and in emergency situations and miscellaneous emissions associated with production activities at the KA-4/14 wellsite	21/03/2006	2023
	6199-2	To discharge treated stormwater from hydrocarbon exploration and production operations at the KA-5/10 wellsite onto and into land	17/11/2017	2035
KA-5/10	6826-1	To discharge emissions into the air from well workovers and in emergency situations and miscellaneous emissions associated with production activities at the KA-5/10 wellsite	21/03/2006	2023
KA-6/11/17	3266-3	To discharge stormwater from the KA-6/11/17 wellsite into an unnamed tributary of the Inaha Stream	02/08/2011	2029
KA-6/11/17	6827-1	To discharge emissions into the air from well workovers and in emergency situations and miscellaneous emissions associated with production activities at the KA-6/11 wellsite	21/03/2006	2023
7114-1		To discharge liquids onto and into land from a purpose built, blow down pit at the KA-6/11 wellsite	19/06/2007	2023
	3265-3	To discharge stormwater from the KA-8/12/15/18 wellsite into an unnamed tributary of the Inaha Stream	02/08/2011	2029
KA- 8/12/15/18	6828-1	To discharge emissions into the air from well workovers and in emergency situations and miscellaneous emissions associated with production activities at the KA-8/12/15 wellsite	21/03/2006	2023
	7113-1	To discharge liquids onto and into land from a purpose built, blow down pit at the KA-8/12/15 wellsite	19/06/2007	2023
KA-9	5871-2	To discharge treated stormwater from hydrocarbon exploration and production operations at the KA-9/16 wellsite onto and into land	17/11/2017	2035
	5874-2	To use a pipeline bridge over the Kapuni Stream	16/11/2017	2035
	1105-3	To discharge stormwater from the KA-13 wellsite into the Kapuni Stream	02/08/2011	2029
KA-13	6829-1	To discharge emissions into the air from well workovers and in emergency situations and miscellaneous emissions associated with production activities at the KA-13 wellsite	21/03/2006	2023
	7005-1	To discharge liquids onto and into land from a purpose built, blow down pit at the KA-13 wellsite	24/11/2006	2023
Various	6647-1	To take and use water from the Kapuni Stream for fire fighting, well killing and well workover purposes for emergency backup supply at various wellsites	27/09/2005	2023

## 1.4 Monitoring programme

#### 1.4.1 Introduction

Section 35 of the RMA sets obligations upon the Council to gather information, monitor and conduct research on the exercise of resource consents within the Taranaki region. The Council is also required to assess the effects arising from the exercising of these consents and report upon them.

The Council may therefore make and record measurements of physical and chemical parameters, take samples for analysis, carry out surveys and inspections, conduct investigations and seek information from consent holders.

The monitoring programme for the Kapuni Production Station consisted of four primary components.

#### 1.4.2 Programme liaison and management

There is generally a significant investment of time and resources by the Council in:

- ongoing liaison with resource consent holders over consent conditions and their interpretation and application;
- · discussion over monitoring requirements;
- preparation for any consent reviews, renewals or new consent applications;
- advice on the Council's environmental management strategies and content of regional plans; and
- consultation on associated matters.

#### 1.4.3 Site inspections

The Kapuni Production Station was visited four times during the monitoring period. With regard to consents for the abstraction of or discharge to water, the main points of interest were plant processes with potential or actual discharges to receiving watercourses, including contaminated stormwater and process wastewaters. Air inspections focused on plant processes with associated actual and potential emission sources and characteristics, including potential odour, dust, noxious or offensive emissions. Sources of data being collected by the Company were identified and accessed, so that performance in respect of operation, internal monitoring, and supervision could be reviewed by the Council. The neighbourhood was surveyed for environmental effects.

#### 1.4.4 Chemical sampling

The Council undertook sampling of both the discharges from the site and the water quality upstream and downstream of the discharge point and mixing zone.

The Kapuni Production Station discharge was sampled twice, and the sample analysed for chlorides, conductivity, hydrocarbons, pH, suspended solids and turbidity. The Kapuni Stream was sampled concurrently, and the samples analysed for the same constituents.

The Council undertook sampling of the ambient air quality outside the boundary of the site. A multi-gas meter was deployed on one occasion in the vicinity of the plant, with monitoring consisting of continuous measurements of gas concentrations for the gases of interest (carbon monoxide and combustible gases). A PM<sub>10</sub> particulate monitor was deployed concurrently with the multi-gas meter. Two nitrogen oxide measuring devices were also deployed in the vicinity of the plant on one occasion during the year under review.

# 1.4.5 Biomonitoring surveys

A biological survey was performed on one occasion in the Kapuni Stream, to determine whether or not the discharges of stormwater from the Kapuni Production Station were having a detrimental effect upon the communities of the stream.

#### 2 Results

#### 2.1 Water

#### 2.1.1 Inspections

Four inspections were carried out at the Kapuni Production Station in the 2020-2021 period. Inspections were undertaken on 16 September and 30 October 2020, and 18 February and 18 June 2021. In general the site was found to be neat and tidy with no significant issues noted. No adverse effects were observed in the receiving waters below the point of discharge. Pilot flares were clean burning with no smoke or odours noted.

### 2.1.2 Results of discharge monitoring

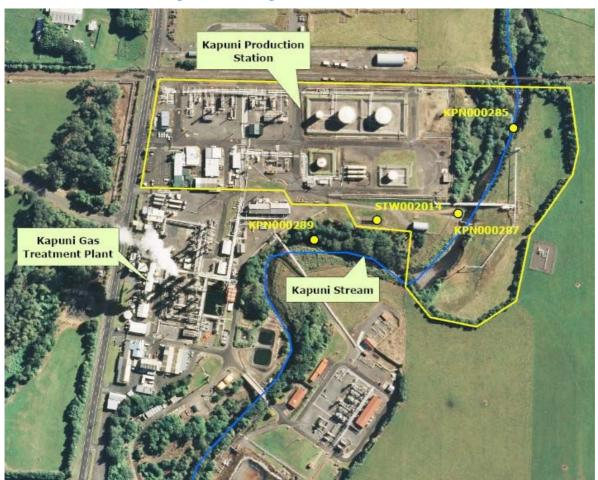


Figure 1 Kapuni Production Station and associated sampling sites

Stormwater at the Kapuni Production Station is treated using two oil-water separators. Stormwater captured beneath equipment and in bunded areas around storage facilities is directed to the first separator for initial treatment. It is then treated in a second separator prior to discharge to the Kapuni Stream. Stormwater from other areas, such as roads, is directed to the second separator.

Chemical water quality sampling of the treated stormwater discharge from the production station was undertaken twice during the 2020-2021 period. Table 3 presents the results of this sampling. The location of the sampling site at the outlet of the second API separator (STW002014) is shown in Figure 1.

Table 3 Results of discharge monitoring at Kapuni Production Station (STW002014)

		Da			
Parameter	Units	21 August 2020	12 May 2021	Consent limits	
Chloride	g/m³	4	13	50	
Conductivity	g/m³	4.3	11.4	-	
Hydrocarbons	g/m³	< 0.7	< 0.7	15	
Suspended solids	g/m³	6	5	100	
рН		7.0	6.6	6.0 - 9.0	
Turbidity	FNU	3.5	4.4	-	

The results show compliance with the conditions of consent 0633-3 at the time of sampling and are indicative of a very clean discharge.

#### 2.1.3 Provision of consent holder data

Todd Petroleum provided the Council with the results for daily composite samples of the Kapuni Production Station stormwater discharge, sampled at the outfall from the final separator. The results are summarised in Table 4.

Table 4 Kapuni Production Station stormwater discharge results summary for 2020-2021

Month	_	carbons 'm³)	•	ed solids m³)	рН		Chloride	
Consent limits	1	5	10	00	6.0 –	9.0	50	
	Max	Average	Max	Average	Range	Average	Max	Average
July 2020	<5	<5	17	<3	6.0 - 6.6	6.2	17	10
August 2020	<5	<5	9	<4	5.9 – 6.4	6.1	15	10
September 2020	<5	<5	37	<5	6.1 – 6.7	6.3	22	14
October 2020	<5	<5	14	<4	6.2 – 7.0	6.5	35	14
November 2020	<5	<5	11	<3	6.2 – 6.8	6.5	28	12
December 2020	9	<5	16	7	6.3 – 7.5	7.0	65	15
January 2021	<5	<5	16	5	6.6 – 7.5	7.1	26	12
February 2021	<5	<5	9	5	6.4 – 7.4	6.4	14	10
March 2021	<5	<5	11	6	6.5 – 7.4	7.0	12	9
April 2021	<5	<5	10	5	6.6 – 7.4	7.1	12	8
May 2021	6	<5	26	6	6.4 – 7.1	6.7	52	24
June 2021	5	<5	11	5	6.4 – 6.9	6.7	16	10

The results show a consistently clean discharge. Maximum values for hydrocarbons, and suspended solids were below the consent limits throughout the period under review. The pH was within the acceptable range in all samples.

Chloride was generally well below the consented limit of 50 g/m³, with just two of the daily samples exceeding this.

#### 2.1.4 Results of receiving environment monitoring

#### 2.1.4.1 Chemical

Table 5 Receiving environment results for Kapuni Stream

		21 Augı	ust 2020	12 Ma	y 2021	
Parameter	Units	Upstream KPN000287	Downstream KPN000289	Upstream KPN000287	Downstream KPN000289	Consent 0633-3 conditions
Chloride	g/m³	8	8	5	5	-
Conductivity	g/m³	7.7	8.0	5.4	5.3	-
Hydrocarbons	g/m³	< 0.7	< 0.7	< 0.7	< 0.7	No conspicuous oil films or foams
Suspended solids	g/m³	5	4	11	11	No conspicuous change
рН		7.3	7.7	7.2	7.2	-
Turbidity	FNU	1.1	1.4	7.0	6.7	No conspicuous change

Chemical water quality sampling of the Kapuni Stream was undertaken in conjunction with discharge monitoring at points upstream (KPN000287) and downstream (KPN000289) of the discharge point. The results are shown in Table 5 and the sampling sites are shown in Figure 1.

There was negligible difference in receiving water quality upstream and downstream of the production station discharge. This indicates that the discharge was in compliance with consent conditions regarding receiving environment quality at the time of sampling.

#### 2.1.4.2 Biomonitoring

The Council's standard 'kick-sampling' technique was used at two sites (Figure 2) on 2 February 2021 to collect streambed macroinvertebrates from the Kapuni Stream to assess whether stormwater discharges from the Kapuni Production Station had had any adverse effects on the macroinvertebrate communities of this stream. Samples were processed to provide number of taxa (richness), MCI and SQMCI<sub>S</sub> scores for each site.

The MCI is a measure of the overall sensitivity of the macroinvertebrate community to the effects of nutrient pollution in streams. It is based on the presence/absence of taxa with varying degrees of sensitivity to pollution. The SQMCI accounts for taxa abundance as well as sensitivity to pollution, and may reveal more subtle changes in communities. Significant differences in either the MCI or the SQMCI between sites indicate the degree of adverse effects (if any) of the discharges being monitored and enable the overall health of the macroinvertebrate communities to be determined.

Taxa richness was moderate at both sites, and was two taxa fewer at site 2b, downstream of the Kapuni Production Station discharges. Both sites had taxa richness lower than the preceding survey results, by one and six taxa respectively. When compared to the sites' historic medians, taxa richness at site 2 was similar to expected, while site 2b had taxa richness equal to the median. MCI scores of 107 and 118 were recorded at sites 2 and 2b, categorising the two sites as having 'good' macroinvertebrate community health. Both scores were similar to the sites' historical medians, and the score at site 2 was significantly higher than the score at site 2b. At site 2 the score was significantly lower than the preceding survey while at site 2b the score was significantly higher. SQMCI scores were 6.4 and 6.6 at the two sites, categorising both sites as having 'very

good' macroinvertebrate community health. These scores were not significantly different from one another, or from the sites' respective historic medians.

Overall, the macroinvertebrate communities were very similar, with 70% of the taxa recorded in the survey present at both sites. This similarity is reflected in the SQMCI, which did not change significantly between the two sites. The change in macroinvertebrate indices between the two sites is not a significant cause for concern given the similarity in community composition. Furthermore, site 2b, downstream of the discharges recorded higher MCI and SQMCI scores than site 2, upstream of the discharges. The results indicated that stormwater discharges from the Kapuni Production Station had not caused any recent significant adverse effects on the macroinvertebrate communities of the Kapuni Stream.

A copy of the biomonitoring report for this site is available from the Council upon request.

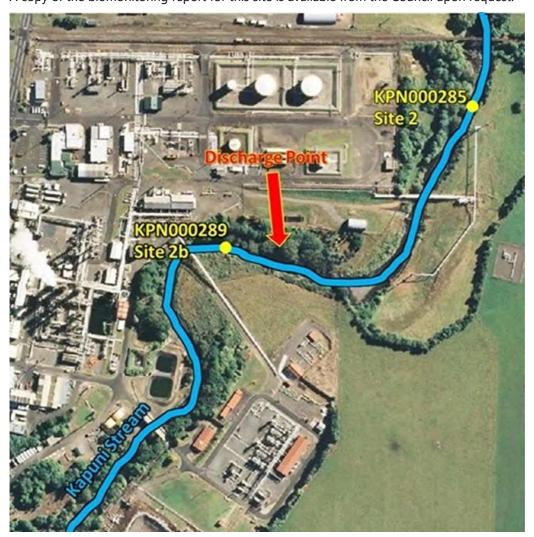


Figure 2 Biomonitoring sites in the Kapuni Stream

#### 2.1.5 Consented water abstractions

No water was abstracted under the water take consents for the Kapuni sites during the period under review.

#### 2.2 Air

#### 2.2.1 Inspections

Air inspections were carried out in conjunction with site inspections as discussed in section 2.1.1 above. Air discharges were all found to be satisfactory, and no offensive, obnoxious or objectionable odours were noted during the inspections.

#### 2.2.2 Results of receiving environment monitoring

#### 2.2.2.1 Carbon monoxide and combustible gases



Figure 3 Air monitoring sites at Kapuni Production Station for 2020-2021

During the monitoring year, a multi-gas meter was deployed on one occasion in the vicinity of the plant. The deployment lasted approximately 41 hours, with the instrument placed in a down-wind position at the start of the deployment. Monitoring consisted of continuous measurements of gas concentrations for the gases of interest (carbon monoxide and combustible gases).

Because of the nature of the activities on the site, it was considered that the primary information of interest in respect of gases potentially emitted from the site was the average downwind concentration, rather than any instantaneous peak value. That is, the long-term exposure levels, rather than short-term maxima, are of most interest. The gas meter was therefore set up to create a data set based on recording the average concentration measured during each minute as raw data. The details of the sample run are summarised in Table 6 and the data from the sample run are presented graphically in Figure 4.

The consent covering air discharges from the Kapuni Production Station has specific limits related to particular gases. Special condition 11 of consent 4054-6 set limits on the carbon monoxide, nitrogen dioxide and fine particles (PM10) concentrations at or beyond the production station's boundary. The Ministry for the Environment's air quality guidelines for carbon monoxide (which are based on health protection) are 30 mg/m³ averaged over a one hour exposure and 10 mg/m³ averaged over an eight hour exposure period. The maximum concentration of carbon monoxide found during the monitoring run was 2.6 mg/m³ while the average concentration for the entire dataset was 0.11 mg/m³ which comply with the Ministry for the Environment's air quality guidelines. This is consistent with the pattern found in previous years.

Table 6 R	Results of carbor	monoxide and LEL	monitoring at Ka	puni Production Station
-----------	-------------------	------------------	------------------	-------------------------

Period (from-to)		19 to 21 May 2021 (41 hours)	
Max	CO(ppm)	2.30 <sup>(1)</sup>	
Σ	LEL(%)	0.20	
Mean	CO(ppm)	0.10 <sup>(1)</sup>	
M W	LEL(%)	0.00	
	CO(ppm)	0.00	
Min	LEL(%)	0.00	

Notes: (1) the instrument records in units of ppm. At 25°C and 1 atm, 1 ppm CO = 1.145 mg/m<sup>3</sup>

(2) because the LEL of methane is equivalent to a mixture of approximately 5% methane in air, then the actual concentration of methane in air can be obtained by dividing the percentage LEL by 20.

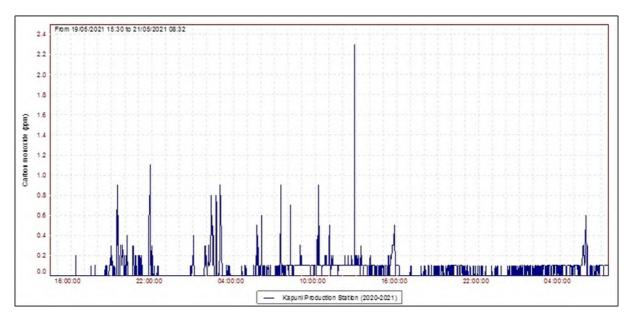


Figure 4 Ambient carbon monoxide levels in the vicinity of Kapuni Production Station

#### 2.2.2.2 PM<sub>10</sub> particulates

In September 2004 the Ministry for the Environment enacted National Environmental Standards (NESs) relating to certain air pollutants. The NES for  $PM_{10}$  particulates is  $50 \ \mu g/m^3$  (24-hour average).

Particulates can be derived from many sources, including motor vehicles (particularly diesel), solid and oil-burning processes for industry and power generation, incineration and waste burning, photochemical processes, and natural sources such as pollen, abrasion, and sea spray.

 $PM_{10}$  particles are linked to adverse health effects that arise primarily from the ability of particles of this size to penetrate the defences of the human body and enter deep into the lungs, significantly reducing the exchange of gases across the lung walls. Health effects from inhaling  $PM_{10}$  include increased mortality and the aggravation of existing respiratory and cardiovascular conditions such as asthma and chronic pulmonary diseases.

During the reporting period, a DustTrak  $PM_{10}$  monitor was deployed on one occasion in the vicinity of Kapuni Production Station. The deployment lasted approximately 40 hours, with the instrument placed in a down-wind position at the start of the deployment. Monitoring consisted of continual measurements of  $PM_{10}$  concentrations. The location of the DustTrak monitor during the sampling run is shown in Figure 3. The results of the sample run are presented in Table 7 and Figure 5.

Table 7 Daily averages of PM<sub>10</sub> results from monitoring at Kapuni Production Station

	19 to 21 May 2021 (40 hours)		
24 hr. set	Day 1 (start to 24 hours) Day 2 (24 hours to end)		
Daily average	17.5 μg/m³	25.7 μg/m³	
NES	50 μg/m³		

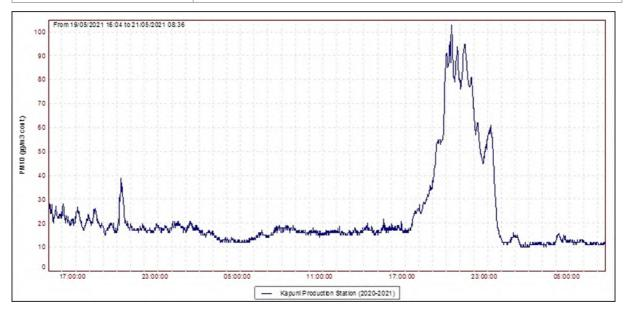


Figure 5 PM<sub>10</sub> concentrations (µg/m³) at Kapuni Production Station

During the 40 hour run, from 19 to 21 May 2021, the average recorded  $PM_{10}$  concentration for the first 24 hour period was 17.5  $\mu$ g/m³ and 25.7  $\mu$ g/m³ for the second 24 hour period. These daily averages equate to 35% and 51%, respectively, of the of the 50  $\mu$ g/m³ value that is set by the NES. Background levels of  $PM_{10}$  in the region have been found to be typically around 11  $\mu$ g/m³.

#### 2.2.2.3 Nitrogen oxides

From 2014 onwards, the Council implemented a coordinated region-wide compliance monitoring programme to measure nitrogen oxides (NOx). The programme involves deploying measuring devices at 28 NOx monitoring sites (including two sites in the vicinity of Kapuni Production Station) on the same day, with retrieval three weeks later. This approach assists the Council in further evaluating the effects of local and regional emission sources and ambient air quality in the region.

Consent 4054-6 covering air discharges from the Kapuni Production Station requires that emissions are controlled so that they do not exceed relevant ambient air quality standards. The Ministry for the Environment's air quality guidelines for nitrogen dioxide are 200  $\mu$ g/m³ for a one hour average or 100  $\mu$ g/m³ for a 24 hour average exposure.

NOx passive adsorption discs were placed at two locations in the vicinity of the Kapuni Production Station on one occasion during the year under review. The discs were left in place for a period of 21 days. The

calculated one hour and 24 hour theoretical maximum NOx concentrations found at Kapuni Production Station during the year under review equate to  $44.4 \,\mu\text{g/m}^3$  and  $28.0 \,\mu\text{g/m}^3$ , respectively. The results show that the ambient ground level concentration of NOx is well below the limits set out by the Ministry for the Environment's air quality guidelines.

Copies of air monitoring reports for this site are available from the Council upon request.

#### 2.2.3 Summary of flaring volumes reported by Todd Petroleum

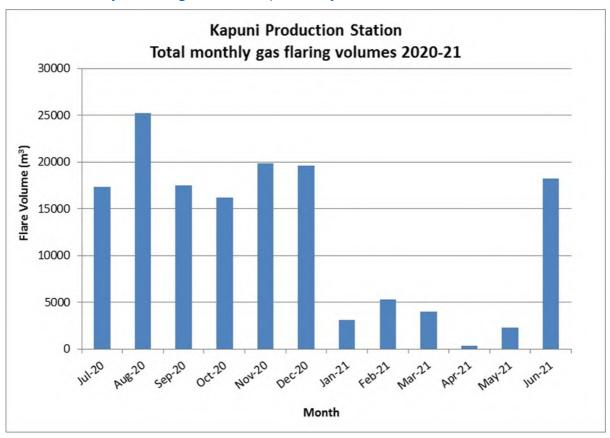


Figure 6 Monthly gas flaring for Kapuni Production Station under consent 4054-6

Todd Petroleum provided the Council with an annual report on flaring and emissions during the 2020-2021 period, as required by consent 4054-6. A summary of flaring volumes at Kapuni Production Station is provided in Figure 6. The total volume of gas flared in the 2020-2021 year was 57,100 m³, which was a large decrease compared to the amount of gas flared in the previous year (238,200 m³).

The majority of flaring events (excluding the pilot flare) related to re-starting low pressure wells, compressor trips, plant trips, or planned maintenance. No complaints were received from the public regarding flaring at the production station.

# 2.3 Incidents, investigations, and interventions

The monitoring programme for the year was based on what was considered to be an appropriate level of monitoring, review of data, and liaison with Todd Petroleum. During the year matters may arise which require additional activity by the Council, for example provision of advice and information, or investigation of potential or actual causes of non-compliance or failure to maintain good practices. A pro-active approach, that in the first instance avoids issues occurring, is favoured.

For all significant compliance issues, as well as complaints from the public, the Council maintains a database record. The record includes events where the individual/organisation concerned has itself notified the Council. Details of any investigation and corrective action taken are recorded for non-compliant events.

Complaints may be alleged to be associated with a particular site. If there is potentially an issue of legal liability, the Council must be able to prove by investigation that the identified individual/organisation is indeed the source of the incident (or that the allegation cannot be proven).

In the 2020-2021 period, the Council was not required to undertake significant additional investigations and interventions, or record incidents, in association with the Company's conditions in resource consents or provisions in Regional Plans.

#### 3 Discussion

### 3.1 Discussion of site performance

Inspections of the Kapuni Production Station during the 2020-2021 year found that the site was well managed. All consent conditions relating to site operations and management were complied with.

#### 3.2 Environmental effects of exercise of consents

Receiving water inspections, in conjunction with sampling conducted by both the Council and Todd Petroleum during the 2020-2021 period, showed that the site discharges were not causing any adverse effects in the Kapuni Stream. This was supported by the findings of the macroinvertebrate survey.

There were no adverse effects on the environment resulting from the exercise of the air discharge consent. The ambient air quality monitoring at the site showed that levels of carbon monoxide, combustible gases,  $PM_{10}$  particulates and nitrogen oxides were all below levels of concern at the time of sampling. No offensive or objectionable odours were detected beyond the boundary during inspections and there were no complaints in relation to air emissions from the site.

## 3.3 Evaluation of performance

A tabular summary of the consent holder's compliance record for the year under review is set out in Tables 8-11.

Table 8 Summary of performance for consent 0633-3

Pu	Purpose: To discharge treated stormwater from the Kapuni Production Station into the Kapuni Stream					
Condition requirement		Means of monitoring during period under review	Compliance achieved?			
1.	Adoption of best practicable option to minimise adverse effects	Site inspections and liaison with consent holder	Yes			
2.	Catchment area not to exceed 4 ha	Site inspections	Yes			
3.	Stormwater to be directed through a treatment system	Site inspections	Yes			
4.	Limit on the concentration of pH, suspended solids, hydrocarbons and chloride	Water sampling and self-monitoring by consent holder	Yes			
5.	In-stream effects	Inspections, sampling, and biomonitoring	Yes			
6.	Contingency plan	Plan reviewed and approved	Yes			
7.	Consent holder to notify Council of significant changes to processes or operations	Site inspections and liaison with consent holder	Yes			

Purpose: To discharge treated stormwater from the Kapuni Production Station into the Kapuni Stream					
Condition requirement	Compliance achieved?				
8. Review of consent	N/A				
Overall assessment of consent compl of this consent Overall assessment of administrative	High High				

N/A = not applicable

Table 9 Summary of performance for consent 4054-6

	Purpose: To discharge emissions into the air from combustion involving flaring of petroleum products and miscellaneous emissions incidental to the treatment of gas at the Kapuni Production Station					
	Condition requirement	Means of monitoring during period under review	Compliance achieved?			
1.	Adoption of best practicable option to minimise adverse effects	Site inspections and liaison with consent holder	Yes			
2.	Maintenance of log of continuous flaring incidents	Information received	Yes			
3.	Provision of monthly flaring information	Information received	Yes			
4.	Provision of annual report on flaring to council	Report received	Yes			
5.	Record of smoke emitting events and complaints	Site inspections, records kept by consent holder, and liaison with consent holder	Yes			
6.	Provide analysis of typical gas stream on request	Not requested during period under review	N/A			
7.	Consultation with Council prior to significant alterations to plant, processes, or operations	Site inspections and liaison with consent holder	Yes			
8.	Notification of flaring more than five minutes in duration	Flaring notifications received	Yes			
9.	No offensive, obnoxious or objectionable odours, dust or smoke beyond site boundary	Site inspections	Yes			
10.	No discharge of hazardous, noxious or toxic contaminants beyond site boundary	Site inspections and air quality monitoring	Yes			
11.	Control levels of CO, $NO_2$ , $PM_{10}$ and $SO_2$ to comply with NES	Air quality monitoring	Yes			
12.	Control discharges to the atmosphere to comply with WES	Air quality monitoring	Yes			
13.	Lapse of consent	Consent exercised	N/A			

Purpose: To discharge emissions into the air from combustion involving flaring of petroleum products and miscellaneous emissions incidental to the treatment of gas at the Kapuni Production Station

Condition requirement	Means of monitoring during period under review	Compliance achieved?	
14. Optional review provision re environmental effects, best practicable option or mass discharge quantities or ambient concentrations	Next option for review June 2023	N/A	
Overall assessment of consent complion of this consent Overall assessment of administrative	High High		

N/A = not applicable

Table 10 Summary of performance for consent 5960-1

	Purpose: To erect, place, use and maintain a concrete ford on the bed of the Kapuni Stream for access purposes				
	Condition requirement	Means of monitoring during period under review	Compliance achieved?		
1.	Construction and maintenance only between 1 November and 30 April	Inspections. No maintenance undertaken during this monitoring period	N/A		
2.	Notify Council before undertaking construction and maintenance works	Inspections. No maintenance undertaken during this monitoring period	N/A		
3.	Constructed and maintained in accordance with application	Inspections. No maintenance undertaken during this monitoring period	N/A		
4.	During maintenance works observe measures to prevent discharge and minimise disturbance	Inspections. No maintenance undertaken during this monitoring period	N/A		
5.	Minimise disturbance and reinstate any disturbed areas	Inspections. No maintenance undertaken during this monitoring period	N/A		
6.	The structure shall not obstruct fish passage	Site inspection	Yes		
7.	Structures to be removed and area reinstated when no longer required	Structures still in use	N/A		
8.	Review of consent	No further provision for review prior to expiry	N/A		
of	erall assessment of consent compl this consent erall assessment of administrative	High High			

N/A = not applicable

Table 11 Summary of performance for Consent 9555-1

Purpose: To disturb the bed of the Kapuni Stream for the purpose of undertaking maintenance work on the fire water intake chamber Means of monitoring during period under Compliance **Condition requirement** achieved? review 1. Notify Council before undertaking maintenance Notification received Yes 2. Adopt best practicable option Inspections Yes to avoid or minimise effects 3. Restrict area and volume of disturbance to a practicable Inspections Yes minimum 4. No instream works between 1 Liaison with consent holder Yes May and 31 October 5. Exercise of consent shall not Inspections Yes obstruct fish passage 6. Lapse of consent Consent has been exercised N/A 7. Review of consent Next option for review in June 2023 N/A Overall assessment of consent compliance and environmental performance in respect High of this consent High

N/A = not applicable

Table 12 Evaluation of environmental performance over time

Overall assessment of administrative performance in respect of this consent

Year	Consent no	High	Good	Improvement req	Poor
2009-10	0633-2, 4054-5, 5120-1, 5960-1	4	-	-	-
2010-11	0633-2, 4054-5, 5120-1, 5960-1	4	-	-	-
2011-12	0633-2, 4054-5, 5960-1	3	-	-	-
2012-14	0633-2, 4054-5, 5960-1,	3	-	-	-
2014-15	0633-3, 4054-5, 5960-1, 9555-1	4	-	-	-
2015-16	0633-3, 4054-5, 5960-1, 9555-1	4	-	-	-
2016-17	0633-3, 4054-5, 5960-1, 9555-1	4	-	-	-
2017-18	0633-3, 4054-5, 5960-1, 9555-1	4	-	-	-
2018-19	0633-3, 4054-5, 5960-1, 9555-1	4	-	-	-

Year	Consent no	High	Good	Improvement req	Poor
2019-20	0633-3, 4054-5, 5960-1, 9555-1	4	-	-	-
Totals		38	0	0	0

During the year, Todd Petroleum demonstrated an overall high level of both environmental performance and administrative compliance with the resource consents as defined in Section 1.1.4. There were no unauthorised incidents recorded by the Council in relation to Todd Petroleum's activities. The Kapuni Production Station was well managed and maintained.

# 3.4 Recommendations from the 2019-2020 Annual Report

In the 2019-2020 Annual Report, it was recommended:

- 1. THAT in the first instance, monitoring of consented activities at Kapuni Production Station in the 2020-2021 year continue at the same level as in 2019-2020.
- 2. THAT should there be issues with environmental or administrative performance in 2020-2021, monitoring may be adjusted to reflect any additional investigation or intervention as found necessary.

Recommendation one was carried out, while it was not considered necessary to undertake additional investigation or monitoring as per condition two.

## 3.5 Alterations to monitoring programmes for 2021-2022

In designing and implementing the monitoring programmes for air/water discharges in the region, the Council has taken into account:

- the extent of information already made available through monitoring or other means to date;
- its relevance under the RMA;
- the Council's obligations to monitor consented activities and their effects under the RMA;
- the record of administrative and environmental performances of the consent holder; and
- reporting to the regional community.

The Council also takes into account the scope of assessments required at the time of renewal of permits, and the need to maintain a sound understanding of industrial processes within Taranaki exercising resource consents.

No changes have been made to the 2021-2022 monitoring programme.

It should be noted that the proposed programme represents a reasonable and risk-based level of monitoring for the site in question. The Council reserves the right to subsequently adjust the programme from that initially prepared, should the need arise if potential or actual non-compliance is determined at any time during 2021-2022.

# 4 Recommendations

- 1. THAT in the first instance, monitoring of consented activities at Kapuni Production Station in the 2021-2022 year continue at the same level as in 2020-2021.
- 2. THAT should there be issues with environmental or administrative performance in 2021-2022, monitoring may be adjusted to reflect any additional investigation or intervention as found necessary.

# Glossary of common terms and abbreviations

The following abbreviations and terms may be used within this report:

Biomonitoring Assessing the health of the environment using aquatic organisms.

Bund A wall around a tank to contain its contents in the case of a leak.

Conductivity, an indication of the level of dissolved salts in a sample, usually

measured at 25°C and expressed in mS/m.

g/m<sup>3</sup> Grams per cubic metre, and equivalent to milligrams per litre (mg/L). In water, this is

also equivalent to parts per million (ppm), but the same does not apply to gaseous

mixtures.

Incident An event that is alleged or is found to have occurred that may have actual or

potential environmental consequences or may involve non-compliance with a consent or rule in a regional plan. Registration of an incident by the Council does

not automatically mean such an outcome had actually occurred.

Intervention Action/s taken by Council to instruct or direct actions be taken to avoid or reduce

the likelihood of an incident occurring.

Investigation Action taken by Council to establish what were the circumstances/events

surrounding an incident including any allegations of an incident.

Incident Register The Incident Register contains a list of events recorded by the Council on the basis

that they may have the potential or actual environmental consequences that may

represent a breach of a consent or provision in a Regional Plan.

L/s Litres per second.

LEL Lower Explosive Limit. The percentage of the lower explosive limit, expressed as

methane, that is detected in the air sampled.

m<sup>2</sup> Square Metres:

mg/m<sup>3</sup> Milligrams per cubic metre.

MCI Macroinvertebrate community index; a numerical indication of the state of biological

life in a stream that takes into account the sensitivity of the taxa present to organic

pollution in stony habitats.

MfE Ministry for the Environment.

Mixing zone The zone below a discharge point where the discharge is not fully mixed with the

receiving environment. For a stream, conventionally taken as a length equivalent to

7 times the width of the stream at the discharge point.

mS/m Millisiemens per metre.

NES National Environmental Standards

NOx Nitrogen oxides.

NTU Nephelometric Turbidity Unit, a measure of the turbidity of water.

O&G Oil and grease, defined as anything that will dissolve into a particular organic

solvent (e.g. hexane). May include both animal material (fats) and mineral matter

(hydrocarbons).

pH A numerical system for measuring acidity in solutions, with 7 as neutral. Numbers

lower than 7 are increasingly acidic and higher than 7 are increasingly alkaline. The scale is logarithmic i.e. a change of 1 represents a ten-fold change in strength. For

example, a pH of 4 is ten times more acidic than a pH of 5.

Physicochemical Measurement of both physical properties (e.g. temperature, clarity, density) and

chemical determinants (e.g. metals and nutrients) to characterise the state of an

environment.

PM<sub>10</sub> Relatively fine airborne particles (less than 10 micrometre diameter, respectively).

Resource consent Refer Section 87 of the RMA. Resource consents include land use consents (refer

Sections 9 and 13 of the RMA), coastal permits (Sections 12, 14 and 15), water

permits (Section 14) and discharge permits (Section 15).

RMA Resource Management Act 1991 and including all subsequent amendments.

SS Suspended solids.

SQMCI Semi quantitative macroinvertebrate community index.

Temp Temperature, measured in °C (degrees Celsius).

Turb Turbidity, expressed in NTU.

μg/m³ Micrograms per cubic metre of air

For further information on analytical methods, contact a Science Services Manager.

# Bibliography and references

- Ministry for the Environment. 2018. Best Practice Guidelines for Compliance, Monitoring and Enforcement under the Resource Management Act 1991. Wellington: Ministry for the Environment.
- Taranaki Regional Council (2021): Ambient Gas (PM10, NOx, CO and LEL) Monitoring at Kapuni Production Station during the 2020-2021 monitoring year. Internal memorandum.
- Taranaki Regional Council (2021): Biomonitoring of the Kapuni Stream in relation to the Kapuni Production Station of Todd Petroleum Mining Company Ltd, February 2021. Internal Memorandum KB099.
- Taranaki Regional Council (2020): Todd Petroleum Mining Company Ltd Kapuni Production Station Monitoring Programme Annual Report 2019-2020. Technical Report 2020-59.
- Taranaki Regional Council (2020): Todd Petroleum Mining Company Ltd Kapuni Production Station Monitoring Programme Annual Report 2018-2019. Technical Report 2019-63.
- Taranaki Regional Council (2019): Shell Taranaki Ltd Kapuni Production Station Monitoring Programme Annual Report 2017-2018. Technical Report 2018-74.
- Taranaki Regional Council (2018): Shell Taranaki Ltd Kapuni Production Station Monitoring Programme Annual Report 2016-2017. Technical Report 2017-58.
- Taranaki Regional Council (2017): Shell Todd Oil Services Ltd Kapuni Production Station Monitoring Programme Annual Report 2015-2016. Technical Report 2016-24.
- Taranaki Regional Council (2016): Shell Todd Oil Services Ltd Maui and Kapuni Production Stations Monitoring Programmes Annual Report 2014-2015. Technical Report 2015-103.
- Taranaki Regional Council (2015): Shell Todd Oil Services Ltd Maui and Kapuni Production Stations Monitoring Programmes Biennial Report 2012-2014. Technical Report 2014-41.
- Taranaki Regional Council (2012): Shell Todd Oil Services Ltd Maui and Kapuni Production Stations Monitoring Programmes Annual Report 2011-2012. Technical Report 2012-35.
- Taranaki Regional Council (2011): Shell Todd Oil Services Ltd Maui and Kapuni Production Stations Monitoring Programmes Annual Report 2010-2011. Technical Report 2011-74.
- Taranaki Regional Council (2010): Shell Todd Oil Services Ltd Maui and Kapuni Production Stations Monitoring Programmes Annual Report 2009-2010. Technical Report 2010-98.
- Taranaki Regional Council (2009): Shell Todd Oil Services Ltd Maui and Kapuni Production Stations Monitoring Programmes Annual Report 2008-2009. Technical Report 2009-28.
- Taranaki Regional Council (2008): Shell Todd Oil Services Ltd Maui and Kapuni Production Stations Monitoring Programmes Annual Report 2007-2008. Technical Report 2008-14.
- Taranaki Regional Council (2007): Shell Todd Oil Services Ltd Maui and Kapuni Production Stations Monitoring Programmes Annual Report 2006-2007. Technical Report 2007-72.
- Taranaki Regional Council (2007): Shell Todd Oil Services Maui and Kapuni Monitoring Programme Annual Report 2005-2006. Technical Report 2006-51.
- Taranaki Regional Council (2005): Shell Todd Oil Services Maui and Kapuni Monitoring Programme Annual Report 2004/2005. Technical Report 2005-66.
- Taranaki Regional Council (2004): Shell Todd Oil Services Ltd Compliance Monitoring Programme Annual Report 2003/2004. Technical Report 2004-31.

- Taranaki Regional Council (2003): Shell Todd Oil Services Ltd Compliance Monitoring Programme Annual Report 2002/2003. Technical Report 2003-63.
- Taranaki Regional Council (2002): Shell Todd Oil Services Ltd Compliance Monitoring Programme Annual Report 2001/2002. Technical Report 2002-62.
- Taranaki Regional Council (2001): Shell Todd Oil Services Ltd Compliance Monitoring Programme Annual Report 2000/2001. Technical Report 2001-90.
- Taranaki Regional Council (2000): Shell Todd Oil Services Ltd Compliance Monitoring Programme Annual Report 1999/2000. Technical Report 00-12.
- Taranaki Regional Council (1999): Shell Todd Oil Services Ltd Compliance Monitoring Programme Annual Report 1998/1999. Technical Report 99-50.
- Taranaki Regional Council (1998): Shell Todd Oil Services Ltd Compliance Monitoring Programme Annual Report 1997/1998. Technical Report 98-35.
- Taranaki Regional Council (1997): Shell Todd Oil Services Ltd Compliance Monitoring Programme Annual Report 1996/1997. Technical Report 97-30.
- Taranaki Regional Council (1996): Shell Todd Oil Services Ltd Compliance Monitoring Programme Annual Report 1995/1996. Technical Report 96-59.
- Taranaki Regional Council (1995): Shell Todd Oil Services Ltd Compliance Monitoring Programme Annual Report 1994/1995. Technical Report 95-35.
- Taranaki Regional Council (1994): Shell Todd Oil Services Ltd Compliance Monitoring Programme Annual Report 1993/1994. Technical Report 94-46.
- Taranaki Regional Council (1993): Shell Todd Oil Services Ltd Compliance Monitoring Programme Annual Report 1992/1993. Technical Report 92-31.
- Taranaki Regional Council (1992): Shell Todd Oil Services Ltd Compliance Monitoring Programme Annual Report 1991/1992. Technical Report 92-31A.
- Taranaki Regional Council (1991): Shell Todd Oil Services Ltd Compliance Monitoring Programme Annual Report 1990/1991. Technical Report 91-31.
- Taranaki Regional Council (1990): Shell Todd Oil Services Ltd Compliance Monitoring Programme Annual Report 1989/1990. Technical Report 90-9.

### Appendix I

### Resource consents held by Todd Petroleum Mining Company Ltd

(For a copy of the signed resource consent please contact the TRC Consents department)

### Water abstraction permits

Section 14 of the RMA stipulates that no person may take, use, dam or divert any water, unless the activity is expressly allowed for by a resource consent or a rule in a regional plan, or it falls within some particular categories set out in Section 14. Permits authorising the abstraction of water are issued by the Council under Section 87(d) of the RMA.

### Water discharge permits

Section 15(1)(a) of the RMA stipulates that no person may discharge any contaminant into water, unless the activity is expressly allowed for by a resource consent or a rule in a regional plan, or by national regulations. Permits authorising discharges to water are issued by the Council under Section 87(e) of the RMA.

### Air discharge permits

Section 15(1)(c) of the RMA stipulates that no person may discharge any contaminant from any industrial or trade premises into air, unless the activity is expressly allowed for by a resource consent, a rule in a regional plan, or by national regulations. Permits authorising discharges to air are issued by the Council under Section 87(e) of the RMA.

### Discharges of wastes to land

Sections 15(1)(b) and (d) of the RMA stipulate that no person may discharge any contaminant onto land if it may then enter water, or from any industrial or trade premises onto land under any circumstances, unless the activity is expressly allowed for by a resource consent, a rule in a regional plan, or by national regulations. Permits authorising the discharge of wastes to land are issued by the Council under Section 87(e) of the RMA.

### Land use permits

Section 13(1)(a) of the RMA stipulates that no person may in relation to the bed of any lake or river use, erect, reconstruct, place, alter, extend, remove, or demolish any structure or part of any structure in, on, under, or over the bed, unless the activity is expressly allowed for by a resource consent, a rule in a regional plan, or by national regulations. Land use permits are issued by the Council under Section 87(a) of the RMA.

### Coastal permits

Section 12(1)(b) of the RMA stipulates that no person may erect, reconstruct, place, alter, extend, remove, or demolish any structure that is fixed in, on, under, or over any foreshore or seabed, unless the activity is expressly allowed for by a resource consent, a rule in a regional plan, or by national regulations. Coastal permits are issued by the Council under Section 87(c) of the RMA.

### Discharge Permit Pursuant to the Resource Management Act 1991 a resource consent is hereby granted by the Taranaki Regional Council

Name of Todd Petroleum Mining Company Limited

Consent Holder: PO Box 802

New Plymouth 4340

Decision Date: 1 August 2011

Commencement Date: 1 August 2011

### **Conditions of Consent**

Consent Granted: To discharge treated stormwater from the Kapuni Production

Station into the Kapuni Stream

Expiry Date: 1 June 2029

Review Date(s): June 2023 and in accordance with special condition 8

Site Location: Kapuni Production Station, Palmer Road, Kapuni

Grid Reference (NZTM) 1701051E-5629618N

Catchment: Kapuni

### **General condition**

a. The consent holder shall pay to the Taranaki Regional Council all the administration, monitoring and supervision costs of this consent, fixed in accordance with section 36 of the Resource Management Act 1991.

### **Special conditions**

- 1. The consent holder shall at all times adopt the best practicable option, as defined in section 2 of the Resource Management Act 1991, to prevent or minimise any adverse effects on the environment from the exercise of this consent.
- 2. The stormwater discharged shall be from a catchment area not exceeding four hectares.
- 3. All stormwater shall be directed for treatment through the stormwater treatment system for discharge in accordance with the special conditions of this permit.
- 4. Constituents of the discharge shall meet the standards shown in the following table.

Constituent	<u>Standard</u>
pН	Within the range 6.0 to 9.0
suspended solids	Concentration not greater than 100 gm <sup>-3</sup>
total recoverable hydrocarbons	Concentration not greater than 15 gm <sup>-3</sup>
chloride	Concentration not greater than 50 gm <sup>-3</sup>

This condition shall apply before entry of the treated stormwater into the receiving waters at a designated sampling point approved by the Chief Executive, Taranaki Regional Council.

- 5. After allowing for reasonable mixing, within a mixing zone extending 25 metres downstream of the discharge point, the discharge shall not, either by itself or in combination with other discharges, give rise to any or all of the following effects in the Kapuni Stream:
  - the production of any conspicuous oil or grease films, scums or foams, or floatable or suspended materials;
  - b) any conspicuous change in the colour or visual clarity;
  - c) any emission of objectionable odour;
  - d) the rendering of fresh water unsuitable for consumption by farm animals;
  - e) any significant adverse effects on aquatic life.
- 6. The consent holder shall maintain a contingency plan. The contingency plan shall be adhered to in the event of a spill or emergency and shall, to the satisfaction of the Chief Executive, Taranaki Regional Council, detail measures and procedures to be undertaken to prevent spillage or accidental discharge of contaminants not authorised by this consent and measures to avoid, remedy or mitigate the environmental effects of such a spillage or discharge.

### **Consent 0633-3**

- 7. The consent holder shall notify the Chief Executive, Taranaki Regional Council, prior to making any changes to the processes or operations undertaken at the site, or the chemicals used or stored on site, that could alter the nature of the discharge. Any such change shall then only occur following receipt of any necessary approval under the Resource Management Act.
- 8. In accordance with section 128 and section 129 of the Resource Management Act 1991, the Taranaki Regional Council may serve notice of its intention to review, amend, delete or add to the conditions of this resource consent by giving notice of review:
  - a) during the month of June 2017 and/or June 2023; and/or
  - b) within 3 months of receiving a notification under special condition 7 above;

for the purpose of ensuring that the conditions are adequate to deal with any adverse effects on the environment arising from the exercise of this resource consent, which were either not foreseen at the time the application was considered or which it was not appropriate to deal with at the time.

Transferred at Stratford on 1 August 2017

For and on behalf of Taranaki Regional Council

A D McLay

**Director - Resource Management** 

# Discharge Permit Pursuant to the Resource Management Act 1991 a resource consent is hereby granted by the Taranaki Regional Council

Name of Todd Petroleum Mining Company Limited

Consent Holder: PO Box 802

New Plymouth 4340

Decision Date

(Change):

3 May 2019

**Commencement Date** 

(Change):

3 May 2019 (Granted Date: 16 November 2017)

### **Conditions of Consent**

Consent Granted: To discharge emissions into the air from combustion

involving flaring of petroleum products and miscellaneous emissions incidental to the treatment of gas at the Kapuni

**Production Station** 

Expiry Date: 1 June 2035

Review Date(s): June 2023, June 2029

Site Location: Kapuni Production Station, 318 Palmer Road, Kapuni

Grid Reference (NZTM) 1701129E-5629766N

### **General condition**

a. The consent holder shall pay to the Taranaki Regional Council all the administration, monitoring and supervision costs of this consent, fixed in accordance with section 36 of the Resource Management Act 1991.

### **Special conditions**

### **Exercise of consent**

1. The consent holder shall at all times adopt the best practicable option (as defined in section 2 of the Resource Management Act 1991) to prevent or minimise any actual or likely adverse effects on the environment associated with the discharge of contaminants into the environment arising from the emissions to air from the flare.

### Recording and submitting information

- 2. The consent holder shall keep and maintain a log of all continuous flaring incidents lasting longer than 5 minutes and any intermittent flaring lasting for an aggregate of 10 minutes or longer in any 60-minute period. The log shall contain the date, the start and finish times, the quantity and type of material flared, and the reason for flaring. The log shall be made available to the Chief Executive, Taranaki Regional Council, upon request, and summarised annually in the report required under condition 4. Flaring, under normal operation in the low pressure flare, of rich mono-ethylene glycol degasser vapour, condensate tank vapours, non-condensibles from tri-ethylene glycol/mono-ethylene glycol regeneration and purge gas shall be excluded from this requirement.
- 3. The consent holder shall supply to the Taranaki Regional Council each month a copy of flaring information comprising: the type and amount of material flared (including any gas used to maintain a pilot flame), the date this was flared, the reason why flaring was undertaken, and an indication of whether smoke was produced from such flaring events.
- 4. The consent holder shall provide to the Taranaki Regional Council during August of each year, for the duration of this consent, a report:
  - detailing gas combustion at the production station flare, including but not restricted to routine operational flaring and flaring logged in accordance with condition 2;
  - b) detailing any measures that have been undertaken by the consent holder to improve the energy efficiency of the production station;
  - c) detailing any measures to reduce smoke emissions;
  - d) detailing any measures to reduce flaring;
  - e) addressing any other issue relevant to the minimisation or mitigation of emissions from the production station flare; and
  - f) detailing any complaints received and any measures undertaken to address complaints.
- 5. The consent holder shall keep and make available to the Chief Executive, Taranaki Regional Council, upon request, a record of all smoke emitting incidents, noting time, duration and cause. The consent holder shall also keep, and make available to the Chief Executive, upon request, a record of all complaints received as a result of the exercise of this consent.

### Information and notification

- 6. The consent holder shall make available to the Chief Executive, Taranaki Regional Council upon request, an analysis of a typical gas and/or condensate stream from the Manutahi, Kauri and Tariki Formations, covering sulphur compound content and the content of compounds containing six or more carbon atoms in their molecular structure.
- 7. Prior to undertaking any alterations to the plant equipment, processes or operations, which may substantially alter the nature or quantity of flare emissions other than as described in the consent application, the consent holder shall first consult with the Chief Executive, Taranaki Regional Council, and shall obtain any necessary approvals under the Resource Management Act 1991.
- 8. The consent holder shall notify the Chief Executive, Taranaki Regional Council, as soon as practicable, whenever the continuous flaring of hydrocarbons (other than the flaring of rich mono-ethylene glycol degasser vapour, condensate tank vapours, non-condensibles from tri-ethylene glycol/mono-ethylene glycol regeneration and purge gas) is expected to occur for more than five minutes in duration.

### **Preventing and minimising emissions**

- 9. The discharges authorised by this consent shall not, whether alone or in conjunction with any other emissions from the site arising, give rise to any levels of odour or dust or smoke that are offensive or obnoxious or objectionable at or beyond the boundary of the site.
- 10. The consent holder shall not discharge any contaminant to air from the site at a rate or a quantity such that the contaminant, whether alone or in combination with other contaminants, is or is liable to be hazardous or toxic or noxious at or beyond the boundary of the site.
- 11. The consent holder shall control all emissions of carbon monoxide, nitrogen dioxide, fine particles (PM10) and sulphur dioxide to the atmosphere from the site, in order that the maximum ground level concentration of any of these contaminants arising from the exercise of this consent measured under ambient conditions does not exceed the relevant ambient air quality standard as set out in the Resource Management (National Environmental Standards for Air Quality Regulations, 2004) at or beyond the boundary of the property on which the wellsite is located.
- 12. The consent holder shall control discharges to the atmosphere from the flare of contaminants, other than those addressed by the *Resource Management (National Environmental Standards for Air Quality) Regulations*, 2004, whether alone or in conjunction with any other emissions from the site, in order that the maximum ground level concentration for any particular contaminant arising from the exercise of this consent, measured at or beyond the boundary of the site, is not increased above background levels:

### Consent 4054-6.1

- a) by more than 1/30th of the relevant Workplace Exposure Standard-Time Weighted Average (exposure averaged over a duration as specified for the Workplace Exposure Standard-Time Weighted Average), or by more than 1/10th of the Workplace Exposure Standard-Short Term Exposure Limit over any short period of time (all terms as defined in Workplace Exposure Standards, 2002, Department of Labour); or
- b) if no Short Term Exposure Limit is set, by more than the General Excursion Limit at any time (all terms as defined in Workplace Exposure Standards, 2002, Department of Labour or any subsequent reviews).

### Advice Note:

In exercising this consent the consent holder must also comply with any discharge standard required by Regulations. At the time of issuing this consent the 'Resource Management (National Environmental Standards for Air Quality) Regulations, 2004' set limits on discharge of carbon monoxide, nitrogen dioxide, fine particles (PM<sub>10</sub>) and sulphur dioxide.

### Lapse

13. This consent shall lapse on 31 December 2022, unless the consent is given effect to before the end of that period or the Taranaki Regional Council fixes a longer period pursuant to section 125(1)(b) of the Resource Management Act 1991.

### **Review**

- 14. In accordance with section 128 and section 129 of the Resource Management Act 1991, the Taranaki Regional Council may serve notice of its intention to review, amend, delete or add to the conditions of this resource consent by giving notice of review during the month of June 2023 and/or June 2029, for the purposes of:
  - a) dealing with any significant adverse effect on the environment arising from the exercise of the consent which was not foreseen at the time the application was considered or which it was not appropriate to deal with at the time; and/or
  - b) requiring the consent holder to adopt the best practicable option to remove or reduce any adverse effect on the environment caused by the discharge; and/or
  - c) to alter, add or delete limits on mass discharge quantities or discharge or ambient concentrations of any contaminant or contaminants.

Signed at Stratford on 3 May 2019

For and on behalf of
Taranaki Regional Council
A D McLay
Director - Resource Management

# Land Use Consent Pursuant to the Resource Management Act 1991 a resource consent is hereby granted by the Taranaki Regional Council

Name of Todd Petroleum Mining Company Limited

Consent Holder: PO Box 802

New Plymouth 4340

Decision Date: 13 February 2002

Commencement Date: 13 February 2002

### **Conditions of Consent**

Consent Granted: To erect, place, use and maintain a concrete ford on the bed

of the Kapuni Stream for access purposes

Expiry Date: 1 June 2023

Site Location: 318 Palmer Road, Kapuni

Grid Reference (NZTM) 1701240E-5629760N

Catchment: Kapuni

### **General conditions**

- a) That on receipt of a requirement from the Chief Executive, Taranaki Regional Council (hereinafter the Chief Executive), the consent holder shall, within the time specified in the requirement, supply the information required relating to the exercise of this consent.
- b) That unless it is otherwise specified in the conditions of this consent, compliance with any monitoring requirement imposed by this consent must be at the consent holder's own expense.
- c) That the consent holder shall pay to the Council all required administrative charges fixed by the Council pursuant to section 36 in relation to:
  - i) the administration, monitoring and supervision of this consent; and
  - ii) charges authorised by regulations.

### **Special conditions**

- 1. The initial construction and any further disturbance of parts of the riverbed covered by water and/or any works which may result in downstream discolouration of water shall be undertaken only between 1 November and 30 April, except where this requirement is waived in writing by the Chief Executive, Taranaki Regional Council.
- 2. The consent holder shall notify the Taranaki Regional Council at least 48 hours prior to the commencement and upon completion of any subsequent maintenance works which would involve disturbance of or deposition to the riverbed or discharges to water.
- 3. The structure(s) authorised by this consent shall be constructed generally in accordance with the documentation submitted in support of the application and shall be maintained to ensure the conditions of this consent are met.
- 4. The consent holder shall adopt the best practicable option to avoid or minimise the discharge of silt or other contaminants into water or onto the riverbed and to avoid or minimise the disturbance of the riverbed and any adverse effects on water quality.
- 5. The consent holder shall ensure that the area and volume of riverbed disturbance shall, so far as is practicable, be minimised and any areas which are disturbed shall, so far as is practicable, be reinstated.
- 6. The structure which is the subject of this consent shall not obstruct fish passage.
- 7. The structure(s) authorised by this consent shall be removed and the area reinstated, if and when the structure(s) are no longer required. The consent holder shall notify the Taranaki Regional Council at least 48 hours prior to structure(s) removal and reinstatement.

### Consent 5960-1

8. The Taranaki Regional Council may review any or all of the conditions of this consent by giving notice of review during the month of June 2005, June 2011, and June 2017, for the purpose of ensuring that the conditions adequately deal with the environmental effects arising from the exercise of this consent, which were either not foreseen at the time the application was considered or which it was not appropriate to deal with at the time.

Transferred at Stratford on 1 August 2017

For and on behalf of Taranaki Regional Council

\_\_\_\_\_

A D McLay

**Director - Resource Management** 

# Land Use Consent Pursuant to the Resource Management Act 1991 a resource consent is hereby granted by the Taranaki Regional Council

Name of Todd Petroleum Mining Company Limited

Consent Holder: PO Box 802

New Plymouth 4340

Decision Date: 16 April 2013

Commencement Date: 16 April 2013

### **Conditions of Consent**

Consent Granted: To disturb the bed of the Kapuni Stream for the purpose of

undertaking maintenance work on the fire water intake

chamber

Expiry Date: 1 June 2029

Review Date(s): June 2023

Site Location: Kapuni Production Station, 318 Palmer Road, Kapuni

Grid Reference (NZTM) 1701162E-5629698N

Catchment: Kapuni

### **General condition**

a. The consent holder shall pay to the Taranaki Regional Council all the administration, monitoring and supervision costs of this consent, fixed in accordance with section 36 of the Resource Management Act 1991.

### **Special conditions**

- 1. The consent holder shall notify the Chief Executive, Taranaki Regional Council, in writing at least 48 hours prior to the commencement of work. Notification shall include the consent number and a brief description of the activity consented and be emailed to worknotification@trc.govt.nz.
- 2. The consent holder shall adopt the best practicable option, as defined in section 2 of the Resource Management Act 1991, to avoid or minimise the discharge of sediments or other contaminants into water or onto the riverbed and to avoid or minimise the disturbance of the riverbed and any adverse effects on water quality.
- 3. The consent holder shall ensure that the area and volume of stream bed disturbance is restricted to a practicable minimum.
- 4. No instream works shall take place between 1 May and 31 October inclusive.
- 5. The exercise of this consent shall not restrict the passage of fish.
- 6. This consent shall lapse on 30 June 2018, unless the consent is given effect to before the end of that period or the Taranaki Regional Council fixes a longer period pursuant to section 125(1)(b) of the Resource Management Act 1991.
- 7. In accordance with section 128 and section 129 of the Resource Management Act 1991, the Taranaki Regional Council may serve notice of its intention to review, amend, delete or add to the conditions of this resource consent by giving notice of review during the month of June 2017 and/or June 2023 for the purpose of ensuring that the conditions are adequate to deal with any adverse effects on the environment arising from the exercise of this resource consent, which were either not foreseen at the time the application was considered or which it was not appropriate to deal with at the time.

Transferred at Stratford on 1 August 2017

For and on behalf of
Taranaki Regional Council
<u> </u>
A D McLay
Director - Resource Management