Trustpower Ltd
Motukawa HEP Scheme
Monitoring Programme
Annual Report
2017-2018

Technical Report 2018-85

Taranaki Regional Council

Private Bag 713

**STRATFORD** 

April 2019

Document: 2232659 (Word)

ISSN: 1178-1467 (Online)

Document: 2161090 (Pdf)

### **Executive summary**

Trustpower Ltd (Trustpower) operates the Motukawa hydroelectric power (HEP) scheme in the Manganui River and Waitara River catchments. Trustpower draws water from behind a weir on the Manganui River near Tariki and diverts this water through a race to Lake Ratapiko and then through penstocks to the Motukawa Power Station. The power station discharges into the Makara Stream, a tributary of the Waitara River. Consents for the Motukawa HEP scheme allow Trustpower to maintain structures, to take, divert and discharge water, and to disturb the bed of Lake Ratapiko. This report for the period July 2017-June 2018 describes the monitoring programme implemented by the Taranaki Regional Council (the Council) to assess Trustpower's environmental performance during the period under review, and the results and environmental effects of their activities.

Trustpower holds a total of 23 resource consents, which include a total of 186 conditions setting out the requirements that they must satisfy. Trustpower holds five consents to allow it to take and use water, five consents to discharge water or sediment into the Makara, Mangaotea and Mako streams, one consent to discharge wastes to land around Lake Ratapiko and four land use permits for bed disturbance and structures in the Manganui River, Mangaotea Stream and Lake Ratapiko. Seven additional consents allow Trustpower to abstract water, and construct and maintain structures in the Mangaotea Stream.

# During the period under review, Trustpower demonstrated a high level of environmental performance at the Motukawa power scheme.

The Council's monitoring for the period under review included nine inspections of fish passage and residual flow facilities, continuous water temperature monitoring at two sites between November and April, a biomonitoring survey and fish monitoring. In addition, all monitoring data provided by Trustpower was reviewed. The range of information provided by Trustpower included abstraction and discharge data, lake and race water level information and fish transfer data (elver and adult eel).

The monitoring showed that during the period under review, the management of abstraction rates, race and lake water levels was generally good. With regard to the management and recording of flows within the race, performance has improved significantly compared to previous monitoring years. However, due damage caused by an electric storm, there was some loss of data during the period under review. Trustpower attempted to resolve this as quickly as possible and kept the Council informed of progress regularly. A backup system allowed the collection of a limited range of critical data, which allowed Trustpower to continue operating the scheme in line with other conditions (e.g. residual flows, race water levels etc.). There was only one occasion when required flow rates were not complied with. This related to a severe weather event resulting in a high race water level but was of short duration (no more than 2.5 hours).

Compliance with flushing flow requirements was good with regards to the Manganui River, although due to a mechanical failure, some flows were provided late. Monitoring shows that some improvement is necessary in the control systems managing the provision of flushing flows to the Mangaotea Stream. This has been formally communicated to Trustpower.

Following the establishment of the 400 L/s residual flow limit in 2002, the difference in water temperature between natural flows in the Manganui River and those in the residual flow reach (downstream of the weir) appear to have reduced. In line with this observed pattern, the average temperature difference recorded between sites upstream and downstream of the weir during the reported period were smaller than those recorded historically. As a result of the hot and dry spring weather conditions experienced in Taranaki during the period being reported, water temperatures in the residual flow reach exceeded 25°C on 17 days, with a maximum temperature of 28.0°C recorded. However, relative to previous years, the upstream monitoring site also experienced a much greater degree of warming, with temperatures exceeding 25°C on two days and a new record high of 25.9°C being recorded.

Macroinvertebrate monitoring indicates improvement at some sites since the increased residual flow was implemented. In terms of the current report, it is considered that the communities of the residual flow reach represent what would be considered better than typical of a low flow community. The results indicate that the MCI scores at sites within the residual flow reach were slightly lower than their respective median scores, although the SQMCI<sub>S</sub> scores were all similar to or significantly higher than their respective medians. The control site recorded a similar result, indicating that there is also a pattern of catchment wide improvement. Overall, the results indicate that the invertebrate community supported by a residual flow of 400 L/s, with regards to presence/absence of taxa, and their respective abundances, is not significantly different to that supported by natural flows.

A significant result of fish monitoring undertaken to date in relation this scheme, is the presence of key indicator species upstream of the weir. These species include redfin bully, shortjaw kokopu and inanga. Another significant result was recorded in the reported period, with juvenile lamprey recorded in the fish pass for the first time. Inanga and shortjaw kokopu were again recorded in the fish pass, with torrentfish recorded 300 m downstream.

Migrating trout were netted and tagged during the 2015-2016 monitoring period, but no angler catch returns have been received to date. This information would provide some information about the movement of these fish in the Manganui River catchment and Motukawa scheme. Interim results indicate that trout are able to negotiate the fish pass and flow control valve.

Eel and elver passage requirements were generally fulfilled with the elver transfer system at the power station working well. The total weight of elvers transferred in the reporting period was the highest since the 2008-2009 monitoring period. Electric fields have been installed at the power station intake and forebay and testing indicates that these are successful in deterring fish from these areas. Transfer of adult eels has attempted during each migration season, with seven longfin eel and two shortfin eel transferred in the most recent season.

Overall, it is considered that Trustpower was able to demonstrate a high level of environmental and administrative performance and compliance with the resource consents during the reported period. Although there were a small number of occasions where consent conditions were not strictly complied with, any incidents were minor and were managed appropriately to ensure no adverse environmental impacts occurred. There were no incidents that warranted enforcement action. Trustpower have been proactive in implementing improvements to their internal systems and monitoring of this highly complex scheme and continue to maintain a good level of communication with the Council regarding compliance matters.

For reference, in the 2017-2018 year, consent holders were found to achieve a high level of environmental performance and compliance for 76% of the consents monitored through the Taranaki tailored monitoring programmes, while for another 20% of the consents, a good level of environmental performance and compliance was achieved.

In terms of overall environmental and compliance performance by the consent holder over the last several years, this report shows that the consent holder's performance is being maintained at a high level.

This report includes recommendations for the 2018-2019 year.

## **Table of contents**

				Page
1		Introducti	on	1
	1.1	Complia	ance monitoring programme reports and the Resource Management Act 1991	1
		1.1.1	Introduction	1
		1.1.2	Structure of this report	1
		1.1.3	The Resource Management Act 1991 and monitoring	1
		1.1.4	Evaluation of environmental and administrative performance	2
	1.2	Process	description	3
	1.3	Resourc	e consents	5
		1.3.1	Water abstraction permit	7
		1.3.2	Water discharge permit	11
		1.3.3	Discharges of wastes to land	12
		1.3.4	Land use permits	13
	1.4	Monitor	ring programme	15
		1.4.1	Introduction	15
		1.4.2	Programme liaison and management	15
		1.4.3	Site inspections	16
		1.4.4	Water temperature monitoring	17
		1.4.5	Data audit	17
		1.4.6	Biomonitoring surveys	17
		1.4.7	Fish monitoring	17
2		Results		21
	2.1	Water		21
		2.1.1	Inspections	21
		2.1.2	Hydrological inspections	23
		2.1.3	Results of abstraction and discharge data audit	24
		2.1.4	Other submitted data	28
		2.1.5	Results of receiving environment monitoring	30
	2.2	Riparian	planting	49
	2.3	Stakeho	lders' meeting	49
	2.4	Investig	ations, interventions, and incidents	49
3		Discussion	١	50
	3.1	Discussi	on of site performance	50
	3.2	Environ	mental effects of exercise of consents	51

3.	3 Evaluation of performance	53
3.	4 Recommendations from the 2016-2017 Annual Report	69
3.	5 Alterations to monitoring programmes for 2018-2019	69
3.	6 Exercise of optional review of consent	69
4	Recommendations	70
Glossary	of common terms and abbreviations	71
Bibliogra	aphy and references	73
Appendi	x I Resource consents held by Trustpower Ltd Motukawa HEP Scheme	
Appendi	x II Biomonitoring reports	
	List of tables	
Table 1	Summary of consents held by Trustpower for the Motukawa HEP scheme	5
Table 2	Gauging results for gaugings undertaken in relation to the Manganui River residual flow	23
Table 3	Gauging results for gaugings undertaken in relation to the Mangaotea Stream residual f 2017-2018 monitoring period.	low, 24
Table 4	Details of consents and special conditions in relation to abstraction rates, discharge rate water levels and the recording	s and 26
Table 5	Incidents where recorded flows/water levels did not meet consent requirements. Include those incidents of one hour or longer that exceeded the 5% margin of error. Table include extent of non-compliance, and total duration in brackets.	•
Table 6	Summary of summer Manganui River daily water temperatures (°C) prior to the increase residual flow to 400 L/s (1992-2002) and for the years since, upstream and downstream Motukawa HEP weir	
Table 7	Summary of maximum daily water temperatures in the Manganui River, upstream and downstream of the weir, between 1 November and 30 April inclusive.	33
Table 8	Exceedance time (%) for Manganui River water temperatures recorded in the period prior (1992-2002) and post residual flow increase (2002-2018) for comparison at both sites (1 November-30 April)	or to 34
Table 9	Results of fishing surveys performed in the Manganui River during the 2017-2018 monit period	oring 42
Table 10	Elver transfer data collected since the 2002-2003 monitoring period	47
Table 11	Proportion of elvers as longfin and shortfin eels for elvers trapped at Motukawa Power Station	48
Table 12	Summary of performance for Consent 3369-2	53
Table 13	Summary of performance for Consent 3371-2	54
Table 14	Summary of performance for Consent 3372-2	55
Table 15	Summary of performance for Consent 3373-2	55

Table 16	Summary of performance for Consent 1166-3	56
Table 17	Summary of performance for Consent 5080-1	57
Table 18	Summary of performance for Consent 5081-1	58
Table 19	Summary of performance for Consent 5082-1	58
Table 20	Summary of performance for Consent 5084-1	59
Table 21	Summary of performance for Consent 5085-1	60
Table 22	Summary of performance for Consent 5086-1	60
Table 23	Summary of performance for Consent 5087-1	61
Table 24	Summary of performance for Consent 5088-1	62
Table 25	Summary of performance for Consent 6388-1	62
Table 26	Summary of performance for Consent 6390-1	63
Table 27	Summary of performance for Consent 6391-1	64
Table 28	Summary of performance for Consent 6381-1	64
Table 29	Summary of performance for Consent 6385-1	66
Table 30	Summary of performance for Consent 6386-1	67
Table 31	Summary of performance for Consent 6387-1	67
	List of figures	
Figure 1	Main features of the Trustpower Motukawa HEP Scheme including relevant consents	4
Figure 2	Continuous water temperature monitoring sites in the Manganui River in relation to the Motukawa HEP scheme	18
Figure 3	Location of water abstraction, discharge and water level monitoring sites for the Motukawa HEP scheme (limits in brackets)	19
Figure 4	Macroinvertebrate monitoring sites in the Manganui River in relation to the Motukawa HEP scheme	20
Figure 5	Flow rate in the Mangaotea Stream immediately downstream of the intake, and the abstraction rate from the Mangaotea Stream at a time when abstraction ceased as required (top), when abstraction started when flushing was required, and when abstraction seemed to continue (albeit at a low rate) during the natural flushing flow (bottom).	
Figure 6	Flow rate in the Mangaotea Stream downstream of the abstraction, compared with recorder abstraction rate 9-23 September 2017	d 30
Figure 7	Maximum water temperatures in each monitoring year (November to April inclusive) record upstream of the abstraction (Site T1)	led 32
Figure 8	Water temperatures in the Manganui River, 2.3 km downstream of the Tariki Weir. 1 November 2017–1 April 2018	32
Figure 9	The average difference in mean monthly water temperatures between upstream and downstream, pre and post 400 L/s residual flow implementation, and during the reported	

	period. Note that for the both sites, data is missing for approximately 10 days in November 2017.	r 35
Figure 10	The distribution of maximum daily temperature differences (downstream minus upstream, November to April), displayed as a percentage of total days monitored. Data has been split into pre-400 L/s residual flow (1992-2002) and post 400 L/s residual flow (2002-2017), and current year.	35
Figure 11	Manganui River water temperature differences between sites upstream and downstream of Motukawa HEP weir compared with the flow in the Manganui River at Everett Park from 23 January to 23 February 2018.	
Figure 12	Sites surveyed for fish in the Manganui River, 12 & 13 June, 2018.	40
Figure 13	Cumulative weight of elvers transferred from the Motukawa Power Station during the 2017 2018 period	'- 46
Figure 14	Elver transfer data for the monitoring years to date	46
	List of photos	
Photo 1	The new fish pass, 8 September 2010	16
Photo 2	Race maintenance, 20 April 2018	22
Photo 3	Motukawa race, 27 June 2018	22
Photo 4	In race generator, 27 June 2018	23
Photo 5	Shortjaw kokopu, inanga and lamprey ammocoete recorded in the fish pass, 2018	43
Photo 6	Macrophthalmia recorded in the fish pass during the 2018 survey	44
Photo 7	Elver trap at the base of the tail race at the power station, prior to upgrade	45

### 1 Introduction

# 1.1 Compliance monitoring programme reports and the Resource Management Act 1991

#### 1.1.1 Introduction

This report is the Monitoring Report for the period July 2017-June 2018 by the Taranaki Regional Council (The Council) describing the monitoring programme associated with resource consents held by Trustpower Ltd (Trustpower) for the Motukawa hydroelectric power (HEP) scheme. This scheme diverts water from the Manganui River and Mangaotea Stream to Lake Ratapiko and then onto the Motukawa Power Station on Motukawa Road.

This report covers the results and findings of the monitoring programme implemented by the Council in respect of the consents held by Trustpower that relate to abstractions and discharges of water in the Waitara catchment, and associated instream structures. This is the 23rd report to be prepared by the Council to cover the Motukawa HEP scheme activities and their effects.

### 1.1.2 Structure of this report

Section 1 of this report is a background section. It sets out general information about:

- consent compliance monitoring under the Resource Management Act 1991 (RMA) and the Council's obligations;
- the Council's approach to monitoring sites though annual programmes;
- the resource consents held by Trustpower in the Manganui and Waitara River catchments;
- the nature of the monitoring programme in place for the period under review; and
- a description of the activities and operations conducted in Trustpower's site/catchment.

**Section 2** presents the results of monitoring during the period under review, including scientific and technical data.

Section 3 discusses the results, their interpretations, and their significance for the environment.

Section 4 presents recommendations to be implemented in the 2018-2019 monitoring year.

A glossary of common abbreviations and scientific terms, and a bibliography, are presented at the end of the report.

### 1.1.3 The Resource Management Act 1991 and monitoring

The RMA primarily addresses environmental 'effects' which are defined as positive or adverse, temporary or permanent, past, present or future, or cumulative. Effects may arise in relation to:

- a. the neighbourhood or the wider community around an activity, and may include cultural and social-economic effects;
- b. physical effects on the locality, including landscape, amenity and visual effects;
- c. ecosystems, including effects on plants, animals, or habitats, whether aquatic or terrestrial;
- d. natural and physical resources having special significance (for example recreational, cultural, or aesthetic); and
- e. risks to the neighbourhood or environment.

In drafting and reviewing conditions on discharge permits, and in implementing monitoring programmes, the Council is recognising the comprehensive meaning of 'effects' inasmuch as is appropriate for each activity. Monitoring programmes are not only based on existing permit conditions, but also on the obligations of the RMA to assess the effects of the exercise of consents. In accordance with Section 35 of the RMA, the Council undertakes compliance monitoring for consents and rules in regional plans, and maintains an overview of the performance of resource users and consent holders. Compliance monitoring, including both activity and impact monitoring, enables the Council to continually re-evaluate its approach and that of consent holders to resource management and, ultimately, through the refinement of methods and considered responsible resource utilisation, to move closer to achieving sustainable development of the region's resources.

### 1.1.4 Evaluation of environmental and administrative performance

Besides discussing the various details of the performance and extent of compliance by the consent holder, this report also assigns them a rating for their environmental and administrative performance during the period under review.

Environmental performance is concerned with <u>actual or likely effects</u> on the receiving environment from the activities during the monitoring year. Administrative performance is concerned with the consent holder's approach to demonstrating consent compliance <u>in site operations and management</u> including the timely provision of information to Council (such as contingency plans and water take data) in accordance with consent conditions.

Events that were beyond the control of the consent holder <u>and</u> unforeseeable (that is a defence under the provisions of the RMA can be established) may be excluded with regard to the performance rating applied. For example loss of data due to a flood destroying deployed field equipment.

The categories used by the Council for this monitoring period, and their interpretation, are as follows:

#### **Environmental Performance**

**High:** No or inconsequential (short-term duration, less than minor in severity) breaches of consent or regional plan parameters resulting from the activity; no adverse effects of significance noted or likely in the receiving environment. The Council did not record any verified unauthorised incidents involving significant environmental impacts and was not obliged to issue any abatement notices or infringement notices in relation to such impacts.

**Good:** Likely or actual adverse effects of activities on the receiving environment were negligible or minor at most. There were some such issues noted during monitoring, from self reports, or in response to unauthorised incident reports, but these items were not critical, and follow-up inspections showed they have been dealt with. These minor issues were resolved positively, co-operatively, and quickly. The Council was not obliged to issue any abatement notices or infringement notices in relation to the minor non-compliant effects; however abatement notices may have been issued to mitigate an identified potential for an environmental effect to occur.

For example:

- High suspended solid values recorded in discharge samples, however the discharge was to land or to receiving waters that were in high flow at the time;
- Strong odour beyond boundary but no residential properties or other recipient nearby.

**Improvement required**: Likely or actual adverse effects of activities on the receiving environment were more than minor, but not substantial. There were some issues noted during monitoring, from self reports, or in response to unauthorised incident reports. Cumulative adverse effects of a persistent

minor non-compliant activity could elevate a minor issue to this level. Abatement notices and infringement notices may have been issued in respect of effects.

**Poor:** Likely or actual adverse effects of activities on the receiving environment were significant. There were some items noted during monitoring, from self reports, or in response to unauthorised incident reports. Cumulative adverse effects of a persistent moderate non-compliant activity could elevate an 'improvement required' issue to this level. Typically there were grounds for either a prosecution or an infringement notice in respect of effects.

### Administrative performance

**High:** The administrative requirements of the resource consents were met, or any failure to do this had trivial consequences and were addressed promptly and co-operatively.

**Good:** Perhaps some administrative requirements of the resource consents were not met at a particular time, however this was addressed without repeated interventions from the Council staff. Alternatively adequate reason was provided for matters such as the no or late provision of information, interpretation of 'best practical option' for avoiding potential effects, etc.

**Improvement required:** Repeated interventions to meet the administrative requirements of the resource consents were made by Council staff. These matters took some time to resolve, or remained unresolved at the end of the period under review. The Council may have issued an abatement notice to attain compliance.

**Poor:** Material failings to meet the administrative requirements of the resource consents. Significant intervention by the Council was required. Typically there were grounds for an infringement notice.

For reference, in the 2017-2018 year, consent holders were found to achieve a high level of environmental performance and compliance for 76% of the consents monitored through the Taranaki tailored monitoring programmes, while for another 20% of the consents, a good level of environmental performance and compliance was achieved.

### 1.2 Process description

The Motukawa HEP scheme first generated electricity in January 1927 and has been modified over the years to improve efficiency. Previous monitoring reports provide additional detail on the scheme's history. Trustpower currently owns and operates the scheme, which was formerly operated by Powerco Ltd and also by Taranaki Energy. The main elements of the scheme are shown in Figure 1.

Trustpower draws water from behind a weir (referred to as the Tariki weir) on the Manganui River near Tariki and diverts this water through a settling pond (Ayling's Pond) and then via a water race into Lake Ratapiko, an artificial storage lake resulting from the damming of the Mako Stream. About half way along, the race crosses the Mangaotea Stream. At this location, water is pumped from the Mangaotea Stream, and discharged to the water race to supplement the Manganui River take. From Lake Ratapiko the water is piped through penstocks to the Motukawa Power Station, used to generate electricity, and discharged into the Makara Stream, a tributary of the Waitara River.

Trustpower have also installed an in-race generator. By constructing a small dam in the Motukawa Race and diverting water through a generator, it allowed Trustpower to utilise the natural head in the race at this point. A 200 KW generator now produces about 0.9 gigawatt/hours of electricity per year.

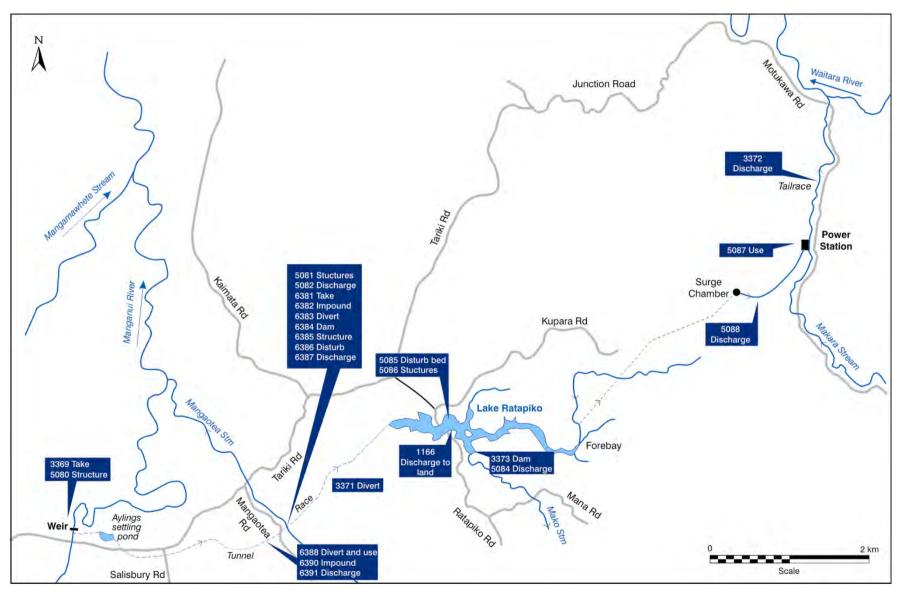


Figure 1 Main features of the Trustpower Motukawa HEP Scheme including relevant consents

The Manganui River downstream of the weir carries a residual flow of at least 400 litres per second (L/s) for five kilometres between the weir and the confluence with the Mangaotea Stream, more if the Tariki weir is overtopping. The confluence with the next major tributary, the Mangamawhete Stream, is a further eight km downstream. This residual flow was implemented following the renewal of consent 3369, and the construction of a new fish pass on the true right bank, which carries approximately 300 L/s of the residual flow past the weir (constructed in 2002). The remaining residual flow passes through an old (and mostly ineffective) fish pass on the true left bank of the weir.

Much of the scheme is monitored and operated remotely by Trustpower. Through an automated water level sensor system, Trustpower can monitor the residual flows in the Manganui River and Mangaotea Stream, water levels in the race and lake and how much rain is falling locally. This has allowed Trustpower to manage race flows to minimise flooding, and has greatly improved Trustpower's compliance with residual flow requirements.

### 1.3 Resource consents

Trustpower holds 23 resource consents the details of which are summarised in the table below and outlined in sections 1.3.1 to 1.3.4.

Table 1 Summary of consents held by Trustpower for the Motukawa HEP scheme

Consent number	Purpose	Granted	Review	Expires
1166-3	To discharge up to 4000 cubic metres/day [10,000 cubic metres/year] of dredgings from maintenance of Lake Ratapiko in the Waitara catchment onto land above the one-metre mark around the lake margin	19 September 2001	-	1 June 2022
3369-2	To take and use up to 5200 L/s of water from the Manganui River in the Waitara catchment for hydroelectric power generation purposes	19 September 2001	-	1 June 2022
3371-2	To divert and use up to 8000 L/s of stormwater run-off and the entire flow of various unnamed watercourses draining into the race and into Lake Ratapiko in the Waitara catchment for hydroelectric power supply purposes	19 September 2001 Varied 4 July 2016	At any time if there is flooding attributable to the scheme	1 June 2022
3373-2	To dam the Mako Stream a tributary of the Makino Stream in the Waitara catchment to form Lake Ratapiko for hydroelectric power generation purposes, including the spillway structure	19 September 2001 Varied 4 November 2002	-	1 June 2022
5080-1	To erect, place, use and maintain the weir and various structures associated with hydroelectric power generation activities in the Manganui River in the Waitara catchment	19 September 2001	-	1 June 2022
5081-1	To erect, place, use and maintain the Mangaotea Aqueduct associated with hydroelectric power generation activities in and above the Mangaotea Stream a tributary of the Manganui River in the Waitara catchment	19 August 1999	-	1 June 2022

Consent number	Purpose	Granted	Review	Expires
5082-1	To discharge, under emergency conditions, up to 2000 L/s of overflow water from the Mangaotea Aqueduct into the Mangaotea Stream a tributary of the Manganui River in the Waitara catchment	19 August 1999	-	1 June 2022
5084-1	To discharge up to 55,000 L/s of hydroelectric power generation water, during adverse weather conditions, via spillways and lake drainage valves from Lake Ratapiko into the Mako Stream a tributary of the Makino Stream in the Waitara catchment	19 September 2001	-	1 June 2022
5085-1	To disturb the bed of Lake Ratapiko in the Waitara catchment for maintenance and repairs associated with hydroelectric power generation purposes	19 September 2001	-	1 June 2022
5086-1	To erect, place, use and maintain various structures in, on and over the bed of Lake Ratapiko in the Waitara catchment for hydroelectric power generation purposes	19 September 2001	-	1 June 2022
5087-1	To take and use up to 7787 L/s of water from Lake Ratapiko in the Waitara catchment for hydroelectric power generation purposes	19 September 2001	-	1 June 2022
5088-1	To discharge up to 2000 L/s of water from the surge chamber of the Motukawa hydroelectric power station during maintenance periods into an unnamed tributary of the Makara Stream in the Waitara catchment	19 September 2001	-	1 June 2022
6381-1	To take and use water from the Mangaotea Stream, a tributary of the Manganui River in the Waitara catchment, for hydroelectric power generation purposes	7 December 2007	-	1 June 2022
6382-1	To impound water behind a temporary dam within the Mangaotea Stream a tributary of the Manganui River in the Waitara catchment, for the purposes of constructing a water intake structure for hydroelectric power generation purposes	7 December 2005	-	1 June 2022
6383-1	To divert water around a temporary dam within the Mangaotea Stream, a tributary of the Manganui River in the Waitara catchment, for the purposes of constructing a water intake structure for hydroelectric power generation purposes	7 December 2005	-	1 June 2022
6384-1	To erect, place and maintain a temporary dam within the Mangaotea Stream, a tributary of the Manganui River in the Waitara catchment, for the purposes of constructing a water intake structure for hydroelectric power generation purposes	7 December 2007	-	1 June 2022

Consent number	Purpose	Granted	Review	Expires
6385-1	To erect, place and maintain an intake structure including pumps in the bed of the Mangaotea Stream for the purposes of abstracting water for hydroelectric power generation purposes	7 December 2005 Varied 9 February 2007	-	1 June 2022
6386-1	To disturb and modify the bed and banks of the Mangaotea Stream, a tributary of the Manganui River in the Waitara catchment, associated with the construction of an intake structure for hydroelectric power generation purposes	7 December 2005	-	1 June 2022
6387-1	To discharge sediments from earthworks into the Mangaotea Stream, a tributary of the Manganui River in the Waitara catchment, associated with the construction of an intake structure, for hydroelectric power generation purposes	7 December 2005	-	1 June 2022
6388-1	To divert and use water in the Motukawa Race for hydroelectric power generation purposes	27 July 2004	-	1 June 2022
6388-1	To divert and use water in the Motukawa Race for hydroelectric power generation purposes at or about GR: Q19:228-200	27 July 2004	-	1 June 2004
6390-1	To impound water behind a dam on the Motukawa Race for hydroelectric power generation purposes	27 July 2004 Varied 23 June 2006	-	1 June 2022
6391-1	To discharge sediment during earthworks associated with the construction of a generator structure into the Motukawa Race at or about GR: Q19:228-200	27 July 2004	-	1 June 2022

### 1.3.1 Water abstraction permit

Section 14 of the RMA stipulates that no person may take, use, dam or divert any water, unless the activity is expressly allowed for by a resource consent or a rule in a regional plan, or it falls within some particular categories set out in Section 14.

Trustpower holds water permit **3369-2** to cover the abstraction of up to 5,200 L/s of water from the Manganui River in the Waitara Catchment for HEP generation. This permit was issued by the Council on 19 September 2001 under Section 87(d) of the RMA. It is due to expire on 1 June 2022.

Five special conditions relate to residual flow requirements ensuring:

- a residual flow of no less than 400 L/s is maintained in the Manganui River below the weir at all times. This is to provide for the passage of fish and reasonable water quality in the Manganui River downstream of the weir. This residual flow is to be passed through the fish pass (special conditions 1 and 2).
- residual flows required when the weir had not naturally overtopped for 30 days or the flow of the Waitara River is less than or equal to 5,000 L/s. This provides flushing flows to mitigate effects during periods of extended low flow (special conditions 4 and 5).
- a residual flow of 150 L/s is required in the race during maintenance periods. This ensures fish will not be stranded in the race during maintenance periods. If this residual flow is unpractical, a fish salvage operation to relocate stranded fish should be arranged by the consent holder (special condition 7).

Two conditions relate to monitoring and measurement of abstraction rates and race water levels within a water level control system, data from which should be forwarded to the Council every three months (this data is currently provided monthly). This ensures that compliance with the conditions of this and other consents can be assessed, and that flooding of farmland adjacent to the race as a result of the activities of the consent holder is avoided (special conditions 3 and 6).

Special condition eight allows for the mitigation of the effects of the abstraction by donating to the Taranaki Tree Trust for the purpose of providing riparian management in the Manganui River catchment.

Special condition nine requires the consent holder to meet with interested submitters to the consent to discuss any matter relating to the exercise of the consent with particular reference to the monitoring programme design, implementation and interpretation. This condition is present throughout all consents for the Motukawa HEP scheme.

The last two conditions are review provisions.

Trustpower holds water permit **3371-2** to cover the diversion and use of up to 8,000 L/s of stormwater runoff and the entire flow of various unnamed watercourses draining into the race and into Lake Ratapiko for HEP supply purposes. This permit was issued by the Council on 19 September 2001 under Section 87(d) of the RMA. It is due to expire on 1 June 2022.

Seven special conditions relate to the prevention of flooding of the adjacent farmland as a result of the activities of the consent holder and include:

- monitoring and measurement via a race water level control system and stage boards (special conditions 1, 3 & 5);
- maximum race water levels at four sites along the race (special condition 2);
- five yearly surveys of the race to ensure race capacity is maintained (special condition 4);
- a bond to be entered into until such time as specified improvement works have been completed if flooding occurs within a specified period (special condition 7 & 8).

Special condition six requires the consent holder to meet with interested submitters to the consent to discuss any matter relating to the exercise of the consent with particular reference to the monitoring programme design, implementation and interpretation.

The last two conditions are review provisions.

The conditions of this consent were amended in 2016, so that certain site names used in the conditions reflected their geographical location, rather than the landowner.

Trustpower holds water permit **3373-2** to cover the damming of the Mako Stream to form Lake Ratapiko for HEP generation purposes, including the spillway structure. This permit was issued by the Council on 19 September 2001 under Section 87(d) of the RMA. It is due to expire on 1 June 2022.

The first two special conditions relate to the safety of the dam structure.

Special conditions three to seven relate to the spillway and lake levels. This is to ensure that lake levels do not cause flooding of land adjacent to the lake and race. Water levels shall be monitored as per special condition nine.

Special condition eight requires the consent holder to install and monitor a facility to enable the passage of elvers and adult eels over the spillway. Monitoring information is to be forwarded to the Council every 12 months.

Special condition nine requires the consent holder to meet with interested submitters to the consent to discuss any matter relating to the exercise of the consent with particular reference to the monitoring programme design, implementation and interpretation.

The last two conditions are review provisions.

Trustpower holds water permit **5087-1** to cover the taking and use of up to 7,787 L/s of water from Lake Ratapiko for HEP generation purposes.

This permit was issued by the Council on 19 September 2001 under Section 87(d) of the RMA. It is due to expire on 1 June 2022.

Special conditions one to four relate to the management of lake water levels during normal operation and maintenance periods so as to avoid or minimise fish stranding and the potential for flooding of land adjoining the lake and race.

Special condition nine requires the consent holder to meet with interested submitters to the consent to discuss any matter relating to the exercise of the consent with particular reference to the monitoring programme design, implementation and interpretation.

The last two conditions are review provisions.

Trustpower holds water permit **6388-1** to cover the diversion and use of water in the Motukawa Race for HEP generation purposes. This permit was issued by the Council on 27 July 2004 under Section 87(d) of the RMA. It is due to expire on 1 June 2022.

Special conditions one and two relate to the adoption of the best practical option, and that the consent should be carried out generally in accordance with the information submitted with the application.

Special condition three requires that the Council be notified prior to the exercise of the consent.

Special condition four relates to the lapse period if the consent is not exercised and the last condition is a review provision.

Trustpower holds water permit **6390-1** to cover the impoundment of water behind a dam in the Motukawa Race for HEP generation purposes. This permit was issued by the Council on 27 July 2004 under Section 87(d) of the RMA. It is due to expire on 1 June 2022.

Special conditions one and two relate to the adoption of the best practical option, and that the consent should be carried out generally in accordance with the information submitted with the application.

Special condition three requires that the Council and Fish and Game New Zealand be notified prior to the construction of the dam and turbine.

Special conditions four to seven provide for the protection and monitoring of freshwater fauna, including trout, in the race.

Special condition eight provides maximum race water levels to avoid flooding of adjacent farmland as a result of the consent holder's activities and is consistent with other existing consents for the scheme.

The last two conditions relate to the lapse period if the consent is not exercised and a review provision.

As mentioned, resource consent 3371-2 was changed in July 2016, with the names of some specific locations changed. Unfortunately consent 6390-1 was not changed, and as this consent refers to the same locations, there is now some contradiction between consents. It is therefore recommended that Trustpower also change consent 6390-1, so that it is consistent with consent 3371-2.

Trustpower holds water permit **6381-1** to take and use water from the Mangaotea Stream, a tributary of the Manganui River, for HEP generation purposes. This permit was issued by the Council on 7 December 2005 under Section 87(d) of the RMA. It is due to expire on 1 June 2022.

Special condition one requires that the consent is carried out generally in accordance with the information submitted with the application.

Special condition two requires that the Council is notified prior to the exercising of this consent.

Special condition three limits the amount and the rate of abstraction.

Special condition four sets a residual flow for two points in the Mangaotea Stream.

Special condition six provides for flushing flows in the Mangaotea Stream.

Special condition seven requires the consent holder to install and operate measuring devices to measure a range of flows, and provide the data to the Council.

Special condition eight requires the consent holder to commission and implement a monitoring programme to determine the hydrological and ecological effects of the abstraction.

Special condition ten requires the consent holder to meet with interested submitters to the consent to discuss any matter relating to the exercise of the consent with particular reference to the monitoring programme design, implementation and interpretation.

Special condition eleven relate to the lapse period if the consent is not exercised.

Special conditions five, nine and twelve all relate to the review of the consent, should the residual flow be found to not be appropriate, or other issues arise.

Trustpower holds water permit **6382-1** to impound water behind a temporary dam within the Mangaotea Stream, for the purposes of constructing a water intake structure for HEP generation purposes. This permit was issued by the Council on 7 December 2005 under Section 87(d) of the RMA. It is due to expire on 1 June 2022.

Special condition one requires that the consent is carried out generally in accordance with the information submitted with the application.

Special condition two requires that the Council is notified prior to the exercising of this consent.

Special condition three places a restriction as to what time of the year the consent can be exercised.

Special condition four requires the consent holder to minimise the area and volume of riverbed disturbed.

Special condition five states that the impoundment shall not cause an obstruction to fish passage. The last two conditions relate to the lapse period if the consent is not exercised and a review provision.

Trustpower holds water permit **6383-1** to divert water around a temporary dam within the Mangaotea Stream for the purposes of constructing a water intake structure for HEP generation purposes. This permit was issued by the Council on 7 December 2005 under Section 87(d) of the RMA. It is due to expire on 1 June 2022.

Special condition one requires that the consent is carried out generally in accordance with the information submitted with the application.

Special conditions two and three requires that the Council is notified prior to the exercising of this consent or prior to and subsequent maintenance works.

Special condition four places a restriction as to what time of the year the consent can be exercised.

Special condition five requires the consent holder to minimise the area and volume of riverbed disturbed.

Special condition six states that the impoundment shall not cause an obstruction to fish passage.

The last two conditions relate to the lapse period if the consent is not exercised and a review provision.

### 1.3.2 Water discharge permit

Section 15(1)(a) of the RMA stipulates that no person may discharge any contaminant into water, unless the activity is expressly allowed for by a resource consent or a rule in a regional plan, or by national regulations.

Trustpower holds water discharge permit **3372-2** to cover the discharge of up to 7,787 L/s of water from the Motukawa HEP station into the Makara Stream. This permit was issued by the Council on 19 September 2001 under Section 87(e) of the RMA. It is due to expire on 1 June 2022.

The first special condition relates to flushing flow requirements during extended periods of low flow in the Waitara River in order to mitigate the effects of low flows.

Special condition two relates to the measurement and monitoring of discharge rates into the Makara Stream, records of which are to be forwarded to the Council every three months.

The third special condition relates to the provision for the passage of elvers over the dam, including maintenance and monitoring of an elver pass.

The fourth condition requires the consent holder to meet with interested submitters once per year as in other consents related to this power generation scheme.

The last two conditions are review provisions.

Trustpower holds water discharge permit **5082-1** to cover the discharge, under emergency conditions, of up to 2,000 L/s of water from the Mangaotea Aqueduct into the Mangaotea Stream. This permit was issued by the Council on 19 August 1999 under Section 87(e) of the RMA. It is due to expire on 1 June 2022.

The first condition states that the discharge shall occur after compliance with condition two of consent 5081 (land use permit) is achieved. This condition (5081) requires the lowering of the northern side of the aqueduct and installing a gate.

Special conditions two to four relate to the avoidance of flooding of farmland adjacent to the race and downstream of the aqueduct and defines emergency conditions, as well as setting aside money for maintenance if there are adverse effects from the discharge.

The sixth condition requires the consent holder to meet with interested submitters once per year as in other consents related to this power generation scheme.

Two conditions are review provisions (conditions 5 & 7).

Trustpower holds water discharge permit **5084-1** to cover the discharge of up to 55,000 L/s of hydroelectric generation water, during adverse weather conditions, via spillways and lake drainage valves from Lake Ratapiko into the Mako Stream. This permit was issued by the Council on 19 September 2001 under Section 87(e) of the RMA. It is due to expire on 1 June 2022.

Special conditions one and two relate to the preparation of a contingency plan for the purpose of managing the discharge so as to avoid or minimise damage to property downstream, within six months of the granting of the consent.

The third condition requires the consent holder to meet with interested submitters once per year as in other consents related to this power generation scheme and the last two special conditions are review provisions.

Trustpower holds water discharge permit **5088-1** to cover the discharge of up to 2,000 L/s of water, from the surge chamber of the Motukawa HEP station during maintenance periods into an unnamed tributary of the Makara Stream. This permit was issued by the Council on 19 September 2001 under Section 87(e) of the RMA. It is due to expire on 1 June 2022.

The first two special conditions require the consent holder to provide and act in accordance with a contingency plan for the purpose of managing the discharge so as to avoid or minimise the potential for damage to property downstream.

Special condition three requires the Council to be notified at least 48 hours prior to the discharge and also the adoption of the best practicable option to prevent or minimise any actual or likely effect on the environment arising from the discharge.

Special condition four requires the consent holder to meet with interested submitters once per year as in other consents related to this power generation scheme, with the last two special conditions being review provisions.

Trustpower holds water discharge permit **6391-1** to cover the discharge of sediment during earthworks associated with the construction of a generator structure into the Motukawa Race. This permit was issued by the Council on 27 July 2004 under Section 87(e) of the RMA. It is due to expire on 1 June 2022.

Special conditions one and two relate to the adoption of the best practical option, and that the consent be exercised generally in accordance with the information submitted with the application.

Special conditions three, four and six require the Council to be notified prior to and on completion of any works associated with this consent, as well as approval of a site erosion and sediment control management plan, including rehabilitation of the site after construction. This ensures adverse effects will be minimised during construction periods and that works can be monitored by the Council.

The fifth condition defines mixing zones downstream of the works, and effects that should not result from the works.

The last two special conditions are define lapse periods and review provisions.

Trustpower holds water discharge permit **6387-1** to cover the discharge of sediment during earthworks associated with the construction of an intake structure into the Mangaotea Stream. This is a new permit and was issued by the Council on 7 December 2005 under Section 87(e) of the RMA. It is due to expire on 1 June 2022

Special conditions one and two relate to the adoption of the best practical option, and that the consent be exercised generally in accordance with the information submitted with the application.

Special conditions three, four and five require the Council to be notified prior to and on completion of any works associated with this consent, specifies the timing of the works, and requires approval of a site erosion and sediment control management plan, including rehabilitation of the site after construction. This ensures adverse effects will be minimised during construction periods and that works can be monitored by the Council.

The sixth condition defines mixing zones downstream of the works, and effects that should not result from the works.

Special condition seven requires all earthwork areas to be stabilised with vegetation or otherwise as soon as practicable after soil disturbance and reinstatement, to reduce the potential for sediment entrainment during rain.

The last two special conditions are define lapse periods and review provisions.

### 1.3.3 Discharges of wastes to land

Sections 15(1)(b) and (d) of the RMA stipulate that no person may discharge any contaminant onto land if it may then enter water, or from any industrial or trade premises onto land under any circumstances, unless the activity is expressly allowed for by a resource consent, a rule in a regional plan, or by national regulations.

Trustpower holds discharge permit **1166-3** to cover the discharge of up to 4,000 cubic metres/day of dredgings from maintenance of Lake Ratapiko onto land above the one-metre mark around the lake margin. This permit was issued by the Council on 19 September 2001 under Section 87(e) of the RMA. It is due to expire on 1 June 2022.

The first two special conditions require the consent holder to notify the Council at least 48 hours prior to the commencement of the discharge and to adopt the best practicable option to avoid or minimise the discharge of silt or other contaminants onto land arising from the discharge.

The third condition requires the consent holder to meet with interested submitters once per year as in other consents related to this power generation scheme.

The last two special conditions provide review provisions.

### 1.3.4 Land use permits

Section 13(1)(a) of the RMA stipulates that no person may in relation to the bed of any lake or river use, erect, reconstruct, place, alter, extend, remove, or demolish any structure or part of any structure in, on, under, or over the bed, unless the activity is expressly allowed for by a resource consent, a rule in a regional plan, or by national regulations.

Trustpower holds land use permit **5080-1** to cover the erection, placement, use and maintenance of the weir and various structures associated with HEP generation activities in the Manganui River. This permit was issued by the Council on 19 September 2001 under Section 87(a) of the RMA. It is due to expire on 1 June 2022

Special conditions one to three relate to the passage of fish including the installation, maintenance and monitoring of a structure to allow for the passage of eels, native fish, juvenile and adult trout.

The fourth special condition requires the consent holder to meet with interested submitters once per year as in other consents related to this power generation scheme.

Special conditions five and six are review provisions.

Trustpower holds land use permit **5081-1** to cover the erection, placement, use and maintenance of the Mangaotea Aqueduct associated with HEP generation activities in the Mangaotea Stream. This permit was issued by the Council on 19 August 1999 under Section 87(a) of the RMA. It is due to expire on 1 June 2022.

The first special condition requires the consent holder to install and survey a stage board in the race at the Mangaotea Aqueduct, for the purpose of providing a visual check on race water levels.

Special condition two requires the consent holder to lower the northern side of the aqueduct by 300 mm to provide for a flow of 2,000 L/s and shall install a gate in the lowered section which shall be controlled by the race water level control system.

The third special condition requires the consent holder to meet with interested submitters once per year as in other consents related to this power generation scheme.

Special conditions four and five are review provisions.

Trustpower holds land use permit **5085-1** to cover the disturbance of the bed of Lake Ratapiko for maintenance and repairs associated with HEP generation. This permit was issued by the Council on 19 August 1999 under Section 87(a) of the RMA. It is due to expire on 1 June 2022.

The first special condition requires the consent holder to notify the Council at least 48 hours prior to the commencement of any disturbance activities.

The second condition requires the consent holder to adopt the best practicable option to prevent or minimise any actual or potential effect on the environment arising from any disturbance activities.

The third special condition requires the consent holder to meet with interested submitters once per year as in other consents related to this power generation scheme.

Special conditions four and five are review provisions.

Trustpower holds land use permit **5086-1** to cover the erection, placement, use and maintenance of various structures in, on and over the bed of Lake Ratapiko for HEP generation purposes. This permit was issued by the Council on 19 September 2001 under Section 87(a) of the RMA. It is due to expire on 1 June 2022.

The first two conditions relate to the passage of fish including preventing entrapment in the penstock intake structure.

Special condition three requires the installation of a stage board in the lake to provide a visual check on lake water levels.

Under special condition four, the consent holder shall upgrade the Ratapiko Road causeway, so as not to restrict the flow of water between the two parts of Lake Ratapiko. This is to avoid flooding of the land adjoining the race.

The sixth special condition requires the consent holder to meet with interested submitters once per year as in other consents related to this power generation scheme.

Special conditions five and seven are review provisions.

Trustpower holds land use permit **6384-1** to cover the erection, placement, use and maintenance of a temporary dam within the Mangaotea Stream, for the purposes of constructing a water intake structure for HEP generation purposes. This permit was issued by the Council on 7 December 2005 under Section 87(a) of the RMA. It is due to expire on 1 June 2022.

Special conditions one and two relate to the adoption of the best practical option, and that the consent be exercised generally in accordance with the information submitted with the application.

Special conditions three and four require the Council to be notified prior to and on completion of any works associated with this consent including subsequent maintenance works, and specifies the timing of the works. This ensures adverse effects will be minimised during construction periods and that works can be monitored by the Council.

Special condition five requires the consent holder to minimise the area and volume of streambed disturbance, and to reinstate any disturbed areas where practicable.

The sixth condition requires that the diversion and impoundment does not obstruct fish passage.

The last two special conditions define lapse periods and review provisions.

Trustpower holds land use permit **6385-1** to erect, place and maintain an intake structure including pumps in the bed of the Mangaotea Stream for the purposes of abstracting water for HEP generation purposes. A variation to this permit was issued by the Council on 9 February 2007 under Section 87(a) of the RMA. It is due to expire on 1 June 2022.

Special conditions one and two relate to the adoption of the best practical option, and that the consent be exercised generally in accordance with the information submitted with the application.

Special conditions three and four require the Council to be notified prior to and on completion of any works associated with this consent including subsequent maintenance works, and specifies the timing of the works. This ensures adverse effects will be minimised during construction periods and that works can be monitored by the Council.

Special condition five requires the consent holder to minimise the area and volume of streambed disturbance, and to reinstate any disturbed areas where practicable.

The sixth condition requires that the diversion and impoundment does not obstruct fish passage and the seventh condition requires that the intake is appropriately screened to avoid the entrapment of freshwater fauna.

Condition eight requires that the structure be removed if and when it is no longer required.

The last two special conditions define lapse periods and review provisions.

Trustpower holds land use permit **6386-1** to disturb and modify the bed and banks of the Mangaotea Stream in association with the construction of an intake structure for HEP generation purposes. This permit was issued by the Council on 7 December 2005 under Section 87(a) of the RMA. It is due to expire on 1 June 2022.

Special conditions one and two relate to the adoption of the best practical option, and that the consent be exercised generally in accordance with the information submitted with the application.

Special conditions three and four require the Council to be notified prior to and on completion of any works associated with this consent including subsequent maintenance works, and specifies the timing of the works. This ensures adverse effects will be minimised during construction periods and that works can be monitored by the Council.

Special condition five requires the consent holder to minimise the area and volume of streambed disturbance, and to reinstate any disturbed areas where practicable.

The sixth condition requires that the streambed works do not obstruct fish passage.

The last two special conditions are define lapse periods and review provisions.

This summary of consent conditions may not reflect the full requirements of each condition. The consent conditions in full can be found in the resource consents which are appended to this report.

### 1.4 Monitoring programme

### 1.4.1 Introduction

Section 35 of the RMA sets obligations upon the Council to gather information, monitor and conduct research on the exercise of resource consents within the Taranaki region. The Council is also required to assess the effects arising from the exercising of these consents and report upon them.

The Council may therefore make and record measurements of physical and chemical parameters, take samples for analysis, carry out surveys and inspections, conduct investigations and seek information from consent holders.

The monitoring programme for the Motukawa HEP scheme consisted of six primary components.

### 1.4.2 Programme liaison and management

There is generally a significant investment of time and resources by the Council in:

- ongoing liaison with resource consent holders over consent conditions and their interpretation and application;
- in discussion over monitoring requirements;
- preparation for any consent reviews, renewals or new consent applications;
- advice on the Council's environmental management strategies and content of regional plans; and
- consultation on associated matters.




Photo 1 The new fish pass, 8 September 2010

### 1.4.3 Site inspections

The scheme was visited nine times during the reported period, including three hydrological inspections and six site inspections. With regard to consents for the abstraction of water, the main points of interest were:

- whether or not the old fish pass was free of blockages and to assess the flow over the old pass;
- to assess the flow and condition of the new fish pass (Photograph 1);
- to assess residual flow compliance;
- to document whether the weir was overtopping;

- to assess water levels in the race and lake; and
- to monitor maintenance work where appropriate.

Sources of data being collected by Trustpower were identified and accessed, so that performance in respect of operation, internal monitoring, and supervision could be reviewed by the Council.

### 1.4.4 Water temperature monitoring

Water temperature was identified in past monitoring years as the water quality parameter of most concern in the residual flow reach (consent 3369), other than the obvious lack of submerged habitat below the weir.

The impact of the diversion of water at the weir upon water temperatures in the Manganui River was assessed using continuous monitoring over the summer period (November to May) of the monitoring year. Two temperature recorders were used, one being located immediately upstream of the Tariki weir (T1) and the second recorder located 2.3 km downstream of the Tariki weir (T2). A third location (T3), located downstream of the confluence with the Mangaotea Stream, was monitored for summer water temperatures from 2007 and 2013. The locations of the recorders are illustrated in Figure 2.

### 1.4.5 Data audit

Trustpower provided the Council with data on water abstraction from numerous locations, including the Manganui River and Mangaotea Stream. Data for race and lake water levels, river flows (including residual flows) and discharge rates to the Makara Stream were also provided. The Council assessed the abstraction and discharge data to determine whether or not the abstraction/discharge rates exceeded the consented rates. The lake level data were assessed to determine whether or not the range in water levels in Lake Ratapiko was within the range expressed in the consent conditions. The fish pass flows and Mangaotea Stream flows were compared with required residual flow requirements, while race water levels were also assessed to determine whether water levels exceeded maximum levels specified in consents. The locations of these water level monitoring sites are shown in Figure 3.

### 1.4.6 Biomonitoring surveys

Riverbed macroinvertebrate communities provide useful information relating to habitat quality because they are relatively sessile (attached to the bed), they can be easily sampled, and they form distinctive community structures that reflect certain physical and chemical conditions. There is also considerable past data for the Manganui River catchment for comparison with new results.

During the discussed period, one biological survey was performed in the Manganui River to determine whether or not residual flows below the Tariki weir were sufficient to maintain healthy water quality and macroinvertebrate communities in the river. Four sites were sampled and their locations are shown in Figure 4.

### 1.4.7 Fish monitoring

The Council has been monitoring fish species distribution in the Manganui River catchment since 1990. Electric fishing techniques and spotlighting at night have been used for this purpose. Following on from recommendations in previous monitoring reports, trout were captured at the head of the true right bank fish pass during the autumn and early winter of 2016 and tagged. The trapping was reported in the 2015-2016 monitoring report (TRC, 2016), while any tag returns, where fisherman report catching tagged fish, will be documented in subsequent reports.

One fish survey was completed in the 2017-2018 monitoring period, with a six site electric fishing survey undertaken in the Manganui River.

The elver trap and transfer system continued to operate over the reported period. Inspections of the system were conducted during the transfer season and results of the transfers are reviewed in the current report (consents 3372, 3373).



Figure 2 Continuous water temperature monitoring sites in the Manganui River in relation to the Motukawa HEP scheme

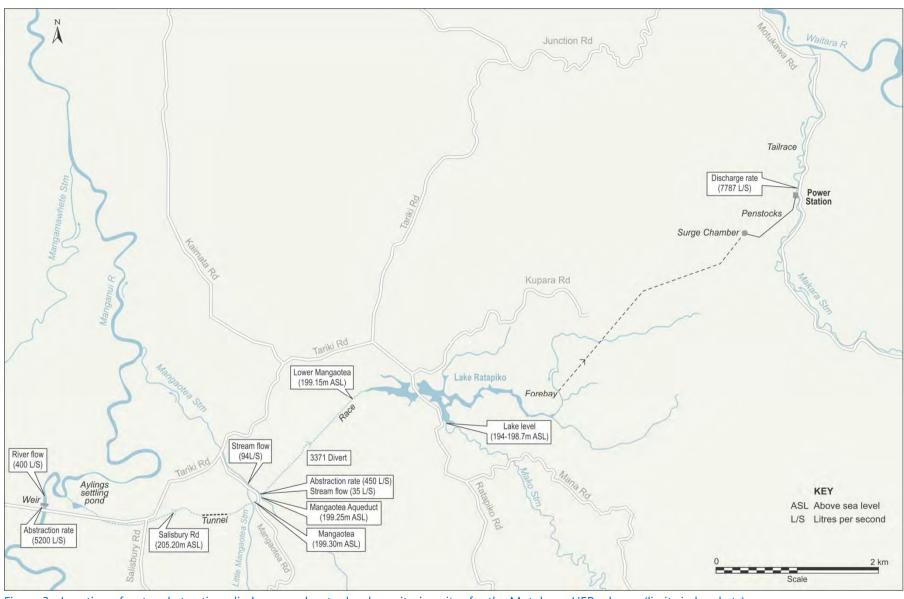


Figure 3 Location of water abstraction, discharge and water level monitoring sites for the Motukawa HEP scheme (limits in brackets)



Figure 4 Macroinvertebrate monitoring sites in the Manganui River in relation to the Motukawa HEP scheme

### 2 Results

### 2.1 Water

### 2.1.1 Inspections

Each inspection undertaken of the Motukawa HEP Scheme essentially followed the same format, including checking water levels, fish passage and making notes of general observations. As a result, the vast majority of inspection comments are very similar and as such, there is little value in repeating them in detail here. However, a full inspection record is available on request. Some notable observations made during the reported period are included below.

The first compliance monitoring inspection of the reported period, completed on 16 August 2017, found high flows in the Manganui River. During the inspection the Mangaotea Pumps were operating, with a high rate of pumping observed. The second inspection, undertaken on 18 December 2017, found the opposite, with a low and clear flow in the Manganui River and Mangaotea Stream, with no abstraction occurring at the Mangaotea pumps. An inspection of the station at Motukawa found Trustpower staff collecting elvers from the elver trap, with these elvers to be released in the Manganui River catchment.

The third inspection of the scheme undertaken on 31 January 2018, was preceded by a prolonged spell of warm and dry weather, with low flows in the Manganui River and Mangaotea Stream. A dead trout was observed downstream of the weir during the inspection, but no confirmed cause of death could be attributed. A number of small bullies were also observed downstream of the weir, which appeared healthy. At the Mangaotea Stream, although no water was being abstracted, flow over the intake screen was very shallow and the intake structure was sitting slightly above the bed of the stream. It was noted that this may restrict the passage of larger fish, and it was recommended that the consent holder build up the stream bed downstream, to increase the water depth over the screen.

Flows had recovered somewhat by the time the fourth inspection was completed, on 20 April 2018. There was a high rate of take from the Manganui River and there was also water spilling over the weir. Just upstream of Mangaotea Road, race bank maintenance was being undertaken (Photo 2).

The last two inspections, completed on 30 May and 27 June 2018, were undertaken following wet weather. The Manganui River was in above average flow, with good flow down the fish pass and a high rate of flow down the race (Photo 3). Race maintenance works had been completed, with some maintenance undertaken at the intake in Lake Ratapiko during the June inspection. Also inspected on this day was the in-race generator, which was not operating with the water bypassing the intake (Photo 4).



Photo 2 Race maintenance, 20 April 2018



Photo 3 Motukawa race, 27 June 2018



Photo 4 In race generator, 27 June 2018

### 2.1.2 Hydrological inspections

Special condition 1 of consent 3368-1 sets the residual flow that the operator needs to comply with in the Manganui River as follows:

1. The abstraction shall be managed to ensure that a residual flow of not less than 400 L/s is maintained at all times in the Manganui River below the weir.

Trustpower provides this residual flow by passing flow through the new fish pass, located on the true right bank of the weir, and supplementing the flow through the old fish pass, located on the true left of the weir. When this residual flow is assessed for compliance purposes, a gauging is undertaken at each fish pass, with the total flow compared against the required amount of 400 L/s. Gaugings are only undertaken when there is no more than an insignificant amount of water spilling over the Tariki Weir.

Table 2 shows that three hydrological inspections were undertaken in relation to the Manganui River residual flow. These inspections found that the residual flow was being provided as required during each inspection. On 17 January 2017, the flow was recorded at 397 L/s. Although this is less than the required residual flow, the gauging had an uncertainty of 24 litres per second, so was likely that the actual flow at this time was between 373 and 421 L/s. Therefore the flow was deemed compliant.

Table 2 Gauging results for gaugings undertaken in relation to the Manganui River residual flow

Date	Weir spilling?	New fish pass Old fish pass flow (L/s) flow (L/s)		Total residual flow (L/s)	Compliant?
3/10/2017	No	294	140	434	Yes
17/01/2018	No	267	130	397	Yes
1/06/2018	No	250	157	407	Yes

Special condition 4 and 5 of consent 6381-1 set out the residual flow requirements of the Mangaotea Pumps intake, in the Mangaotea Stream. These conditions state the following:

1. For the first two years following the exercise of this consent the abstraction authorised by this consent shall cease when the flow in the Mangaotea Stream immediately downstream of the confluence with the Little Mangaotea Stream located at Q19: 227-201 (GPS E2622779 N6220149) is

- equal to or less than 94 L/s. If at this site flows are greater than 94 L/s, the abstraction shall cease when the flow in the Mangaotea Stream immediately downstream of the abstraction point (GPS E2622836 N6220071) is equal to or less than 35 L/s.
- 2. Two years after the exercise of this consent, and following assessment of monitoring conducted as per special conditions 8, if a review of the residual flows detailed in special condition 4 is required (as per condition 9), residual flows shall be based on 55% of the median flow immediately downstream of the confluence with the Little Mangaotea Stream, and at the point of abstraction shall be 35 L/s or mean annual low flow whichever is higher.

This assessment of monitoring was completed in 2012 and it was concluded that no review was warranted, and therefore the residual flows in the Mangaotea Stream are as follows:

- 35 L/s immediately downstream of the abstraction point; and
- 94 L/s immediately downstream of the confluence with the Little Mangaotea Stream.

The Mangaotea Stream pumps were visited on three occasions during the reported period. On two of these occasions, no water was being abstracted from the Mangaotea Stream, and therefore no gaugings were completed. Gaugings were completed on the other occasion, with the results shown in Table 2. These results show that the residual flows were provided as required.

Table 3 Gauging results for gaugings undertaken in relation to the Mangaotea Stream residual flow, 2017-2018 monitoring period.

Date	Abstraction Occurring?	Flow downstream of intake	Flow downstream of confluence	Compliant?	
3/10/2017	Yes	116	212	Yes	

### 2.1.3 Results of abstraction and discharge data audit

Trustpower holds several consents which, through various special conditions, require them to record abstraction rates, discharge rates and water levels, and provide these records to the Council on a three-monthly basis. Trustpower are currently providing this data monthly. The details of these consent requirements are shown in Table 4. Locations of the water level monitoring stations are shown in Figure 3. Once these records are submitted, they are audited so as to assess compliance with the relevant consent conditions.

There are two aspects of compliance at play here, being the actual recording of data, and also staying within particular limits set by consents. These will be dealt with separately.

Previous reports for this scheme have reported the number of occasions where data was either lost or not recorded. Only notable periods were included, being greater than 24 hours for one site, or greater than 12 hours for two or more sites. Over the last nine years, Trustpower has made significant efforts to improve this scheme's equipment and systems used for measuring and recording the required data. As a result, there had been no notable gaps in the data since the 2014-2015 monitoring period. However, in the 2017-2018 monitoring period the scheme suffered a communications failure affecting all of the data recorders, with the suspected cause relating to an electrical storm. Trustpower immediately initiated investigating the cause and potential fix, although this proved problematic, and as a result eight recorded parameters experienced a loss of data for between 12 and 60 days. Trustpower relied on a backup system over this time, which utilised satellite communication. This system was only available for a smaller number of recorded parameters (race flow, lake level, and residual flow data,) but together they allowed Trustpower to operate the scheme within consent conditions. This was confirmed through site inspections, completed by both Trustpower and the Council. Trustpower also made several improvements to the system while

resolving this issue, which means the system is now more robust, reducing the likelihood of a similar event occurring again in the future.

When assessing the data to determine whether the consent holder stayed within consent limits, it is important to apply an acceptable error to the data. This acknowledges that the recording equipment has an accepted accuracy (degree of closeness of a measurement to the actual value). If a flow is calculated using water level, then it is also important to consider the accuracy of the rating curve. In addition, when recorded data is compared with that measured in the field, and checked for accuracy, it is important to also consider the error associated with the field measuring technique. In this case the measured data (when taking into account error in technique) must still comply with the limit specified in the consent. It is the responsibility of the consent holder to ensure the limit is complied with, and as such they must have adequate regard for the error in their monitoring methods.

Prior to the 2015-2016 monitoring period, a standard margin of error of 5% was applied to the data value provided, regardless of whether it was flow or water level data. This was not necessarily consistent with the National Environmental Standards for water level recording (2013b). It was therefore considered necessary to define what the acceptable error is for each relevant consent condition.

This discussion between the Council and Trustpower is ongoing, and it may be determined that it is better to define this error through the consent renewal process, which is anticipated to begin in 2021.

In the 2017-2018 period there was only one occasion where such limits were breached. This occurred on 27 July 2017 during a severe weather event. Significant rainfall occurred in the Mangaotea area, causing an increase in flow in the race. As a result, water levels in the race exceeded the limit at three locations, for up to 1.5 hours. This was not treated as a non-compliance event, due to the minor nature of the breach and the fact in was a result of a natural event.

There were no breaches of the residual flow in the Manganui River below the Tariki weir in the reported period. This represents an improvement from the previous period, when two periods of insufficient flow were reported.

During the reported period, the abstraction rate from the Mangaotea pumps remained within the maximum allowable rate of take and the records indicate compliance with the Mangaotea Stream residual flows. On no occasion during the reported period did the flow in the Mangaotea Stream drop below the residual flows (including when abstraction wasn't occurring), despite the dry period that occurred in early summer 2017.

Records of the discharge to the Makara Stream show that there were no occasions during the 2017-2018 monitoring period where the discharge rate exceeded the consent limit. Past compliance has been high with only one exceedance recorded since the beginning of the 2002-2003 monitoring year (May 2002).

The lower lake water level has not been breached since records began on 1 July 2002. The fact that so few limits were breached, including those related to the Mangaotea Stream abstraction, indicates very good management of the scheme.

There are certain operational requirements also set by consents, which require flushing flows of 400 L/s to be released down the residual flow reach once the Tariki Weir has not naturally overtopped for 30 days, and that once flows in the Waitara River at the Bertrand Road bridge drop below 5,000 L/s that either the abstracted water is passed continuously through the lake, or that abstraction cease (with regard to the 150 L/s residual flow in the race).

Although the Waitara River dropped below 5,000 L/s on one occasion in the reported period, this occurred on 30 December 2017, and for only six hours before flows recovered at 7:30 a.m. It should be noted that the consent states that Council needed to inform Trustpower of the low Waitara River flow, and only then are Trustpower required to comply with the special condition. Due to the short duration and time of day

that the flow dropped below 5,000 L/s, Trustpower were not notified that this flow trigger had been reached, At no stage in the reporting period were Trustpower required to pass all abstracted water continuously through the lake, or to cease abstraction, due to the flow in the Waitara River dropping below 5,000 L/s.

Table 4 Details of consents and special conditions in relation to abstraction rates, discharge rates and water levels and the recording

water levels and the recording									
Resource Consent	Special Condition	Detail	Limit/Requirement						
	3	Measuring rate of abstraction	Measuring abstraction rate from the Manganui River (not to exceed 5,200 L/s ± 5% (logger error))						
3369-Abstraction from Manganui	5	Flushing flows if weir has not overtopped for 30 days	Release 400 L/s for 3 hours daily						
River	4	If Waitara River drops below 5,000 L/s	Cease abstraction or pass water continuously through power station						
	7	Residual flow in race	Retain a flow of at least 150 L/s, or a fish salvage is to be undertaken						
3371-Diversion of water into race and Lake Ratapiko	2	Maximum race water levels	Race water level:  Salisbury Rd:  Mangaotea:  199.30 m a.s.l  Mangaotea Aqueduct:  Lower Mangaotea:  199.15 m a.s.l						
·	5	Recording of water levels and rainfall	Water levels at the above sites to be recorded with the inclusion of rainfall at the Mangaotea Aqueduct						
3372-Discharge to Makara Stream	2	Recording of discharge rate	Record the rate of water discharged to the Makara Stream (not to exceed 7,787 L/s)						
3373-To dam the	5	Minimum lake level	Minimum level: 194 m a.s.l (except during maintenance)						
Mako Stream	6	Maximum lake level	Maximum level: 198.7 m a.s.l						
	8	Recording data	Record the lake level at the spillway						
	3	Abstraction rate	Abstraction rate not to exceed 450 L/s						
6381- Take water	4 Residual flows		94 L/s downstream of Little Mangaotea confluence If this is exceeded, then 35 L/s at point of take						
from Mangaotea Stream	6	If a flushing flow (three-times median flow) has not occurred for 20 days	Cease abstraction for 8 hours						
	7	Recording of flows	Abstraction rate, residual flow at point of take and flow downstream of Little Mangaotea Confluence all to be recorded						

Table 5 Incidents where recorded flows/water levels did not meet consent requirements. Includes only those incidents of one hour or longer that exceeded the 5% margin of error. Table includes the extent of non-compliance, and total duration in brackets.

						Consent	requireme	nt											
Date	Manganui Abstraction		Manganui Abstraction		Manganui Abstraction		Salisbury Rd water level	Mangaotea water level	Mangaotea Aqueduct water level	Lower Mangaotea water	Makara Station d/c		Lake Level	Residual flow Manganui river		Mangaotea		Detail	Deemed Non- compliant?
	Min	Max	Max	Max	Max	Max	Max	Min	Max	Min	Resi	in dual ow	Max rate		compilant				
	150 L/s	5,200 L/s	205.2 masl	199.3 masl	199.25 masl	199.15 masl	7,787 L/s	194.0 masl	198.7 masl	400 L/s	35 L/s	94 L/s	450 L/s						
24/07/16		-	Į.	199.58m (2.5 hrs)	199.42m (2 hrs)	199.22 (1.5hrs)	-			±			-1	Due to a significant weather event	No				
/02/17	100% Compliant	100% Compliant	100% Compliant	<b>1</b> 4	ıt	π	100% Compliant	100% Compliant	100% Compliant	100% Compliant	100% Compliant	100% Compliant	100% Compliant						
31/05/17	100%	100%	100%	Compliant	Compliant	Compliant	100%	100%	100%	1005	100%	100%	100%	-	-				

The data has also been assessed to determine when the Tariki Weir was not naturally overtopped for a period of 30 days in this time, requiring the release of flushing flows. This assessment identified one period when flushing flows were required, being from 9 December 2017 to 4 January 2018. Midway through this period, Trustpower notified the Council of an issue with the automatic controller, with the clock used to count the days since the weir overtopped not functioning correctly. This resulted in no flushing flows being provided from 9 to 20 December. As soon as the issue was identified, flushing flows were provided. As this was a mechanical failure, Trustpower had a statutory defence under the RMA, and no further action was warranted.

The abstraction from the Mangaotea Stream is also required to provide flushing flows, although the criteria that defines when is different to that for the Manganui River. Consent 6381-1 states the following:

6. If a flushing flow (defined as three times the median flow) has not occurred within a continuous period of 20 days, the consent holder shall cease abstraction for 8 hours during the next naturally occurring flushing flow, so as to enhance water quality downstream of the abstraction point.

The hydrological analysis undertaken in relation to condition 8 of this consent (discussed in the 2010-2014 report, Taranaki Regional Council, 2015a), determined that a flushing flow as per this definition was 366 L/s. The location at which this flushing flow applies is downstream of the abstraction, but upstream of the Little Mangaotea confluence. In analysing the data, there were three occasions where these flushing flows were required. On the first of these occasions, where the natural flushing flow occurred on 8 November 2017, no abstraction was occurring, so this flushing flow was provided as required. On the second and third occasions (5 January and 1 February 2018 respectively), abstraction ceased later than required, missing the peak of the flushing flow (Figure 5).

Trustpower investigated the lack of flushing flows and has been unable to determine a cause for the control system not providing these flushing flows as required. This investigation is ongoing.

In undertaking this analysis, it became apparent that there may be an issue with the Mangaotea abstraction data. It appears that the rate of abstraction is not always recorded accurately (Figure 6). However, this has not been confirmed through field measurements, and Trustpower ceased abstraction at the Mangaotea Pumps in April 2018, with no abstraction occurring until further notice. Should abstraction recommence, it is expected that Trustpower undertakes an investigation into the accuracy of the abstraction data, and continues to investigate why flushing flows are not being provided as required.

#### 2.1.4 Other submitted data

Special condition 4 of consent 3371-2, which relates to the diversion of water into the race, requires that the consent holder undertakes a five yearly monitoring survey of the race. The objective of the survey is to identify any maintenance items required to maintain a race capacity of 8,000 L/s, for the purpose of avoiding flooding adjacent farmland. The condition also requires that any required maintenance occurs within 12 months of the completion of the survey. For this monitoring period (and the past four annual monitoring periods) it was agreed that an annual walk over survey of the race, as opposed to more intensive survey carried out on five yearly basis, was sufficient to comply with the consent condition. A review is currently being undertaken to establish whether the current survey methodology is sufficiently comprehensive. Survey requirements will be confirmed with Trustpower during the forthcoming monitoring period.

The most recent survey was conducted in the week of December 11 2017. The survey resulted in one new site of interest being identified. In summary, two slips and one area of slumping were found to be in need of remedial works, with these works scheduled to take place between March and April 2018. These were the works observed during the inspection of April 2018.

29

To ensure the race capacity is at maximum, further maintenance works to reline the sides of the race have been proposed between Mangaotea Road and a farm bridge, a distance of approximately 400 m. This project would take place over a three year maintenance cycle.

In addition, repairs to Tunnel 1 have also been identified as being required. This will repair holes which have been eroded in the tunnel.

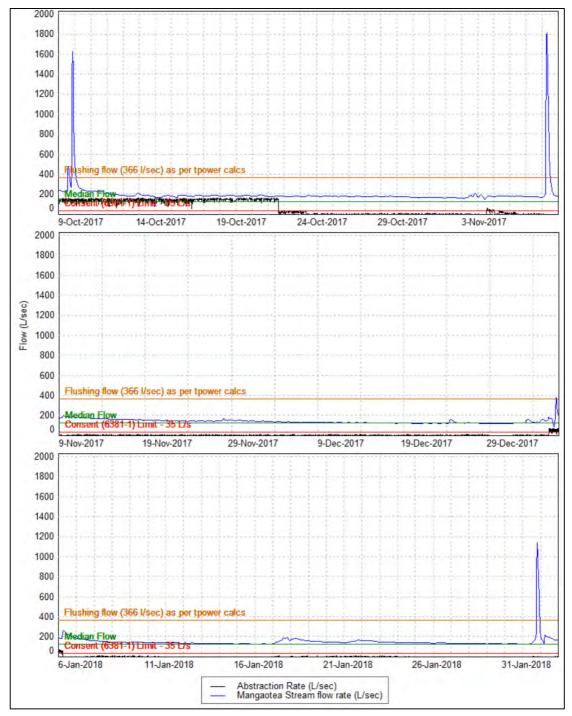


Figure 5 Flow rate in the Mangaotea Stream immediately downstream of the intake, and the abstraction rate from the Mangaotea Stream at a time when abstraction ceased as required (top), when abstraction started when flushing was required, and when abstraction seemed to continue (albeit at a low rate) during the natural flushing flow (bottom).

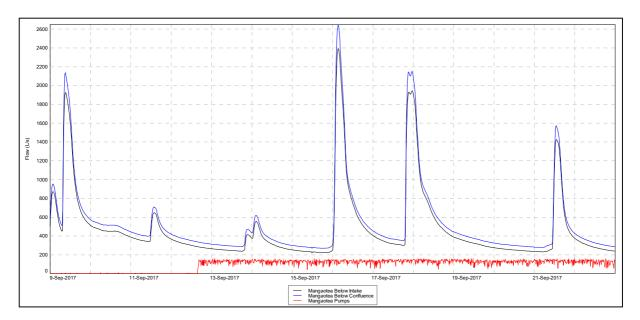


Figure 6 Flow rate in the Mangaotea Stream downstream of the abstraction, compared with recorded abstraction rate 9-23 September 2017

# 2.1.5 Results of receiving environment monitoring

### 2.1.5.1 Water temperature monitoring

Data loggers were used for continuous monitoring of river water temperatures at two sites (Figure 2). One logger was located immediately upstream of the weir at Tariki Road while the second logger was located 2.3 km downstream of the weir. These data have been collated and a monthly statistical summary presented in Table 6 together with data from the ten years (1992-2002) prior to the residual flow increase to 400 L/s, and the 13 years (July 2002 to June 2016) since the residual flow increase. It should be noted that the loggers were deployed late, resulting in both sites missing about 10 days of data in November 2017. Any analysis using this data should be treated with caution.

During the 2017-2018 period, the highest monthly mean water temperature upstream of the weir was recorded in January, and this was also the case for the downstream site (Table 6). The lowest monthly mean was recorded in April for both the upstream and downstream sites. When comparing the sites, the downstream site had a higher mean monthly water temperature in all months monitored, when compared with that recorded upstream (0.3 to 1.1°C higher).

Maximum temperatures recorded upstream and downstream of the abstraction both occurred in January 2018. The maximum upstream temperature for the reporting period was 25.9°C, the highest recorded at this site since records began in 1992. This temperature was recorded on 29 January 2018, and was 0.3°C warmer than the previous maximum recorded on 7 February 2005. On the following day, site T2 recorded a maximum temperature of 28.0°C, which was the highest temperature recorded at this site during the monitored period. This was only 0.3 degrees less than the highest temperature recorded at this site, which was recorded at a time when the required residual flow was lower than the current limit (21 January 1999). Overall, there appears to be a subtle warming trend in this data (Figure 7). Whether this is a reflection of climate change, or a change in upstream land use is unclear, but it does reflect the value of continuing the water temperature monitoring component of the programme.

Table 6 Summary of summer Manganui River daily water temperatures (°C) prior to the increase in residual flow to 400 L/s (1992-2002) and for the years since, upstream and downstream of the Motukawa HEP weir

							Montl	า					
	Period	Noven	nber	Decem	ber	Janu	ary	Febru	ary	Mar	rch	Ар	ril
		Range	Mean	Range	Mean	Range	Mean	Range	Mean	Range	Mean	Range	Mean
	1992-2002 (pre 400 L/s)	7.9-20.2	13.9	10.4-22.8	16.2	11.1-24.6	17.1	11.3-23.7*	17.7*	9.4-21.7	16.2	8.3-17.0	12.9
Upstream (T1)	2002-2017 (post 400 L/s)	7.8-23.5*	14.6*	9.7-23.1	16.4	10.7-25.4	17.9	11.3-25.6*	18.2*	9.6-22.3	15.9	6.7-18.2	13.0
ŋ	Reported period 2017-2018	11.4-21.7*	15.8*	14.1-24.3	19.8	14.5-25.9	20.3	14.1-23.4	18.0	13.0-20.3	16.2	9.9-17.1	13.3
eam (T2)	1992-2002 (pre 400 L/s)	8.4-22.7	15.2	11.0-24.6	17.6	12.0-28.3	19.2	12.0-25.8*	19.0*	11.0-22.4	17.5	9.3-20.4	13.9
2.3 km Dow	2002-2017 (post 400 L/s)	8.4-25.9	15.8	10.6-25.4	17.6	10.5-28.2	19.1	11.8-27.8	19.2	10.3-24.1	16.7	7.8-19.0	13.6
	Reported period 2017-2018	12.3-23.7*	16.2*	15.1-26.2	20.8	15.1-28.0	21.4	15.0-24.6	19.0	13.5-20.3	16.8	10.0-16.8	13.6

<sup>\*</sup> These periods include periods of missing data that exceeded 240 hours, preventing a complete assessment for these periods.

Temperatures over 25°C can significantly adversely affect trout and other freshwater fish communities, as well as being outside the tolerance range of some sensitive macroinvertebrate taxa. Prior to the 2005-2006 monitoring period, 25°C had only ever been exceeded in the residual flow reach (Figure 7). However, in February 2005 and January 2008, the maximum daily temperature at the upstream site exceeded 25°C, on a total of three days. During the 2017-2018 period, the upstream site exceeded 25°C on two days, and exceeded 20°C on 68 days (Table 7). This represents a more than ten-fold increase on the number of days that the upstream water temperature exceeded 20°C in the 2016-2017 period (TRC, 2017). The downstream site (site T2) exceeded 25°C on 17 days, and exceeded 20°C on 70 days, primarily in December and January (Figure 8).

Between February to April 2018, water temperatures were relatively typical, with the downstream site during these months recording a mean temperature between -0.2 to+0.1 different to the monthly means recorded between 2002 and 2017 (Table 6). Upstream experienced a slightly warmer than usual water temperature in March and April, being 0.3°C higher than the long term means. The earlier months (November to January) were notably warmer than normal, with mean temperatures being between 1.2 and 3.4°C higher than normal at the upstream site and 0.4 and 3.2°C higher than normal at the downstream site. This indicates that the 2017-2018 period was warmer overall, being one of the warmest years recorded to date.

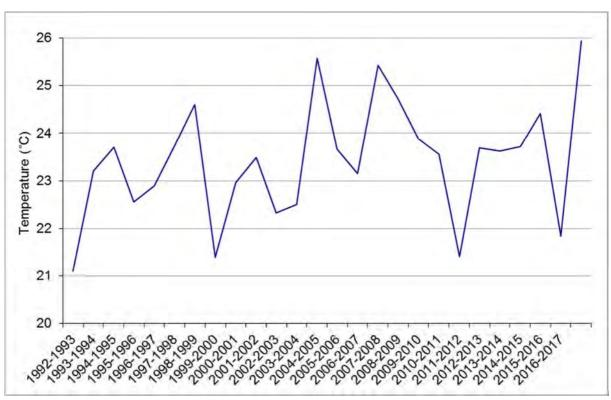


Figure 7 Maximum water temperatures in each monitoring year (November to April inclusive) recorded upstream of the abstraction (Site T1)



Figure 8 Water temperatures in the Manganui River, 2.3 km downstream of the Tariki Weir. 1 November 2017–1 April 2018

Table 7 Summary of maximum daily water temperatures in the Manganui River, upstream and downstream of the weir, between 1 November and 30 April inclusive.

		No. days monitored	% of max	imum tempe (no. of	eratures in th days)	nis range
		-	10-15°C	15-20°C	20-25°C	25+°C
_	1992- 2002 (pre 400 L/s residual flow)	1624	20.4	60.8	18.8	0.0
Upstream	2002-2017 (post 400 L/s residual flow)	2597	18.7	60.8	20.4	0.1
	2017-2018*	171	12.9 (22)	46.2 (79)	39.8 (68)	1.2 (2)
E	1992- 2002 (pre 400 L/s residual flow)	1677	11.7	49.0	37.6	1.6
Downstream	2002-2017 (post 400 L/s residual flow)	2645	11.8	47.7	37.7	3.0
	2017-2018*	172	11.6 (20)	37.8 (65)	40.7 (70)	9.9 (17)

Data record is missing approximately 10 days in November 2017.

Most previous monitoring periods experienced at least one period of particularly extreme water temperatures and the 2017-2018 period was no exception. The highest average water temperature (21.4°C) was recorded in January 2018, and was 2.5 degrees warmer than the highest average monthly water temperature recorded in the previous period (17.9), which occurred in February 2017. The most extreme time period for water temperatures in the residual flow reach during the reported period occurred from December to January. The average daily water temperature in December was 20.8°C at site T2, 3.2°C higher than the long term (post 2002) average (Table 6). Furthermore, 17 days recorded a maximum water temperature in excess of 25°C, over the period 4 December 2017 to 31 January 2018, including nine consecutive days at the end of January. Table 7 presents a summary of maximum daily water temperatures for the reported period from November to April. This table shows that the number of days that recorded a maximum temperature in excess of 20°C increased significantly at both site T1 and T2 when compared to the average. The increase at the upstream site was particularly significant (41% compared with average of 20.5%), reflecting just how extreme this period was. Site T2 still had a higher number of days that experienced a maximum daily temperature in excess of 20°C (87 compared with 70 days).

When water temperatures above 20°C occur for long periods of time, conditions can become stressful for fish, therefore the duration of time that water temperatures exceed this temperature is also important. In the 2017-2018 reporting period, the percentage of time water temperatures exceeded 20°C downstream of the weir (site T2) was 1.45 times that recorded in the natural flow regime upstream of the weir (Table 7), less that that typically recorded since the 400 L/s residual flow was implemented. This is a reflection of how much time the upstream site exceeded 20°C, as, although the downstream reach experienced greater warming than normal, this warming was much more pronounced at the upstream site. This is illustrated by the fact that the downstream site exceeded 20°C for 32% of the time, almost twice the average of 17%, while the upstream site exceeded 20°C for 22% of the time, almost three times the average of 8%. Comparing the percentage exceedance times for all data pre 400 L/s residual flow with all data post 400 L/s residual flow, it is clear that that temperatures greater than 20°C have still occurred more downstream

(compared with upstream), but are marginally less frequent than occurred prior to the 400 L/s being released down the river (17% of time following the residual flow compared to 18% of the time prior). This compares well with the upstream temperatures, which have actually seen an increase in the percentage exceedance of 20°C, from 6% prior to, to 8% following the residual flow increase.

Table 8 Exceedance time (%) for Manganui River water temperatures recorded in the period prior to (1992-2002) and post residual flow increase (2002-2018) for comparison at both sites (1 November-30 April)

Cita	De de d	Temperature (°C)											
Site Period	4	6	8	10	12	14	16	18	20	22	24	26	
	1992-2002	100	100	99	99	93	73	47	21	6	< 1	< 1	0
T1 - Upstream	2002-2017	100	100	99	99	94	76	50	24	8	2	< 1	0
	2017-2018	100	100	100	99	97	85	64	44	22	8	1	0
	1992-2002	100	100	100	99	97	84	64	40	18	5	< 1	< 1
T2 - 2.3Km Downstream	2002-2017	100	100	99	99	97	84	62	37	17	6	2	< 1
	2017-2018	100	100	100	99	98	89	72	53	32	15	5	2

<sup>\*</sup> Data is missing for approximately 10 days in November 2017 for both the upstream and downstream sites.

The key purpose of the water temperature monitoring is to assess whether the 400 L/s residual flow has reduced the mean and peak temperatures, and differences in water temperature, between the natural flow and residual flow reaches. Table 7 compares all data prior to the residual flow of 400 L/s (10 years of data) with all data following the residual flow implementation (15 years of data). Upstream of the weir under natural flows, pre and post residual flow water temperature data are comparable; although it appears that there may be a very subtle warming trend. Because of this slight warming trend it can be difficult to compare the raw temperature data, with that prior the 400 L/s residual flow.

A comparison of temperature differences can prove more useful. The temperature differences between the natural and residual flow reaches have changed markedly, since the 400 L/s has been implemented (Figure 9, Figure 10). Figure 9 presents the average difference in mean monthly temperatures between site T1 (upstream) and site T2 (downstream), separated into pre 400 L/s and post 400 L/s. It is clear from this data that the increased residual flow has led to a reduced average monthly temperature difference, with this effect being particularly noticeable during the months most critical for temperature (January to March). Figure 9 also shows that the temperature difference is greatest from November to January, which is most likely related to the upstream reach only beginning to warm in the latter half of the summer. Included in Figure 9 is data for the reported period. This shows that the average daily difference was highest in November, coincident with the headwaters receiving about half the normal rainfall for this time<sup>1</sup>. The remaining months had average daily differences similar to or slightly less than that previously recorded since the residual flow was increased to 400 L/s. Of note, December and January, which recorded above average temperatures due to an extremely dry period, did not see above average temperature differences. This suggests that the river at the upstream site had already warmed up so much that it couldn't get much warmer as it flowed downstream. It only gained an average 1 degree, compared to the more typical 1.2 degrees during these months.

Taranaki Regional Council Monthly Rainfall and River Report for November 2017. Doc#1975295.

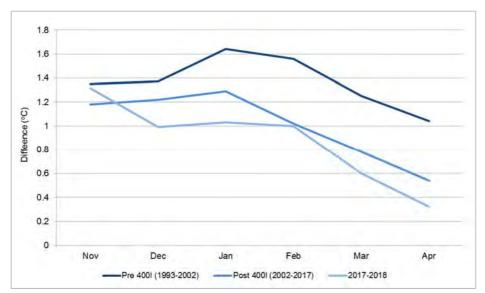


Figure 9 The average difference in mean monthly water temperatures between upstream and downstream, pre and post 400 L/s residual flow implementation, and during the reported period. Note that for the both sites, data is missing for approximately 10 days in November 2017.

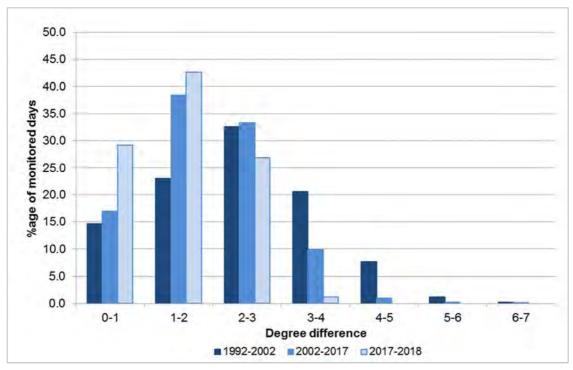


Figure 10 The distribution of maximum daily temperature differences (downstream minus upstream, November to April), displayed as a percentage of total days monitored. Data has been split into pre-400 L/s residual flow (1992-2002) and post 400 L/s residual flow (2002-2017), and current year.

Prior to the 400 L/s, the most frequent maximum temperature difference was between 2-3 degrees, with almost 30% of the days experiencing a maximum difference of more than three degrees. In the fifteen years following the increased residual flow, the most frequent maximum daily temperature difference has reduced to 1-2°C, with the number of days experiencing a maximum daily difference of more than 3°C dropping to 11.2%, less than half that recorded prior to the 400 L/s. When data from the reported period is compared with this historical summary (Figure 10), it can be seen that temperature differences reduced further. The

proportion of time that maximum daily temperature differences were between 0-1°C increased from 17.0% in the 2002-2017 period to 29.2% over the reported period. In addition, the proportion of time that the maximum daily temperature difference exceeded 3°C dropped to 1.2%.

Instantaneous differences in river water temperatures between the two temperature monitoring sites are illustrated together with the flow record for the Manganui River at Everett Park in Figure 11, for a series of high flow events that occurred in late 2016. As in previous years, this figure illustrates that the greatest differences in water temperature occur between the two sites during recession flows. During large freshes, the differences in water temperature between the two sites are close to zero. Smaller freshes have less of an influence, as the scheme is able to absorb these flows, resulting in little change to the flow downstream of the weir.

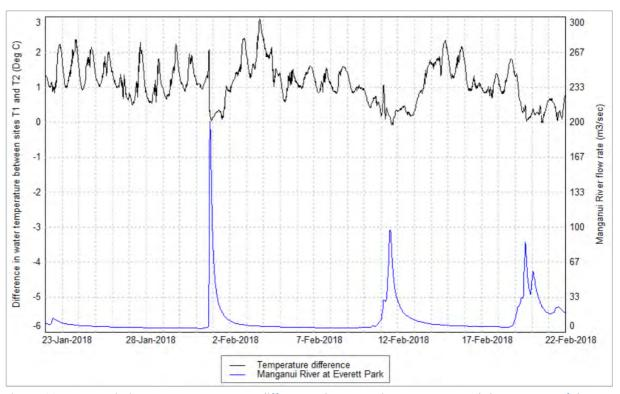


Figure 11 Manganui River water temperature differences between sites upstream and downstream of the Motukawa HEP weir compared with the flow in the Manganui River at Everett Park from 23 January to 23 February 2018.

Schedule 3 of the RMA sets standards for water temperatures, for a range of waterways with specific values. It is acknowledged that the residual flow downstream of the weir is designed to primarily provide passage for trout, with some native fish habitat also provided. However, it follows that in order to provide passage; some aspects of habitat also need to be provided, such as a hospitable water temperature. Clauses 1 and 2 of schedule 3, which respectively relate to water being managed for ecosystem and fishery purposes, state that the natural temperature should not be changed by more than 3°C, while clause 2 also states that the natural temperature of the water should not exceed 25°C. It is clear from the results given above, that the increased residual flow has significantly improved water temperatures, with regard to the number of days that have a maximum temperature difference greater than 3°C. However, there is still a notable increase in the number of days where water temperatures downstream of the weir exceed 25°C (Table 7). It should be noted that it is rare to record little to no temperature increase in a downstream direction, as there will usually be warming attributable to the natural increase in water temperature with a reduction in altitude.

### 2.1.5.2 Biological monitoring

When the consents for the Motukawa HEP scheme were renewed in 2001, part of the basis for determining the residual flow was to ensure the management objective of maintaining reasonable water quality with the residual flow reach was achieved. The biological monitoring for this scheme is conducted to help assess whether this is being attained.

Biological monitoring was conducted in relation to the Motukawa HEP scheme on one occasion during the monitoring period under review, to determine if the residual flow below the weir had had any adverse effects on the water quality and macroinvertebrate habitat. The Council's standard 'kick-sampling' technique was used at four established sites (Figure 4) to collect streambed macroinvertebrates from the Manganui River. Samples were processed to provide number of taxa (richness), MCI and SQMCI<sub>s</sub> scores for each site.

The MCI is a measure of the overall sensitivity of the macroinvertebrate community to the effects of organic pollution in stony streams. It is based on the presence/absence of taxa with varying degrees of sensitivity to environmental conditions. The SQMCI<sub>S</sub> takes into account taxa abundance as well as sensitivity to pollution, and may reveal more subtle changes in communities. It may be the more appropriate index if non-organic impacts are occurring. Significant differences in either the MCI or the SQMCI<sub>S</sub> between sites indicate the degree of adverse effects (if any) of the activity being monitored.

A survey was conducted on 6 March 2018. Flows had been variable in the two months prior, with a small fresh occurring six days prior to this survey. The river had naturally overtopped the weir on a number of occasions in the two-month period preceding this survey.

The survey recorded taxonomic richness (number of taxa) similar to the median numbers of taxa previously recorded at these sites. MCI values showed a general decrease in a downstream direction, with the highest MCI score recorded at site 2. The lowest MCI score was recorded at site 5, and was significantly lower than that at site 2. Previous surveys generally found MCI values to steadily decrease in a downstream direction, and this was attributed to changes in habitat downstream (including increased water temperatures and algal growth), associated with the reduction in flow downstream of the weir. The fact that the current survey recorded some deterioration, though not statistically significant, is a positive indication that the impacts of the diversion were not as severe as expected during this summer low flow period. This may reflect the effects of the relatively frequent flushing flows that occurred over the two months prior. The current survey recorded warm temperatures (around 19°C), and patchy or slippery growths of periphyton mats and filaments at all downstream sites. The upstream sites also supported patchy growths, but they were not as extensive. Under a residual flow regime, such prolific growths may not be flushed away by floods on a regular basis, as might happen under a more natural flow regime and they can become particularly prolific under lengthy periods of stable low flow conditions. Such proliferations were not as apparent during the current survey, reflecting the frequent flushing flows that occurred during the start of 2018.

There were no significant changes in invertebrate abundance noted between sites 5 and 6, although there were a number noted between site 2 and all sites downstream of the weir, and also between sites 4 and 5. These changes are primarily related to differences in habitat, and not considered reflective of a change in water quality at this site. Previous surveys have noted some significant changes in abundance related to the slight increase in algal biomass observed downstream of the weir. Overall, the current survey indicated that the habitat limitation that appeared to be present in some previous surveys (especially at site 5) was no longer present. This conclusion is also supported by the moderate taxa richnesses recorded downstream of the weir.

In general, all sites were dominated by similar taxa, despite the summer low flow conditions. Only subtle changes in abundance were noted, reflecting a change in periphyton biomass and site specific habitat conditions, although there was little impact on the SQMCI<sub>S</sub> scores, with a trend of increasing SQMCI<sub>S</sub> in a downstream direction, and all downstream sites recording an SQMCI<sub>S</sub> score higher than that recorded

upstream of the weir. This is in contrast to most previous surveys, which tended to record the SQMCI<sub>S</sub> scores reducing gradually in a downstream direction. All sites contained moderate proportions of 'sensitive' taxa, and the communities downstream of the abstraction weir were more generally dominated by these 'sensitive' taxa, which was in contrast to most previous survey results, which usually found 'tolerant' taxa to be generally dominant. Overall, the SQMCI<sub>S</sub> scores at these downstream sites were similar to or above historical median scores recorded for these sites.

The presence of a number of 'highly sensitive' taxa at all sites indicated generally good preceding physicochemical water quality, although individual abundances within these taxa tended to vary across sites. *Deleatidium* mayflies, considered 'highly sensitive', were well represented at all sites. MCI scores indicated that the stream communities were of good or fair 'health', while the SQMCI<sub>S</sub> scores were representative of fair or good water quality also (Stark & Maxted, 2007). All MCI scores were similar to respective medians, while SQMCI<sub>S</sub> scores were similar to or significantly higher than their respective medians. This is an encouraging result, as the higher temperatures usually experienced in the residual flow reach, would be expected to reduce these scores.

Since the new residual flow has been operating, some improvement in communities have been observed particularly at site 5, 1.7 km downstream of the weir, where MCI values have generally been above the historical median. The habitat at this site prior to the establishment of the new residual flow was generally poor due to smothering by iron oxide deposits, which has been significantly reduced since the new residual flow has been implemented. This result was repeated in the current survey, with the MCI score at site 5 being a non-significant seven units lower than the median, and the SQMCI<sub>S</sub> score a statistically significant 1.1 units higher than the median. The overall improvement in macroinvertebrate communities at this site is likely to have been a direct result of the increased residual flow, although there also appears to be a general overall improvement in the catchment, as demonstrated at site 2, upstream of the affected reach. However, as in previous summer surveys, elevated water temperatures and more dense periphyton cover have affected macroinvertebrate communities of the residual flow reach.

When the results for each site are compared over time, it is clear that the control site (site 2) is more stable in both taxa number and MCI score than recorded at the three downstream sites. This reflects the 'buffering' effect of the higher flow upstream, which protects the community from extremes such as elevated temperatures. The reduced flow downstream of the weir does not provide as great a buffer and therefore there is more variation in the macroinvertebrate communities recorded at sites in the residual flow reach.

In terms of the current survey, it is considered that the communities of the residual flow reach represent what would be considered better than typical of a low flow community. The three downstream sites were in slightly poorer condition than during the previous survey. This is a reflection of the variable, spring-like flows which preceded the previous year's survey causing the macroinvertebrate community to be in better than typical health at that time. The results indicate that the MCI scores at these sites were similar to most previous surveys, while the SQMCI<sub>S</sub> scores varied when compared to their respective medians, with a significantly higher than median result recorded at sites 2 and 5, and a significantly lower than median result at site 6. Overall, the results indicate that the invertebrate community supported by a residual flow of 400 L/s, with regards to presence/absence of taxa, and their respective abundances, is not significantly different to that supported by natural flows. The principal difference between the two flows is that there is a greater amount of invertebrate habitat available under natural flow conditions due to the increased amount of wetted riverbed width.

### 2.1.5.3 Fish monitoring

### 2.1.5.3.1 Residual flow and fish pass

One of the most significant issues in relation to the water abstraction and associated weir on the Manganui River is the provision for fish habitat and fish passage through the residual flow reach and past the weir at Tariki Road. The new fish pass and residual flow of 400 L/s have been designed to provide:

- Passage for trout through the critical reach between the weir and the Mangamawhete Stream (8 km downstream); and
- Some native fish habitat and passage.

Improved fish diversity and abundance are key aspects for determining the success of the fish pass and residual flow with respect to the objectives above, however key native indicator species, including redfin bully and torrentfish, also provide important information on the successful passage through the residual flow reach and past the weir. Previous annual reports detail the results of numerous fish surveys undertaken in relation to the Motukawa HEP, and these are useful reference documents, providing a valuable historical perspective.

Recent surveys have recorded longfin eel, shortjaw kokopu, redfin bully and inanga upstream of the weir. However, torrentfish, which have been recorded at the bottom of the fish pass, have never been recorded upstream of the weir. This indicates that most fish species expected to be present at this altitude and distance inland are able to use the fish pass to continue upstream.

The aim of the 400 L/s residual flow (with regard to trout), is to provide adequate passage for adult trout to move up and spawn in the headwaters. Anecdotal evidence suggests trout populations upstream of the weir have improved (A. Stancliff, Fish and Game pers com), suggesting that passage through the residual flow reach and fish pass is being achieved. However, this has not been proven, and therefore previous reports suggested including monitoring specific to trout, being the capturing, tagging and releasing of adult trout within the residual flow reach and possibly further downstream. This was attempted in the 2015-2016 monitoring period, with two fyke nets set at the head of the fish pass but downstream of the flow control valve, at times when trout were anticipated to be moving upstream to spawn. The methodology and details of the tagged trout are included in the report for the 2015-2016 monitoring period (TRC, 2016).

This tagging work indicates that brown trout can easily move up the fish pass, and the fact that tagged fish were not repeatedly recaptured indicates that these fish are also able to negotiate the flow control valve at the top of the fish pass. However, no anglers have to date made contact with either Fish and Game or the Council to report having captured a tagged trout.

There is still potential for these fish to be captured in the future, and it is hoped that any anglers who capture a tagged fish will return the catch details. This will enable a better understanding of trout movement in the Manganui River catchment, and also has the potential to record the movement of trout down the race, with implications for management at the in-race generator. This tagging may be repeated in the future, in an effort to increase the number of trout tagged.

One fish survey was completed in the Manganui River during the reported period. Six sites were surveyed, two upstream of the weir, three downstream of the weir and the fish pass itself was also surveyed (Figure 12). All sites were sampled using the electric fishing technique on 12 and 13 June 2018. The results are provided in Table 9. Due to equipment trouble, the survey was completed over two days.

40



Figure 12 Sites surveyed for fish in the Manganui River, 12 & 13 June, 2018.

The fish habitat in the Manganui River was relatively consistent between sites, with an uncoloured flow at all sites, which was cloudy upstream of the weir and clear downstream of the weir. The substrate at all mainstem sites was dominated by cobbles and boulders, with smaller amounts of gravels and sand also present. The fish pass on the other hand was dominated by sand, with smaller amounts of gravels, cobbles and boulder. The fish pass also had macrophyte beds on the stream bed, which were absent at the mainstem sites. There was some fish cover observed at the surveyed sites, with undercut banks (sites 1 and 3), overhanging vegetation (site 3) and wood (site 2) noted.

Species diversity upstream of the weir was low, with one species recorded. Although no crans bully or brown trout were recorded upstream of the weir in the current survey, they are likely to still be present. Longfin eel, the only species recorded upstream of the weir in the current survey, is migratory and has been frequently recorded upstream in the past. Redfin bully have been recorded upstream previously, being recorded in the last three surveys. Although not recorded in the current survey, there is no reason to suggest that passage for this species has deteriorated since the last survey. This species was recorded upstream of the weir for the

first time in 2009, and with the exception of the current survey, it appears they have continued to increase in abundance, with six individuals recorded approximately 100 m upstream of the weir site in 2011, and 8 in 2014. This site was not surveyed in the current survey.

In 2010 shortjaw kokopu and inanga were recorded upstream of the weir for the first time. Although these species were not recorded upstream of the weir in the current reporting period, it is likely these species were still present. Electric fishing is unlikely to detect shortjaw kokopu or inanga when they are present in low densities.

Previous survey results indicate that redfin bully, shortjaw kokopu and inanga are able to move through the residual flow reach and through the fish pass. However all surveys, including those undertaken in the reporting period, have failed to record torrentfish upstream of the weir. This historical absence of torrentfish upstream of the weir continues to be of concern, especially as suitable habitat just upstream of the weir was targeted by electric fishing (the best method for detecting torrentfish) in the previous survey.

The presence of redfin bully, shortjaw kokopu, and most significantly inanga, upstream of the weir indicates that the fish pass provides adequate passage for fish who can climb or jump, and it is hypothesised that inanga, who are not strong swimmers, climbers or jumpers, have wriggled though the damp vegetation on the edges of the fish pass weirs. Torrentfish have been recorded in the fish pass, but only below the bottom weir of the pass. This may suggest that the weirs in the fish pass are not negotiable for torrentfish.

Downstream of the Tariki Weir, four sites were surveyed. Redfin bullies are rarely recorded in abundance within the residual flow reach and in the current survey, were recorded at two of the four sites, including in the fish pass. Redfin bullies were recorded in the Tariki weir fish pass for the first time in 2005. The increased presence of redfin bullies in the Manganui River following the implementation of the 400 L/s residual flow, suggests that the residual flow is allowing the passage of redfin bullies up to the weir and providing some habitat within the residual flow reach. This is supported by the increased incidence of redfin bully upstream of the weir.

Inanga were recorded in the residual flow reach for the first time in 2009. In the current survey, one inanga was recorded in the fish pass. Other notable results was a torrentfish, and a large shortjaw kokopu (Photo 5). The most significant result of the current survey is the presence of juvenile lamprey within the fish pass. This is the first time this species has been recorded in the fish pass, and is also the first time this species has been recorded in the Manganui River. In total, the fish pass contained seven species of fish (Table 9), which is one of the highest species richness' recorded at this site. This provides promising evidence that flows in general are adequate to attract these fish up to the weir.

Overall, when all fish surveys undertaken in the fish pass are considered, there is generally a high abundance of fish in the fish pass, with inanga, bullies, eels and trout, extending right up to the top pool of the pass. This greater abundance of native fish in the fish pass is likely related to the fish pass providing different habitat which is more stable when compared to the main stem of the Manganui River, and the fish pass providing a narrow stream channel which better enables the capturing of fish using electric fishing (in comparison to the Manganui River channel).

The previously recorded presence of inanga, redfin bully and shortjaw kokopu upstream of the weir suggests that the flow control valve at the head of the fish pass does not constitute a barrier to fish passage. It is likely that this is related to the installation of blocks on the bed of the valve, which provide some flow variation and rest areas for fish, which will further assist fish passage through this valve.

Although no brown trout were recorded in the currently reported period, they have been regularly observed in this reach in previous surveys and while undertaking other monitoring, suggesting that trout are possibly resident in the residual flow reach throughout the year. Electric fishing is not considered to be an accurate way of monitoring the presence/absence of mature trout. This is illustrated by the fact that many of the trout caught in previous surveys were small in size (maximum 20 cm).

Table 9 Results of fishing surveys performed in the Manganui River during the 2017-2018 monitoring period

Site No:	1	I	2		3		4		5		6		
Site Code:	MGN0	00225	MGN000280  Just downstream of Croyden Rd		MGN000305 Fish pass		MGN000320 300m downstream of weir		MGN000360  1.7km downstream of the weir		MGN00	00375	Proviously
Location:	Enc Manga										2.3km downstream of the weir		Previously recorded upstream of
Area Surveyed (m²):	6	0	60	0	14	0	100	0	10	0	10	0	weir(✓) or downstream of
Species	Number	Length Range (mm)	Number	Length Range (mm)	Number	Length Range (mm)	Number	Length Range (mm)	Number	Length Range (mm)	Number	Length Range (mm)	weir (✔)
Longfin eel	2	200-300	4	110-180	1	90			6	100-180	1	180	✓ ✓
Shortfin eel					36	80-400	1	100	3	90-110			✓ ✓
Torrentfish							1	90					✓
Shortjaw kokopu					1	200							✓ ✓
Inanga					1	70							✓ ✓
Redfin bully					6	40-70			2	50-60			✓ ✓
Lamprey - ammocoete					3	80-100							
- macrophthalmia					11	90-110							
Crans bully					17	30-80	4	30-40	2	40-40			✓ ✓
Brown trout													✓ ✓
Freshwater crayfish					11	-			1	-	1	-	✓ ✓
Unidentified eel					2	100-100					1	150	
Unidentified galaxiid													
Unidentified bully													
No. of species   no fish/m <sup>2</sup> :	1   0.0	0333	1   0.0	0667	7   0.5	5571	3   0.0	300	4   0.1	300	1   0.0	)200	

43



Photo 5 Shortjaw kokopu, inanga and lamprey ammocoete recorded in the fish pass, 2018



Photo 6 Macrophthalmia recorded in the fish pass during the 2018 survey

# 2.1.5.3.2 Mangaotea Stream

Fish monitoring was in the Mangaotea Stream was discontinued following the 2016-2017 monitoring period. This stream has been surveyed on a number of occasions. However, the stream is difficult to survey, due to the streambed comprising mainly soft sediment, and there being a large amount of cover. In addition, the maturation of the riparian planting is making access more difficult with each survey. It was for these reasons that the surveys were discontinued.

Overall, this previous survey did not indicate any issue with fish passage at the intake, or with reduced flows downstream of the intake. The majority of fish recorded prefer slower flowing, deep water habitat. This habitat is less likely to be affected by the abstraction of water from the Mangaotea Stream.

#### 2.1.5.3.3 Adult eel and elver transfers

Special conditions in consents 3372 (condition 3) and 3373 (condition 8) require Trustpower to provide for the passage of elvers (both consents) and adult eels (consent 3373). An elver pass using a trap and transfer system similar to that implemented successfully at the Patea Dam was installed at the power station (consent 3372) late in the 2001-2002 summer. Following modifications, this trap has operated successfully since the 2002-2003 elver migration period, with elvers transferred to either the Manganui River upstream of the weir or into Lake Ratapiko.



Photo 7 Elver trap at the base of the tail race at the power station, prior to upgrade

Photo 7 shows the elver trap prior to the upgrade that occurred in the 2016-2017 period. Elvers enter a pipe carrying the attractant flow, which leads to the trap. These elvers are then transferred to an area above the Manganui River head works.

Trustpower provided records in terms of weight of elvers and dates of transferral. These are presented for the 2017-2018 elver migration season (December to February) in Figure 13 and along with previous years' data in Table 10. Normally, elvers begin to appear at the tail race at the start of December and this was the case during the reported period (Figure 13).

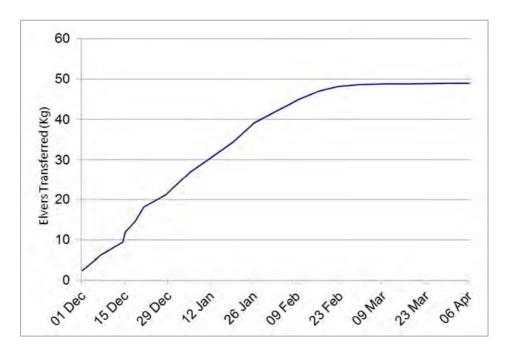


Figure 13 Cumulative weight of elvers transferred from the Motukawa Power Station during the 2017-2018 period

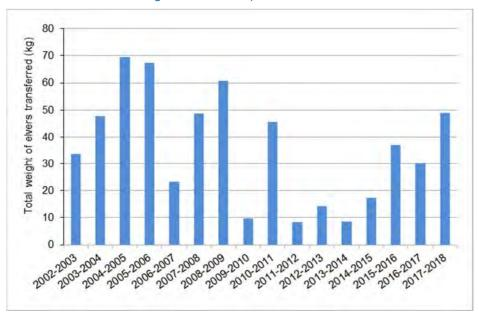


Figure 14 Elver transfer data for the monitoring years to date

The elver run in the 2017-2018 period started slightly earlier than normal, with the first transfer occurring on 1 December 2017. There were two peaks in the run during this period, with 5.7 kg transferred on 12 January 2018, and 4.7 kg transferred on 26 January 2018 (Figure 13). The last transfer was undertaken on 6 April 2018 (Figure 13), by which time the elver run has typically finished, and the total weight of elvers transferred during this period totalled 48.99 kg (Figure 14).

This follows on from the promising results recorded in the two previous monitoring periods, and is the highest number of elver transferred from this trap since the 2008-2009 season. It appears that the number of elvers arriving at the trap is highly variable, but the results from the last four years are suggestive of an increasing trend.

With regard to the numbers of elvers transferred, it can be difficult to accurately calculate the total number, from the recorded weight, as the average weight of the individual elvers appears to vary between years.

Subsamples of elvers from the Motukawa elver trap have been weighed and counted during two separate years, with one count finding 1,350 elvers per kg, and the other finding 950 elvers per kg. Table 10 shows how many elvers were transferred during the reported period, using both weights, compared with previous years.

The elver trap was visited by Council staff on one occasion during the reported period. This inspection, completed on 18 December 2017, found the elver trap to be in operation, with a transfer being undertaken at the time by Trustpower staff.

Table 10 Elver transfer data collected since the 2002-2003 monitoring period

Monitoring year	Total weight of elvers transferred (kg)	Estimated number of elvers transferred (1 kg = 1,350 elvers (2003 count))	Estimated number of elvers transferred (1 kg = 950 elvers (2006 count))
2002-2003	33.7	45,495	-
2003-2004	47.7	64,395	-
2004-2005	69.5	93,825	-
2005-2006	67.5	91,125	64,125
2006-2007	23.18	31,293	22,021
2007-2008	48.55	65,542	46,122
2008-2009	60.65	81,878	57,618
2009-2010	9.71	13,109	9,225
2010-2011	45.57	61,520	43,291
2011-2012	8.35	11,273	7,932
2012-2013	14.15	19,103	13,442
2013-2014	8.61	11,624	8,179
2014-2015	17.23	23,261	16,368
2015-2016	37.01	49,957	35,154
2016-2017	30.21	40,784	28,699
2017-2018	48.99	66,141	46,543

During the 2005-2006 monitoring period, a number of sub samples of elvers were collected and identified, to assess what proportion of the elvers were longfin, and what proportion were shortfin eels. The results are summarised in Table 11.

A relatively consistent ratio of longfin eels to shortfin eels was found on each occasion with the majority being shortfin eels.

Table 11 Proportion of elvers as longfin and shortfin eels for elvers trapped at Motukawa Power Station

Date	Number of longfin eels	Proportion of longfin eels	Number of shortfin eels	Proportion of shortfin eels
27-Jan-06	11	24%	35	76%
8-Feb-06	19	26%	55	74%
17-Feb-06	24	22%	85	78%

As per special condition 8 of consent 3373 an elver pass also needs to be installed at the spillway and dam on the Mako Stream (which forms Lake Ratapiko), within 6 months of the granting of this consent. The site operator at the time requested that this be delayed until March 2003, to allow works on the spillway to be completed during suitable weather in the summer of 2002-2003. This work was subsequently delayed, but was completed during the 2003-2004 monitoring period. Night spotting of the Mako Stream spillway has been conducted at times, although the most recent such visit was conducted in January 2006 and no elvers were observed accumulating at the dam, although there was no water flowing down the pass at the time of the monitoring. It is considered worthwhile to either try and trap at the head of this pass, or to conduct some monitoring later in the elver migration season (possibly late February or March) as this site is some distance inland from the coast (88.5 km).

Adult eels migrate down rivers to the sea in autumn and have been known to congregate at the Ratapiko Dam which dams the Mako Stream and at the penstocks leading to the power station. The facilitation of passage for adult eels over the Mako dam is required under special condition 8 of consent 3373. During the period under review, Trustpower staff attempted to transfer adult eels from the lake. The results show that 7 longfin eel and 2 shortfin eel were transferred, slightly lower numbers than in the previous period.

Trustpower now has a net in place each year at the start of the migrating season (autumn) and removed at the end of it. While the net is in place it is checked and emptied regularly and the eels transferred downstream. However, the configuration at the lake outlet makes this a difficult undertaking, and it is possible that a review of this process may see an improved methodology developed.

Consent 5086 also has a special condition (1) relating to the penstock intake screens, maintaining the screens with spaces of no larger than 30 mm. Screens of this size were installed at the power station, complying with this condition. However, a monitoring inspection undertaken during the 2008-2010 reporting period did observe an eel that appeared to have passed through the turbines, so it is recommended that the required screen spaces be reconsidered at some stage.

Special conditions in consents 5080 (3) and 5086 (2) require the consent holder to install, maintain and operate a light barrier, within six months of the granting of these consents, for the purpose of diverting fish from the intake gate at the abstraction point from the Manganui River and the intake gate from the power station. During the 2001-2002 monitoring year, Trustpower purchased light sticks to comply with these consent conditions and requested that installation of the light sticks be delayed pending trials by Mr Jacques Boubee of NIWA. The Council agreed that this would be appropriate and acknowledged that installation would not be conducted within the six months specified in consent conditions. Research to date has found these lights to be ineffective, however eels appeared to have a strong avoidance to 12 volt electrical fields. This option has been investigated, and electrical field devices had been installed at the intake gates at the Tariki weir and at the penstocks in the forebay. These were removed for further testing, but have since been reinstalled and are operational.

# 2.2 Riparian planting

As per special condition 8 of consent 3369, the consent holder donates annually to the Taranaki Tree Trust (\$6,000) to mitigate the effects of the abstraction from the Manganui River. Funding on the Manganui catchment was initially targeted at Lake Ratapiko and the Rumkeg Creek. It was then expanded to include plantings on the wider Manganui catchment.

At the time of compiling this report, 10 landholders in the Manganui catchment had applied for the subsidy in the 2017-2018 period, which covers 50% of the cost of plants planted within the catchment for riparian protection. To date, nine of these landowners have received the subsidy.

# 2.3 Stakeholders' meeting

As a requirement under a special condition in all the Motukawa HEP scheme consents, an annual meeting of interested stakeholders is held to discuss any matters relating to the exercise of these consents, but particularly monitoring programme design, implementation and interpretation, in order to facilitate ongoing consultation.

Previously, stakeholders meetings have only been held when warranted i.e. when particular issues warranted a round table discussion. Due to insufficient interest, no meeting was held in the 2017-2018 period. It is noted that the resource consents for this scheme are due to expire in 2022. The stakeholder meeting may be a good mechanism for Trustpower to engage with adjacent landowners and other interested parties in initiating the resource consent renewal process.

# 2.4 Investigations, interventions, and incidents

The monitoring programme for the year was based on what was considered to be an appropriate level of monitoring, review of data, and liaison with Trustpower. During the year matters may arise which require additional activity by the Council, for example provision of advice and information, or investigation of potential or actual causes of non-compliance or failure to maintain good practices. A pro-active approach that in the first instance avoids issues occurring is favoured.

The Council operates and maintains a register of all complaints or reported and discovered excursions from acceptable limits and practices, including non-compliance with consents, which may damage the environment. The incident register includes events where Trustpower has itself notified the Council. The register contains details of any investigation and corrective action taken.

Complaints may be alleged to be associated with a particular site. If there is potentially an issue of legal liability, the Council must be able to prove by investigation that the identified company is indeed the source of the incident (or that the allegation cannot be proven).

In the 2017-2018 period, the Council was not required to undertake significant additional investigations and interventions, or record incidents, in association with Trustpower's conditions in resource consents or provisions in Regional Plans. Although there were a number of instances where consent conditions were not strictly adhered to, they were determined to be of a very minor nature and did not warrant further action. See section 2.1.3 for more detail.

### 3 Discussion

# 3.1 Discussion of site performance

Several consents contain special conditions requiring Trustpower to monitor and forward abstraction, discharge and water level data to the Council at three monthly intervals. This data was forwarded as required during the monitoring year under review and checked for continuity of the data record, and compliance with their respective limits. During the monitoring period under review, the scheme experienced a communication failure within the data recording network, and as a result there was a loss of data over a number of sites. Trustpower maintained contact with the Council in the time it took to resolve this issue, and a backup system provided enough data to enable them to continue operating the scheme within consent conditions. This was confirmed through site inspections, completed by both Trustpower and the Council. This was not dealt with as a non-compliance, as it related to a mechanical failure associated with severe weather (lightning strike).

There was good compliance with set flows and water levels, with no incidents occurring that warranted enforcement action. It should be noted that only those incidents of one hour or longer are discussed, provided the limit was breached by at least 5%, to allow for marginal errors associated with recording equipment. In the 2017-2018 period there was only one occasion where such limits were breached. This was related to a severe weather event, when significant rainfall occurred in the Mangaotea area, causing an increase in flow in the race. This incident was of short duration (1.5 hours).

Compliance with flows and water level requirements was also confirmed through inspections, including hydrological gaugings where appropriate. These inspections also confirmed compliance with other requirements such as the operation of an elver trap at the station and elver pass at the Mako Dam spillway.

During periods of stable flow, the station is required to either release flushing flows (Manganui River), or cease abstracting during the next naturally occurring flushing flow (Mangaotea Stream). During the reported period, Trustpower experienced a mechanical failure in the programmed logic controller, which resulted in a delay in providing flushing flows for the Manganui River. There were also three occasions when flushing flows were required for the Mangaotea Stream. Only one of these was provided, while it was provided late for the remaining two occasions. This is an area that Trustpower has struggled to meet full compliance, and should be a focus for Trustpower in the forthcoming monitoring period. It is unlikely that the lack of flushing follows in this instance was detrimental to the stream, considering the size of the natural flood at the times. In analysing this data, it also became apparent that there may be an issue with the accuracy of the Mangaotea abstraction data, although this is yet to be confirmed through gaugings, and there is currently no abstraction occurring from here.

Special condition 4 of consent 3371-2, which relates to the diversion of water into the race, requires that the consent holder undertakes a five yearly monitoring survey of the race. The objective of the survey is to identify any maintenance items required to maintain a race capacity of 8,000 L/s, for the purpose of avoiding flooding adjacent farmland. The condition also requires that any required maintenance occurs within 12 months of the completion of the survey. A review is currently being undertaken to establish whether the current survey methodology is sufficiently comprehensive. Survey requirements will be confirmed with Trustpower during the forthcoming monitoring period.

Consent 5082 allows the discharge of water into the Mangaotea Stream in emergency conditions. Special condition 4 of this consent requires Trustpower to put aside \$600 per year for flood management, and to make this available to landowners downstream of the race in the Mangaotea Stream catchment. This money continues to be made available each year (but is not accumulated from year to year).

A draft contingency plan had been received in 2002 to cover conditions in consents 5084 and 5088. This was to be reviewed by the operator of the scheme once work on the spillway and Ratapiko Road culvert has

been completed in the 2002-2003 monitoring year. An Emergency Management Plan and Emergency Action Plan contact list has been provided to Council, up to date to December 2013.

Management of most aspects of the Motukawa HEP scheme over the period being reported has generally been excellent with the significant improvements undertaken in previous years contributing to this. It is clear that Trustpower takes compliance with consent conditions seriously, and this is reflected in their self notification of any breaches they become aware of, and their swift response in each case. No incidents were recorded in relation to this scheme in the 2017-2018. Throughout the reported period, Trustpower and Council have continued to work closely with one another.

### 3.2 Environmental effects of exercise of consents

Continuous water temperature monitoring is performed in the Manganui River upstream and downstream of the Tariki Road weir from November to May in each monitoring year. Monitoring indicated that temperatures were warmer throughout this period than typically seen, with a number of significant extremes recorded. This primarily related to the long dry spring that Taranaki experienced during the year under review, with the upstream site recording a new maximum water temperature (25.9°C). This upstream site continued to indicate that the catchment is warming. Average monthly water temperatures were warmer than the long term average. Furthermore, the number of days that experienced a maximum temperature in excess of 25°C was well above average, with the upstream and downstream sites experiencing a water temperature in excess of 25°C on two and 17 days respectively. The upstream site experienced the greatest degree of warming, with almost twice as many days experiencing maximum temperatures over 20°C (39.8% of days) compared with the average (20.4% of days). Downstream this figure only increased by 3%, to 40.7%. Temperatures over 25°C can significantly adversely affect trout and other freshwater fish communities as well as being outside the tolerance range of some sensitive macroinvertebrate taxa. Furthermore, temperatures over 20°C, for extended periods, can put stress on fish. No fish kills were reported in the residual flow reach of the Manganui River. One dead trout was observed during an inspection, although the actual cause of death is unknown. During the same inspection, other species of fish observed appeared healthy.

A comparison of the water temperatures prior to the new residual flow of 400 L/s against those after it was implemented indicate that water temperature differences had generally decreased between the two water temperature monitoring sites some 2.3 km apart. The proportion of days that had a maximum temperature difference of 1-2°C since the 400 L/s was almost double that recorded prior, with the difference coming from a reduction in the proportion of days that experienced a maximum temperature difference of more than 3°C. The temperature differences recorded in the 2017-2018 period were less than the average, with the exception of November 2018, when the downstream reach warmed similar to that recorded prior to the increased residual flow. This is related to November receiving below average rainfall, indicating finer weather and more heating. This result was not repeated in the subsequent months, as the upstream site had warmed much more than normal, resulting in less potential for warming in the residual flow reach.

Because of an extended period of natural to near natural flows in the residual flow reach in early 2010, it was possible to assess what impact the main abstraction has on the water temperatures in this reach. This showed that even though the Manganui River was running slightly warmer at that time than was typical, the temperatures in the residual flow reach were reduced by this natural flow. It was also clear that temperatures which can negatively affect stream biota (>20°C) are less likely to occur under the more natural flow, and that their increased occurrence in the residual flow reach is directly related to the reduced flow.

The macroinvertebrate survey conducted in the reported period indicated that the residual flow from the Motukawa HEP scheme was maintaining reasonable water quality and some habitat for macroinvertebrate communities downstream of the diversion weir.

Previous surveys have found a general trend of decreasing MCI scores in a downstream direction which was more likely related to the natural changes in habitat downstream, than due to the reduced flow downstream of the weir. The current survey recorded only subtle (and not statistically significant) deterioration, and this is a positive indication that the impacts of the diversion were not as severe as expected during this summer low flow period.

Since the new residual flow has been operating, some improvement in communities have been observed particularly at site 5, 1.7 km downstream of the weir, where MCI values have been above the historical median, since the new residual flow was implemented. Although this result was not repeated in the current survey, the SQMCI<sub>S</sub> score was significantly higher than the respective median.

Overall, the results indicate that the invertebrate community supported by a residual flow of 400 L/s, with regards to presence/absence of taxa, and their respective abundances, is not significantly different to that supported by natural flows. The principal difference between the two flows is that there is a greater amount of invertebrate habitat available under natural flow conditions due to the increased amount of wetted riverbed width.

The macroinvertebrate monitoring continues to show that water quality in the residual flow reach is maintained, indicating that the objective of maintaining water quality (which was used to determine an appropriate residual flow of 400 L/s), is being achieved, and has improved physical macroinvertebrate habitat and physicochemical water quality conditions when compared to previous residual flows of less than 100 L/s.

Improved fish diversity and abundance are key aspects for determining the success of the fish pass and residual flow with respect to fish passage in the residual flow reach as well as providing some native fish habitat. Key native indicator species, including the redfin bully and torrentfish, also provide important information on the successful passage through the residual flow reach and past the weir.

Electric fishing surveys in the Manganui catchment prior to the installation of the new fish pass in 2002, and increased residual flow, indicated that redfin bullies and torrentfish did not swim to the base of the Motukawa diversion weir, at an altitude of 210 m (TRC, 1999a and 2000). The minimal residual flow downstream of the weir was insufficient to attract these fish up the river as far as the weir. Redfin bullies swim well above an altitude of 200 m in the Ngatoro-iti, Ngatoro-nui, Waitepuke and Mangamawhete streams, all tributaries of the Manganui River (which enter the Manganui River downstream of the Tariki weir).

Numerous fish surveys have been conducted in relation to the Motukawa scheme. More recent surveys have recorded improving populations of redfin bully and shortjaw kokopu upstream of the weir, and also recorded inanga upstream of the weir. This shows that fish are beginning to move through the residual flow reach and fish pass. Torrentfish however have only been recorded in the fish pass and sporadically in the residual flow reach, not upstream of the weir. This is likely to be related to the residual flow being insufficient to attract significant numbers of torrentfish, and those that do make it to the fish pass may not be able to negotiate the weirs in the fish pass.

Monitoring undertaken in the reported period again recorded inanga and shortjaw kokopu in the fish pass, and torrentfish 300 m downstream of the weir. The most significant result of this survey was the presence of juvenile lamprey in the fish pass, the first time this species has been recorded at this site. Considering the abundance of lamprey at this site, it is possible spawning occurred in the fish pass.

In the 2015-2016 monitoring period, brown trout were caught in the fish pass and tagged, in an effort to confirm the anecdotal observations that they can negotiate the fish pass. Although only five trout were captured and tagged, the interim results indicate that this species can negotiate the pass, including the flow control valve. No anglers have yet reported catching these fish.

Overall, results indicate that with respect to the management objectives for which the residual flow was developed:

- · reasonable water quality is being maintained;
- passage for trout is probably being achieved through the residual flow reach and past the weir;
- passage for some (but not all) native fish is being achieved in the residual flow reach and it would appear through the fish pass; and
- habitat of native fish has improved but fish diversity is similar to that recorded prior to the 400 L/s residual flow and may suggest that the objective of 'some native fish habitat' is not being achieved for torrentfish, although redfin bullies and inanga have been recorded in the residual flow reach.

# 3.3 Evaluation of performance

A tabular summary of Trustpower's compliance record for the year under review is set out in Table 12 to Table 31. Three consents are not included in this tabular summary (6382-1, 6383-1 & 6384-1), as these were for temporary activities associated with the installation of an intake structure, and these activities are no longer being undertaken.

Table 12 Summary of performance for Consent 3369-2

Pu	rpose: To take and use up to 5,200 L	/s of water from the Manganui River	
	Condition requirement	Means of monitoring during period under review	Compliance achieved?
1.	Maintenance of residual flow of 400 L/s	Inspections fish pass, including water levels in pass; gaugings. Where non-compliance was found, Company rectified it immediately	Yes
2.	Residual flow passes through fish pass within 12 months of the granting of this consent	Inspection; Implemented in 2002	Yes
3.	Install and operate measuring device for monitoring abstraction rate and forward to Council	Receipt and review of Company data every three months	Yes
4.	Cease abstraction if flow in Waitara is ≤ 5000 L/s	Council to notify if Waitara flow is less than threshold	Not required
5.	Pulse flows released if weir has not overtopped for 30 days	One such period of low flows occurred	Yes
6.	(a) Install race water level control system to manage inflow from Manganui River (b) Avoid flooding of farmland (c) Emergency power source	Receipt and review of Company data every three months	Yes
7.	Maintain 150 L/s in race during maintenance	Notification by Company	Yes
8.	Donation to Taranaki Tree Trust	Confirmation with Council finance dept that donation received	Yes
9.	Meeting with stakeholders annually	One meeting conducted, with agreement of Council	Yes

Purpose: To take and use up to 5,200 L/s of water from the Manganui River					
Condition requirement	Means of monitoring during period under review	Compliance achieved?			
10. Optional change/cancellation of conditions by consent holder	Not exercised	N/A			
12. Optional review provision re environmental effects	No review undertaken	N/A			
Overall assessment of environmental per consent	High				
Overall assessment of administrative per	formance in respect of this consent	High			

N/A = not applicable

Table 13 Summary of performance for Consent 3371-2

	Purpose: To divert and use up to 8,000 L/s of stormwater runoff and tributaries draining in to race and Lake Ratapiko						
	Condition requirement	Means of monitoring during period under review	Compliance achieved?				
1.	<ul><li>(a) Install race water level control system</li><li>(b) Emergency power source</li></ul>	Installed in 1998	Yes				
2.	Management of maximum race water levels at 4 sites to avoid flooding of farmland	Receipt and review of Company data every three months	Yes-one exceedance related to severe weather				
3.	Install and survey stage boards for visual check on race levels	Installed in 1995; Inspections of race	Yes				
4.	Five yearly survey of race to identify maintenance requirements	Next report due prior to 2017	Yes				
5.	Install and operate measuring device to measure water levels and forward to Council	Receipt and review of Company data every three months	Yes				
6.	Meeting with stakeholders annually	No meeting conducted, with agreement of Council	Yes				
7.	Bond required if flooding occurs between May 1999 and April 2000		N/A				
8.	Review of conditions if there is flooding of adjacent farmland	Not exercised	N/A				
9.	Optional change/cancellation of conditions by consent holder	Not exercised	N/A				

Purpose: To divert and use up to 8,000 L/s of stormwater runoff and tributaries draining in to race and Lake Ratapiko					
Condition requirement	Means of monitoring during period under review	Compliance achieved?			
Optional review provision re environmental effects	No review undertaken	N/A			
Overall assessment of environmental perfo	High				
Overall assessment of administrative perfo	rmance in respect of this consent	Hiah			

Table 14 Summary of performance for Consent 3372-2

Pu	rpose: To discharge up to 7,787 L/s of w	vater from the Motukawa HEP into the Makara Strea	ım		
	Condition requirement	Means of monitoring during period under review	Compliance achieved?		
1.	Cease abstraction if flow in Waitara is ≤ 5000 L/s	Council to notify if Waitara flow is less than threshold	Not required		
2.	Install and operate measuring device to measure discharge of water to Makara St and forward to Council	Receipt and review of Company data every three months	Yes		
3.	Install, maintain & monitor elver passage facility within 6 months of granting of consent	Installed in 2001-2002 monitoring year; Inspections; receipt and review of Company data	Yes		
5.	Meeting with stakeholders annually	No meeting conducted, with agreement of Council	Yes		
6.	Optional change/cancellation of conditions by consent holder	Not exercised	N/A		
7.	Optional review provision re environmental effects	No review undertaken	N/A		
Ov	High				
Ov	Overall assessment of administrative performance in respect of this consent  High				

Table 15 Summary of performance for Consent 3373-2

Purpose: To dam the Mako Stream to form Lake Ratapiko					
Condition requirement	Means of monitoring during period under review	Compliance achieved?			
Within 6 months of granting consent, provide a SEED review	Received in 2002	Yes			
2. Maintain & operate a safe dam		Yes			

	achieved?	
Upgrade in 2003-2004 with spring tip flashboard	Yes	
Receipt and review of Company data every three months	Yes	
Receipt and review of Company data every three months	Yes	
Receipt and review of Company data every three months	Yes	
Inspections Installed in 2003-2004; Delays approved by Council	Yes	
Receipt and review of Company data every three months	Yes	
No meeting conducted, with agreement of Council	Yes	
Not exercised	N/A	
No review undertaken	N/A	
Overall assessment of environmental performance and compliance in respect of this consent		
	Receipt and review of Company data every three months  Receipt and review of Company data every three months  Receipt and review of Company data every three months  Inspections Installed in 2003-2004; Delays approved by Council  Receipt and review of Company data every three months  No meeting conducted, with agreement of Council  Not exercised  No review undertaken	

Table 16 Summary of performance for Consent 1166-3

Pu	Purpose: To discharge up to 4,000 m3/day of dredgings from maintenance of Lake Ratapiko			
	Condition requirement	Means of monitoring during period under review	Compliance achieved?	
1.	Notify Council at least 48 hours prior to commencement of discharge	No notification received. No maintenance undertaken	N/A	
2.	Adopt best practicable option		N/A	
3.	Meeting with stakeholders annually	No meeting conducted, with agreement of Council	Yes	

Purpose: To discharge up to 4,000 m3/day of dredgings from maintenance of Lake Ratapiko		
Condition requirement	Means of monitoring during period under review	Compliance achieved?
Optional change/cancellation of conditions by consent holder	Not exercised	N/A
Optional review provision re environmental effects	No review undertaken	N/A
Overall assessment of environmental performance and compliance in respect of this consent		N/A
Overall assessment of administrative perfo	High	

Table 17 Summary of performance for Consent 5080-1

Pu	Purpose: To erect, place, use and maintain the weir and various structures in Manganui River		
	Condition requirement	Means of monitoring during period under review	Compliance achieved?
1.	Design, install, maintain & monitor structure at weir for fish passage	Inspections; biological monitoring	Yes
2.	Fish pass to be constructed within 12 months	Completed in 2002	Yes
3.	Install & operate a light barrier within 6 months to divert fish from intake	Research found light barrier to be ineffective. Electric fields have been reinstalled at intake and forebay in 2010-2014 period. Extension of time limit approved.	Yes
4.	Meeting with stakeholders annually	No meeting conducted, with agreement of Council	Yes
5.	Optional change/cancellation of conditions by consent holder	Not exercised	N/A
6.	Optional review provision re environmental effects	No review undertaken	N/A
Ov	erall assessment of environmental perfo	ormance and compliance in respect of this consent	High
Ov	erall assessment of administrative perfo	rmance in respect of this consent	High

Table 18 Summary of performance for Consent 5081-1

Purpose: To erect, place, use and maintain the Mangaotea Aqueduct in and above the Mangaotea Stream		
Condition requirement	Means of monitoring during period under review	Compliance achieved?
Install and survey a stage board for visual check on race levels	Installed in 1995; Inspections of race	Yes
2. Lower northern side of aqueduct by 300 mm to provide a flow of 2,000 L/s & install gate controlled by race water level control system	Conducted in 2000	Yes
3. Meeting with stakeholders annually	No meeting conducted, with agreement of Council	Yes
Optional change/cancellation of conditions by consent holder	Not exercised	N/A
Optional review provision re environmental effects	No review undertaken	N/A
Overall assessment of environmental performance and compliance in respect of this consent		High
Overall assessment of administrative perf	High	

Table 19 Summary of performance for Consent 5082-1

	Purpose: To discharge, under emergency conditions, up to 2,000 L/s of overflow water from the Mangaotea Aqueduct into the Mangaotea Stream			
	Condition requirement	Means of monitoring during period under review	Compliance achieved?	
1.	That the discharge shall occur after compliance with condition 2 of 5081 is achieved	No discharges in the monitoring period	N/A	
2.	Definition of emergency conditions	When local stormwater runoff to the race is required to be discharged to Mangaotea Stream in order to avoid the race flooding adjoining land	N/A	
3.	Manage discharge to avoid or minimise flooding of farmland and roads below discharge	No discharges in the monitoring period	N/A	
4.	Set aside \$600 annually for maintenance of the flood capacity of the Mangaotea Stream below the discharge, and make funds available to landowners for works.	Money continues to be made available each year	Yes	

# Purpose: To discharge, under emergency conditions, up to 2,000 L/s of overflow water from the Mangaotea Aqueduct into the Mangaotea Stream

Condition requirement	Means of monitoring during period under review	Compliance achieved?
	review	acilieveus
Optional change/cancellation of conditions by consent holder	Not exercised	N/A
6. Meeting with stakeholders annually	No meeting conducted, with agreement of Council	Yes
Optional review provision re environmental effects	No review undertaken	N/A
Overall assessment of environmental perfo	ormance and compliance in respect of this consent	N/A
Overall assessment of administrative perfo	High	

Table 20 Summary of performance for Consent 5084-1

Purpose: To discharge up to 55,000 L/s of HEP generation water, during adverse weather conditions, from Lake Ratapiko into the Mako Stream

Λu	кашріко іню іне мако зітешт		
	Condition requirement	Means of monitoring during period under review	Compliance achieved?
1.	Prepare a contingency plan for managing discharge so as to avoid or minimise damage to property downstream	Reviewed contingency plan received in 2004- 2005 monitoring year	Yes
2.	Exercise consent in accordance with contingency plan		Yes
3.	Meeting with stakeholders annually	No meeting conducted, with agreement of Council	Yes
4.	Optional change/cancellation of conditions by consent holder	Not exercised	N/A
5.	Optional review provision re environmental effects	No review undertaken	N/A
O۱	verall assessment of environmental perfo	ormance and compliance in respect of this consent	High
Oı	Overall assessment of administrative performance in respect of this consent		High

Table 21 Summary of performance for Consent 5085-1

Purpose: To disturb the bed of Lake Ratapiko for maintenance and repairs associated with HEP generation		
Condition requirement	Means of monitoring during period under review	Compliance achieved?
Notify the Council 48 hours prior to commencement of disturbance activities	No notifications received. No disturbance undertaken	Yes
2. Best practicable option		N/A
3. Meeting with stakeholders annually	No meeting conducted, with agreement of Council	Yes
Optional change/cancellation of conditions by consent holder	Not exercised	N/A
Optional review provision re environmental effects	No review undertaken	N/A
Overall assessment of environmental perfo	ormance and compliance in respect of this consent	N/A
Overall assessment of administrative perfo	ormance in respect of this consent	High

Table 22 Summary of performance for Consent 5086-1

Pu	Purpose: To erect, place, use and maintain various structures in, on and over the bed of Lake Ratapiko			
	Condition requirement	Means of monitoring during period under review	Compliance achieved?	
1.	Maintain penstock intake screens with spaces no larger than 30 mm in order to minimise eel & fish entrapment	Inspections	Yes	
2.	Install & operate a light barrier within 6 months to divert fish from intake	Research found light barrier to be ineffective. Electric fields have been reinstalled at intake and forebay in 2010-2014 period. Extension of time limit approved	Yes	
3.	Install and survey a stage board for visual check on lake water levels	Installed in 1995; Inspections	Yes	
4.	Upgrade Ratapiko Road causeway	Completed in 2003	Yes	
5.	Optional change/cancellation of conditions by consent holder	Not exercised	N/A	
6.	Meeting with stakeholders annually	No meeting conducted, with agreement of Council	Yes	
7.	Optional review provision re environmental effects	No review undertaken	N/A	

Purpose: To erect, place, use and maintain various structures in, on and over the bed of Lake Ratapiko		
Condition requirement	Compliance achieved?	
Overall assessment of environmental performance and compliance in respect of this consent		High
Overall assessment of administrative perforn	nance in respect of this consent	High

Table 23 Summary of performance for Consent 5087-1

Purpose: To take and use up to 7,787 L/s of water from Lake Ratapiko			
	Condition requirement	Means of monitoring during period under review	Compliance achieved?
1.	Minimum lake water level of 194 m a.s.l.	Receipt and review of Company data every three months	Yes
2.	For lake maintenance, the draw down of the level will occur gradually over 7 days & notify the Council and Fish and Game	No such works undertaken	N/A
3.	Maximum lake water level under normal operating conditions does not exceed 198.7 m a.s.l.	Receipt and review of Company data every three months	Inspections
4.	Manage lake levels to avoid or minimise flooding of land		Yes
5.	Meeting with stakeholders annually	No meeting conducted, with agreement of Council	Inspections
6.	Optional change/cancellation of conditions by consent holder	Not exercised	N/A
7.	Optional review provision re environmental effects	No review undertaken	N/A
Οv	erall assessment of environmental perfo	ormance and compliance in respect of this consent	High
Ον	erall assessment of administrative perfo	ormance in respect of this consent	High

Table 24 Summary of performance for Consent 5088-1

Purpose: To discharge up to 2,000 L/s of water from the surge chamber of the Motukawa power station during maintenance periods into an unnamed tributary of the Makara Stream

	Condition requirement	Means of monitoring during period under review	Compliance achieved?
1.	Prepare contingency plan within 6 months	Reviewed contingency plan received in 2004- 2005 monitoring year	Yes
2.	Exercise consent in accordance with contingency plan		Yes
3.	Notify the Council 48 hours prior to the discharge and adopt best practicable option	No notifications received	Yes
4.	Meeting with stakeholders annually	No meeting conducted, with agreement of Council	Yes
5.	Optional change/cancellation of conditions by consent holder	Not exercised	N/A
6.	Optional review provision re environmental effects	No review undertaken	N/A
Overall assessment of environmental performance and compliance in respect of this consent			High
Overall assessment of administrative performance in respect of this consent			High

Table 25 Summary of performance for Consent 6388-1

Pu	Purpose: To divert and use water in the Motukawa Race			
	Condition requirement	Means of monitoring during period under review	Compliance achieved?	
1.	Best practicable option	Inspections	Yes	
2.	Exercise of consent shall be undertaken generally in accordance with documentation submitted with application	Inspections	Yes	
3.	Notify the Council 7 days prior to the exercise of consent	Notification received 21 February 2006	Yes	
4.	Consent lapse period of 10 years	Consent has been exercised	N/A	
5.	Optional review provision re environmental effects	No review undertaken	N/A	

urpose: To divert and use water in the Motukawa Race		
Condition requirement	Means of monitoring during period under review	Compliance achieved?
Overall assessment of environmental perfo	High	
Overall assessment of administrative performance in respect of this consent		High

Table 26 Summary of performance for Consent 6390-1

Condition requirement	Means of monitoring during period under	Compliance
	review	achieved?
. Best practicable option	Inspections	Yes
. Exercise of consent shall be undertaken generally in accordance with documentation submitted with application	Inspections	Yes
. Notify the Council 14 days prior to the construction of dam and turbine unit in the race	Notification received 13 October 2005	Yes
. The intake is appropriately screened to avoid entrapment of freshwater fauna	Screens used found to be too narrow for operation. Change of consent conditions granted and new screens installed in July 2006	Yes
<ul> <li>On 3 occasions between Nov and Feb, cease generation and open bypass valve for 12 hours to allow trout passage</li> </ul>	It has been agreed by Council and Fish and Game that this is no longer required, as the bypass valve will be permanently running from November to February	N/A
. Company must monitor effectiveness of bypass valve for first 6 bypass events and forward information to Council and Fish and Game.	It has been agreed by Council and Fish and Game that this is no longer required, as the bypass valve will be permanently running from November to February	Yes
. Review conditions of consent if monitoring of bypass events show a significant trout accumulation	Not exercised	N/A
. Management of race water level to avoid or minimise flooding of adjacent farmland	Receipt and review of Company data every three months	Yes-one breach related to severe weather
. Consent lapse period of 10 years	Consent has been exercised	N/A
Optional review provision re environmental effects	No review undertaken	N/A
Overall assessment of environmental perfo	rmance and compliance in respect of this consent	High
Overall assessment of administrative perfo		High

Table 27 Summary of performance for Consent 6391-1

Purpose: To discharge sediment during earthworks associated with the construction of a generator structure into the Motukawa Race

	Condition requirement	Means of monitoring during period under review	Compliance achieved?
1.	Best practicable option	Works completed	N/A
2.	Exercise of consent shall be undertaken generally in accordance with documentation submitted with application	Works completed	N/A
3.	Notify the Council 48 hours prior to the commencement and upon completion of the initial installation and again on any subsequent maintenance works	Notification to commence received 28 February 2005 and subsequently for each stage of works. No subsequent maintenance works undertaken as yet	N/A
4.	Site erosion and sediment control management plan	Received 28 February 2005	N/A
5.	Discharge shall not give rise to adverse effects on surface water body after reasonable mixing	Works completed	N/A
6.	All earthworks shall be stabilised vegetatively or otherwise as soon as practicable following completion of activities	Works completed	N/A
7.	Consent lapse period of 10 years	Consent has been exercised	N/A
8.	Optional review provision re environmental effects	No review undertaken	N/A
Ov	Overall assessment of environmental performance and compliance in respect of this consent		
Overall assessment of administrative performance in respect of this consent			N/A

Table 28 Summary of performance for Consent 6381-1

Pu	urpose: To take and use water from the Mangaotea Stream, for HEP generation purposes		
	Condition requirement	Means of monitoring during period under review	Compliance achieved?
1.	Exercise of consent shall be undertaken generally in accordance with documentation submitted with application	Inspections, data review	Yes
2.	Notify the Council 48 hours prior to the exercise of this consent	Notification received	Yes

	Condition requirement  Means of monitoring during period under review				
3.	Restriction of abstraction rate and daily volume	Data review	Yes		
1.	Maintenance of residual flows within the Mangaotea Stream	Data review, gaugings	Yes		
D.	Specifies aspects of the review, should one be required as per special condition 9	Review not considered necessary	N/A		
<b>5</b> .	Flushing flow requirement	Data review, inspections	No – flows provided late on two occasions		
7.	Requires the recording of abstraction rate, residual flow downstream of abstraction and flow downstream of Little Mangaotea Stream confluence	Data review	Yes		
3.	Consent holder to undertake a two year monitoring programme of hydrological and ecological effects in the Mangaotea Stream and Manganui River	Monitoring completed in 2012	Yes		
).	Review provision should the residual flow and/or flow regime be considered not appropriate	Review not considered necessary	N/A		
10.	Meeting with stakeholders annually	No meeting conducted, with agreement of Council	Yes		
11.	Consent lapse period of 10 years	Consent has been exercised	N/A		
12.	Optional review provision re environmental effects	No review undertaken	N/A		
Dνε	erall assessment of environmental perforr	mance and compliance in respect of this consent	Good		

Table 29 Summary of performance for Consent 6385-1

Purpose: To erect, place and maintain an intake structure including pumps in the bed of the Mangaotea Stream, for the purposes of abstracting water for HEP generation

	Condition requirement	Means of monitoring during period under review	Compliance achieved?
1.	Best practicable option	No maintenance works undertaken	N/A
2.	Exercise of consent shall be undertaken generally in accordance with documentation submitted with application	No maintenance works undertaken	N/A
3.	Notify the Council 48 hours prior to the commencement and upon completion of the initial installation and again on any subsequent maintenance works	No notifications received	N/A
4.	Timing of works restricted to 1 November-30 April , unless waived by Council	No maintenance works undertaken	N/A
5.	Must ensure that the area and volume of streambed disturbance is minimised so far as practicable	No maintenance works undertaken	N/A
6.	The diversion and impoundment shall not obstruct fish passage	No maintenance works undertaken	Yes
7.	The intake shall be appropriately screened to prevent entrapment of freshwater fauna	Inspections	Yes
8.	The structure shall be removed and area reinstated should it no longer be required	Structure still required	N/A
9.	Consent lapse period of 10 years	Consent has been exercised	N/A
10	Optional review provision re environmental effects	No review undertaken	N/A
Ov	erall assessment of environmental perform	mance and compliance in respect of this consent	High
Οv	erall assessment of administrative perforn	nance in respect of this consent	High

Table 30 Summary of performance for Consent 6386-1

Purpose: To disturb and modify the bed and banks of the Mangaotea Stream, associated with the construction of an intake structure for hydroelectric generation purposes

	Condition requirement	Means of monitoring during period under review	Compliance achieved?	
1.	Best practicable option	No maintenance works undertaken	N/A	
2.	Exercise of consent shall be undertaken generally in accordance with documentation submitted with application	No maintenance works undertaken	N/A	
3.	Notify the Council 48 hours prior to the commencement and upon completion of the initial installation and again on any subsequent maintenance works	No notifications received	N/A	
4.	Timing of works restricted to 1 November-30 April , unless waived by Council	No maintenance works undertaken	N/A	
5.	Must ensure that the area and volume of streambed disturbance is minimised so far as practicable	No maintenance works undertaken	N/A	
6.	The diversion and impoundment shall not obstruct fish passage	Inspections	Yes	
7.	Consent lapse period of 10 years	Consent has been exercised	N/A	
8.	Optional review provision re environmental effects	No review undertaken	N/A	
Overall assessment of environmental performance and compliance in respect of this consent			High	
Ov	Overall assessment of administrative performance in respect of this consent			

Table 31 Summary of performance for Consent 6387-1

Purpose: To discharge sediments from earthworks into the Mangaotea Stream, associated with the construction of an intake structure, for HEP generation purposes

Condition requirement		Means of monitoring during period under review	Compliance achieved?	
1.	Best practicable option	No maintenance works undertaken	N/A	
2.	Exercise of consent shall be undertaken generally in accordance with documentation submitted with application	No maintenance works undertaken	N/A	

Purpose: To discharge sediments from earthworks into the Mangaotea Stream, associated with the construction of an intake structure, for HEP generation purposes

	Condition requirement	Means of monitoring during period under review	Compliance achieved?
3.	Notify the Council 48 hours prior to the commencement and upon completion of the initial installation and again on any subsequent maintenance works	No notifications received	N/A
4.	Site erosion and sediment control management plan	Received March 2007	N/A
5.	Timing of works restricted to 1 November-30 April , unless waived by Council	No maintenance works undertaken	N/A
6.	Discharge shall not give rise to adverse effects on surface water body after reasonable mixing	No maintenance works undertaken	N/A
7.	All earthworks shall be stabilised vegetatively or otherwise as soon as practicable following completion of activities	No maintenance works undertaken	N/A
8.	Consent lapse period of 10 years	Consent has been exercised	N/A
9.	Optional review provision re environmental effects	No review undertaken	N/A
Ov	High		
Ov	rerall assessment of administrative perform	nance in respect of this consent	High

During the year, Trustpower demonstrated a high level of environmental and high level of administrative performance with the resource consents as defined in section 1.1.4. There were no incidents that warranted enforcement action, and although there were a small number of occasions where consent conditions weren't strictly complied with, the issues were either minor, managed in a way that ensured no other conditions were breached or were unlikely to have resulted in any adverse environmental effects.

Overall the high level of environmental and consent compliance performance is a reflection of their improved systems and thorough monitoring of a highly complex scheme. Trustpower has maintained a good level of communication with the Council, including notifying Council of any potential breach of consent, no matter how minor.

### 3.4 Recommendations from the 2016-2017 Annual Report

In the 2016-2017 Annual Report, it was recommended:

- 1. THAT in the first instance, monitoring of the Motukawa HEP Scheme in the 2017-2018 year continue at the same level as in 2016-2017 with the exception of the Mangaotea Stream fish survey which is to be made provisional.
- 2. THAT should there be issues with environmental or administrative performance in 2017-2018, monitoring may be adjusted to reflect any additional investigation or intervention as found necessary.
- 3. THAT Trustpower apply to change the conditions of consent 6390-1, so that the specified locations are consistent with consent 3371-2.

Recommendation 1 was implemented in the 2017-2018 monitoring year and recommendation 2 was not required to be implemented. However, there was no progress in implementing recommendation 3.

### 3.5 Alterations to monitoring programmes for 2018-2019

In designing and implementing the monitoring programmes for air/water discharges in the region, the Council has taken into account:

- the extent of information already made available through monitoring or other means to date;
- its relevance under the RMA;
- the Council's obligations to monitor consented activities and their effects under the RMA;
- · the record of administrative and environmental performances of the consent holder; and
- reporting to the regional community.

The Council also takes into account the scope of assessments required at the time of renewal of permits, and the need to maintain a sound understanding of industrial processes within Taranaki exercising resource consents

It is proposed that for 2018-2019 monitoring remains at the same level as that undertaken in the 2017-2018 year.

It should be noted that the proposed programme represents a reasonable and risk-based level of monitoring for the site(s) in question. The Council reserves the right to subsequently adjust the programme from that initially prepared, should the need arise if potential or actual non-compliance is determined at any time during 2018-2019.

### 3.6 Exercise of optional review of consent

Resource consent 3371-2.1 provides for an optional review of the consent at any time should there be flooding of areas adjoining the Motukawa Power Scheme attributable to the activities of the consent holder. No circumstances arose that warranted the implementation of this provision.

No other consents included a provision for an option for review in June 2018.

### 4 Recommendations

- 1. THAT in the first instance, monitoring of the Motukawa HEP Scheme in the 2018-2019 year continue at the same level as in 2017-2018.
- 2. THAT should there be issues with environmental or administrative performance in 2018-2019, monitoring may be adjusted to reflect any additional investigation or intervention as found necessary.
- 3. THAT the scope of the monitoring surveys required under condition 4 of consent 3371-2 be reviewed during the 2018-2019 monitoring period and an ongoing survey methodology be agreed upon.
- 4. THAT Trustpower apply to change the conditions of consent 6390-1, so that the specified locations are consistent with consent 3371-2.

### Glossary of common terms and abbreviations

The following abbreviations and terms may be used within this report:

Biomonitoring Assessing the health of the environment using aquatic organisms.

Bund A wall around a tank to contain its contents in the case of a leak.

Cumec A volumetric measure of flow- 1 cubic metre per second (1 m³s-¹).

DO Dissolved oxygen.

Fresh Elevated flow in a stream, such as after heavy rainfall.

g/m²/day grams/metre²/day.

g/m³ Grams per cubic metre, and equivalent to milligrams per litre (mg/L). In water, this is

also equivalent to parts per million (ppm), but the same does not apply to gaseous

mixtures.

Incident An event that is alleged or is found to have occurred that may have actual or

potential environmental consequences or may involve non-compliance with a consent or rule in a regional plan. Registration of an incident by the Council does

not automatically mean such an outcome had actually occurred.

Intervention Action/s taken by Council to instruct or direct actions be taken to avoid or reduce

the likelihood of an incident occurring.

Investigation Action taken by Council to establish what were the circumstances/events

surrounding an incident including any allegations of an incident.

Incident Register The Incident Register contains a list of events recorded by the Council on the basis

that they may have the potential or actual environmental consequences that may

represent a breach of a consent or provision in a Regional Plan.

L/s Litres per second. m<sup>2</sup> Square Metres:

MCI Macroinvertebrate community index; a numerical indication of the state of biological

life in a stream that takes into account the sensitivity of the taxa present to organic

pollution in stony habitats.

Mixing zone The zone below a discharge point where the discharge is not fully mixed with the

receiving environment. For a stream, conventionally taken as a length equivalent to

7 times the width of the stream at the discharge point.

NTU Nephelometric Turbidity Unit, a measure of the turbidity of water.

Physicochemical Measurement of both physical properties (e.g. temperature, clarity, density) and

chemical determinants (e.g. metals and nutrients) to characterise the state of an

environment.

Resource consent Refer Section 87 of the RMA. Resource consents include land use consents (refer

Sections 9 and 13 of the RMA), coastal permits (Sections 12, 14 and 15), water

permits (Section 14) and discharge permits (Section 15).

RMA Resource Management Act 1991 and including all subsequent amendments.

SS Suspended solids.

SQMCl<sub>S</sub> Semi quantitative macroinvertebrate community index.

Temp Temperature, measured in °C (degrees Celsius).

Turb Turbidity, expressed in NTU.

UI Unauthorised Incident.

For further information on analytical methods, contact a Science Services Manager.

### Bibliography and references

- Baker CF, & Hicks BJ, 2003: Attraction of migratory inanga (Galaxias maculatus) and koaro (Galaxias brevipinnis) juveniles to adult galaxiid odours *New Zealand Journal of Marine and Freshwater Research 37*: 291–299
- Jowett IG, 1982: The incremental approach to studying stream flows. NZ case studies. In McColl, R H S ed., River low flows: conflicts of water use. *Water and Soil* Miscellaneous Publication 47:9-15.
- Jowett IG, 1991: A method of predicting brown trout abundance in rivers. Freshwater Catch 45:3-6.
- Joy MK and Death RG, 2000: Development and application of a predictive model of riverine fish community assemblages in the Taranaki region of the North Island, New Zealand. *New Zealand Journal of Marine and Freshwater Research 34*: 241-252.
- McDowall R M, 1978: New Zealand Freshwater Fishes, A natural history and guide. *Heinemann Educational Books (NZ) Ltd, Auckland.*
- Mitchell C, 1993: Fish Passage Problems in Taranaki. Report prepared for the Taranaki Regional Council.
- Moore S, 1992: Fish Kill Complete Draining of Lake Ratapiko 12-14 February 1992. Report SM326.
- NEMS, 2012: Open Channel Flow Measurement-Measurement, Processing and Archiving of Open Channel Flow Data. National Environmental Monitoring Standards, New Zealand.
- NEMS, 2013a: Water Meter Data-Acquisition of Electronic Data from Water Meters for Water Resource Management. National Environmental Monitoring Standards, New Zealand.
- NEMS, 2013b: Water Level Recording Measurement, Processing and Archiving of Water Level Data.

  National Environmental Monitoring Standards, New Zealand.
- NEMS, 2016: Rating Curves-Construction of stage-discharge and velocity-index ratings. National Environmental Monitoring Standards, New Zealand.
- Stark JD, 1985: A macroinvertebrate community index of water quality for stony streams. *Water and Soil* Miscellaneous Publication No. 87.
- Stark JD, 1998: SQMCI: a biotic index for freshwater macroinvertebrate coded abundance data. *New Zealand Journal of Marine and Freshwater Research 32(1)*: 55-66.
- Stark JD, 1999: An evaluation of Taranaki Regional Council's SQMCI biomonitoring index Cawthron Institute, Nelson. Cawthron Report No. 472.
- Stark JD, Boothroyd IKG, Harding JS, Maxted JR, Scarsbrook MR, 2001: Protocols for sampling macroinvertebrates in wadeable streams. New Zealand Macroinvertebrate Working Group Report No. 1. Prepared for the Ministry for the Environment. Sustainable Management Fund Project No. 5103. 57p.
- Taranaki Regional Council, 1990: Taranaki Electricity Manganui Diversion Race Monitoring 1989/90. Technical Report 90-39.
- Taranaki Regional Council, 1991: Taranaki Electricity Manganui River diversion, biological and race water level monitoring 1990/91. Technical Report 91-9.
- Taranaki Regional Council, 1992: Taranaki Electricity Motukawa Power Scheme Monitoring Annual Report 1991/92. Report SM352.
- Taranaki Regional Council, 1993: Taranaki Energy Motukawa Power Scheme Monitoring Annual Report 1992/93. Technical Report 93-9.

- Taranaki Regional Council, 1994: Taranaki Energy Motukawa Power Scheme Monitoring Annual Report 1993/94. Technical Report 94-3.
- Taranaki Regional Council, 1995: Taranaki Energy Motukawa Power Scheme Monitoring Annual Report 1994/95. Technical Report 95-7.
- Taranaki Regional Council, 1996: Taranaki Energy (A Division of Powerco Ltd) Motukawa Power Scheme Monitoring Programme Annual Report 1995-1996. Technical Report 96-31.
- Taranaki Regional Council, 1997: Taranaki Energy (A Division of Powerco Ltd) Motukawa Power Scheme Monitoring Programme Annual Report 1996-97. Technical Report 97-29.
- Taranaki Regional Council, 1998: Powerco Ltd Motukawa Power Scheme Monitoring Programme Annual Report 1997-98. Technical Report 98-22.
- Taranaki Regional Council, 1999a: Taranaki Generation Ltd Motukawa Power Scheme Monitoring Programme Annual Report 1998-99. Technical Report 99-13.
- Taranaki Regional Council, 1999b: Hearing Committee Report on an application by Taranaki Generation Ltd (formerly Powerco Ltd) for 13 consents relating to the Motukawa Hydroelectric Power Scheme.
- Taranaki Regional Council, 1999c: Taranaki Generation Ltd (formally Powerco Ltd) Motukawa Hydroelectric Scheme Application for Resource Consents. Officers Report 26 July 1999.
- Taranaki Regional Council, 2000: Taranaki Generation Ltd Motukawa Power Scheme Monitoring Programme Annual Report 1999-2000. Technical Report 2000-14.
- Taranaki Regional Council, 2001: Taranaki Generation Ltd Motukawa HEP Scheme Monitoring Programme Annual Report 2000-2001. Technical Report 2001-09.
- Taranaki Regional Council, 2003: TrustPower Taranaki Generation Ltd Motukawa Power Scheme Monitoring Programme Annual Report 2001-2002. Technical Report 2002-54.
- Taranaki Regional Council, 2004: TrustPower Taranaki Generation Ltd Motukawa HEP Scheme Monitoring Programme Annual Report 2002-2003. Technical Report 2003-98.
- Taranaki Regional Council, 2005: TrustPower Taranaki Generation Ltd Motukawa HEP Scheme Monitoring Programme Annual Report 2003-2004. Technical Report 2004-81.
- Taranaki Regional Council, 2006a: TrustPower Taranaki Generation Ltd Motukawa HEP Scheme Monitoring Programme Annual Report 2004-2005. Technical Report 2005-43.
- Taranaki Regional Council, 2006b: TrustPower Taranaki Generation Ltd Motukawa HEP Scheme Monitoring Programme Annual Report 2005-2006. Technical Report 2006-58.
- Taranaki Regional Council, 2009: TrustPower Taranaki Generation Ltd Motukawa HEP Scheme Monitoring Programme Biennial Report 2006-2008. Technical Report 2008-06.
- Taranaki Regional Council, 2010: TrustPower-Taranaki Generation Ltd Motukawa HEP Scheme Monitoring Programme Biennial Report 2008-2010. Technical Report 2010-20.
- Taranaki Regional Council, 2015a: Trustpower Ltd Motukawa HEP Scheme Monitoring Programme Monitoring Report 2010-2014. Technical Report 2014-79
- Taranaki Regional Council, 2015b: Trustpower Ltd Motukawa HEP Scheme Monitoring Programme Monitoring Report 2014-2015. Technical Report 2015-38
- Taranaki Regional Council, 2016: Trustpower Ltd Motukawa HEP Scheme Monitoring Programme Monitoring Report 2015-2016. Technical Report 2016-8

Taranaki Regional Council, 2017: Trustpower Ltd Motukawa HEP Scheme Monitoring Programme Monitoring Report 2016-2017. Technical Report 2017-98

## Appendix I

## Resource consents held by Trustpower Ltd Motukawa HEP Scheme

(For a copy of the signed resource consent please contact the TRC Consents department)

# Discharge Permit Pursuant to the Resource Management Act 1991 a resource consent is hereby granted by the Taranaki Regional Council

Name of Trustpower Limited Consent Holder: Private Bag 12023

Tauranga 3143

Decision Date: 19 September 2001

Commencement Date: 19 September 2001

**Conditions of Consent** 

Consent Granted: To discharge up to 4000 cubic metres/day [10000 cubic

metres/year] of dredgings from maintenance of Lake

Ratapiko in the Waitara catchment onto land above the one-

metre mark around the lake margin

Expiry Date: 1 June 2022

Site Location: Lake Ratapiko, Ratapiko Road, Ratapiko

Grid Reference (NZTM) 1715022E-5659765N

Catchment: Waitara

Tributary: Lake Ratapiko

For General, Standard and Special conditions pertaining to this consent please see reverse side of this document

- a) That on receipt of a requirement from the Chief Executive, Taranaki Regional Council the consent holder shall, within the time specified in the requirement, supply the information required relating to the exercise of this consent.
- b) That unless it is otherwise specified in the conditions of this consent, compliance with any monitoring requirement imposed by this consent must be at the consent holder's own expense.
- c) That the consent holder shall pay to the Council all required administrative charges fixed by the Council pursuant to section 36 in relation to:
  - i) the administration, monitoring and supervision of this consent; and
  - ii) charges authorised by regulations.

#### **Special conditions**

- 1. That the consent holder shall notify the Taranaki Regional Council at least 48 hours prior to the commencement of the discharge.
- 2. That the consent holder shall at all times adopt the best practicable option, as defined in section 2 of the Resource Management Act 1991, to avoid or minimise the discharge of silt or other contaminants onto land arising from the discharge.
- 3. That the consent holder and staff of the Taranaki Regional Council shall meet as appropriate, and at least once per year, with interested submitters to the consent, to discuss any matter relating to the exercise of this resource consent, particularly the monitoring programme design, implementation and interpretation, in order to facilitate ongoing consultation.
- 4. That the consent holder may apply to the Taranaki Regional Council for a change or cancellation of the conditions of their consent, in accordance with section 127(1)(a) of the Resource Management Act 1991, to take account of operational requirements or the results of the monitoring, provided that such application may not be made more than once in any twelve month period.

#### Consent 1166-3

5. That the Taranaki Regional Council may review any or all of the conditions of this consent, pursuant to section 128 of the Resource Management Act 1991, by giving notice of review during the month of June 2001, June 2003, June 2009, and/or June 2015, for the purpose of ensuring that the conditions are adequate to deal with any significant adverse effects on the environment arising from the exercise of this consent, which were either not foreseen at the time the application was considered or which it was not appropriate to deal with at the time.

Transferred at Stratford on 31 October 2016

For and on behalf of Taranaki Regional Council

A D McLay

**Director - Resource Management** 

# Water Permit Pursuant to the Resource Management Act 1991 a resource consent is hereby granted by the Taranaki Regional Council

Name of Trustpower Limited Consent Holder: Private Bag 12023

Tauranga 3143

Decision Date: 19 September 2001

Commencement Date: 19 September 2001

**Conditions of Consent** 

Consent Granted: To take and use up to 5200 litres/second of water from the

Manganui River in the Waitara catchment for hydroelectric

power generation purposes

Expiry Date: 1 June 2022

Site Location: Manganui River, Downstream Of Tariki Road Bridge,

Ratapiko, Inglewood

Grid Reference (NZTM) 1710124E-5658362N

Catchment: Waitara

Tributary: Manganui

For General, Standard and Special conditions pertaining to this consent please see reverse side of this document

- a) On receipt of a requirement from the Chief Executive, Taranaki Regional Council the consent holder shall, within the time specified in the requirement, supply the information required relating to the exercise of this consent.
- b) Unless it is otherwise specified in the conditions of this consent, compliance with any monitoring requirement imposed by this consent must be at the consent holder's own expense.
- c) The consent holder shall pay to the Council all required administrative charges fixed by the Council pursuant to section 36 in relation to:
  - i) the administration, monitoring and supervision of this consent; and
  - ii) charges authorised by regulations.

#### **Special conditions**

- 1. That the abstraction shall be managed to ensure that a residual flow of not less than 400 litres/second is maintained, at all times in the Manganui River below the weir situated at grid reference 1710124E-5658362N.
- 2. That the residual flow shall be passed through the fish pass, within 12 months of the granting of this consent, subject to conditions 1 and 2 of consent 5080.
- 3. That the consent holder shall install and operate a measuring device capable of measuring, at a minimum of 15 minute intervals, the abstraction rate of water from the Manganui River and shall make records of such measurements available to the Chief Executive, at three monthly intervals.
- 4. That the abstraction shall be managed so as to ensure that when the flow in the Waitara River, as measured at the Bertrand Road hydrology gauging site, is less than or equal to 5000 litres/second, the flow in the upper Manganui River, above the weir will either:
  - (a) pass directly over the weir into the Manganui River; or
  - (b) pass continuously through Lake Ratapiko [with provision for the residual flow in the Manganui River] and the power station into the Makara Stream, and thence the lower Waitara River;

in order to mitigate the effects of low flows in the Waitara River. The Taranaki Regional Council shall notify the consent holder when flows at the Bertrand Road site are equal to 5000 litres/second.

5. That the consent holder shall pass 400 litres/second for three hours daily over the weir, if the weir licensed by consent 5080 is not naturally overtopped by flows in the Manganui River, of the same or larger volume, for a continuous period of 30 days.

#### Consent 3369-2

- 6. That the consent holder shall design, install, maintain and monitor a race water level control system to manage the inflow from the Manganui River, within 2 months of the granting of this consent. The purpose of the control system shall be to avoid flooding of farmland attributable to the activities of the consent holder, as a result of the abstraction and the diversion of stormwater under consent 3371. The control system shall have an emergency power source capable of monitoring the system for up to 48 hours and shutting the race intake gate.
- 7. That the consent holder shall, as far as is practicable, maintain a residual flow of 150 litres/second in the race during maintenance periods. During periods when it is not practicable, the consent holder shall arrange for a fish salvage operation to relocate stranded fish from the race.
- 8. That by the agreement of the consent holder, the consent holder shall mitigate the effects of the abstraction by donating annually to the Taranaki Tree Trust \$6000 [goods and services tax exclusive] for the purpose of providing riparian management in the Manganui River catchment.
- 9. That the consent holder and staff of the Taranaki Regional Council shall meet as appropriate, and at least once per year, with interested submitters to the consent, to discuss any matter relating to the exercise of this resource consent, particularly the monitoring programme design, implementation and interpretation, in order to facilitate ongoing consultation.
- 10. That the consent holder may apply to the Taranaki Regional Council for a change or cancellation of the conditions of this consent, in accordance with section 127(1)(a) of the Resource Management Act 1991, to take account of operational requirements or the results of monitoring, provided that such application may not be made more than once in any twelve month period.
- 11. That the Taranaki Regional Council may review any or all of the conditions of this consent, pursuant to section 128 of the Resource Management Act 1991, by giving notice of review during the month of June 2001, June 2003, June 2009 and/or June 2015, for the purpose of ensuring that the conditions are adequate to deal with any significant adverse effects on the environment arising from the exercise of this consent, which were either not foreseen at the time the application was considered or which it was not appropriate to deal with at the time.

For and on behalf of

Transferred at Stratford on 31 October 2016

Taranaki Regional Council
· ·
A D McLay
Director Recourse Management

# Water Permit Pursuant to the Resource Management Act 1991 a resource consent is hereby granted by the Taranaki Regional Council

Name of

Consent Holder:

Trustpower Limited Private Bag 12023

Tauranga 3143

**Decision Date** 

(Change):

7 July 2016

**Commencement Date** 

(Change):

7 July 2016

(Granted: 19 September 2001)

#### **Conditions of Consent**

Consent Granted: To divert and use up to 8000 litres/second of stormwater

run-off and the entire flow of various unnamed watercourses draining into the race and into Lake Ratapiko in the Waitara

catchment for hydroelectric power supply purposes

Expiry Date: 1 June 2022

Review: In accordance with special condition 8

Site Location: Motukawa Hydro Race & Lake Ratapiko, Tariki Road,

Ratapiko

Grid Reference (NZTM) 1710120E-5658360N

Catchment: Waitara

Tributary: Manganui

For General, Standard and Special conditions pertaining to this consent please see reverse side of this document

Page 1 of 4

- a) That on receipt of a requirement from the Chief Executive, Taranaki Regional Council the consent holder shall, within the time specified in the requirement, supply the information required relating to the exercise of this consent.
- b) That unless it is otherwise specified in the conditions of this consent, compliance with any monitoring requirement imposed by this consent must be at the consent holder's own expense.
- c) That the consent holder shall pay to the Council all required administrative charges fixed by the Council pursuant to section 36 in relation to:
  - i) the administration, monitoring and supervision of this consent; and
  - ii) charges authorised by regulations.

#### **Special conditions**

- 1. That the consent holder shall design, install, maintain and monitor a race water level control system, within 2 months of the granting of this consent, for the purpose of achieving compliance with condition 2. The control system shall have an emergency power source capable of monitoring the system for up to 48 hours and shutting the race intake gate.
- 2. That the consent holder shall manage the water in the race so as to avoid or minimise the potential for flooding of adjacent farmland attributable to the activities of the consent holder by ensuring a maximum race water level (metres), above mean sea-level, of:

```
205.20 at Salisbury Road (NZTM: 1711773E-5658233N);
```

199.30 at Mangaotea (NZTM: 1712685E-5658307N);

199.25 at the Mangaotea Aqueduct (NZTM: 1712760E-5658335N);

199.15 at Lower Mangaotea (NZTM: 1713893E-5659542N).

- 3. That the consent holder shall, within 1 month of granting of this consent, install and survey stage boards at the sites noted in condition 2 for the purpose of providing a visual check of race water levels, to the satisfaction of the Chief Executive.
- 4. That a five-yearly monitoring survey of the race be completed by the consent holder to identify any maintenance requirements in order to maintain a race capacity of 8000 litres/second, for the purpose of avoiding flooding adjacent farmland, any required maintenance shall occur within 12 months of the completion of the survey.
- 5. That the consent holder shall install and operate measuring devices capable of measuring the water level, at a minimum of 15 minute intervals, in the race at the locations specified in condition 2, and shall make records of such measurements available to the Chief Executive at three monthly intervals. The records supplied are also to include the rainfall data at hourly intervals from the station established at the Mangaotea Road culvert.

6. That the consent holder and staff of the Taranaki Regional Council shall meet as appropriate, and at least once per year, with interested submitters to the consent, to discuss any matter relating to the exercise of this resource consent particularly the monitoring programme design, implementation and interpretation, in order to facilitate ongoing consultation.

#### 7. That:

- a) In order to ensure compliance with conditions 1 to 2 of this consent or to remedy any adverse environmental effects caused by the acts or omissions of the consent holder in carrying out activities pursuant to these conditions, the Taranaki Regional Council requires the consent holder to enter into a bond with a financial institution of good repute to be provided as surety to the reasonable satisfaction of the Chief Executive;
- b) The bond shall be in the sum of \$150,000;
- The consent holder shall complete such work requested, in respect of which any bond is held, within the time period nominated by the Taranaki Regional Council's written request;
- d) If the bond is raised and required pursuant to paragraph 7(b) it shall be held or remain in full force and effect throughout the term of the consent and until all requirements of the bond have been performed;
- e) The form of the bond is to be prepared by the Taranaki Regional Council's solicitors and the consent holder is to pay the Taranaki Regional Council's costs on preparation and execution of the bond;
- f) If the consent is transferred in part or whole to another party or person, the bond shall continue until any outstanding work at the date of transfer is completed to ensure compliance with the conditions of this consent, unless the Taranaki Regional Council is satisfied adequate provisions have been made to transfer the liability to the new consent holder;
- g) In the event of any such transfer of the consent, the consent holder shall ensure that the transferee forthwith provides a replacement bond to the Taranaki Regional Council on the terms required by condition 7(a) to 7(f);

provided that this condition shall only take effect if flooding of land adjoining the race attributable to the activities of the consent holder occurs within the period 1 May 1999 to 30 April 2000. For the avoidance of doubt, the consent holder shall not be required to establish such a bond unless such flooding occurs within that period.

8. That the Taranaki Regional Council may review, under section 128 of the Resource Management Act 1991, the conditions of this consent if, at any time after the race water level control system is installed, there is flooding of adjoining of the Motukawa Power Scheme attributable to the activities of the consent holder.

#### Consent 3371-2.1

- 9. That the consent holder may apply to the Taranaki Regional Council for a change or cancellation of the conditions of this consent, in accordance with section 127(1)(a) of the Resource Management Act 1991, to take account to operational requirements or the results of monitoring provided that such an application may not be made more than once in any twelve month period.
- 10. That the Taranaki Regional Council may review any or all of the conditions of this consent, pursuant to section 128 of the Resource Management Act 1991, by giving notice of review during the month of June 2001, June 2003, June 2009 and/or June 2015, for the purpose of ensuring that the conditions are adequate to deal with any significant adverse effects on the environment arising from the exercise of this consent, which were either not foreseen at the time the application was considered or which it was not appropriate to deal with at the time.

Transferred at Stratford on 31 October 2016

For and on behalf of Taranaki Regional Council

A D McLay

**Director - Resource Management** 

# Land Use Consent Pursuant to the Resource Management Act 1991 a resource consent is hereby granted by the Taranaki Regional Council

Name of

Consent Holder:

Trustpower Limited Private Bag 12023

Tauranga 3143

**Decision Date** 

(Change):

4 November 2002

Commencement Date

(Change):

4 November 2002

(Granted Date: 19 September 2001)

#### **Conditions of Consent**

Consent Granted: To dam the Mako Stream a tributary of the Makino Stream in

the Waitara catchment to form Lake Ratapiko for

hydroelectric power generation purposes, including the

spillway structure

Expiry Date: 1 June 2022

Site Location: Motukawa Hydroelectric Power Scheme, Lake Ratapiko,

Ratapiko Road, Ratapiko, Inglewood

Grid Reference (NZTM) 1715023E-5659165N

Catchment: Waitara

Tributary Makino

Mako

Lake Ratapiko

For General, Standard and Special conditions pertaining to this consent please see reverse side of this document

- a) On receipt of a requirement from the Chief Executive, Taranaki Regional Council the consent holder shall, within the time specified in the requirement, supply the information required relating to the exercise of this consent.
- b) Unless it is otherwise specified in the conditions of this consent, compliance with any monitoring requirement imposed by this consent must be at the consent holder's own expense.
- c) The consent holder shall pay to the Council all required administrative charges fixed by the Council pursuant to section 36 in relation to:
  - i) the administration, monitoring and supervision of this consent; and
  - ii) charges authorised by regulations.

#### **Special conditions**

- 1. That the consent holder shall, within 6 months of the granting of this consent, provide a SEED [Survey Evaluation of Existing Dams] review from a registered engineer, experienced in the design and safety of dams.
- 2. That it is the responsibility of the consent holder to maintain and operate a safe dam and the Taranaki Regional Council accepts no responsibility in this regard.
- 3. The consent holder may construct, place and maintain a structure on top of the spillway crest for the purpose of increasing lake storage.
- 4. That the consent holder shall manage the structure in condition 3 and the lake level so as to avoid flooding of land adjacent to the lake and race as may be attributable to the activities of the consent holder.
- 5. That the consent holder shall ensure that a minimum lake water level of 194 metres above mean sea level, is retained at all times, except during periods of maintenance, for the purpose of maintaining aquatic habitat.
- 6. That the consent holder shall ensure the maximum level, under normal operating conditions, of Lake Ratapiko does not exceed 198.7 metres above mean sea level.
- 7. That the consent holder shall design, install, maintain and monitor a facility to enable the passage of elvers and adult eels over the spillway within six months of the granting of this consent. The monitoring information is to be forwarded to the Chief Executive, Taranaki Regional Council, at twelve monthly intervals.
- 8. That the consent holder shall install and operate a measuring device capable of measuring the lake water level, at a minimum of 15 minute intervals, at the spillway, and shall make records of such measurements available to the Chief Executive, at three monthly intervals.

#### Consent 3373-2

- 9. That the consent holder and staff of the Taranaki Regional Council shall meet as appropriate, and at least once per year, with interested submitters to the consent, to discuss any matter relating to the exercise of this resource consent, particularly the monitoring programme design, implementation and interpretation, in order to facilitate ongoing consultation.
- 10. That the consent holder may apply to the Taranaki Regional Council for a change or cancellation of the conditions of their consent, in accordance with section 127(1)(a) of the Resource Management Act 1991, to take account of operational requirements or the results of the monitoring, provided that such application may not be made more than once in any twelve month period.
- 11. That the Taranaki Regional Council may review any or all of the conditions of this consent, pursuant to section 128 of the Resource Management Act 1991, by giving notice of review during the month of June 2001, June 2003, June 2009 and/or June 2015, for the purpose of ensuring that the conditions are adequate to deal with any significant adverse effects on the environment arising from the exercise of this consent, which were either not foreseen at the time the application was considered or which it was not appropriate to deal with at the time.

Transferred at Stratford on 31 October 2016

For and on behalf of Taranaki Regional Council

A D McLay **Director - Resource Management** 

# Land Use Consent Pursuant to the Resource Management Act 1991 a resource consent is hereby granted by the Taranaki Regional Council

Name of Trustpower Limited Consent Holder: Private Bag 12023

Tauranga 3143

Decision Date: 19 September 2001

Commencement Date: 19 September 2001

#### **Conditions of Consent**

Consent Granted: To erect, place, use and maintain the weir and various

structures associated with hydroelectric power generation activities in the Manganui River in the Waitara catchment

Expiry Date: 1 June 2022

Site Location: Manganui River, Tariki Road, Ratapiko, Inglewood

Grid Reference (NZTM) 1710124E-5658362N

Catchment: Waitara

Tributary: Manganui

For General, Standard and Special conditions pertaining to this consent please see reverse side of this document

- a) On receipt of a requirement from the Chief Executive, Taranaki Regional Council the consent holder shall, within the time specified in the requirement, supply the information required relating to the exercise of this consent.
- b) Unless it is otherwise specified in the conditions of this consent, compliance with any monitoring requirement imposed by this consent must be at the consent holder's own expense.
- c) The consent holder shall pay to the Council all required administrative charges fixed by the Council pursuant to section 36 in relation to:
  - i) the administration, monitoring and supervision of this consent; and
  - ii) charges authorised by regulations.

#### **Special conditions**

- 1. That the consent holder shall design, install, maintain and monitor a structure at the weir to enable the passage of eels, native fish, juvenile and adult trout.
- 2. That the fish pass structure, required by condition 1, shall be constructed within 12 months of the granting of this consent, according to sheets 1, 2 and 3 of drawing 4-1007-2-7804 supplied with the application. The consent holder shall notify the Taranaki Regional Council at least 48 hours prior to the commencement of fish pass construction.
- 3. That the consent holder shall install, maintain and operate a light barrier, within 6 months of the granting of this consent, for the purpose of diverting fish from the intake gate.
- 4. That the consent holder and staff of the Taranaki Regional Council shall meet as appropriate, and at least once per year, with interested submitters to the consent, to discuss any matter relating to the exercise of this resource consent, particularly the monitoring programme design, implementation and interpretation, in order to facilitate ongoing consultation.
- 5. That the consent holder may apply to the Taranaki Regional Council for a change or cancellation of the conditions of their consent, in accordance with section 127(1)(a) of the Resource Management Act 1991, to take account of operational requirements or the results of the monitoring, provided that such application may not be made more than once in any twelve month period.

#### Consent 5080-1

6. That the Taranaki Regional Council may review any or all of the conditions of this consent, pursuant to section 128 of the Resource Management Act 1991, by giving notice of review during the month of June 2001, June 2003, June 2009 and/or June 2015, for the purpose of ensuring that the conditions are adequate to deal with any significant adverse effects on the environment arising from the exercise of this consent, which were either not foreseen at the time the application was considered or which it was not appropriate to deal with at the time.

Transferred at Stratford on 31 October 2016

For and on behalf of Taranaki Regional Council

A D McLay

**Director - Resource Management** 

# Land Use Consent Pursuant to the Resource Management Act 1991 a resource consent is hereby granted by the Taranaki Regional Council

Name of Trustpower Limited Consent Holder: Private Bag 12023

Tauranga 3143

Decision Date: 19 August 1999

Commencement Date: 19 August 1999

**Conditions of Consent** 

Consent Granted: To erect, place, use and maintain the Mangaotea Aqueduct

associated with hydroelectric power generation activities in

and above the Mangaotea Stream a tributary of the

Manganui River in the Waitara catchment

Expiry Date: 1 June 2022

Site Location: Mangaotea Stream Aqueduct, Mangaotea Road, Ratapiko

Inglewood

Grid Reference (NZTM) 1712724E-5658364N

Catchment: Waitara

Tributary: Manganui

Mangaotea

For General, Standard and Special conditions pertaining to this consent please see reverse side of this document

- a) That on receipt of a requirement from the Chief Executive, Taranaki Regional Council the consent holder shall, within the time specified in the requirement, supply the information required relating to the exercise of this consent.
- b) That unless it is otherwise specified in the conditions of this consent, compliance with any monitoring requirement imposed by this consent must be at the consent holder's own expense.
- c) That the consent holder shall pay to the Council all required administrative charges fixed by the Council pursuant to section 36 in relation to:
  - i) the administration, monitoring and supervision of this consent; and
  - ii) charges authorised by regulations.

#### **Special conditions**

- 1. That the consent holder shall, within 1 month of the granting of this consent, install and survey a stage board in the race at the Mangaotea Aqueduct, for the purpose of providing a visual check on race water levels, to the satisfaction of the Chief Executive.
- 2. That the consent holder shall, within 12 months of the granting of this consent, lower the northern side of the aqueduct by 300 mm to provide for a flow of 2 000 litres/second and shall install a gate in the lowered section which shall be controlled by the race water level control system.
- 3. That the consent holder and staff of the Taranaki Regional Council shall meet as appropriate, and at least once per year, with interested submitters to the consent, to discuss any matter relating to the exercise of this resource consent, particularly the monitoring programme design, implementation and interpretation, in order to facilitate ongoing consultation.
- 4. That the consent holder may apply to the Taranaki Regional Council for a change or cancellation of the conditions of their consent, in accordance with section 127(1)(a) of the Resource Management Act 1991, to take account of operational requirements or the results of the monitoring, provided that such application may not be made more than once in any twelve month period.

# Consent 5081-1

5. That the Taranaki Regional Council may review any or all of the conditions of this consent, pursuant to section 128 of the Resource Management Act 1991, by giving notice of review during the month of June 2001, June 2003, June 2009 and/or June 2015, for the purpose of ensuring that the conditions are adequate to deal with any significant adverse effects on the environment arising from the exercise of this consent, which were either not foreseen at the time the application was considered or which it was not appropriate to deal with at the time.

Transferred at Stratford on 31 October 2016

For and on behalf of Taranaki Regional Council

·

A D McLay

# Discharge Permit Pursuant to the Resource Management Act 1991 a resource consent is hereby granted by the Taranaki Regional Council

Name of Trustpower Limited Consent Holder: Private Bag 12023

Tauranga 3143

Decision Date: 19 August 1999

Commencement Date: 19 August 1999

# **Conditions of Consent**

Consent Granted: To discharge, under emergency conditions, up to 2000

litres/second of overflow water from the Mangaotea Aqueduct into the Mangaotea Stream a tributary of the

Manganui River in the Waitara catchment

Expiry Date: 1 June 2022

Site Location: Mangaotea Aqueduct Mangaotea Road, Ratapiko Inglewood

Grid Reference (NZTM) 1712724E-5658364N

Catchment: Waitara

Tributary: Manganui

Mangaotea

- a) That on receipt of a requirement from the Chief Executive, Taranaki Regional Council the consent holder shall, within the time specified in the requirement, supply the information required relating to the exercise of this consent.
- b) That unless it is otherwise specified in the conditions of this consent, compliance with any monitoring requirement imposed by this consent must be at the consent holder's own expense.
- c) That the consent holder shall pay to the Council all required administrative charges fixed by the Council pursuant to section 36 in relation to:
  - i) the administration, monitoring and supervision of this consent; and
  - ii) charges authorised by regulations.

- 1. That the discharge shall occur after compliance with condition 2 of consent TRK995081 is achieved.
- 2. That emergency conditions constitute a period when local stormwater runoff to the race is required to be discharged to the Mangaotea Stream in order to avoid the race flooding adjoining land.
- 3. That the consent holder shall manage the discharge so as to avoid or minimise the flooding of farmland and roads below the discharge, as may be attributable to the activities of the consent holder.
- 4. That by the agreement of the consent holder, the consent holder shall set aside \$600 annually, [adjusted annually to reflect changes in the Cost Construction Index as published by the Department of Statistics or its succeeding organisation], for the maintenance of the flood capacity of the Mangaotea Stream below the discharge to mitigate the effects of the discharge and shall make the funds available to landowners for such works, to the reasonable satisfaction of the General Manager, Taranaki Regional Council, upon request.
- 5. That the consent holder may apply to the Taranaki Regional Council for a change or cancellation of the conditions of their consent, in accordance with section 127(1)(a) of the Resource Management Act 1991, to take account of operational requirements or the results of the monitoring, provided that such application may not be made more than once in any twelve month period.
- 6. That the consent holder and staff of the Taranaki Regional Council shall meet as appropriate, and at least once per year, with interested submitters to the consent, to discuss any matter relating to the exercise of this resource consent, particularly the monitoring programme design, implementation and interpretation, in order to facilitate ongoing consultation.

# Consent 5082-1

7. That the Taranaki Regional Council may review any or all of the conditions of this consent, pursuant to section 128 of the Resource Management Act 1991, by giving notice of review during the month of June 2001, June 2003, June 2009 and/or June 2015, for the purpose of ensuring that the conditions are adequate to deal with any significant adverse effects on the environment arising from the exercise of this consent, which were either not foreseen at the time the application was considered or which it was not appropriate to deal with at the time.

Transferred at Stratford on 31 October 2016

For and on behalf of Taranaki Regional Council

A D McLay

# Discharge Permit Pursuant to the Resource Management Act 1991 a resource consent is hereby granted by the Taranaki Regional Council

Name of Trustpower Limited Consent Holder: Private Bag 12023

Tauranga 3143

Decision Date: 19 September 2001

Commencement Date: 19 September 2001

**Conditions of Consent** 

Consent Granted: To discharge up to 55,000 litres/second of hydroelectric

power generation water, during adverse weather conditions, via spillways and lake drainage valves from Lake Ratapiko into the Mako Stream a tributary of the Makino Stream in the

Waitara catchment

Expiry Date: 1 June 2022

Site Location: Lake Ratapiko / Mako Stream, Ratapiko Road, Ratapiko,

Inglewood

Grid Reference (NZTM) 1715023E-5659165N

Catchment: Waitara

Tributary: Makino

Mako

- a) That on receipt of a requirement from the Chief Executive, Taranaki Regional Council the consent holder shall, within the time specified in the requirement, supply the information required relating to the exercise of this consent.
- b) That unless it is otherwise specified in the conditions of this consent, compliance with any monitoring requirement imposed by this consent must be at the consent holder's own expense.
- c) That the consent holder shall pay to the Council all required administrative charges fixed by the Council pursuant to section 36 in relation to:
  - i) the administration, monitoring and supervision of this consent; and
  - ii) charges authorised by regulations.

- 1. That the consent holder shall, within 6 months of the granting of this consent, prepare a contingency plan for the purpose of managing the discharge so as to avoid or minimise damage to property downstream. The contingency plan shall include reporting the exercise of the consent.
- 2. That the consent holder shall exercise the consent in accordance with the contingency plan.
- 3. That the consent holder and staff of the Taranaki Regional Council shall meet as appropriate, and at least once per year, with interested submitters to the consent, to discuss any matter relating to the exercise of this resource consent, particularly the monitoring programme design, implementation and interpretation, in order to facilitate ongoing consultation.
- 4. That the consent holder may apply to the Taranaki Regional Council for a change or cancellation of the conditions of their consent, in accordance with section 127(1)(a) of the Resource Management Act 1991, to take account of operational requirements or the results of the monitoring, provided that such application may not be made more than once in any twelve month period.

# Consent 5084-1

5. That the Taranaki Regional Council may review any or all of the conditions of this consent, pursuant to section 128 of the Resource Management Act 1991, by giving notice of review during the month of June 2001, June 2003, June 2009 and/or June 2015, for the purpose of ensuring that the conditions are adequate to deal with any significant adverse effects on the environment arising from the exercise of this consent, which were either not foreseen at the time the application was considered or which it was not appropriate to deal with at the time.

Transferred at Stratford on 31 October 2016

For and on behalf of Taranaki Regional Council

A D McLay

# Land Use Consent Pursuant to the Resource Management Act 1991 a resource consent is hereby granted by the Taranaki Regional Council

Name of Trustpower Limited Consent Holder: Private Bag 12023

Tauranga 3143

Decision Date: 19 September 2001

Commencement Date: 19 September 2001

**Conditions of Consent** 

Consent Granted: To disturb the bed of Lake Ratapiko in the Waitara

catchment for maintenance and repairs associated with

hydroelectric power generation purposes

Expiry Date: 1 June 2022

Site Location: Lake Ratapiko, Ratapiko Road Ratapiko, Inglewood

Grid Reference (NZTM) 1714723E-5659565N

Catchment: Waitara

Tributary: Lake Ratapiko

- a) That on receipt of a requirement from the Chief Executive, Taranaki Regional Council the consent holder shall, within the time specified in the requirement, supply the information required relating to the exercise of this consent.
- b) That unless it is otherwise specified in the conditions of this consent, compliance with any monitoring requirement imposed by this consent must be at the consent holder's own expense.
- c) That the consent holder shall pay to the Council all required administrative charges fixed by the Council pursuant to section 36 in relation to:
  - i) the administration, monitoring and supervision of this consent; and
  - ii) charges authorised by regulations.

- 1. That the consent holder shall notify the Taranaki Regional Council at least 48 hours prior to the commencement of any disturbance activities.
- 2. That the consent holder shall at all times adopt the best practicable option, as defined in section 2 of the Resource Management Act 1991, to prevent or minimise any actual or potential effect on the environment arising from any disturbance activities.
- 3. That the consent holder and staff of the Taranaki Regional Council shall meet as appropriate, and at least once per year, with interested submitters to the consent, to discuss any matter relating to the exercise of this resource consent, particularly the monitoring programme design, implementation and interpretation, in order to facilitate ongoing consultation.
- 4. That the consent holder may apply to the Taranaki Regional Council for a change or cancellation of the conditions of their consent, in accordance with section 127(1)(a) of the Resource Management Act 1991, to take account of operational requirements or the results of the monitoring, provided that such application may not be made more than once in any twelve month period.

# Consent 5085-1

5. That the Taranaki Regional Council may review any or all of the conditions of this consent, pursuant to section 128 of the Resource Management Act 1991, by giving notice of review during the month of June 2001, June 2003, June 2009 and/or June 2015, for the purpose of ensuring that the conditions are adequate to deal with any significant adverse effects on the environment arising from the exercise of this consent, which were either not foreseen at the time the application was considered or which it was not appropriate to deal with at the time.

Transferred at Stratford on 31 October 2016

For and on behalf of Taranaki Regional Council

A D McLay

# Land Use Consent Pursuant to the Resource Management Act 1991 a resource consent is hereby granted by the Taranaki Regional Council

Name of Trustpower Limited

Consent Holder: Private Bag 12023

Tauranga 3143

Decision Date: 19 September 2001

Commencement Date: 19 September 2001

**Conditions of Consent** 

Consent Granted: To erect, place, use and maintain various structures in, on

and over the bed of Lake Ratapiko in the Waitara catchment

for hydroelectric power generation purposes

Expiry Date: 1 June 2022

Site Location: Lake Ratapiko, Ratapiko Road, Ratapiko, Inglewood

Grid Reference (NZTM) 1714723E-5659565N

Catchment: Waitara

Tributary: Lake Ratapiko

- a) That on receipt of a requirement from the Chief Executive, Taranaki Regional Council the consent holder shall, within the time specified in the requirement, supply the information required relating to the exercise of this consent.
- b) That unless it is otherwise specified in the conditions of this consent, compliance with any monitoring requirement imposed by this consent must be at the consent holder's own expense.
- c) That the consent holder shall pay to the Council all required administrative charges fixed by the Council pursuant to section 36 in relation to:
  - i) the administration, monitoring and supervision of this consent; and
  - ii) charges authorised by regulations.

- 1. That the consent holder shall maintain the penstock intake screens with spaces no larger than 30 mm in order to minimise eel and fish entrapment.
- 2. That the consent holder shall install, maintain and operate a light barrier, within 6 months of the granting of this consent, for the purpose of diverting fish from the penstock intake screens.
- 3. That the consent holder shall, within 1 month of the granting of this consent, install and survey a stage board in the lake, for the purpose of providing a visual check on lake water levels, to the satisfaction of the Chief Executive.
- 4. That the consent holder shall, within 13 months of the granting of this consent, upgrade the Ratapiko Road causeway, so as not to restrict the flow of water between the two parts of Lake Ratapiko, for the purpose of avoiding flooding land adjoining the race.
- 5. That the consent holder may apply to the Taranaki Regional Council for a change or cancellation of the conditions of this consent in accordance with section 127(1)(a) of the Resource Management Act 1991, to take account of operational requirements, or the results of monitoring, or to assess the appropriateness of condition 4, provided that such application may not be made more than once in any twelve month period.
- 6. That the consent holder and staff of the Taranaki Regional Council shall meet as appropriate, and at least once per year, with interested submitters to the consent, to discuss any matter relating to the exercise of this resource consent, particularly the monitoring programme design, implementation and interpretation, in order to facilitate ongoing consultation.

# Consent 5086-1

7. That the Taranaki Regional Council may review any or all of the conditions of this consent, pursuant to section 128 of the Resource Management Act 1991, by giving notice of review during the month of June 2001, June 2003, June 2009 and/or June 2015, for the purpose of ensuring that the conditions are adequate to deal with any significant adverse effects on the environment arising from the exercise of this consent, which were either not foreseen at the time the application was considered or which it was not appropriate to deal with at the time.

Transferred at Stratford on 31 October 2016

For and on behalf of Taranaki Regional Council

A D McLay

# Water Permit Pursuant to the Resource Management Act 1991 a resource consent is hereby granted by the Taranaki Regional Council

Name of Trustpower Limited Consent Holder: Private Bag 12023

Tauranga 3143

Decision Date: 19 September 2001

Commencement Date: 19 September 2001

# **Conditions of Consent**

Consent Granted: To take and use up to 7787 litres/second of water from Lake

Ratapiko in the Waitara catchment for hydroelectric power

generation purposes

Expiry Date: 1 June 2022

Site Location: Lake Ratapiko, Ratapiko Road, Ratapiko, Inglewood

Grid Reference (NZTM) 1716522E-5659566N

Catchment: Waitara

Tributary: Lake Ratapiko

- a) That on receipt of a requirement from the Chief Executive, Taranaki Regional Council the consent holder shall, within the time specified in the requirement, supply the information required relating to the exercise of this consent.
- b) That unless it is otherwise specified in the conditions of this consent, compliance with any monitoring requirement imposed by this consent must be at the consent holder's own expense.
- c) That the consent holder shall pay to the Council all required administrative charges fixed by the Council pursuant to section 36 in relation to:
  - i) the administration, monitoring and supervision of this consent; and
  - ii) charges authorised by regulations.

- 1. That the consent holder shall ensure that a minimum lake water level of 194 metres above mean sea level is retained at all times, except during periods of maintenance, for the purpose of maintaining aquatic habitat.
- 2. That the consent holder shall, for lake maintenance purposes, draw the level of Lake Ratapiko down gradually, over a 7-day period, in order to avoid or minimise fish stranding, and shall notify the Taranaki Regional Council and Fish and Game New Zealand at the commencement of the draw down period.
- 3. That the consent holder shall ensure that the maximum level, under normal operating conditions, of Lake Ratapiko does not exceed 198.7 metres above mean sea level.
- 4. That the consent holder shall manage lake levels so as to avoid or minimise the potential for the flooding of land adjoining the lake and race attributable to the activities of the consent holder.
- 5. That the consent holder and staff of the Taranaki Regional Council shall meet as appropriate, and at least once per year, with interested submitters to the consent, to discuss any matter relating to the exercise of this resource consent, particularly the monitoring programme design, implementation and interpretation, in order to facilitate ongoing consultation.
- 6. That the consent holder may apply to the Taranaki Regional Council for a change or cancellation of the conditions of their consent, in accordance with section 127(1)(a) of the Resource Management Act 1991, to take account of operational requirements or the results of the monitoring, provided that such application may not be made more than once in any twelve month period.

## Consent 5087-1

7. That the Taranaki Regional Council may review any or all of the conditions of this consent, pursuant to section 128 of the Resource Management Act 1991, by giving notice of review during the month of June 2001, June 2003, June 2009 and/or June 2015, for the purpose of ensuring that the conditions are adequate to deal with any significant adverse effects on the environment arising from the exercise of this consent, which were either not foreseen at the time the application was considered or which it was not appropriate to deal with at the time.

Transferred at Stratford on 31 October 2016

For and on behalf of Taranaki Regional Council

\_\_\_\_\_

A D McLay

# Discharge Permit Pursuant to the Resource Management Act 1991 a resource consent is hereby granted by the Taranaki Regional Council

Name of Trustpower Limited Consent Holder: Private Bag 12023

Tauranga 3143

Decision Date: 19 September 2001

Commencement Date: 19 September 2001

**Conditions of Consent** 

Consent Granted: To discharge up to 2000 litres/second of water from the

surge chamber of the Motukawa hydroelectric power station during maintenance periods into an unnamed tributary of the

Makara Stream in the Waitara catchment

Expiry Date: 1 June 2022

Site Location: Motukawa HEP Station, Motukawa Road, Ratapiko,

Inglewood

Grid Reference (NZTM) 1718421E-5661167N

Catchment: Waitara

Tributary: Makara

- a) That on receipt of a requirement from the Chief Executive, Taranaki Regional Council the consent holder shall, within the time specified in the requirement, supply the information required relating to the exercise of this consent.
- b) That unless it is otherwise specified in the conditions of this consent, compliance with any monitoring requirement imposed by this consent must be at the consent holder's own expense.
- c) That the consent holder shall pay to the Council all required administrative charges fixed by the Council pursuant to section 36 in relation to:
  - i) the administration, monitoring and supervision of this consent; and
  - ii) charges authorised by regulations.

- 1. That the consent holder shall, within 6 months of the granting of this consent, prepare a contingency plan for the purpose of managing the discharge so as to avoid or minimise the potential for damage to property downstream.
- 2. The consent holder shall exercise the consent in accordance with the contingency plan.
- 3. That the consent holder shall notify the Taranaki Regional Council at least 48 hours prior to the discharge and shall adopt the best practicable option, as defined in section 2 of the Resource Management Act 1991, to prevent or minimise any actual or likely effect on the environment arising from the discharge.
- 4. That the consent holder and staff of the Taranaki Regional Council shall meet as appropriate, and at least once per year, with interested submitters to the consent, to discuss any matter relating to the exercise of this resource consent, particularly the monitoring programme design, implementation and interpretation, in order to facilitate ongoing consultation.
- 5. That the consent holder may apply to the Taranaki Regional Council for a change or cancellation of the conditions of their consent, in accordance with section 127(1)(a) of the Resource Management Act 1991, to take account of operational requirements or the results of the monitoring, provided that such application may not be made more than once in any twelve month period.

# Consent 5088-1

6. That the Taranaki Regional Council may review any or all of the conditions of this consent, pursuant to section 128 of the Resource Management Act 1991, by giving notice of review during the month of June 2001, June 2003, June 2009 and/or June 2015, for the purpose of ensuring that the conditions are adequate to deal with any significant adverse effects on the environment arising from the exercise of this consent, which were either not foreseen at the time the application was considered or which it was not appropriate to deal with at the time.

Transferred at Stratford on 31 October 2016

For and on behalf of Taranaki Regional Council

A D McLay

# Water Permit Pursuant to the Resource Management Act 1991 a resource consent is hereby granted by the Taranaki Regional Council

Name of Trustpower Limited Consent Holder: Private Bag 12023

Tauranga 3143

Decision Date: 7 December 2005

Commencement Date: 7 December 2005

**Conditions of Consent** 

Consent Granted: To take and use water from the Mangaotea Stream, a

tributary of the Manganui River in the Waitara catchment, for

hydroelectric power generation purposes

Expiry Date: 1 June 2022

Site Location: Downstream of Mangaotea Aquaduct, Mangaotea Road,

Ratapiko,

Grid Reference (NZTM) 1712760E-5658335N

Catchment: Waitara

Tributary: Manganui

Mangaotea

- a) On receipt of a requirement from the Chief Executive, Taranaki Regional Council the consent holder shall, within the time specified in the requirement, supply the information required relating to the exercise of this consent.
- b) Unless it is otherwise specified in the conditions of this consent, compliance with any monitoring requirement imposed by this consent must be at the consent holder's own expense.
- c) The consent holder shall pay to the Council all required administrative charges fixed by the Council pursuant to section 36 in relation to:
  - i) the administration, monitoring and supervision of this consent; and
  - ii) charges authorised by regulations.

- 1. The exercise of this consent shall be undertaken generally in accordance with the documentation submitted in support of application 3051. In the case of any contradiction between the documentation submitted in support of application 3051 and the conditions of this consent, the conditions of this consent shall prevail.
- 2. The consent holder shall notify the Chief Executive, Taranaki Regional Council, in writing at least seven days prior to the exercise of this consent.
- 3. The volume of water abstracted shall not exceed 38,880 cubic metres per day at a rate not exceeding 450 litres per second.
- 4. For the first two years following the exercise of this consent the abstraction authorised by this consent shall cease when the flow in the Mangaotea Stream immediately downstream of the confluence with the Little Mangaotea Stream located at Q19: 227-201 (GPS E2622779 N6220149) is equal to or less than 94 litres per second. If at this site flows are greater than 94 litres per second, the abstraction shall cease when the flow in the Mangaotea Stream immediately downstream of the abstraction point (GPS E2622836 N6220071) is equal to or less than 35 L/s.
- 5. Two years after the exercise of this consent, and following assessment of monitoring conducted as per special conditions 8, if a review of the residual flows detailed in special condition 4 is required (as per condition 9), residual flows shall be based on 55% of the median flow immediately downstream of the confluence with the Little Mangaotea Stream, and at the point of abstraction shall be 35 L/s or mean annual low flow whichever is higher.

- 6. That if a flushing flow (defined as three times the median flow) has not occurred within a continuous period of 20 days, the consent holder shall cease abstraction for 8 hours during the next naturally occurring flushing flow, so as to enhance water quality downstream of the abstraction point.
- 7. Prior to the operation of this consent, the consent holder shall install and operate measuring devices capable of measuring, at a minimum of 15 minute intervals the:
  - abstraction rate of water from the Mangaotea Stream;
  - residual flow in the Mangaotea Stream immediately downstream of the abstraction point; and
  - flow downstream of the confluence with the Little Mangaotea Stream;

and shall make records of such measurements available to the Chief Executive, Taranaki Regional Council, at three monthly intervals.

- 8. In the first two years following the exercise of this consent, a monitoring programme designed in consultation with submitters and the Taranaki Regional Council, shall be commissioned and implemented by the consent holder to determine hydrological and ecological effects on the Mangaotea Stream and Manganui River downstream of the Mangaotea Stream confluence, and whether the residual flow is appropriate. Following the completion of monitoring, the consent holder shall forward the report(s) of these investigations to the Taranaki Regional Council and submitters within 6 weeks.
- 9. In accordance with section 128 of the Resource Management Act 1991, the Taranaki Regional Council may review the conditions of this consent if, after the completion of the residual flow monitoring and ecological assessments, two years following the exercise of this consent, and in consultation with submitters, it is found that the residual flow and/or flow regime is not appropriate.
- 10. That the consent holder and staff of the Taranaki Regional Council shall meet as appropriate and at least once per year, with interested submitters to the consent, to discuss any matter relating to the exercise of this resource consent, particularly the monitoring programme design, implementation and interpretation, in order to facilitate ongoing consultation.
- 11. This consent shall lapse on the expiry of ten years after the date of issue of this consent, unless the consent is given effect to before the end of that period or the Taranaki Regional Council fixes a longer period pursuant to section 125(1)(b) of the Resource Management Act 1991.

## Consent 6381-1

12. In accordance with section 128 and section 129 of the Resource Management Act 1991, the Taranaki Regional Council may serve notice of its intention to review, amend, delete or add to the conditions of this resource consent by giving notice of review during the month of June 2007 and/or June 2009 and/or June 2015, for the purpose of ensuring that the conditions are adequate to deal with any adverse effects on the environment arising from the exercise of this resource consent, which were either not foreseen at the time the application was considered or which it was not appropriate to deal with at the time.

Transferred at Stratford on 31 October 2016

For and on behalf of Taranaki Regional Council

A D McLay

# Water Permit Pursuant to the Resource Management Act 1991 a resource consent is hereby granted by the Taranaki Regional Council

Name of Trustpower Limited Consent Holder: Private Bag 12023

Tauranga 3143

Decision Date: 7 December 2005

Commencement Date: 7 December 2005

# **Conditions of Consent**

Consent Granted: To impound water behind a temporary dam within the

Mangaotea Stream a tributary of the Manganui River in the Waitara catchment, for the purposes of constructing a water intake structure for hydroelectric power generation purposes

Expiry Date: 1 June 2022

Site Location: Downstream of Mangaotea Aquaduct, Mangaotea Road,

Ratapiko

Grid Reference (NZTM) 1712760E-5658335N

Catchment: Waitara

Tributary: Manganui

Mangaotea

- a) On receipt of a requirement from the Chief Executive, Taranaki Regional Council the consent holder shall, within the time specified in the requirement, supply the information required relating to the exercise of this consent.
- b) Unless it is otherwise specified in the conditions of this consent, compliance with any monitoring requirement imposed by this consent must be at the consent holder's own expense.
- c) The consent holder shall pay to the Council all required administrative charges fixed by the Council pursuant to section 36 in relation to:
  - i) the administration, monitoring and supervision of this consent; and
  - ii) charges authorised by regulations.

- 1. The exercise of this consent shall be undertaken generally in accordance with the documentation submitted in support of application 3052. In the case of any contradiction between the documentation submitted in support of application 3052 and the conditions of this consent, the conditions of this consent shall prevail.
- 2. The consent holder shall notify the Chief Executive, Taranaki Regional Council, in writing at least 14 days prior to the exercise of this consent and then 48 hours upon completion of the activity.
- 3. The instream works authorised by this consent shall take place only between 1 November and 30 April inclusive, except where this requirement is waived in writing by the Chief Executive, Taranaki Regional Council.
- 4. The consent holder shall ensure that the area and volume of streambed disturbance shall, so far as practicable, be minimised and any areas which are disturbed shall, so far as practicable, be reinstated.
- 5. The diversion and impoundment which is the subject of this consent shall not obstruct fish passage.
- 6. This consent shall lapse on the expiry of ten years after the date of issue of this consent, unless the consent is given effect to before the end of that period or the Taranaki Regional Council fixes a longer period pursuant to section 125(1)(b) of the Resource Management Act 1991.

## Consent 6382-1

7. In accordance with section 128 and section 129 of the Resource Management Act 1991, the Taranaki Regional Council may serve notice of its intention to review, amend, delete or add to the conditions of this resource consent by giving notice of review during the month of June 2007 and/or June 2009 and/or June 2015, for the purpose of ensuring that the conditions are adequate to deal with any adverse effects on the environment arising from the exercise of this resource consent, which were either not foreseen at the time the application was considered or which it was not appropriate to deal with at the time.

Transferred at Stratford on 31 October 2016

For and on behalf of Taranaki Regional Council

A D McLay

# Water Permit Pursuant to the Resource Management Act 1991 a resource consent is hereby granted by the Taranaki Regional Council

Name of Trustpower Limited Consent Holder: Private Bag 12023

Tauranga 3143

Decision Date: 7 December 2005

Commencement Date: 7 December 2005

# **Conditions of Consent**

Consent Granted: To divert water around a temporary dam within the

Mangaotea Stream, a tributary of the Manganui River in the Waitara catchment, for the purposes of constructing a water intake structure for hydroelectric power generation purposes

Expiry Date: 1 June 2022

Site Location: Downstream of Mangaotea Aquaduct, Mangaotea Road,

Ratapiko

Grid Reference (NZTM) 1712760E-5658335N

Catchment: Waitara

Tributary: Manganui

Mangaotea

- a) On receipt of a requirement from the Chief Executive, Taranaki Regional Council the consent holder shall, within the time specified in the requirement, supply the information required relating to the exercise of this consent.
- b) Unless it is otherwise specified in the conditions of this consent, compliance with any monitoring requirement imposed by this consent must be at the consent holder's own expense.
- c) The consent holder shall pay to the Council all required administrative charges fixed by the Council pursuant to section 36 in relation to:
  - i) the administration, monitoring and supervision of this consent; and
  - ii) charges authorised by regulations.

- 1. The exercise of this consent shall be undertaken generally in accordance with the documentation submitted in support of application 3053. In the case of any contradiction between the documentation submitted in support of application 3053 and the conditions of this consent, the conditions of this consent shall prevail.
- 2. The consent holder shall notify the Chief Executive, Taranaki Regional Council, in writing at least 14 days prior to the exercise of this consent and then 48 hours upon completion of the activity.
- 3. The consent holder shall notify the Chief Executive, Taranaki Regional Council, in writing at least 48 hours prior to the commencement and upon completion of the initial activity and again at least 48 hours prior to and upon completion of any subsequent maintenance works which would involve disturbance of or deposition to the riverbed or discharges to water.
- 4. The instream works authorised by this consent shall take place only between 1 November and 30 April inclusive, except where this requirement is waived in writing by the Chief Executive, Taranaki Regional Council.
- 5. The consent holder shall ensure that the area and volume of streambed disturbance shall, so far as practicable, be minimised and any areas which are disturbed shall, so far as practicable, be reinstated.
- 6. The diversion and impoundment which is the subject of this consent shall not obstruct fish passage.
- 7. This consent shall lapse on the expiry of ten years after the date of issue of this consent, unless the consent is given effect to before the end of that period or the Taranaki Regional Council fixes a longer period pursuant to section 125(1)(b) of the Resource Management Act 1991.

### Consent 6383-1

8. In accordance with section 128 and section 129 of the Resource Management Act 1991, the Taranaki Regional Council may serve notice of its intention to review, amend, delete or add to the conditions of this resource consent by giving notice of review during the month of June 2007 and/or June 2009 and/or June 2015, for the purpose of ensuring that the conditions are adequate to deal with any adverse effects on the environment arising from the exercise of this resource consent, which were either not foreseen at the time the application was considered or which it was not appropriate to deal with at the time.

Transferred at Stratford on 31 October 2016

For and on behalf of Taranaki Regional Council

\_\_\_\_\_

A D McLay

**Director - Resource Management** 

## Land Use Consent Pursuant to the Resource Management Act 1991 a resource consent is hereby granted by the Taranaki Regional Council

Name of Trustpower Limited Consent Holder: Private Bag 12023

Tauranga 3143

Decision Date: 7 December 2005

Commencement Date: 7 December 2005

### **Conditions of Consent**

Consent Granted: To erect, place and maintain a temporary dam within the

Mangaotea Stream, a tributary of the Manganui River in the Waitara catchment, for the purposes of constructing a water intake structure for hydroelectric power generation purposes

Expiry Date: 1 June 2022

Site Location: Downstream of Mangaotea Aquaduct, Mangaotea Road,

Ratapiko

Grid Reference (NZTM) 1712760E-5658335N

Catchment: Waitara

Tributary: Manganui

Mangaotea

For General, Standard and Special conditions pertaining to this consent please see reverse side of this document

- a) On receipt of a requirement from the Chief Executive, Taranaki Regional Council the consent holder shall, within the time specified in the requirement, supply the information required relating to the exercise of this consent.
- b) Unless it is otherwise specified in the conditions of this consent, compliance with any monitoring requirement imposed by this consent must be at the consent holder's own expense.
- c) The consent holder shall pay to the Council all required administrative charges fixed by the Council pursuant to section 36 in relation to:
  - i) the administration, monitoring and supervision of this consent; and
  - ii) charges authorised by regulations.

### **Special conditions**

- 1. The consent holder shall at all times adopt the best practicable option, as defined in section 2 of the Resource Management Act 1991, to prevent or minimise any adverse effects on the environment from the exercise of this resource consent.
- 2. The exercise of this consent shall be undertaken generally in accordance with the documentation submitted in support of application 3054. In the case of any contradiction between the documentation submitted in support of application 3054 and the conditions of this consent, the conditions of this consent shall prevail.
- 3. The consent holder shall notify the Chief Executive, Taranaki Regional Council, in writing at least 14 days prior to the exercise of this consent and then 48 hours upon completion of the initial activity, and again at least 48 hours prior to and upon completion of any subsequent maintenance works which would involve disturbance of or deposition to the riverbed or discharges to water.
- 4. The instream works authorised by this consent shall take place only between 1 November and 30 April inclusive, except where this requirement is waived in writing by the Chief Executive, Taranaki Regional Council.
- 5. The consent holder shall ensure that the area and volume of streambed disturbance shall, so far as practicable, be minimised and any areas which are disturbed shall, so far as practicable, be reinstated.
- 6. The diversion and impoundment which is the subject of this consent shall not obstruct fish passage.
- 7. This consent shall lapse on the expiry of ten years after the date of issue of this consent, unless the consent is given effect to before the end of that period or the Taranaki Regional Council fixes a longer period pursuant to section 125(1)(b) of the Resource Management Act 1991.

### Consent 6384-1

8. In accordance with section 128 and section 129 of the Resource Management Act 1991, the Taranaki Regional Council may serve notice of its intention to review, amend, delete or add to the conditions of this resource consent by giving notice of review during the month of June 2007 and/or June 2009 and/or June 2015, for the purpose of ensuring that the conditions are adequate to deal with any adverse effects on the environment arising from the exercise of this resource consent, which were either not foreseen at the time the application was considered or which it was not appropriate to deal with at the time.

Transferred at Stratford on 31 October 2016

For and on behalf of Taranaki Regional Council

\_\_\_\_\_\_

A D McLay

**Director - Resource Management** 

## Land Use Consent Pursuant to the Resource Management Act 1991 a resource consent is hereby granted by the Taranaki Regional Council

Name of

Consent Holder:

Trustpower Limited Private Bag 12023

Tauranga 3143

**Decision Date** 

(Change):

9 February 2007

Commencement Date

(Change):

9 February 2007

(Granted Date: 7 December 2005)

### **Conditions of Consent**

Consent Granted: To erect, place and maintain an intake structure including

pumps in the bed of the Mangaotea Stream for the purposes

of abstracting water for hydroelectric power generation

purposes

Expiry Date: 1 June 2022

Site Location: Downstream of Mangaotea Aqueduct, Mangaotea Road,

Ratapiko

Grid Reference (NZTM) 1712760E-5658335N

Catchment: Waitara

Tributary Manganui

Mangotea

For General, Standard and Special conditions pertaining to this consent please see reverse side of this document

- a) On receipt of a requirement from the Chief Executive, Taranaki Regional Council the consent holder shall, within the time specified in the requirement, supply the information required relating to the exercise of this consent.
- b) Unless it is otherwise specified in the conditions of this consent, compliance with any monitoring requirement imposed by this consent must be at the consent holder's own expense.
- c) The consent holder shall pay to the Council all required administrative charges fixed by the Council pursuant to section 36 in relation to:
  - i) the administration, monitoring and supervision of this consent; and
  - ii) charges authorised by regulations.

### **Special conditions**

### Condition 1 - unchanged

1. The consent holder shall at all times adopt the best practicable option, as defined in section 2 of the Resource Management Act 1991, to prevent or minimise any adverse effects on the environment from the exercise of this resource consent.

### Condition 2 - changed

2. The exercise of this consent shall be undertaken generally in accordance with the documentation submitted in support of applications 3055 & 4338. In the case of any contradiction between the documentation submitted in support of applications 3055 & 4338 and the conditions of this consent, the conditions of this consent shall prevail.

### Conditions 3 – 10 – unchanged

- 3. The consent holder shall notify the Chief Executive, Taranaki Regional Council, in writing at least 14 days prior to the exercise of this consent and then 48 hours upon completion of the initial activity, and again at least 48 hours prior to and upon completion of any subsequent maintenance works which would involve disturbance of or deposition to the streambed or discharges to water.
- 4. The instream works authorised by this consent shall take place only between 1 November and 30 April inclusive, except where this requirement is waived in writing by the Chief Executive, Taranaki Regional Council.
- 5. The consent holder shall ensure that the area and volume of streambed disturbance shall, so far as practicable, be minimised and any areas which are disturbed shall, so far as practicable, be reinstated.
- 6. The structure which is the subject of this consent shall not obstruct fish passage.

### Consent 6385-1

- 7. The consent holder shall ensure that the intake is appropriately screened to avoid the entrapment of freshwater fauna.
- 8. The structure[s] authorised by this consent shall be removed and the area reinstated, if and when the structure[s] are no longer required. The consent holder shall notify the Taranaki Regional Council at least 48 hours prior to structure[s] removal and reinstatement.
- 9. This consent shall lapse on the expiry of ten years after the date of issue of this consent, unless the consent is given effect to before the end of that period or the Taranaki Regional Council fixes a longer period pursuant to section 125(1)(b) of the Resource Management Act 1991.
- 10. In accordance with section 128 and section 129 of the Resource Management Act 1991, the Taranaki Regional Council may serve notice of its intention to review, amend, delete or add to the conditions of this resource consent by giving notice of review during the month of June 2007 and/or June 2009 and/or June 2015, for the purpose of ensuring that the conditions are adequate to deal with any adverse effects on the environment arising from the exercise of this resource consent, which were either not foreseen at the time the application was considered or which it was not appropriate to deal with at the time.

Transferred at Stratford on 31 October 2016

For and on behalf of Taranaki Regional Council

A DAVI

A D McLay

**Director - Resource Management** 

### Land Use Consent Pursuant to the Resource Management Act 1991 a resource consent is hereby granted by the Taranaki Regional Council

Name of Trustpower Limited Consent Holder: Private Bag 12023

Tauranga 3143

Decision Date: 7 December 2005

Commencement Date: 7 December 2005

### **Conditions of Consent**

Consent Granted: To disturb and modify the bed and banks of the Mangaotea

Stream, a tributary of the Manganui River in the Waitara catchment, associated with the construction of an intake structure for hydroelectric power generation purposes

Expiry Date: 1 June 2022

Site Location: Downstream of Mangaotea Aquaduct, Mangaotea Road,

Ratapiko

Grid Reference (NZTM) 1712760E-5658335N

Catchment: Waitara

Tributary: Manganui

Mangaotea

For General, Standard and Special conditions pertaining to this consent please see reverse side of this document

- a) On receipt of a requirement from the Chief Executive, Taranaki Regional Council the consent holder shall, within the time specified in the requirement, supply the information required relating to the exercise of this consent.
- b) Unless it is otherwise specified in the conditions of this consent, compliance with any monitoring requirement imposed by this consent must be at the consent holder's own expense.
- c) The consent holder shall pay to the Council all required administrative charges fixed by the Council pursuant to section 36 in relation to:
  - i) the administration, monitoring and supervision of this consent; and
  - ii) charges authorised by regulations.

### **Special conditions**

- 1. The consent holder shall at all times adopt the best practicable option, as defined in section 2 of the Resource Management Act 1991, to prevent or minimise any adverse effects on the environment from the exercise of this resource consent.
- 2. The exercise of this consent shall be undertaken generally in accordance with the documentation submitted in support of application 3056. In the case of any contradiction between the documentation submitted in support of application 3056 and the conditions of this consent, the conditions of this consent shall prevail.
- 3. The consent holder shall notify the Chief Executive, Taranaki Regional Council, in writing at least 14 days prior to the exercise of this consent and then 48 hours upon completion of the initial activity, and again at least 48 hours prior to and upon completion of any subsequent maintenance works which would involve disturbance of or deposition to the riverbed or discharges to water.
- 4. The instream works authorised by this consent shall take place only between 1 November and 30 April inclusive, except where this requirement is waived in writing by the Chief Executive, Taranaki Regional Council.
- 5. The consent holder shall ensure that the area and volume of riverbed disturbance shall, so far as practicable, be minimised and any areas which are disturbed shall, so far as practicable, be reinstated.
- 6. The streambed works which are the subject of this consent shall not obstruct fish passage.
- 7. This consent shall lapse on the expiry of ten years after the date of issue of this consent, unless the consent is given effect to before the end of that period or the Taranaki Regional Council fixes a longer period pursuant to section 125(1)(b) of the Resource Management Act 1991.

### Consent 6386-1

8. In accordance with section 128 and section 129 of the Resource Management Act 1991, the Taranaki Regional Council may serve notice of its intention to review, amend, delete or add to the conditions of this resource consent by giving notice of review during the month of June 2007 and/or June 2009 and/or June 2015, for the purpose of ensuring that the conditions are adequate to deal with any adverse effects on the environment arising from the exercise of this resource consent, which were either not foreseen at the time the application was considered or which it was not appropriate to deal with at the time.

Transferred at Stratford on 31 October 2016

For and on behalf of Taranaki Regional Council

A D MoL ov

A D McLay

**Director - Resource Management** 

### Discharge Permit Pursuant to the Resource Management Act 1991 a resource consent is hereby granted by the Taranaki Regional Council

Name of Trustpower Limited Consent Holder: Private Bag 12023

Tauranga 3143

Decision Date: 7 December 2005

Commencement Date: 7 December 2005

### **Conditions of Consent**

Consent Granted: To discharge sediments from earthworks into the

Mangaotea Stream, a tributary of the Manganui River in the Waitara catchment, associated with the construction of an

intake structure, for hydroelectric power generation

purposes

Expiry Date: 1 June 2022

Site Location: Downstream of Mangaotea Aquaduct, Mangaotea Road,

Ratapiko

Grid Reference (NZTM) 1712760E-5658335N

Catchment: Waitara

Tributary: Manganui

Mangaotea

For General, Standard and Special conditions pertaining to this consent please see reverse side of this document

- a) On receipt of a requirement from the Chief Executive, Taranaki Regional Council the consent holder shall, within the time specified in the requirement, supply the information required relating to the exercise of this consent.
- b) Unless it is otherwise specified in the conditions of this consent, compliance with any monitoring requirement imposed by this consent must be at the consent holder's own expense.
- c) The consent holder shall pay to the Council all required administrative charges fixed by the Council pursuant to section 36 in relation to:
  - i) the administration, monitoring and supervision of this consent; and
  - ii) charges authorised by regulations.

### **Special conditions**

- 1. The consent holder shall at all times adopt the best practicable option, as defined in section 2 of the Resource Management Act 1991, to prevent or minimise any adverse effects on the environment from the exercise of this resource consent.
- 2. The exercise of this consent shall be undertaken generally in accordance with the documentation submitted in support of application 3057. In the case of any contradiction between the documentation submitted in support of application 3057 and the conditions of this consent, the conditions of this consent shall prevail.
- 3. The consent holder shall notify the Chief Executive, Taranaki Regional Council in writing at least 14 days prior to the commencement and upon completion of the initial installation and again at least 48 hours prior to and upon completion of any subsequent maintenance works which would involve disturbance of or deposition to the streambed or discharges to water.
- 4. Prior to the exercise of this consent, the consent holder shall provide for the written approval of the Chief Executive, Taranaki Regional Council, a site erosion and sediment control management plan.
- 5. The instream works authorised by this consent shall take place only between 1 November and 30 April inclusive, except where this requirement is waived in writing by the Chief Executive, Taranaki Regional Council.
- 6. After allowing for reasonable mixing, being a mixing zone extending seven times the width of the stream at the point of discharge, the discharge shall not give rise to any of the following effects in the stream:
  - a) the production of any conspicuous oil or grease films, scums or foams, or floatable or suspended materials;
  - b) any conspicuous change in the colour or visual clarity;
  - c) any emission of objectionable odour;
  - d) the rendering of fresh water unsuitable for consumption by farm animals;
  - e) any significant adverse effects on aquatic life.

### Consent 6387-1

- 7. All earthwork areas shall be stabilised vegetatively or otherwise as soon as is practicable immediately following completion of soil disturbance activities, and all areas disturbed shall be reinstated, to the satisfaction of the Chief Executive, Taranaki Regional Council.
- 8. This consent shall lapse on the expiry of ten years after the date of issue of this consent, unless the consent is given effect to before the end of that period or the Taranaki Regional Council fixes a longer period pursuant to section 125(1)(b) of the Resource Management Act 1991.
- 9. In accordance with section 128 and section 129 of the Resource Management Act 1991, the Taranaki Regional Council may serve notice of its intention to review, amend, delete or add to the conditions of this resource consent by giving notice of review during the month of June 2007 and/or June 2009 and/or June 2015, for the purpose of ensuring that the conditions are adequate to deal with any adverse effects on the environment arising from the exercise of this resource consent, which were either not foreseen at the time the application was considered or which it was not appropriate to deal with at the time.

Transferred at Stratford on 31 October 2016

For and on behalf of Taranaki Regional Council

\_\_\_\_\_

A D McLay

**Director - Resource Management** 

### Water Permit Pursuant to the Resource Management Act 1991 a resource consent is hereby granted by the Taranaki Regional Council

Name of

Consent Holder:

TrustPower Limited Private Bag 12023

**TAURANGA** 

**Consent Granted** 

Date:

27 July 2004

### **Conditions of Consent**

Consent Granted: To divert and use water in the Motukawa Race for

hydroelectric power generation purposes at or about GR:

Q19:228-200

Expiry Date: 1 June 2022

Review Date(s): June 2009, June 2015

Site Location: Motukawa Race, Mangaotea Road, Ratapiko

Legal Description: Subdivision 2-3 Sec 2 Blk V Huiroa SD, Subdivision 1-2

Section 25 Blk VI Huiroa SD, and Subdivision 2-3 Section

27 Blk VI Huiroa SD

Catchment: Waitara

Tributary: Manganui

Lake Ratapiko Motukawa Race

- a) On receipt of a requirement from the Chief Executive, Taranaki Regional Council the consent holder shall, within the time specified in the requirement, supply the information required relating to the exercise of this consent.
- b) Unless it is otherwise specified in the conditions of this consent, compliance with any monitoring requirement imposed by this consent must be at the consent holder's own expense.
- c) The consent holder shall pay to the Council all required administrative charges fixed by the Council pursuant to section 36 in relation to:
  - i) the administration, monitoring and supervision of this consent; and
  - ii) charges authorised by regulations.

### **Special conditions**

- 1. The consent holder shall at all times adopt the best practicable option, as defined in section 2 of the Resource Management Act 1991, to prevent or minimise any adverse effects on the environment from the exercise of this resource consent.
- 2. The exercise of this consent shall be undertaken generally in accordance with the documentation submitted in support of application 3058. In the case of any contradiction between the documentation submitted in support of application 3058 and the conditions of this consent, the conditions of this consent shall prevail.
- 3. The consent holder shall notify the Chief Executive, Taranaki Regional Council, in writing at least seven days prior to the exercise of this consent.
- 4. This consent shall lapse on the expiry of ten years after the date of issue of this consent, unless the consent is given effect to before the end of that period or the Taranaki Regional Council fixes a longer period pursuant to section 125(1)(b) of the Resource Management Act 1991.
- 5. In accordance with section 128 and section 129 of the Resource Management Act 1991, the Taranaki Regional Council may serve notice of its intention to review, amend, delete or add to the conditions of this resource consent by giving notice of review during the month of June 2009 and/or June 2015, for the purpose of ensuring that the conditions are adequate to deal with any adverse effects on the environment arising from the exercise of this resource consent, which were either not foreseen at the time the application was considered or which it was not appropriate to deal with at the time.

Signed at Stratford on 27 July 2004
-------------------------------------

For and on behalf of Taranaki Regional Council

Director-Resource Management	

### Water Permit Pursuant to the Resource Management Act 1991 a resource consent is hereby granted by the Taranaki Regional Council

Name of Trustpower Limited Consent Holder: Private Bag 12023

Tauranga 3143

Decision Date: 27 July 2004

Commencement Date: 27 July 2004

### **Conditions of Consent**

Consent Granted: To divert and use water in the Motukawa Race for

hydroelectric power generation purposes

Expiry Date: 1 June 2022

Site Location: Motukawa Race, Mangaotea Road, Ratapiko, Inglewood

Grid Reference (NZTM) 1712726E-5658316N

Catchment: Waitara

Tributary: Manganui

Lake Ratapiko Motukawa Race

For General, Standard and Special conditions pertaining to this consent please see reverse side of this document

- a) On receipt of a requirement from the Chief Executive, Taranaki Regional Council the consent holder shall, within the time specified in the requirement, supply the information required relating to the exercise of this consent.
- b) Unless it is otherwise specified in the conditions of this consent, compliance with any monitoring requirement imposed by this consent must be at the consent holder's own expense.
- c) The consent holder shall pay to the Council all required administrative charges fixed by the Council pursuant to section 36 in relation to:
  - i) the administration, monitoring and supervision of this consent; and
  - ii) charges authorised by regulations.

### **Special conditions**

- 1. The consent holder shall at all times adopt the best practicable option, as defined in section 2 of the Resource Management Act 1991, to prevent or minimise any adverse effects on the environment from the exercise of this resource consent.
- 2. The exercise of this consent shall be undertaken generally in accordance with the documentation submitted in support of application 3058. In the case of any contradiction between the documentation submitted in support of application 3058 and the conditions of this consent, the conditions of this consent shall prevail.
- 3. The consent holder shall notify the Chief Executive, Taranaki Regional Council, in writing at least seven days prior to the exercise of this consent.
- 4. This consent shall lapse on the expiry of ten years after the date of issue of this consent, unless the consent is given effect to before the end of that period or the Taranaki Regional Council fixes a longer period pursuant to section 125(1)(b) of the Resource Management Act 1991.

### Consent 6388-1

5. In accordance with section 128 and section 129 of the Resource Management Act 1991, the Taranaki Regional Council may serve notice of its intention to review, amend, delete or add to the conditions of this resource consent by giving notice of review during the month of June 2009 and/or June 2015, for the purpose of ensuring that the conditions are adequate to deal with any adverse effects on the environment arising from the exercise of this resource consent, which were either not foreseen at the time the application was considered or which it was not appropriate to deal with at the time.

Transferred at Stratford on 31 October 2016

For and on behalf of Taranaki Regional Council

A D McLay

**Director - Resource Management** 

## Water Permit Pursuant to the Resource Management Act 1991 a resource consent is hereby granted by the Taranaki Regional Council

Name of

Consent Holder:

Trustpower Limited Private Bag 12023

Tauranga 3143

**Decision Date** 

(Change):

23 June 2006

Commencement Date

(Change):

23 June 2006 (Granted Date: 27 July 2004)

### **Conditions of Consent**

Consent Granted: To impound water behind a dam on the Motukawa Race

for hydroelectric power generation purposes

Expiry Date: 1 June 2022

Site Location: Motukawa Race, Mangaotea Road, Ratapiko, Inglewood

Grid Reference (NZTM) 1712726E-5658316N

Catchment: Waitara

Tributary: Manganui

Lake Ratapiko Motukawa Race

For General, Standard and Special conditions pertaining to this consent please see reverse side of this document

- a) On receipt of a requirement from the Chief Executive, Taranaki Regional Council the consent holder shall, within the time specified in the requirement, supply the information required relating to the exercise of this consent.
- b) Unless it is otherwise specified in the conditions of this consent, compliance with any monitoring requirement imposed by this consent must be at the consent holder's own expense.
- c) The consent holder shall pay to the Council all required administrative charges fixed by the Council pursuant to section 36 in relation to:
  - i) the administration, monitoring and supervision of this consent; and
  - ii) charges authorised by regulations.

### **Special conditions**

### Condition 1 - unchanged

1. The consent holder shall at all times adopt the best practicable option, as defined in section 2 of the Resource Management Act 1991, to prevent or minimise any adverse effects on the environment from the exercise of this resource consent.

### Condition 2 – changed

2. The exercise of this consent shall be undertaken generally in accordance with the documentation submitted in support of application 3060 and 4257. In the case of any contradiction between the documentation submitted in support of application 3060, 4257, and the conditions of this consent, the conditions of this consent shall prevail.

### Conditions 3 to 6 – unchanged

- 3. The consent holder shall notify the Chief Executive, Taranaki Regional Council, and Fish and Game New Zealand [Taranaki Region], in writing at least 14 days prior to the construction of the dam and turbine unit in the Motukawa Race.
- 4. The consent holder shall ensure that the intake is appropriately screened to avoid the entrapment of freshwater fauna.

- 5. The consent holder shall, on three occasions during November to February each year, cease generation from the turbine unit and open the bypass valve for 12 hours in order to enable trout to pass through the dam.
- 6. The consent holder shall monitor the effectiveness of the bypass valve as a fish passage device for the first six [6] bypass events, and shall provide monitoring data to the Chief Executive, Taranaki Regional Council, and Fish and Game New Zealand [Taranaki Region], as soon as practicable after the sixth monitoring event. Monitoring shall include:
  - (a) A visual inspection of the section of the Motukawa Race from the outlet of Coxhead Tunnel to the dam site prior to the first six [6] bypass events in order to determine whether trout are accumulating in the head pond; and
  - (b) A survey of trout in the 100 metre section of the Motukawa Race downstream of the dam, prior to and immediately following the completion of each of the first six [6] bypass events.

### Condition 7 - changed

7. In accordance with section 128 of the Resource Management Act 1991, the Taranaki Regional Council may review the conditions of this consent if, after the completion of the first six [6] bypass events, the monitoring shows that a significant number of trout accumulate in the generator head pond and are not being passed by the bypass valve, or there are a significant number of trout mortalities caused by passage through the turbine.

### Conditions 8 to 10 - unchanged

8. The consent holder shall manage the water in the race so as to avoid or minimise the potential for flooding of adjacent farmland attributable to the activities of the consent holder by ensuring a maximum race water level [metres], above mean sea-level of:

```
205.20 at Coxhead's Bridge [GR Q20:219 198];
199.30 upstream of Mangaotea Road culvert [GR Q19:227 201];
199.25 at the Mangaotea Aqueduct [GR Q19:228 201]; and
199.15 at Berryman's Bridge [GR Q9:239-213].
```

9. This consent shall lapse on the expiry of ten years after the date of issue of this consent, unless the consent is given effect to before the end of that period or the Taranaki Regional Council fixes a longer period pursuant to section 125(1)(b) of the Resource Management Act 1991.

### Consent 6390-1

10. In accordance with section 128 and section 129 of the Resource Management Act 1991, the Taranaki Regional Council may serve notice of its intention to review, amend, delete or add to the conditions of this resource consent by giving notice of review during the month of June 2009 and/or June 2015, for the purpose of ensuring that the conditions are adequate to deal with any adverse effects on the environment arising from the exercise of this resource consent, which were either not foreseen at the time the application was considered or which it was not appropriate to deal with at the time.

Transferred at Stratford on 31 October 2016

For and on behalf of Taranaki Regional Council

A D McLay

**Director - Resource Management** 

### Discharge Permit Pursuant to the Resource Management Act 1991 a resource consent is hereby granted by the Taranaki Regional Council

Name of

Consent Holder:

TrustPower Limited Private Bag 12023

**TAURANGA** 

**Consent Granted** 

Date:

27 July 2004

### **Conditions of Consent**

Consent Granted: To discharge sediment during earthworks associated with

the construction of a generator structure into the Motukawa

Race at or about GR: Q19:228-200

Expiry Date: 1 June 2022

Review Date(s): June 2009, June 2015

Site Location: Motukawa Race, Mangaotea Road, Ratapiko

Legal Description: Subdivision 2-3 Sec 2 Blk V Huiroa SD, Subdivision 1-2

Section 25 Blk VI Huiroa SD, and Subdivision 2-3 Section

27 Blk VI Huiroa SD

Catchment: Waitara

Tributary: Manganui

Lake Ratapiko Motukawa Race

- a) On receipt of a requirement from the Chief Executive, Taranaki Regional Council the consent holder shall, within the time specified in the requirement, supply the information required relating to the exercise of this consent.
- b) Unless it is otherwise specified in the conditions of this consent, compliance with any monitoring requirement imposed by this consent must be at the consent holder's own expense.
- c) The consent holder shall pay to the Council all required administrative charges fixed by the Council pursuant to section 36 in relation to:
  - i) the administration, monitoring and supervision of this consent; and
  - ii) charges authorised by regulations.

### **Special conditions**

- 1. The consent holder shall at all times adopt the best practicable option, as defined in section 2 of the Resource Management Act 1991, to prevent or minimise any adverse effects on the environment from the exercise of this resource consent.
- 2. The exercise of this consent shall be undertaken generally in accordance with the documentation submitted in support of application 3061. In the case of any contradiction between the documentation submitted in support of application 3061 and the conditions of this consent, the conditions of this consent shall prevail.
- 3. The consent holder shall notify the Chief Executive, Taranaki Regional Council in writing at least 48 hours prior to the commencement and upon completion of the initial installation and again at least 48 hours prior to and upon completion of any subsequent maintenance works which would involve disturbance of or deposition to the river bed or discharges to water.
- 4. Prior to the exercise of this consent, the consent holder shall provide for the written approval of the Chief Executive, Taranaki Regional Council, a site erosion and sediment control management plan.
- 5. After allowing for reasonable mixing, being a mixing zone extending seven times the width of the surface water body at the point of discharge, the discharge shall not give rise to any of the following effects in any surface water body:
  - a) the production of any conspicuous oil or grease films, scums or foams, or floatable or suspended materials;
  - b) any conspicuous change in the colour or visual clarity;
  - c) any emission of objectionable odour;
  - d) the rendering of fresh water unsuitable for consumption by farm animals;
  - e) any significant adverse effects on aquatic life.
- 6. All earthwork areas shall be stabilised vegetatively or otherwise as soon as is practicable immediately following completion of soil disturbance activities to the satisfaction of the Chief Executive, Taranaki Regional Council.

### Consent 6391-1

- 7. This consent shall lapse on the expiry of ten years after the date of issue of this consent, unless the consent is given effect to before the end of that period or the Taranaki Regional Council fixes a longer period pursuant to section 125(1)(b) of the Resource Management Act 1991.
- 8. In accordance with section 128 and section 129 of the Resource Management Act 1991, the Taranaki Regional Council may serve notice of its intention to review, amend, delete or add to the conditions of this resource consent by giving notice of review during the month of June 2009 and/or June 2015, for the purpose of ensuring that the conditions are adequate to deal with any adverse effects on the environment arising from the exercise of this resource consent, which were either not foreseen at the time the application was considered or which it was not appropriate to deal with at the time.

Signed at Stratford on 27 July 2004

For and on behalf of Taranaki Regional Council	
Ç	
Director-Resource Management	

# Appendix II Biomonitoring reports

To Job Manager, Bart Jansma

From Environmental Scientists, Katie Blakemore and Bart Jansma

Report No KB065

**Doc No** 2117377

Date 4 September 2018

### Biomonitoring of the Manganui River in relation to the Tariki Road diversion weir for the Motukawa H.E.P. scheme, March 2018 Introduction

This was the only scheduled biomonitoring survey relating to the Motukawa HEP scheme for the 2017-2018 monitoring year. Reports presenting the results from surveys performed since the 2001-2002 monitoring year are presented in the references in this report. The purpose of this monitoring is to assess the impact the abstraction from the Manganui River has on the macroinvertebrate communities of the river. With regards to the current survey, the scheme was operating normally, but flows had been variable in the two months prior, with a small spate occurring six days prior to this survey. The river had naturally overtopped the weir on a number of occasions in the two month period preceding this survey (Figure 1).

The resource consents for this scheme were renewed in September 2001. Work was completed on the new fish pass at the weir prior to the November 2002 survey and the majority of the 400 l/s residual flow required by consent 3369 is provided through this pass. The remainder of the residual flow (approx. 100 l/s) has continued to be released down the old fish pass.

### **Methods**

The standard '400 ml kick-sampling' technique was used to collect streambed macroinvertebrates from four sites in the Manganui River (Table 1, Figure 2) on 6 March 2018, 13 days after flows in excess of three and seven times the median flow. This 'kick-sampling' technique is very similar to Protocol C1 (hard-bottomed, semi-quantitative) of the New Zealand Macroinvertebrate Working Group (NZMWG) protocols for macroinvertebrate samples in wadeable streams (Stark et al, 2001).

Due to the high, more natural flows during the 2010 survey, the usual riffle area sampled at site 5 was no longer suitable. Consequently, the nearest suitable riffle area was sampled, being approximately 150m further upstream, and this has now become a permanent change.

Samples were preserved with Kahle's Fluid for later sorting and identification under a stereomicroscope according to Taranaki Regional Council methodology using protocol P1 of NZMWG protocols for sampling macroinvertebrates in wadeable streams (Stark et al. 2001). Macroinvertebrate taxa found in each sample were recorded as:

R (rare) = less than 5 individuals; C (common) = 5-19 individuals;

A (abundant) = estimated 20-99 individuals; VA (very abundant) = estimated 100-499 individuals; XA (extremely abundant) = estimated 500 individuals or more.

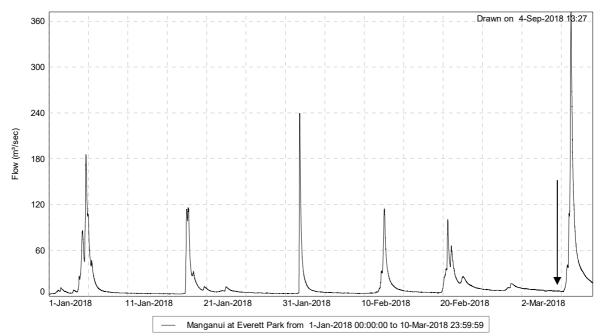


Figure 1 The flow (cubic meters per second) in the Manganui River downstream of the Tariki diversion weir, between 1 Jan 2018 and 10 March 2018. The arrow indicates the time of sampling.

Stark (1985) developed a scoring system for macroinvertebrate taxa according to their sensitivity to organic pollution in stony New Zealand streams. Highly 'sensitive' taxa were assigned the highest scores of 9 or 10, while the most 'tolerant' forms scored 1. Sensitivity scores for certain taxa have been modified in accordance with Taranaki experience. By averaging the scores obtained from a list of taxa taken from one site and multiplying by a scaling factor of 20, a Macroinvertebrate Community Index (MCI) value was obtained. The MCI is a measure of the overall sensitivity of macroinvertebrate communities to the effects of organic pollution. Communities that are more 'sensitive' inhabit less polluted waterways.

Table 1 Biomonitoring sites in the Manganui River in relation to the Motukawa HEP scheme

Site No.	Site code	Map reference	Location
2	MGN000300	Q20: 201 196	400 m upstream of weir (upstream of Tariki Road)
4	MGN000320	Q19: 203 203	300 m downstream of weir
5	MGN000360	Q19: 216 206	1700 m downstream of weir
6	MGN000375	Q19: 209 206	2300 m downstream of Tariki weir

However, the establishment of lengthy historical records of taxa richness, community composition and MCI scores may be useful in assessing trends in the 'health' of macroinvertebrate communities associated with rivers and streams subject to environmental perturbations such as those caused by HEP abstractions.

A semi-quantitative MCI value (SQMCI<sub>s</sub>) has also been calculated for the taxa present at each site by multiplying each taxon score by a loading factor (related to its abundance), totalling these products, and dividing by the sum of the loading factors (Stark, 1998 & 1999). The loading factors were 1 for rare (R), 5 for common (C), 20 for abundant (A), 100 for very abundant (VA) and 500 for extremely abundant (XA). Unlike the MCI, the SQMCI<sub>s</sub> is not multiplied by a scaling factor of 20, so that its corresponding values range from 0 to 10.



Figure 2 Biological monitoring sites in the Manganui River in relation to the Motukawa Power Scheme

### Results and discussion

At the time of this afternoon survey, all sites had a moderate, swift, clear and uncoloured flow. Water temperatures are provided in Table 2.

The substrate at all sites comprised predominantly gravel, cobbles and boulders, with some sand present also. Upstream of the weir, algal mats were only present in patches, with algal filaments patchy on the streambed. Downstream of the weir, periphyton mats were slippery at sites 4 and 5, and patchy at site 6, while filaments were present in patches at all downstream sites.

Table 2 Selected environmental parameters monitored on 6 March 2018 in relation to the Motukawa HEP scheme

Site no.	Site code	Time of sampling (NZST)	Water temperature (°C)
2	MGN000300	1405	19.7
4	MGN000320	1330	19.5
5	MGN000360	1250	19.6
6	MGN000375	1215	19.6

### Macroinvertebrate communities

A summary of the results from previous macroinvertebrate surveys performed in the Manganui River in relation to the Motukawa HEP scheme is presented in Table 3, together with current results (which are presented in full in Table 4).

Table 3 Summary of previous numbers of taxa and MCI values recorded in surveys performed in the Manganui River in relation to the Motukawa HEP water abstraction, together with current results

Site N		Numbers of taxa			MCI values			SQMCI <sub>S</sub> values			
	N	Median	Range	Current survey	Median	Range	Current survey	N	Median	Range	Current survey
2	41	24	12-35	22	101	86-116	106	25	3.8	2.3-7.0	4.9
4	40	26	14-34	26	104	85-123	99	25	5.3	2.7-7.4	5.0
5	37	24	16-32	20	96	79-119	89	25	4.5	2.2-7.5	5.6
6	23	24	19-30	21	102	81-123	96	23	4.3	2.0-7.4	5.7

### Site 2 - upstream of weir (MGN000300)

Twenty-two taxa were recorded at this site, upstream of the Tariki weir. This was two taxa less than the median of numbers recorded by all previous surveys (Table 3). The presence of four 'highly sensitive' taxa was indicative of good preceding physicochemical water quality. The community was characterised by one 'highly sensitive' taxon (mayfly (*Deleatidium*), four 'moderately sensitive' taxa (mayflies (*Austroclima* and *Coloburiscus*), dobsonfly (*Archichauliodes*) and cranefly (*Aphrophila*), and three 'tolerant' taxa (free-living caddisfly (*Hydropsyche-Aoteapsyche*) and midge larvae (orthoclads and Tanytarsini). The numerical dominance of the 'highly sensitive' mayfly *Deleatidium* was also indicative of good preceding physicochemical water quality conditions, but was balanced somewhat by the very abundant free-living

caddisfly Hydropsyche-Aoteapsyche and midge Orthocladiinae, resulting in a  $SQMCI_S$  score of 4.9 units. This was significantly higher than the median  $SQMCI_S$  for this site (Stark, 1998), but slightly less than that recorded at this site in the previous survey. Overall, this result reflects the high water quality and habitat conditions at this control site, despite the summer flow conditions at the time.

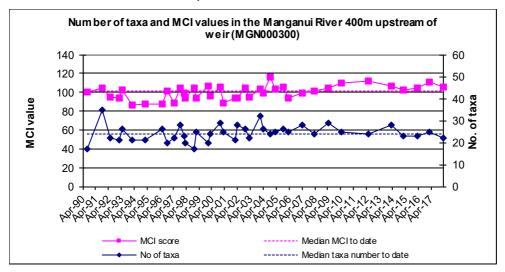


Figure 3 Number of taxa and MCI values since 1990 for the Manganui River upstream of the Tariki weir

The MCI value (106) was not significantly higher than the long-term median (Stark, 1998) (Table 3, Figure 3) and was due to the proportion of 'sensitive' taxa in the community (59% of richness). The score was a non-significant nine units higher than the predicted score (97 units) for this site 22.0 km downstream of the National Park boundary (Stark and Fowles, 2009). Prior to 2006, results indicated that this site exhibited a strong seasonal pattern, with higher MCI scores in spring than in summer. Seasonal changes are no longer apparent, with the cessation of spring sampling after 2006.

Table 4 Macroinvertebrate fauna of the Manganui River in relation to Motukawa H.E.P scheme sampled on 6 March 2018

	Site Number	MCI	2	4	5	6
Taxa List	Site Code		MGN000300	MGN000320	MGN000360	MGN000375
	Sample Number	score	FWB18158	FWB18159	FWB18160	FWB18161
NEMERTEA	Nemertea	3	С	R	R	R
NEMATODA	Nematoda	3	R	R	-	-
ANNELIDA (WORMS)	Oligochaeta	1	-	С	Α	R
MOLLUSCA	Latia	5	-	С	-	-
	Potamopyrgus	4	R	С	R	R
EPHEMEROPTERA (MAYFLIES)	Austroclima	7	Α	Α	С	С
	Coloburiscus	7	Α	С	С	С
	Deleatidium	8	VA	A	VA	VA
	Nesameletus	9	-	R	-	R
	Zephlebia group	7	-	-	R	-
PLECOPTERA (STONEFLIES)	Zelandoperla	8	-	R	-	-
HEMIPTERA (BUGS)	Sigara	3	-	-	R	-
COLEOPTERA (BEETLES)	Elmidae	6	С	VA	VA	А
	Hydraenidae	8	R	-	-	R
MEGALOPTERA (DOBSONFLIES)	Archichauliodes	7	Α	С	A	Α
TRICHOPTERA (CADDISFLIES)	Hydropsyche (Aoteapsyche)	4	VA	VA	A	Α
	Costachorema	7	R	-	-	-
	Hydrobiosis	5	С	С	A	С
	Neurochorema	6	-	-	-	R
	Beraeoptera	8	R	С	-	-
	Olinga	9	R	R	-	-
	Oxyethira	2	-	С	R	С
	Pycnocentria	7	R	-	-	-
	Pycnocentrodes	5	С	A	A	С
DIPTERA (TRUE FLIES)	Aphrophila	5	VA	Α	Α	VA
	Eriopterini	5	-	С	-	-
	Maoridiamesa	3	С	R	-	-
	Orthocladiinae	2	VA	Α	А	Α
	Tanytarsini	3	A	Α	A	Α
	Empididae	3	-	-	R	R
	Muscidae	3	R	R	-	R
	Austrosimulium	3	R	R	R	С
	Tanyderidae	4	-	R	С	-
	No	of taxa	22	26	20	21
		MCI	106	99	89	96
SQMCIs			4.9	5.0	5.6	5.7
	EF	PT (taxa)	10	10	7	8
	%EF	PT (taxa)	45	38	35	38
'Tolerant' taxa	'Moderately sensitive' taxa			'Highly sensitiv	e' taxa	

### Site 4 - 300m d/s of weir (MGN000320)

A community richness of twenty-six taxa was found at this site, 300 metres downstream of the hydro weir. This richness was equal to the long-term median number of taxa previously found at this site and four taxa more than that recorded at site 2 upstream of the weir (Table 3). The proportion of 'sensitive' taxa (54% of richness) at this site was also similar to that recorded at the upstream site, and resulted in a similar MCI score of 99 units, which was five units less than the long-term median for this site. Summer MCI scores appear to be relatively stable at this site, with scores recorded since 2009, prior to this survey, ranging from only 105-113 units. This may be attributable to the flow regulation in this reach (and a consequently reduced frequency of flood flows), resulting in more stable communities. However, the lowered score in the current year may result from elevated water temperatures in this reach, with water temperatures

downstream of the weir reaching 28.0°C in the weeks preceding this survey (although this is recorded further downstream at site 6), which is the highest water temperature recorded since 2009, and is 2°C higher than was recorded upstream of the weir.

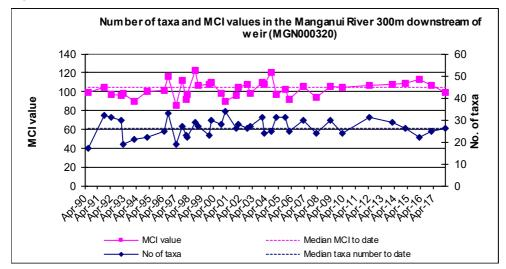


Figure 4 Number of taxa and MCI values since 1990 for the Manganui River 300m downstream of the Tariki weir

The community was characterised by one 'highly sensitive' taxon (mayfly (*Deleatidium*)), four 'moderately sensitive' taxa (mayfly (*Austroclima*), elmid beetles, caddisfly (*Pycnocentrodes*) and *Aphrophila* cranefly); and three 'tolerant' taxa (caddisfly (*Hydropsyche-Aoteapsyche*) and orthoclad and Tanytarsini midge larvae). The recorded SQMCI<sub>s</sub> score of 5.0 units was similar to the long-term median for this site, but was a significant 1.8 unit decrease from the preceding survey, primarily due to a slight decrease in the number of 'sensitive' taxa, and reduced abundance of the 'highly sensitive' *Deleatidium* mayfly. Nonetheless, eight taxa were present in abundance, and the fact that five of these abundant taxa are recognised as 'sensitive' taxa reflects good preceding physicochemical water quality conditions.

### Site 5 - 1.7km d/s of weir (MGN000360)

A moderate community richness of twenty taxa was recorded at this site, 1.7 kilometres downstream of the Tariki weir. This was four taxa fewer than the median and a substantial twelve taxa fewer than the previous survey, which recorded the maximum taxa richness at this site to date (Table 3, Figure 4). A MCI score of 89 units was recorded, seven units lower than the long term median for this site, and within the range previously recorded. This was similar to that recorded at site 4. The results from the past few surveys at this site shows that there is some variability in MCI scores at this site over time (Figure 4), and that this variation does not appear to have a clear relationship with any environmental variables.

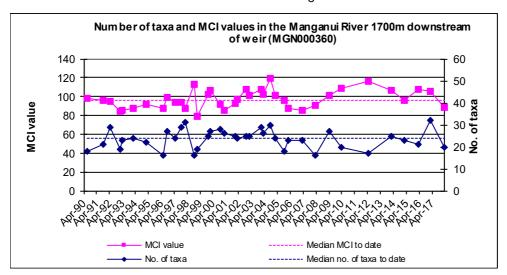


Figure 5 Number of taxa and MCI values since 1990 for the Manganui River 1700m downstream of the Tariki weir

These results, which are not significantly below median, continue the trend of above median values, a trend which had generally been maintained since the implementation of the 400 L/s residual flow (Figure 5), probably reflecting the effects of improved habitat provided by the increased residual flow downstream of the weir. This site had previously been affected by iron-oxide smothering of the substrate, which had been a feature of the habitat and survey results prior to the release of the increased residual flow. The current survey did not note any such smothering.

The dominant taxa at this site included one 'highly sensitive' taxon (mayfly (*Deleatidium*)), five 'moderately sensitive' taxa (elmid beetles, dobsonfly (*Archichauliodes*), caddisfly (*Hydrobiosis* and *Pycnocentrodes*), and cranefly (*Aphrophila*)) and four 'tolerant' taxa (worms (Oligochaeta), net spinning caddisfly (*Hydropsyche-Aoteapsyche*) and midge larvae (orthoclads and tanytarsids)), similar to the number of taxa recorded in abundance in the previous survey. Similar to sites 2 upstream, the numerical dominance of 'moderately sensitive' taxa resulted in the moderate SQMCI<sub>s</sub> score of 5.6 units at site 5, which was significant 1.1 unit higher than the median for this site (Stark, 1998). This is a good result, reflecting the relatively frequent flushing flows that preceded this survey.

### Site 6 - 2.3km d/s of weir (MGN000375)

A moderate richness of twenty-one taxa was recorded at this site, 2.3 kilometres downstream of the weir. This was similar to the median richness recorded from the 23 previous surveys at this site (Table 3).

A moderate proportion (48% of richness) of the community were 'tolerant' taxa (Table 5), and the presence of three 'highly sensitive' taxa (one in abundance) was indicative of good preceding physicochemical water quality. The community was characterised by one 'highly sensitive taxon (mayfly (*Deleatidium*)), three 'moderately sensitive' taxa (elmid beetles, dobsonfly (Archichauliodes), and *Aphrophila* cranefly) and three 'tolerant' taxa (net building caddisfly (*Hydropsyche-Aoteapsyche*) and midge larvae (orthoclad and Tanytarsini)).

Two taxa exhibited a significant change in numerical abundance from site 5 to site 6, with two 'tolerant' taxa reducing in abundance. When the community is considered as a whole, these are relatively subtle changes, and resulted in a SQMCI<sub>S</sub> score that was very similar, at 5.7 units. In terms of this site, this represents a very good SQMCI<sub>S</sub> score, being 1.4 units higher than the long-term median, a statistically significant result (Stark, 1998).

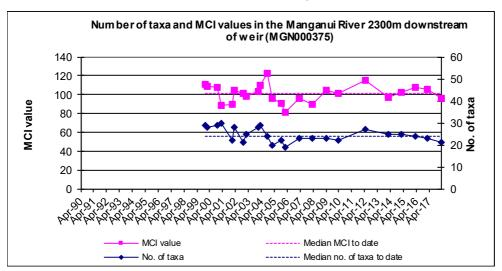


Figure 6 Number of taxa and MCI values since 1999 for the Manganui River 2300m downstream of the Tariki weir

The MCI score for this site (96 units) was slightly higher than that recorded at site 5, and not significantly lower than that recorded at sites 2 and 4, reflecting the proportion of 'sensitive' taxa in the community (52%). This MCI score was non-significantly lower than the median for this site, and that recorded in the previous survey (Figure 5). These results suggest no significant deterioration from that recorded at site 2, which is a promising result, as the water temperature would be expected to increase with distance from the weir. Unlike in previous surveys, the algal piercing caddisfly *Oxyethira* did not increase in abundance at this site, suggesting that the degree of algal growth at this site was less extensive than previous years, also a likely reflection of the preceding flow conditions.

### **Summary and Conclusions**

The Council's standard 'kick-sampling' technique was used at four established sites to collect streambed macroinvertebrates from the Manganui River. Samples were processed to provide number of taxa (richness), MCI and SQMCI<sub>S</sub> scores for each site.

The MCI is a measure of the overall sensitivity of the macroinvertebrate community to the effects of organic pollution in stony streams. It is based on the presence/absence of taxa with varying degrees of sensitivity to environmental conditions. The SQMCI<sub>S</sub> takes into account taxa abundances as well as sensitivity to pollution. It may indicate subtle changes in communities, and therefore be the more relevant index if non-organic impacts are occurring. Significant differences in either the MCI or the SQMCI<sub>S</sub> between sites indicate the degree of adverse effects (if any) of the discharges being monitored.

With regards to the current survey conducted on 6 March 2018, flows had been variable in the two months prior, with a small spate occurring six days prior to this survey. The river had naturally overtopped the weir on a number of occasions in the two-month period preceding this survey.

This survey recorded taxonomic richness (number of taxa) similar to the median numbers of taxa previously recorded at these sites. MCI values showed a general decrease in a downstream direction, with the highest MCI score recorded at site 2. The lowest MCI score was recorded at site 5, and was significantly lower than that at site 2. Previous surveys generally found MCI values to steadily decrease in a downstream direction, and this was attributed to changes in habitat downstream (including increased water temperatures and algal growth), associated with the reduction in flow downstream of the weir. The fact that the current survey recorded some deterioration, though not statistically significant, is a positive indication that the impacts of the diversion were not as severe as expected during this summer low flow period. This may reflect the

effects of the relatively frequent flushing flows that occurred over the two months prior. The current survey recorded warm temperatures (around 19 °C), and patchy or slippery growths of periphyton mats and filaments at all downstream sites. The upstream sites also supported patchy growths, but they were not as extensive. Under a residual flow regime, such prolific growths may not be flushed away by floods on a regular basis, as might happen under a more natural flow regime and they can become particularly prolific under lengthy periods of stable low flow conditions. Such proliferations were not as apparent during the current survey, reflecting the frequent flushing flows that occurred during the start of 2018.

There were no significant changes in invertebrate abundance noted between sites 5 and 6, although there were a number noted between site 2 and all sites downstream of the weir, and also between sites 4 and 5. These changes are primarily related to differences in habitat, and not considered reflective of a change in water quality at this site. Previous surveys have noted some significant changes in abundance related to the slight increase in algal biomass observed downstream of the weir. Overall, the current survey indicated that the habitat limitation that appeared to be present in some previous surveys (especially at site 5) was no longer present. This conclusion is also supported by the moderate taxa richnesses recorded downstream of the weir.

In general, all sites were dominated by similar taxa, despite the summer low flow conditions. Only subtle changes in abundance were noted, reflecting a change in periphyton biomass and site specific habitat conditions, although there was little impact on the SQMCl<sub>S</sub> scores, with a trend of increasing SQMCl<sub>S</sub> in a downstream direction, and all downstream sites recording an SQMCl<sub>S</sub> score higher than that recorded upstream of the weir. This is in contrast to most previous surveys, which tended to record the SQMCl<sub>S</sub> scores reducing gradually in a downstream direction. All sites contained moderate proportions of 'sensitive' taxa, and the communities downstream of the abstraction weir were more generally dominated by these 'sensitive' taxa, which was in contrast to most previous survey results, which usually found 'tolerant' taxa to be generally dominant. Overall, the SQMCl<sub>S</sub> scores at these downstream sites were similar to or above historical median scores recorded for these sites.

The presence of a number of 'highly sensitive' taxa at all sites indicated generally good preceding physicochemical water quality, although individual abundances within these taxa tended to vary across sites. *Deleatidium* mayflies, considered 'highly sensitive', were well represented at all sites. MCI scores indicated that the stream communities were of good or fair 'health', while the SQMCI<sub>S</sub> scores were representative of fair or good water quality also (Stark & Maxted, 2007). All MCI scores were similar to respective medians, while SQMCI<sub>S</sub> scores were similar to or significantly higher than their respective medians. This is an encouraging result, as the higher temperatures usually experienced in the residual flow reach, would be expected to reduce these scores.

Since the new residual flow has been operating, some improvement in communities have been observed particularly at site 5, 1.7 km downstream of the weir, where MCl values have generally been above the historical median. The habitat at this site prior to the establishment of the new residual flow was generally poor due to smothering by iron oxide deposits, which has been significantly reduced since the new residual flow has been implemented. This result was repeated in the current survey, with the MCl score at site 5 being a non-significant seven units lower than the median, and the SQMCl<sub>S</sub> score a statistically significant 1.1 units higher than the median. The overall improvement in macroinvertebrate communities at this site is likely to have been a direct result of the increased residual flow, although there also appears to be a general overall improvement in the catchment, as demonstrated at site 2, upstream of the affected reach. However, as in previous summer surveys, elevated water temperatures and more dense periphyton cover have affected macroinvertebrate communities of the residual flow reach.

When the results for each site are compared over time, it is clear that the control site (site 2) is more stable in both taxa number and MCI score than recorded at the three downstream sites. This reflects the 'buffering'

effect of the higher flow upstream, which protects the community from extremes such as elevated temperatures. The reduced flow downstream of the weir does not provide as great a buffer and therefore there is more variation in the macroinvertebrate communities recorded at sites in the residual flow reach.

In terms of the current survey, it is considered that the communities of the residual flow reach represent what would be considered typical of a low flow community. The three downstream sites were in slightly poorer condition than during the previous survey. This is a reflection of the variable, spring-like flows which preceded the previous year's survey causing the macroinvertebrate community to be in better than typical health at that time. The results indicate that the MCI scores at these sites were similar to most previous surveys, while the SQMCI<sub>S</sub> scores varied when compared to their respective medians, with a significantly higher than median result recorded at sites 2 and 5, and a significantly lower than median result at site 6. Overall, the results indicate that the invertebrate community supported by a residual flow of 400 L/s, with regards to presence/absence of taxa, and their respective abundances, is not significantly different to that supported by natural flows. The principal difference between the two flows is that there is a greater amount of invertebrate habitat available under natural flow conditions due to the increased amount of wetted riverbed width.

### References

- Dunning KJ, 2002a: Biomonitoring of the Manganui River in relation to the Tariki Road diversion weir for the Motukawa H.E.P. scheme, January 2002. TRC report KD103.
- Dunning KJ, 2002b: Biomonitoring of the Manganui River in relation to the Tariki Road diversion weir for the Motukawa H.E.P. scheme, March 2002. TRC report KD115.
- Dunning KJ & Fowles CR, 2003: Biomonitoring of the Manganui River in relation to the Tariki Road diversion weir for the Motukawa HEP scheme, November 2002. TRC report CF283.
- Fowles CR & Colgan BG, 2004: Biomonitoring of the Manganui River in relation to the Tariki Road diversion weir for the Motukawa HEP scheme, January 2004. TRC report CF300.
- Fowles CR & Colgan BG, 2004a: Biomonitoring of the Manganui River in relation to the Tariki Road diversion weir for the Motukawa HEP scheme, March 2004. TRC report CF323.
- Fowles CR & Colgan BG, 2004b: Biomonitoring of the Manganui River in relation to the Tariki Road diversion weir for the Motukawa HEP scheme, October 2004. TRC report CF351.
- Fowles CR & Jansma B, 2008a: Biomonitoring of the Manganui River in relation to the Tariki Road diversion weir for the Motukawa HEP scheme, March 2007. TRC report CF452.
- Fowles CR & Jansma B, 2008b: Biomonitoring of the Manganui River in relation to the Tariki Road diversion weir for the Motukawa HEP scheme, March 2008. TRC report CF453.
- Hope KJ, 2005: Biomonitoring of the Manganui River in relation to the Tariki Road diversion weir for the Motukawa HEP scheme, February 2005. TRC report KH23.
- Hope KJ, 2005b: Biomonitoring of the Manganui River in relation to the Tariki Road diversion weir for the Motukawa HEP scheme, November 2005. TRC report KH063.
- Jansma B, 2006: Biomonitoring of the Manganui River in relation to the Tariki Road diversion weir for the Motukawa HEP scheme, February 2006. TRC report BJ006.
- Jansma B, 2009: Biomonitoring of the Manganui River in relation to the Tariki Road diversion weir for the Motukawa HEP scheme, April 2009. TRC report BJ061.
- Jansma B, 2010: Biomonitoring of the Manganui River in relation to the Tariki Road diversion weir for the Motukawa H.E.P. scheme, April 2010. TRC report BJ092.

- Jansma B, 2014: Biomonitoring of the Manganui River in relation to the Tariki Road diversion weir for the Motukawa H.E.P. scheme, May 2012. TRC report BJ243.
- Jansma B, 2014: Biomonitoring of the Manganui River in relation to the Tariki Road diversion weir for the Motukawa H.E.P. scheme, February 2014. TRC report BJ244.
- Jansma B, 2015: Biomonitoring of the Manganui River in relation to the Tariki Road diversion weir for the Motukawa H.E.P. scheme, February 2015. TRC report BJ265.
- Jansma B, 2016: Biomonitoring of the Manganui River in relation to the Tariki Road diversion weir for the Motukawa H.E.P. scheme, March 2016. TRC report BJ288.
- Moore SC and Fowles CR, 2003: Biomonitoring of the Manganui River in relation to the Tariki Road diversion weir for the Motukawa H.E.P. scheme, February 2003. TRC report CF283.
- Stark JD, 1985: A macroinvertebrate community index of water quality for stony streams. *Water and Soil* Miscellaneous Publication No. 87.
- Stark JD, 1998: SQMCI: a biotic index for freshwater macroinvertebrate coded abundance data. *New Zealand Journal of Marine and Freshwater Research 32(1)*: 55-66.
- Stark JD, 1999: An evaluation of Taranaki Regional Council's SQMCI biomonitoring index Cawthron Institute, Nelson. Cawthron Report No. 472.
- Stark JD, Boothroyd IKG, Harding JS, Maxted JR, Scarsbrook MR, 2001: Protocols for sampling macroinvertebrates in wadeable streams. New Zealand Macroinvertebrate Working Group Report No. 1. Prepared for the Ministry for the Environment. Sustainable Management Fund Project No. 5103. 57p.
- Stark JD and Maxted JR, 2007. A user guide for the macroinvertebrate community index. Cawthron Institute, Nelson. Cawthron Report No. 1166.
- Stark JD and Fowles CR, 2009: Relationships between MCI, site altitude, and distance from source for Taranaki ring plain stream. Prepared for Taranaki Regional Council. Stark Environmental Report No. 2009-01. 47p.
- TRC, 1999: Some statistics from the Taranaki Regional Council database (FWB) of macroinvertebrate surveys performed during the period from January 1980 to 31 December 1998. TRC Technical Report 99-17.