# TWN Limited Partnership Waihapa Production Station Monitoring Programme Annual Report 2018-2019

Technical Report 2019-47

ISSN: 1178-1467 (Online)

Document: 2370412 (Pdf)

Document: 2295597 (Word)

Taranaki Regional Council

Private Bag 713

**STRATFORD** 

February 2020

### **Executive summary**

TWN Limited Partnership (the Company) operates a petrochemical production station located on Bird Road at Stratford, in the Patea catchment. The Waihapa Production Station processes oil and gas from numerous associated wellsites. This report for the period July 2018 to June 2019 describes the monitoring programme implemented by the Taranaki Regional Council (the Council) to assess the Company's environmental and consent compliance performance during the period under review. The report also details the results of the monitoring undertaken and assesses the environmental effects of the Company's activities.

The Company holds three resource consents in relation to the Waihapa Production Station, which include a total of 41 conditions setting out the requirements that the Company must satisfy. The Company holds one consent to discharge treated impounded stormwater from the Waihapa Production Station into the Ngaere Stream and to discharge treated stormwater from perimeter drains to land where it may enter the Ngaere Stream, one consent to abstract water from the Ngaere Stream, and one consent to discharge emissions related to production activities into the air at the site.

# During the monitoring period, TWN Limited Partnership demonstrated an overall high level of environmental performance.

The Council's monitoring programme for the year under review included seven inspections, two biomonitoring surveys of receiving waters, and three ambient air quality surveys.

Stormwater system and receiving water inspections showed that discharges from the site at the time complied with consent conditions. Biological surveys of the receiving water showed that the discharges were not causing any adverse effects on the Ngaere Stream at the time of monitoring.

There were no adverse effects on the environment resulting from the exercise of the air discharge consent. Ambient air quality monitoring at the site showed that levels of carbon monoxide, combustible gases, PM<sub>10</sub> particulates, nitrogen oxides and the volatile organic compounds benzene, toluene, ethylbenzene and xylenes were all below levels of concern at the time of sampling. No offensive or objectionable odours were detected beyond the boundary during inspections and there were no complaints in relation to air emissions from the site.

During the year, the Company demonstrated an overall high level of both environmental performance and administrative compliance with the resource consents. There was one unauthorised incident recorded by the Council at the site, however this was associated with deep well injection and relates to other consents held by the Company that are covered in a separate report.

For reference, in the 2018-2019 year, consent holders were found to achieve a high level of environmental performance and compliance for 83% of the consents monitored through the Taranaki tailored monitoring programmes, while for another 13% of the consents, a good level of environmental performance and compliance was achieved.

In terms of overall environmental and compliance performance by the consent holder over the last several years, this report shows that the consent holder's performance remains at a high level.

This report includes recommendations for the 2019-2020 year.

## **Table of contents**

|   |     |              |                |  | Page |
|---|-----|--------------|----------------|--|------|
| 1 |     | Introduction | on             |  | 1    |
|   | 1.1 | Complia      | nce monitor    | ing programme reports and the Resource Management Act 1991 | 1    |
|   |     | 1.1.1        | Introduction   | on   | 1    |
|   |     | 1.1.2        | Structure c    | of this report   | 1    |
|   |     | 1.1.3        | The Resou      | rce Management Act 1991 and monitoring                     | 1    |
|   |     | 1.1.4        | Evaluation     | of environmental and administrative performance            | 2    |
|   | 1.2 | Process      | description    |  | 3    |
|   | 1.3 | Resource     | consents       |  | 4    |
|   |     | 1.3.1        | Waihapa P      | roduction Station  | 4    |
|   |     | 1.3.2        | Wellsite co    | nsents   | 5    |
|   | 1.4 | Monitor      | ng program     | me   | 7    |
|   |     | 1.4.1        | Introduction   | on   | 7    |
|   |     | 1.4.2        | Programm       | e liaison and management                                   | 7    |
|   |     | 1.4.3        | Site inspec    | tions  | 8    |
|   |     | 1.4.4        | Chemical s     | ampling  | 8    |
|   |     | 1.4.5        | Biomonito      | ring surveys   | 8    |
| 2 |     | Results      |                |  | 9    |
|   | 2.1 | Water        |                |  | 9    |
|   |     | 2.1.1        | Inspections    | 5  | 9    |
|   |     | 2.1.2        | Results of     | discharge monitoring                                       | 10   |
|   |     | 2.1.3        | Results of     | receiving environment monitoring                           | 10   |
|   |     | 2.1.4        | Summary o      | of water abstractions reported by TWNLP                    | 12   |
|   | 2.2 | Air          |                |  | 13   |
|   |     | 2.2.1        | Inspections    | 5  | 13   |
|   |     | 2.2.2        | Results of     | receiving environment monitoring                           | 13   |
|   |     |              | 2.2.2.1        | Carbon monoxide and combustible gases                      | 13   |
|   |     |              | 2.2.2.2        | PM <sub>10</sub> particulates                              | 15   |
|   |     |              | 2.2.2.3        | Nitrogen oxides  | 16   |
|   |     |              | 2.2.2.4        | BTEX   | 16   |
|   |     | 2.2.3        | Summary o      | of flaring volumes reported by TWNLP                       | 17   |
|   | 2.3 | Incident     | s, investigati | ons, and interventions                                     | 18   |
| 3 |     | Discussion   |                |  | 19   |

| 3.1   | Discussion of site performance   | 19 |
|---|--|----|
| 3.2   | Environmental effects of exercise of consents  | 19 |
| 3.3   | Evaluation of performance  | 19 |
| 3.4   | Recommendations from the 2017-2018 Annual Report   | 23 |
| 3.5   | Alterations to monitoring programmes for 2019-2020   | 23 |
| 4   | Recommendations  | 24 |
| Glossary of   | common terms and abbreviations   | 25 |
| Bibliograph   | y and references   | 27 |
| Appendix I  | Resource consents held by TWN Limited Partnership  |    |
|   | List of tables   |    |
| Table 1   | Resource consents held by TWN Ltd Partnership in relation to Waihapa Production Station    | 4  |
| Table 2   | Consents for production activities at wellsites associated with Waihapa Production Station | 5  |
| Table 3   | Monitoring results for impounded stormwater tested by TWNLP in 2018-2019 (n=12)            | 10 |
| Table 4   | Biomonitoring sites in the Ngaere Stream   | 10 |
| Table 5 Results of carbon monoxide and LEL monitoring at Waihapa Production Station |  |    |
| Table 6   | Daily averages of $PM_{10}$ results from monitoring at Waihapa Production Station          | 15 |
| Table 7   | Actual and recalculated (p0.2) BTEX results from Waihapa Production Station, January 2019  | 16 |
| Table 8   | Incidents, investigations, and interventions summary table                                 | 18 |
| Table 9   | Summary of performance for consent 3457-2  | 19 |
| Table 10  | Summary of performance for consent 3767-3  | 20 |
| Table 11  | Summary of performance for consent 4049-3  | 21 |
| Table 12  | Evaluation of environmental performance over time  | 22 |
|   | List of figures  |    |
| Figure 1  | Waihapa Production Station stormwater systems and monitoring sites                         | 11 |
| Figure 2  | Daily water abstraction volumes for Waihapa Production Station under consent 3767-3        | 12 |
| Figure 3  | Air monitoring sites at Waihapa Production Station for 2018-2019                           | 13 |
| Figure 4  | Ambient CO levels in the vicinity of Waihapa Production Station                            | 14 |
| Figure 5  | $PM_{10}$ concentrations ( $\mu g/m^3$ ) at the Waihapa production station 2018-2019       | 15 |
| Figure 6  | Regional benzene monitoring results 2019   | 17 |
| Figure 7  | Monthly gas flaring for Waihapa Production Station under consent 4049-3                    | 17 |
|   | List of photos   |    |
| Photo 1   | Waihana Production Station   | 4  |

### 1 Introduction

# 1.1 Compliance monitoring programme reports and the Resource Management Act 1991

### 1.1.1 Introduction

This report is for the period July 2018 to June 2019 by the Taranaki Regional Council (the Council) on the monitoring programme associated with resource consents held by TWN Limited Partnership (TWNLP). The Company operates the Waihapa Production Station situated on Bird Road at Stratford, in the Patea catchment.

The report includes the results and findings of the monitoring programme implemented by the Council in respect of the consents held by the Company that relate to abstractions and discharges of water within the Patea catchment, and the air discharge permit to cover emissions to air from the site.

One of the intents of the *Resource Management Act 1991* (RMA) is that environmental management should be integrated across all media, so that a consent holder's use of water, air, and land should be considered from a single comprehensive environmental perspective. Accordingly, the Council generally implements integrated environmental monitoring programmes and reports the results of the programmes jointly. This report discusses the environmental effects of the Company's use of water, land and air, and is the sixth combined annual report by the Council for the Company.

### 1.1.2 Structure of this report

Section 1 of this report is a background section. It sets out general information about:

- consent compliance monitoring under the RMA and the Council's obligations;
- the Council's approach to monitoring sites though annual programmes;
- the resource consents held by the Company in the Patea catchment;
- the nature of the monitoring programme in place for the period under review; and
- a description of the activities and operations conducted at the Waihapa Production Station.

**Section 2** presents the results of monitoring during the period under review, including scientific and technical data.

**Section 3** discusses the results, their interpretations, and their significance for the environment.

**Section 4** presents recommendations to be implemented in the 2019-2020 monitoring year.

A glossary of common abbreviations and scientific terms, and a bibliography, are presented at the end of the report.

### 1.1.3 The Resource Management Act 1991 and monitoring

The RMA primarily addresses environmental 'effects' which are defined as positive or adverse, temporary or permanent, past, present or future, or cumulative. Effects may arise in relation to:

- a. the neighbourhood or the wider community around an activity, and may include cultural and socialeconomic effects;
- b. physical effects on the locality, including landscape, amenity and visual effects;
- c. ecosystems, including effects on plants, animals, or habitats, whether aquatic or terrestrial;

- d. natural and physical resources having special significance (for example recreational, cultural, or aesthetic); and
- e. risks to the neighbourhood or environment.

In drafting and reviewing conditions on discharge permits, and in implementing monitoring programmes, the Council is recognising the comprehensive meaning of 'effects' inasmuch as is appropriate for each activity. Monitoring programmes are not only based on existing permit conditions, but also on the obligations of the RMA to assess the effects of the exercise of consents. In accordance with Section 35 of the RMA, the Council undertakes compliance monitoring for consents and rules in regional plans, and maintains an overview of the performance of resource users and consent holders. Compliance monitoring, including both activity and impact monitoring, enables the Council to continually re-evaluate its approach and that of consent holders to resource management and, ultimately, through the refinement of methods and considered responsible resource utilisation, to move closer to achieving sustainable development of the region's resources.

### 1.1.4 Evaluation of environmental and administrative performance

Besides discussing the various details of the performance and extent of compliance by the Company, this report also assigns them a rating for their environmental and administrative performance during the period under review.

Environmental performance is concerned with <u>actual or likely effects</u> on the receiving environment from the activities during the monitoring year. Administrative performance is concerned with the Company's approach to demonstrating consent compliance <u>in site operations and management</u> including the timely provision of information to Council (such as contingency plans and water take data) in accordance with consent conditions.

Events that were beyond the control of the consent holder <u>and</u> unforeseeable (that is a defence under the provisions of the RMA can be established) may be excluded with regard to the performance rating applied. For example loss of data due to a flood destroying deployed field equipment.

The categories used by the Council for this monitoring period, and their interpretation, are as follows:

### **Environmental Performance**

**High:** No or inconsequential (short-term duration, less than minor in severity) breaches of consent or regional plan parameters resulting from the activity; no adverse effects of significance noted or likely in the receiving environment. The Council did not record any verified unauthorised incidents involving environmental impacts and was not obliged to issue any abatement notices or infringement notices in relation to such impacts.

**Good:** Likely or actual adverse effects of activities on the receiving environment were negligible or minor at most. There were some such issues noted during monitoring, from self reports, or during investigations of incidents reported to the Council by a third party, but these items were not critical, and follow-up inspections showed they have been dealt with. These minor issues were resolved positively, co-operatively, and quickly. The Council was not obliged to issue any abatement notices or infringement notices in relation to the minor non-compliant effects; however abatement notices may have been issued to mitigate an identified potential for an environmental effect to occur.

### For example:

- High suspended solid values recorded in discharge samples, however the discharge was to land or to receiving waters that were in high flow at the time;
- Strong odour beyond boundary but no residential properties or other recipient nearby.

**Improvement required**: Likely or actual adverse effects of activities on the receiving environment were more than minor, but not substantial. There were some issues noted during monitoring, from self reports, or during investigations of incidents reported to the Council by a third party. Cumulative adverse effects of a persistent minor non-compliant activity could elevate a minor issue to this level. Abatement notices and infringement notices may have been issued in respect of effects.

**Poor:** Likely or actual adverse effects of activities on the receiving environment were significant. There were some items noted during monitoring, from self reports, or during investigations of incidents reported to the Council by a third party. Cumulative adverse effects of a persistent moderate non-compliant activity could elevate an 'improvement required' issue to this level. Typically there were grounds for either a prosecution or an infringement notice in respect of effects.

### Administrative performance

**High:** The administrative requirements of the resource consents were met, or any failure to do this had trivial consequences and were addressed promptly and co-operatively.

**Good:** Perhaps some administrative requirements of the resource consents were not met at a particular time, however this was addressed without repeated interventions from the Council staff. Alternatively adequate reason was provided for matters such as the no or late provision of information, interpretation of 'best practical option' for avoiding potential effects, etc.

**Improvement required:** Repeated interventions to meet the administrative requirements of the resource consents were made by Council staff. These matters took some time to resolve, or remained unresolved at the end of the period under review. The Council may have issued an abatement notice to attain compliance.

**Poor:** Material failings to meet the administrative requirements of the resource consents. Significant intervention by the Council was required. Typically there were grounds for an infringement notice.

For reference, in the 2018-2019 year, consent holders were found to achieve a high level of environmental performance and compliance for 83% of the consents monitored through the Taranaki tailored monitoring programmes, while for another 13% of the consents, a good level of environmental performance and compliance was achieved.<sup>1</sup>

### 1.2 Process description

The Waihapa Production Station (Photo 1) is located on Bird Road approximately 7.5 km east of Stratford in a rural area which is predominantly used for dairying. The production station processes oil and gas from wells in the surrounding Tariki, Waihapa, and Ngaere (TWN) fields by separating the oil, gas, condensate and water components of each wellsite's production. The produced oil is temporarily stored on site prior to being piped to the Omata tank farm in New Plymouth. The gas is processed, compressed and piped to end users. The produced water is disposed of by deep well injection.

Stormwater from the production station is collected and discharged at three separate points. The water level in the firewater pond in the north western corner of the site is maintained by an abstraction from the Ngaere Stream. Overflow due to rainfall entering this pond is discharged to land and to the Ngaere Stream to the north of the pond. Stormwater from the process areas is directed to a large separator system to the north east of the site. The effluent from this separator is discharged to a small unnamed tributary to the east which joins the Ngaere Stream approximately 40 metres above its confluence with the Patea River.

<sup>&</sup>lt;sup>1</sup> The Council has used these compliance grading criteria for 15 years. They align closely with the 4 compliance grades in the MfE Best Practice Guidelines for Compliance, Monitoring and Enforcement, 2018

Stormwater from other areas is directed to retention ponds at the northern perimeter. Overflow from these ponds is discharged to the Ngaere Stream to the north. Figure 1 in Section 2.1.2 shows the location of these systems and the related sampling sites.



Photo 1 Waihapa Production Station

### 1.3 Resource consents

### 1.3.1 Waihapa Production Station

The Company holds three resource consents the purpose and terms of which are summarised in the table below. Summaries of the conditions attached to each permit are set out in Section 3 of this report.

A summary of the various consent types issued by the Council is included Appendix I, as are copies of the permits in Table 1.

Table 1 Resource consents held by TWN Ltd Partnership in relation to Waihapa Production Station

| Consent number           | Purpose   | Granted           | Review       | Expires      |  |
|--------------------------|---|-------------------|--------------|--------------|--|
| Water discharge permit   |   |                   |              |              |  |
| 3457-2                   | To discharge treated impounded stormwater [including washdown water and minor quantities of process water subject to potential contamination by hydrocarbons] from the Waihapa Production Station into the Ngaere Stream and to discharge treated stormwater from perimeter drains to land where it may enter the Ngaere Stream | September<br>2009 | June<br>2022 | June<br>2028 |  |
| Water abstraction permit |   |                   |              |              |  |
| 3767-3                   | To take water from the Ngaere Stream for utility and firewater purposes at the Waihapa Production Station   | March 2016        | June<br>2022 | June<br>2034 |  |

| Consent number | Purpose   | Granted         | Review       | Expires      |
|----------------|---|-----------------|--------------|--------------|
|                | Air discharge permit  |                 |              |              |
| 4049-3         | To discharge emissions into the air from the flaring of hydrocarbons at the Waihapa Production Station in association with production, processing and maintenance activities and in emergency situations, together with miscellaneous emissions | October<br>2009 | June<br>2022 | June<br>2028 |

### 1.3.2 Wellsite consents

TWNLP, in conjunction with a number of related companies, also holds consents for production activities at wellsites associated with the Waihapa Production Station. A summary of these consents is provided in Table 2. Copies of these permits are available on request.

Table 2 Consents for production activities at wellsites associated with Waihapa Production Station

| Wellsite                      | Consent number | Purpose  | Issue date        | Expiry |
|-------------------------------|----------------|--|-------------------|--------|
|                               | 6561-1         | To discharge emissions to air during flaring from well workovers and in emergency situations and miscellaneous emissions associated with production activities at the Goss-A wellsite  | March<br>2005     | 2022   |
| Goss-A                        | 6562-1         | To discharge treated stormwater and treated produced water from hydrocarbon exploration and production operations at the Goss-A wellsite onto and into land in the vicinity of an unnamed tributary of the Ngaere Stream in the Patea catchment  | March<br>2005     | 2022   |
| Ngaere-F                      | 4162-2         | To discharge treated stormwater and produced water from hydrocarbon exploration and production operations onto and into land in the vicinity of the Patea River  | September<br>2010 | 2028   |
| Tariki-A                      | 3679-2         | To discharge treated stormwater, uncontaminated treated site water and uncontaminated treated production water from hydrocarbon exploration and production operations at the Tariki-A wellsite onto and into land and into and unnamed tributary of the Mako Stream in the Waitara catchment | June 2003         | 2033   |
| Tariki-B                      | 3680-2         | To discharge treated stormwater, uncontaminated treated site water and uncontaminated treated production water from hydrocarbon exploration and production operations at the Tariki-B wellsite onto and into land and into and unnamed tributary of the Mako Stream in the Waitara catchment |                   | 2033   |
| Kupara<br>North<br>(Tariki-C) | 5273-2         | To discharge treated stormwater from hydrocarbon exploration and production operations at the Kurapa North wellsite onto land and into an unnamed tributary of Lake Ratapiko   | February<br>1998  | 2033   |
|                               | 5456-3         | To discharge emissions into the air from the flaring of gas together with miscellaneous emissions arising from hydrocarbon production operations from the Tariki-2C well on the Kupara North wellsite  | August<br>2007    | 2021   |

| Wellsite  | Consent number | Purpose   | Issue date        | Expiry |
|-----------|----------------|---|-------------------|--------|
| Tariki-D  | 6202-1         | To discharge emissions to air during flaring from well workovers and in emergency situations associated with production activities from the Tariki-D wellsite   | September<br>2003 | 2021   |
| Tariki-D  | 6203-1         | To discharge treated stormwater and treated produced water from hydrocarbon exploration and production operations at the Tariki-D wellsite onto and into land and into an unnamed tributary of Lake Ratapiko in the Waitara catchment   | September<br>2003 | 2021   |
| Toko-B    | 4201-2         | To discharge treated stormwater and produced water from hydrocarbon exploration and production operations into an unnamed tributary of the Patea River  | September<br>2010 | 2028   |
| Toko-D    | 4470-2         | To discharge treated stormwater and produced water from hydrocarbon exploration and production operations onto and into land in the vicinity of an unnamed tributary of the Patea River   | September<br>2010 | 2028   |
| Toko-E    | 4474-2         | To discharge treated stormwater and produced water from hydrocarbon exploration and production operations into an unnamed tributary of the Manawawiri Stream in the Patea catchment   | September<br>2010 | 2028   |
| Waihapa-A | 3683-2         | To discharge treated stormwater, uncontaminated treated site water and uncontaminated treated production water from hydrocarbon exploration and production operations at the Waihapa-A wellsite onto and into land and into an unnamed tributary of the Waihapa Stream in the Patea catchment | June 2003         | 2034   |
| Waihapa-B | 3684-2         | To discharge treated stormwater, uncontaminated treated site water and uncontaminated treated production water from hydrocarbon exploration and production operations at the Waihapa-B wellsite onto and into land and into an unnamed tributary of the Ngaere Stream in the Patea catchment  | June 2003         | 2034   |
| Waihapa-C | 3685-2         | To discharge treated stormwater, uncontaminated treated site water and uncontaminated treated production water from hydrocarbon exploration and production operations at the Waihapa-C wellsite onto and into land and into an unnamed tributary in the Patea catchment                       | June 2003         | 2034   |
| Waihapa-D | 3686-2         | To discharge treated stormwater, uncontaminated treated site water and uncontaminated treated production water form hydrocarbon exploration and production operations at the Waihapa-D wellsite onto and into land and into an unnamed tributary of the Ngaere Stream in the Patea catchment  | June 2003         | 2034   |
| Waihapa-E | 3687-2         | To discharge treated stormwater, uncontaminated treated site water and uncontaminated treated production water from hydrocarbon exploration and production operations at the Waihapa-E wellsite onto and into land and into an unnamed tributary of the Ngaere Stream in the Patea catchment  | June 2003         | 2034   |

| Wellsite  | Consent<br>number  | Purpose   | Issue date        | Expiry |
|-----------|--|---|-------------------|--------|
| Waihapa-F | 4093-2   | To discharge treated stormwater and produced water from hydrocarbon exploration and production operations onto and into land in the vicinity of the Ngaere Stream   | September<br>2010 | 2028   |
|           | 6848-1   | To discharge emissions to air during flaring from well workovers and in emergency situations and miscellaneous emissions associated with production activities at the Waihapa-G wellsite                              | April 2006        | 2022   |
| Waihapa-G | 7846-1   | To discharge treated stormwater and production water from hydrocarbon exploration and production operations at the Waihapa-G wellsite onto and into land in the vicinity of an unnamed tributary of the Ngaere Stream | June 2011         | 2028   |
|           | 7850-1   | To take water from the Ngaere Stream for wellsite and well drilling activities during hydrocarbon exploration and production activities at the Waihapa-G wellsite   | June 2011         | 2022   |
|           | 6854-1   | To discharge emissions to air during flaring from well workovers and in emergency situations and miscellaneous emissions associated with production activities at the Waihapa-H wellsite                              | April 2006        | 2022   |
| Waihapa-H | 6855-1   | To discharge treated stormwater and treated produced water from hydrocarbon exploration and production operations at the Waihapa-H wellsite onto and into land  | April 2006        | 2022   |
|           | 6859-1   | To take water from from the Ngaere Stream in the Patea catchment for hydrocarbon exploration purposes associated with the Waihapa-H wellsite  | April 2006        | 2022   |
| Various   | To discharge emissions to air during flaring from well workovers and in emergency situations associated with |   |                   | 2028   |

### 1.4 Monitoring programme

### 1.4.1 Introduction

Section 35 of the RMA sets obligations upon the Council to gather information, monitor and conduct research on the exercise of resource consents within the Taranaki region. The Council is also required to assess the effects arising from the exercising of these consents and report upon them.

The Council may therefore make and record measurements of physical and chemical parameters, take samples for analysis, carry out surveys and inspections, conduct investigations and seek information from consent holders.

The monitoring programme for the Waihapa Production Station consisted of four primary components.

### 1.4.2 Programme liaison and management

There is generally a significant investment of time and resources by the Council in:

• ongoing liaison with resource consent holders over consent conditions and their interpretation and application;

- in discussion over monitoring requirements;
- preparation for any consent reviews, renewals or new consent applications;
- · advice on the Council's environmental management strategies and content of regional plans; and
- consultation on associated matters.

### 1.4.3 Site inspections

The Waihapa Production Station was visited six times during the monitoring period, along with an annual inspection of the associated wellsites. With regard to consents for the abstraction of or discharge to water, the main points of interest were plant processes with potential or actual discharges to receiving watercourses, including contaminated stormwater and process wastewaters. Air inspections focused on plant processes with associated actual and potential emission sources and characteristics, including potential odour, dust, noxious or offensive emissions. Sources of data being collected by the Company were identified and accessed, so that performance in respect of operation, internal monitoring, and supervision could be reviewed by the Council. The neighbourhood was surveyed for environmental effects.

### 1.4.4 Chemical sampling

Sampling of both the discharges from the site and the water quality upstream and downstream of the discharge point and mixing zone was scheduled twice during the monitoring period. These samples were not collected and will next be collected during the 2019-2020 monitoring year. The Company undertook sampling of impounded stormwater prior to release into the Ngaere Stream and these results were provided to Council.

The Council also undertook sampling of the ambient air quality outside the boundary of the site. A multigas meter was deployed on one occasion in the vicinity of the plant, with monitoring consisting of continuous measurements of gas concentrations for the gases of interest (carbon monoxide and combustible gases). A PM<sub>10</sub> particulate monitor was deployed concurrently with the multi-gas meter. Two nitrogen oxide measuring devices were also deployed in the vicinity of the plant on one occasion during the year under review. Council also measured the concentrations of the volatile organic compounds benzene, toluene, ethylbenzene and xylenes (BTEX) on one occasion during the year as part of a regionwide monitoring programme.

### 1.4.5 Biomonitoring surveys

A biological survey was performed on two occasions in the Ngaere Stream to determine whether or not the discharge of stormwater from the Waihapa Production Station was having a detrimental effect upon the communities of the stream.

### 2 Results

### 2.1 Water

### 2.1.1 Inspections

Six inspections were undertaken at the Waihapa Production Station during the period under review, plus an annual inspection at the associated wellsites. The following was found during the inspections:

### 23 July 2018

The site was neat and tidy with normal operations underway at the time of the inspection. The ring drains, bunds, separators and fire water pond were all clear of contaminants. The re-injection well site area was clean with no visual effects noted. No issues were observed around the water take area by the Ngaere stream

Minimal flaring was being undertaken and no smoke or odours were noted.

### 26 September 2018

It was noted that spill kits are located around the site (load in/load out; compressor shed; oil store and workshop). Empty unused containers are stored behind the oil storage shed. It was noted that the base of the crude oil bund is to be lined to comply with HHU requirements. Frogs were observed in the API separator and the separator adjacent to the firewater pond.

### 13 December 2018

An inspection of the site's stormwater and air discharge systems, including the measures in place to prevent, avoid and mitigate any effects offsite, was carried out to check for compliance against resource consent conditions. Those conditions that were assessed onsite were found to be compliant at the time of the inspection.

### 16 January 2019

The site was neat and tidy and no issues were noted at the time of the inspection.

### 27 March 2019

The site was observed to be generally neat and tidy. A discussion was held with staff concerning the upkeep of the ring drains. Debris were noted to be blocking culvert pipes and there was a possibility of stormwater discharging offsite if not maintained.

### 28 June 2019

Following on from the last inspection, a discussion was held concerning the upkeep of the ring drains as debris was noted to be partially blocking culvert pipes, and there was a possibility of stormwater discharging offsite if not maintained. Solutions to preventing stormwater flowing offsite before being treated via the pits were discussed with staff.

### 28 June 2019

An annual inspection of the well sites associated with the Waihapa Production Station was carried out to check for compliance with resource consent conditions. Well sites inspected were Waihapa-A, B, C, D, E, F, H, Ngaere-1, Goss, Waitapu, Copper Moki, Arakamu, Wairere, Toko-B, D and E, Tariki-A, B and D.

In general, the sites were tidy and clean with minimal activity occurring. The majority of ring drains were vegetated with grasses that helped with controlling and treating sediment laden stormwater. Hydrocarbon sheens were not observed within the skimmer pits or in puddles on any of the sites. The skimmer pits were all in good order with goose neck pipes functioning as required. Most skimmer pits were empty. The colour

of the pits containing water varied from clear to slightly turbid. The majority of the discharges were onto land before flowing to surface water. Some pits were lined and others were unlined. No effects were noted in the grass (such as burnt patches or dead grass) or within the streams.

Flaring from the sites was not occurring at the time of the inspection and no visual effects were noted as a result of any previous flaring at the sites.

Specific points to note and action were: stormwater appeared to be flowing offsite and down the access track at Ngaere-1; a rag was being used to block a pipe containing residual hydrocarbons within a bunded area at Waihapa-B; and a slops tank at Waitapu was not bunded. These issues were subsequently dealt with in a timely manner to the satisfaction of the Council.

### 2.1.2 Results of discharge monitoring

The Company undertook sampling of impounded stormwater prior to release into the Ngaere Stream to ensure compliance with consent conditions. Monthly samples were collected during the 2018-2019 year. Results of this monitoring are summarised in Table 3.

The Company's results show consistently clean stormwater, with results for all parameters within the consent limits.

| Table 3 | Monitoring results to | er impounded stormwate | er tested by TWNL | P in 2018-2019 (n=12) |
|---------|-----------------------|------------------------|-------------------|-----------------------|
|         |                       |                        |                   |                       |

| Parameter        | Units | Min | Max | Median | Consent<br>3457-1 limits | Number of exceedances |
|------------------|-------|-----|-----|--------|--------------------------|-----------------------|
| Chloride         | g/m³  | 16  | 47  | 19     | 50                       | 0                     |
| Hydrocarbons     | g/m³  | < 1 | 2   | < 1    | 15                       | 0                     |
| рН               |       | 6.6 | 7.7 | 7.1    | 6.0 - 9.0                | 0                     |
| Suspended solids | g/m³  | 11  | 33  | 17     | 100                      | 0                     |

### 2.1.3 Results of receiving environment monitoring

The Council's standard 'kick-sampling' and a combination of the 'kick-sampling' and 'vegetation-sweep' sampling techniques were used at three established sites (Figure 1, Table 4) to collect streambed macroinvertebrates from the Ngaere Stream on 12 September 2018 and 18 March 2019. Samples were processed to provide number of taxa (richness), MCI and SQMCI<sub>S</sub> scores for each site.

Table 4 Biomonitoring sites in the Ngaere Stream

| Site number | Site code | Location   |
|-------------|-----------|--|
| 3           | NGR000480 | Ngaere Stream, Bird Road Bridge                      |
| 4           | NGR000497 | Ngaere Stream, 35 m above confluence with Patea R    |
| 5           | NGR000498 | Ngaere Stream, 10 m upstream confluence with Patea R |

11

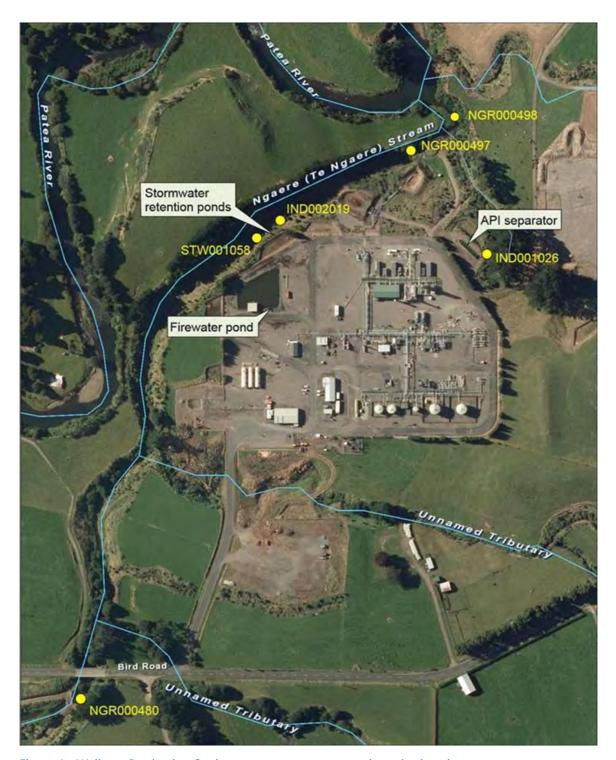


Figure 1 Waihapa Production Station stormwater systems and monitoring sites

Taxa richness is the most robust metric when ascertaining whether a macroinvertebrate community has been exposed to toxic discharges. When exposed to toxic discharges, macroinvertebrates may die and be swept downstream or deliberately drift downstream as an avoidance mechanism (catastrophic drift). The MCI is a measure of the overall sensitivity of the macroinvertebrate community to the effects of organic pollution in stony streams. It is based on the presence/absence of taxa with differing sensitivity to organic pollution. The SQMCI<sub>s</sub> is similar to the MCI, but accounts for relative abundances of the taxa found as well as sensitivity to pollution. As such, it provides additional insight to that provided by the MCI score but is also easily influenced by the 'patchiness' of invertebrates on the stream bed, and therefore must be considered

in the context of all three metrics. Significant differences in taxa richness, MCI or SQMCI<sub>s</sub> between sites may indicate the degree of adverse effects (if any) of the discharges being monitored.

During both surveys taxa richnesses were similar between the three sites, and did not differ significantly from historical medians or preceding survey results at each of the three sites. MCI scores decreased significantly in a downstream direction, while SQMCI scores remained similar across the three sites surveyed. Both surveys observed a significant decrease in MCI score between sites 3 and 5, but the significant decrease in MCI can be attributed both to differences in the type of habitat sampled and the method of collection that had to be used at Site 5 because of the particular habitat, rather than to any detrimental effects from the Waihapa Production Station discharges.

Macroinvertebrate communities in the stream were is slightly better than usual condition. Overall, there was no evidence that any discharges from the Waihapa Production Station had caused any recent detrimental impacts on the macroinvertebrate communities of the Ngaere Stream.

Copies of biomonitoring reports for this site are available from the Council upon request.

### 2.1.4 Summary of water abstractions reported by TWNLP

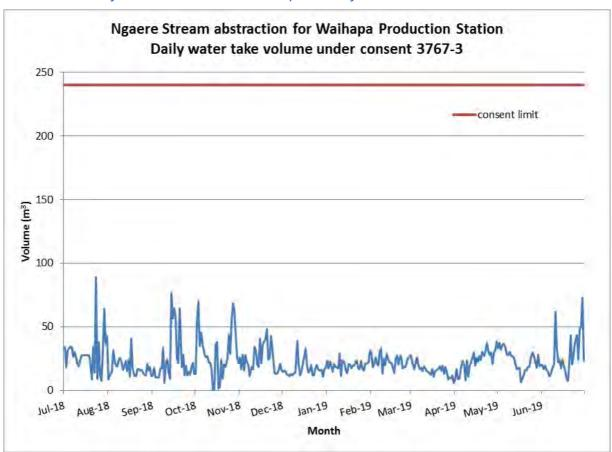


Figure 2 Daily water abstraction volumes for Waihapa Production Station under consent 3767-3

Figure 2 provides a summary of the abstraction volumes for the consented water take from the Ngaere Stream for utility and firewater purposes at the Waihapa Production Station. The total abstraction during the monitoring period was 8,381 m<sup>3</sup>, with all abstraction volumes and rates within the limits stipulated by consent 3767-3.

No water was abstracted under the water take consents for the Waihapa-H (consent 6859-1) or Waihapa-G (7850-1) sites during the period under review.

### 2.2 Air

### 2.2.1 Inspections

Air inspections were carried out in conjunction with site inspections as discussed in Section 2.1.1 above. No issues regarding air quality were noted during the monitoring year.

### 2.2.2 Results of receiving environment monitoring

### 2.2.2.1 Carbon monoxide and combustible gases

During the monitoring year, a multi-gas meter was deployed on one occasion in the vicinity of the plant. The deployment lasted approximately 44 hours, with the instrument placed in a down-wind position at the start of the deployment. Monitoring consisted of continuous measurements of gas concentrations for the gases of interest (carbon monoxide and combustible gases). The monitoring sites used in the year under review are shown in Figure 3.



Figure 3 Air monitoring sites at Waihapa Production Station for 2018-2019

Because of the nature of the activities on the site, it was considered that the primary information of interest in respect of gases potentially emitted from the site was the average downwind concentration, rather than any instantaneous peak value. That is, the long-term exposure levels, rather than short-term maxima, are of most interest. The gas meter was therefore set up to create a data set based on recording the average concentration measured during each minute as raw data.

The details of the sample run are summarised in Table 5 and the data from the sample run are presented graphically in Figure 4.

The consent covering air discharges from the Waihapa Production Station has specific limits related to particular gases. Special condition 15 of consent 4049-3 sets a limit on the carbon monoxide concentration at or beyond the production station's boundary. The limit is expressed as 10 mg/m³ for an eight hour average or 30 mg/m³ for a one hour average exposure. The maximum concentration of carbon monoxide found during the monitoring run was 3.1 mg/m³, while the average concentration for the entire dataset was 0.17 mg/m³ which comply with consent conditions. This is consistent with the pattern found in previous years.

Table 5 Results of carbon monoxide and LEL monitoring at Waihapa Production Station

| Parameter |                         | 12 to 14 Nov 2018 (44 hours) |
|-----------|-------------------------|------------------------------|
| Max       | CO (ppm) <sup>(1)</sup> | 2.70                         |
| IVIAX     | LEL(%)                  | 0.10                         |
| Mana      | CO (ppm) <sup>(1)</sup> | 0.15                         |
| Mean      | LEL(%)                  | 0.00                         |
| N 4:      | CO (ppm) <sup>(1)</sup> | 0.00                         |
| Min       | LEL(%)                  | 0.00                         |

Notes: (1) the instrument records in units of ppm. At 25°C and 1 atm, 1ppm CO = 1.145 mg/m<sup>3</sup>

(2) because the LEL of methane is equivalent to a mixture of approximately 5% methane in air, then the equivalent actual concentration of methane in air can be obtained by dividing the percentage LEL by 20.

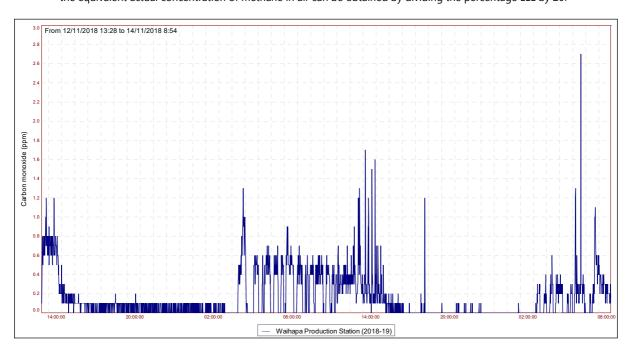


Figure 4 Ambient CO levels in the vicinity of Waihapa Production Station

For comparison, environmental monitoring of ambient carbon monoxide levels in Stratford township has shown average levels of less than 1 mg/m³, while the peak eight hour average carbon monoxide concentration recorded at the Northgate-Mangorei Rd intersection in New Plymouth during a 2015 survey was 2.7 mg/m³.

Lower Explosive Limit (LEL) gives the percentage of the lower explosive limit, expressed as methane, which is detected in the air sampled. The sensor on the instrument reacts to gases and vapours such as acetone, benzene, butane, methane, propane, carbon monoxide, ethanol, and higher alkanes and alkenes, with varying degrees of sensitivity. The Council's Regional Air Quality Plan has a typical requirement that no discharge shall result in dangerous levels of airborne contaminants, including any risk of explosion. At no time did the level of explosive gases downwind of the Waihapa Production Station reach any more than a trivial level.

### 2.2.2.2 PM<sub>10</sub> particulates

In September 2004 the Ministry for the Environment enacted National Environmental Standards (NES) relating to certain air pollutants. The NES for PM<sub>10</sub> particulates is  $50 \mu g/m^3$  (24-hour average).

Particulates can be derived from many sources, including motor vehicles (particularly diesel), solid and oil-burning processes for industry and power generation, incineration and waste burning, photochemical processes, and natural sources such as pollen, abrasion, and sea spray.

 $PM_{10}$  particles are linked to adverse health effects that arise primarily from the ability of particles of this size to penetrate the defences of the human body and enter deep into the lungs, significantly reducing the exchange of gases across the lung walls. Health effects from inhaling  $PM_{10}$  include increased mortality and the aggravation of existing respiratory and cardiovascular conditions such as asthma and chronic pulmonary diseases.

During the reporting period a "DustTrak"  $PM_{10}$  monitor was deployed on one occasion in the vicinity of Waihapa Production Station. The deployment lasted approximately 39 hours, with the instrument placed in a down-wind position at the start of the deployment. Monitoring consisted of continual measurements of  $PM_{10}$  concentrations. The location of the "DustTrak" monitor during the sampling run is shown in Figure 3. The results of the sample run are presented in Figure 5 and Table 6.

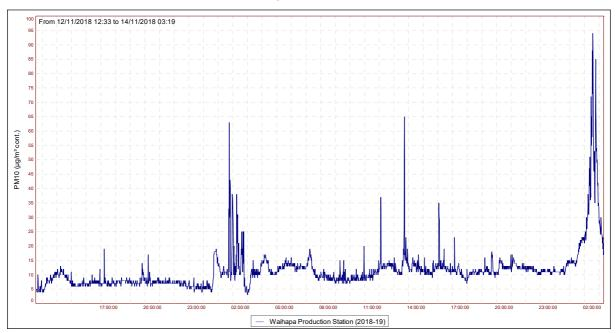


Figure 5 PM<sub>10</sub> concentrations (μg/m³) at the Waihapa production station 2018-2019

Table 6 Daily averages of PM<sub>10</sub> results from monitoring at Waihapa Production Station

|               | 12 to 14 Nov 2018 (39 hours) |  |  |  |  |
|---------------|------------------------------|--|--|--|--|
| 24 hr. set    | Day 1 Day 2                  |  |  |  |  |
| Daily average | 9.5 μg/m³ 13.5 μg/m³         |  |  |  |  |
| NES           | 50μg/m³                      |  |  |  |  |

During the 39-hour run, from 12 to 14 of November 2018, the average recorded  $PM_{10}$  concentration for the first 24 hour period was 9.5  $\mu$ g/m³ and 13.5  $\mu$ g/m³ for the second 24 hour period. These daily means equate to 19% and 27%, respectively, of the 50  $\mu$ g/m³ value that is set by the National Environmental Standard. Background levels of  $PM_{10}$  in the region have been found to be typically around 11  $\mu$ g/m³.

### 2.2.2.3 Nitrogen oxides

From 2014 onwards, the Council implemented a coordinated region-wide compliance monitoring programme to measure nitrogen oxides (NOx). The programme involves deploying measuring devices at 30 NOx monitoring sites (including two sites in the vicinity of Waihapa Production Station) on the same day, with retrieval three weeks later. This approach assists the Council in further evaluating the effects of local and regional emission sources and ambient air quality in the region.

The consent covering air discharges from the Waihapa Production Station has specific limits related to particular gases. Special condition 16 of consent 4049-3 sets a limit on the nitrogen dioxide concentration at or beyond the production station's boundary. The limit is expressed as  $200 \,\mu\text{g/m}^3$  for a 1-hour average or  $100 \,\mu\text{g/m}^3$  for a 24-hour average exposure.

NOx passive adsorption discs were place at two locations in the vicinity of the Waihapa Production Station on one occasion during the year under review. The discs were left in place for a period of 21 days. The calculated 1-hour and 24-hour theoretical maximum NOx concentrations found at Waihapa Production Station during the year under review equate to  $13.2 \, \mu g/m^3$  and  $7.0 \, \mu g/m^3$ , respectively. The results show that the ambient ground level concentration of NOx is well below the limits set out by consent 4049-3.

### 2.2.2.4 BTEX

The volatile organic compounds (VOC) benzene, toluene, ethylbenzene and xylenes together are commonly refered to as BTEX. In New Zealand, benzene is the only member of the BTEX group subject to a national guideline value. The Ministry for the Environment (MfE) guideline for long-term exposure (annual average exposure), based on benzene's known mutagenic and carcinogenic properties, is  $3.6~\mu g/m^3$ . There are no national ambient air quality guidelines for toluene, ethylbenzene or xylene. The MfE had prepared an internal technical document "Health Effects of Eleven Hazardous Air Contaminants and Recommended Evaluation Criteria" (October 2000) that suggested a short-term (1 hour) average value of  $22~\mu g/m^3$  for Benzene,  $500~\mu g/m^3$  for Toluene and  $1000~\mu g/m^3$  for Xylene as recommended guidelines values. However, these recommendations were not carried through to the final MfE guidelines published in 2002.

Ambient BTEX monitoring was undertaken by the Council at Waihapa Production Station and Waihapa-E wellsite. The period of sampling was 503 hours (21 days) for the production station and 1,171 hours (49 days) for the wellsite. A conversion factor was applied to estimate an approximate peak short-term concentration that might have arisen during the full sampling period (assuming a steady-state source). These modelled concentrations are also presented in Table 7, alongside the actual concentrations as detected.

Table 7 Actual and recalculated (p0.2) BTEX results from Waihapa Production Station, January 2019

| Cita ID / Whare  | Time          | , ,             |                | Toluene (µg/m³) |                | Ethyl<br>Benzene | o,m,p – (µ<br>Xylene |                |
|--|---------------|-----------------|----------------|-----------------|----------------|------------------|----------------------|----------------|
| Site ID / Where  | total<br>Hrs. | Lab.<br>Results | 1 hr.<br>Calc. | Lab.<br>Results | 1 hr.<br>Calc. | Lab.<br>Results  | Lab.<br>Results      | 1 hr.<br>Calc. |
| AIR007816<br>Waihapa PS  | 503           | 4.43            | 15.4           | 7.75            | 26.9           | <1.01            | 4.53                 | 15.7           |
| TRC191796-8<br>Waihapa-E wellsite                                    | 1,171         | 0.27            | 1.11           | 0.47            | 1.92           | 0.04             | 0.18                 | 0.74           |
| Blank**  |               | <0.15           | <0.5           | <0.19           | <0.7           | <0.19            | <0.43                | <1.5           |
| MfE recommended <b>guidelines</b> (2000), one -hour average. (μg/m³) |               |                 | 22             |                 | 500            |                  |                      | 1000           |

The results obtained for benzene at the Waihapa Production Station were below the MfE recommended guidelines. The levels of toluene and xylene were also below the recommended guidelines, while ethylbenzene and was not detected at the site.

Copies of air monitoring reports for this site are available from the Council upon request.

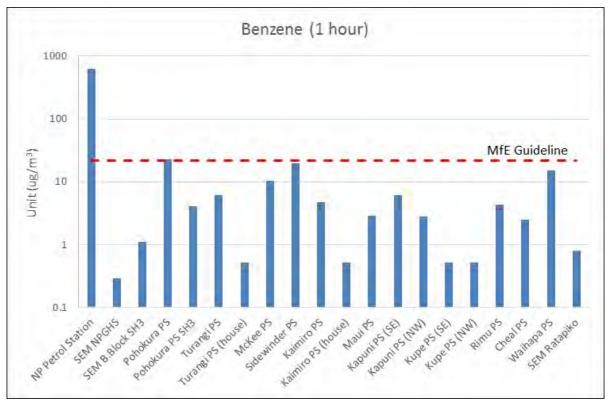


Figure 6 Regional benzene monitoring results 2019

### 2.2.3 Summary of flaring volumes reported by TWNLP

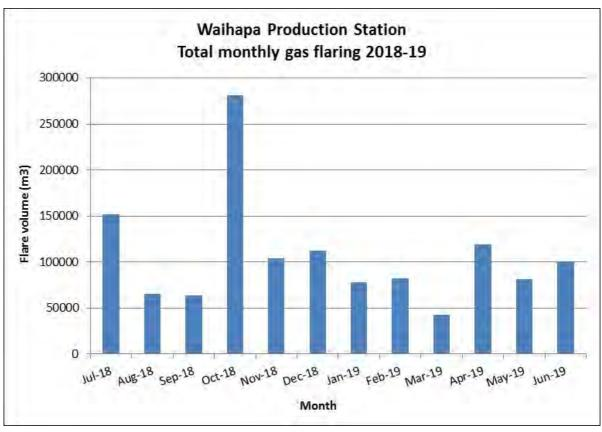


Figure 7 Monthly gas flaring for Waihapa Production Station under consent 4049-3

A summary of flaring volumes at Waihapa Production Station is provided in Figure 7. Routine operational flaring of process gas at Waihapa Production Station is continuous and occurs under normal conditions in a low pressure flare. The total amount of gas flared during the period under review was 1,281,335 m<sup>3</sup>. No visible smoke events were recorded and no complaints were received by the Company or the Council during the 2018-2019 period.

### 2.3 Incidents, investigations, and interventions

The monitoring programme for the year was based on what was considered to be an appropriate level of monitoring, review of data, and liaison with the Company. During the year matters may arise which require additional activity by the Council, for example provision of advice and information, or investigation of potential or actual causes of non-compliance or failure to maintain good practices. A pro-active approach, that in the first instance avoids issues occurring, is favoured.

For all significant compliance issues, as well as complaints from the public, the Council maintains a database record. The record includes events where the individual/organisation concerned has itself notified the Council. Details of any investigation and corrective action taken are recorded for non-compliant events.

Complaints may be alleged to be associated with a particular site. If there is potentially an issue of legal liability, the Council must be able to prove by investigation that the identified individual/organisation is indeed the source of the incident (or that the allegation cannot be proven).

Table 8 below sets out details of any incidents recorded, additional investigations, or interventions required by the Council in relation to the Company's activities during the 2018-2019 period. This table presents details of all events that required further investigation or intervention regardless of whether these were found to be compliant or not.

Table 8 Incidents, investigations, and interventions summary table

| Date     | Details   | Compliant<br>(Y/N) | Enforcement<br>Action Taken? | Outcome  |
|----------|---|--------------------|------------------------------|--|
| 01/08/18 | Self-notification received<br>concerning a possible discharge<br>of produced water at the<br>Waihapa Production Station | N                  | Abatement<br>notice          | An abatement notice was issued requiring deep well injection cease at the site while an investigation into the source of the discharge was undertaken. Onsite site investigations below ground have found no contamination as a result of the discharge.  Ongoing monitoring is occurring* |

<sup>\*</sup> This incident relates to deep well injection at the site and is covered in depth in Technical Report 2019-32

### 3 Discussion

### 3.1 Discussion of site performance

Monitoring of the Waihapa Production Station during the 2018-2019 year found that the site was generally well managed.

There was one incident in relation to deep well injection at the site. Deep well injection is monitored separately and is covered in Technical Report 2019-32.

### 3.2 Environmental effects of exercise of consents

Stormwater system inspections showed that discharges from the site at the time complied with consent conditions. Samples of impounded stormwater collected by the company prior to release into the Ngaere Stream showed consistently clean stormwater, with results for all parameters within the consent limits.

There were no adverse effects on the environment resulting from the exercise of the air discharge consent. The ambient air quality monitoring at the site showed that levels of carbon monoxide, combustible gases,  $PM_{10}$  particulates, nitrogen oxides and the volatile organic compounds benzene, toluene, ethylbenzene and xylenes were all below levels of concern at the time of sampling. No offensive or objectionable odours were detected beyond the boundary during inspections and there were no complaints in relation to air emissions from the site.

### 3.3 Evaluation of performance

A tabular summary of the consent holder's compliance record for the year under review is set out in Tables 9-11.

Table 9 Summary of performance for consent 3457-2

Purpose: To discharge treated impounded stormwater [including washdown water and minor quantities of process water subject to potential contamination by hydrocarbons] from the Waihapa Production Station into the Ngaere Stream and to discharge treated stormwater from perimeter drains to land where it may enter the Ngaere Stream

|    | Condition requirement  | Means of monitoring during period under review  | Compliance achieved? |
|----|--|---|----------------------|
| 1. | Adoption of best practicable option  | Site inspection                                 | Yes                  |
| 2. | Catchment area not to exceed 5 ha  | Site inspection and liaison with consent holder | Yes                  |
| 3. | Maintenance of a contingency plan  | Plan up to date as of July 2017                 | Yes                  |
| 4. | Maintenance and management of the stormwater system in accordance with application documentation | Site inspection and liaison with consent holder | Yes                  |
| 5. | All stormwater and produced water to be treated  | Site inspection                                 | Yes                  |
| 6. | Bunding of hazardous substances  | Site inspection                                 | Yes                  |
| 7. | Limits on contaminants in the discharge  | Sampling by consent holder                      | Yes                  |

Purpose: To discharge treated impounded stormwater [including washdown water and minor quantities of process water subject to potential contamination by hydrocarbons] from the Waihapa Production Station into the Ngaere Stream and to discharge treated stormwater from perimeter drains to land where it may enter the Ngaere Stream

|  | Condition requirement   | Means of monitoring during period under review   | Compliance achieved? |  |
|--|---|--|----------------------|--|
| 8.   | Limit on temperature increase in receiving water                | Not monitored during year under review   | N/A                  |  |
| 9.   | Discharge shall not have certain effects on the receiving water | Inspection   | Yes                  |  |
| 10.  | Monitoring data to be made available upon request               | Data received  | Yes                  |  |
| 11.  | Consent holder to remedy any erosion                            | Site inspections - no erosion noted  | Yes                  |  |
| 12.  | Optional review provision re environmental effects              | Not scheduled for consideration during year under review. Next consideration June 2022 | N/A                  |  |
| Overall assessment of consent compliance and environmental performance in respect of this consent  Overall assessment of administrative performance in respect of this consent |   |  |                      |  |

N/A = not applicable

Table 10 Summary of performance for consent 3767-3

|     | Purpose: To take water from the Ngaere Stream for utility and firewater purposes at the Waihapa<br>Production Station |  |                      |  |  |  |
|-----|---|--|----------------------|--|--|--|
|     | Condition requirement   | Means of monitoring during period under review                   | Compliance achieved? |  |  |  |
| 1.  | Limit on abstraction rate and volume  | Review of abstraction data                                       | Yes                  |  |  |  |
| 2.  | Water meter to be installed and maintained  | Inspections and liaison with consent holder                      | Yes                  |  |  |  |
| 3.  | Provision of water meter certification within 30 days and then every 5 years  | Documentation obtained in April 2015, next due before April 2020 | Yes                  |  |  |  |
| 4.  | Notify Council of recording equipment failure   | Liaison with consent holder, no issues during monitoring period  | Yes                  |  |  |  |
| 5.  | Consent holder to provide access to water meter   | Site inspections   | Yes                  |  |  |  |
| 6.  | Abstraction records to be provided to Council by 31 July annually   | Records received   | Yes                  |  |  |  |
| 7.  | Take to cease when Ngaere Stream flow is below 20 l/s   | Ratings curve to be established                                  | N/A                  |  |  |  |
| 8.  | Intake to be screened   | Site inspections   | Yes                  |  |  |  |
| 9.  | Installation of staff gauge to determine flow   | Installed in November 2016                                       | Yes                  |  |  |  |
| 10. | Lapse of consent  | Consent exercised  | N/A                  |  |  |  |

# Purpose: To take water from the Ngaere Stream for utility and firewater purposes at the Waihapa Production Station

| Condition requirement  | Means of monitoring during period under review   | Compliance achieved? |  |
|--|--|----------------------|--|
| 11. Review of consent  | Not scheduled for consideration during year under review. Next consideration June 2022 | N/A                  |  |
| Overall assessment of consent compliance and environmental performance in respect of this consent  Overall assessment of administrative performance in respect of this consent |  |                      |  |

Table 11 Summary of performance for consent 4049-3

Purpose: To discharge emissions into the air from the flaring of hydrocarbons at the Waihapa Production Station in association with production, processing and maintenance activities and in emergency situations, together with miscellaneous emissions

| 9   | together with miscellaneous emissions  |   |                      |  |  |  |
|-----|--|---|----------------------|--|--|--|
|     | Condition requirement  | Means of monitoring during period under review  | Compliance achieved? |  |  |  |
| 1.  | Adoption of best practicable option  | Site inspection                                 | Yes                  |  |  |  |
| 2.  | Provision of monthly flaring information   | Information received                            | Yes                  |  |  |  |
| 3.  | Annual report on flaring and emissions   | Report received                                 | Yes                  |  |  |  |
| 4.  | Maintenance of a flaring log   | Site inspection                                 | Yes                  |  |  |  |
| 5.  | Record of smoke emitting incidents and complaints  | Site inspection and liaison with consent holder | Yes                  |  |  |  |
| 6.  | Analysis of typical gas/condensate stream to be made available                               | Analysis provided                               | Yes                  |  |  |  |
| 7.  | Consultation prior to plant alterations  | Liaison with consent holder                     | Yes                  |  |  |  |
| 8.  | Notification of hazardous situations beyond the site boundary                                | Liaison with consent holder                     | Yes                  |  |  |  |
| 9.  | Notification prior to flaring  | Notifications received                          | Yes                  |  |  |  |
| 10. | Minimise emissions   | Site inspection and liaison with consent holder | Yes                  |  |  |  |
| 11. | Minimise flaring   | Site inspection and liaison with consent holder | Yes                  |  |  |  |
| 12. | Control of plant depressurisation rate   | Site inspection and liaison with consent holder | Yes                  |  |  |  |
| 13. | No offensive/ objectionable/obnoxious odour/dust/smoke at or beyond the site boundary        | Site inspection and air monitoring              | Yes                  |  |  |  |
| 14. | Discharged contaminants shall not be hazardous/ toxic/noxious at or beyond the site boundary | Site inspections and air monitoring             | Yes                  |  |  |  |

Purpose: To discharge emissions into the air from the flaring of hydrocarbons at the Waihapa Production Station in association with production, processing and maintenance activities and in emergency situations, together with miscellaneous emissions

| Condition requirement   | Means of monitoring during period under review   | Compliance achieved? |  |  |
|---|--|----------------------|--|--|
| 15. Limit on carbon monoxide at or beyond the site boundary                                       | Air monitoring   | Yes                  |  |  |
| 16. Limit on nitrogen dioxide at or beyond the site boundary                                      | Air monitoring   | Yes                  |  |  |
| 17. Limit on contaminants at or beyond the site boundary  | Air monitoring   | Yes                  |  |  |
| 18. Optional review of consent  | Not scheduled for consideration during year under review. Next consideration June 2022 | N/A                  |  |  |
| Overall assessment of consent compliance and environmental performance in respect of this consent |  |                      |  |  |
| Overall assessment of administrative performa   | nce in respect of this consent   | High                 |  |  |

Table 12 Evaluation of environmental performance over time

| Year    | Consent no     | High | Good | Improvement req | Poor |
|---------|----------------|------|------|-----------------|------|
|         | 3457-2         | 1    | -    | -               | -    |
| 2013-14 | 3767-2         | 1    | -    | -               | -    |
|         | 4049-3         | 1    | -    | -               | -    |
|         | 3457-2         | 1    | -    | -               | -    |
| 2014-15 | 3767-2         | 1    | -    | -               | -    |
|         | 4049-3         | 1    | -    | -               | -    |
|         | 3457-2         | 1    | -    | -               | -    |
| 2015-16 | 3767-2, 3767-3 | 1    | -    | -               | -    |
|         | 4049-3         | 1    | -    | -               | -    |
|         | 3457-2         | 1    | -    | -               | -    |
| 2016-17 | 3767-3         | 1    | -    | -               | -    |
|         | 4049-3         | 1    | -    | -               | -    |
|         | 3457-2         | 1    | -    | -               | -    |
| 2017-18 | 3767-3         | 1    | -    | -               | -    |
|         | 4049-3         | 1    | -    | -               | -    |
| Totals  |                | 15   | 0    | 0               | 0    |

During the year, the Company demonstrated an overall high level of both environmental performance and administrative compliance with the resource consents as defined in Section 1.1.4. There was one unauthorised incident recorded by the Council at the site, however this was in relation to deep well injection and relates to other consents held by the Company that are covered in a separate report.

### 3.4 Recommendations from the 2017-2018 Annual Report

In the 2017-2018 Annual Report, it was recommended:

- 1. THAT in the first instance, monitoring of consented activities at Waihapa Production Station and associated facilities in the 2018-2019 year continue at a similar level as in 2017-2018, with the addition of a one-off round of BTEX monitoring.
- 2. THAT should there be issues with environmental or administrative performance in 2017-2018, monitoring may be adjusted to reflect any additional investigation or intervention as found necessary.
- 3. THAT the option for a review of resource consent 3767-3 in June 2019, as set out in condition 11 of the consent, not be exercised, on the grounds that the current conditions are adequate.

All three recommendations were implemented during the 2018-2019 monitoring period.

### 3.5 Alterations to monitoring programmes for 2019-2020

In designing and implementing the monitoring programmes for air/water discharges in the region, the Council has taken into account:

- the extent of information already made available through monitoring or other means to date;
- its relevance under the RMA;
- the Council's obligations to monitor consented activities and their effects under the RMA;
- · the record of administrative and environmental performances of the consent holder; and
- reporting to the regional community.

The Council also takes into account the scope of assessments required at the time of renewal of permits, and the need to maintain a sound understanding of industrial processes within Taranaki exercising resource consents.

It is proposed that for 2019-2020 the monitoring programme is altered from 2018-2019, with a reduction in inspections from six to four.

It should be noted that the proposed programme represents a reasonable and risk-based level of monitoring for the site in question. The Council reserves the right to subsequently adjust the programme from that initially prepared, should the need arise if potential or actual non-compliance is determined at any time during 2019-2020.

### 4 Recommendations

- 1. THAT in the first instance, monitoring of consented activities at Waihapa Production Station and associated facilities in the 2019-2020 year be amended from that undertaken in 2018-2019, by reducing the number of inspections from six to four.
- 2. THAT should there be issues with environmental or administrative performance in 2019-2020, monitoring may be adjusted to reflect any additional investigation or intervention as found necessary.

### Glossary of common terms and abbreviations

The following abbreviations and terms may be used within this report:

Biomonitoring Assessing the health of the environment using aquatic organisms.

BTEX Benzene, toluene, ethylbenzene and xylenes (BTEX).

Bund A wall around a tank to contain its contents in the case of a leak.

Conductivity Conductivity, an indication of the level of dissolved salts in a sample, usually

measured at 25°C and expressed in mS/m.

DWI Deep well injection.

q/m<sup>3</sup> Grams per cubic metre, and equivalent to milligrams per litre (mg/L). In water, this is

also equivalent to parts per million (ppm), but the same does not apply to gaseous

mixtures.

Incident An event that is alleged or is found to have occurred that may have actual or

potential environmental consequences or may involve non-compliance with a consent or rule in a regional plan. Registration of an incident by the Council does

not automatically mean such an outcome had actually occurred.

Intervention Action/s taken by Council to instruct or direct actions be taken to avoid or reduce

the likelihood of an incident occurring.

Investigation Action taken by Council to establish what were the circumstances/events

surrounding an incident including any allegations of an incident.

Incident Register The Incident Register contains a list of events recorded by the Council on the basis

that they may have the potential or actual environmental consequences that may

represent a breach of a consent or provision in a Regional Plan.

L/s Litres per second.

LEL Lower Explosive Limit. The percentage of the lower explosive limit, expressed as

methane, that is detected in the air sampled

m<sup>2</sup> Square Metres.

mg/m3 Milligrams per cubic metre

MCI Macroinvertebrate community index; a numerical indication of the state of biological

life in a stream that takes into account the sensitivity of the taxa present to organic

pollution in stony habitats.

MfE Ministry for the Environment.

Mixing zone The zone below a discharge point where the discharge is not fully mixed with the

receiving environment. For a stream, conventionally taken as a length equivalent to

7 times the width of the stream at the discharge point.

mS/m Millisiemens per metre.

NES National Environmental Standards

NOx Nitrogen oxides

NTU Nephelometric Turbidity Unit, a measure of the turbidity of water.

O&G Oil and grease, defined as anything that will dissolve into a particular organic

solvent (e.g. hexane). May include both animal material (fats) and mineral matter

(hydrocarbons).

pH A numerical system for measuring acidity in solutions, with 7 as neutral. Numbers

lower than 7 are increasingly acidic and higher than 7 are increasingly alkaline. The

scale is logarithmic i.e. a change of 1 represents a ten-fold change in strength. For

example, a pH of 4 is ten times more acidic than a pH of 5.

Physicochemical Measurement of both physical properties (e.g. temperature, clarity, density) and

chemical determinants (e.g. metals and nutrients) to characterise the state of an

environment.

PM<sub>10</sub>, Relatively fine airborne particles (less than 10 micrometre diameter).

Resource consent Refer Section 87 of the RMA. Resource consents include land use consents (refer

Sections 9 and 13 of the RMA), coastal permits (Sections 12, 14 and 15), water

permits (Section 14) and discharge permits (Section 15).

RMA Resource Management Act 1991 and including all subsequent amendments.

SS Suspended solids.

SQMCI Semi quantitative macroinvertebrate community index.

Temp Temperature, measured in °C (degrees Celsius).

Turb Turbidity, expressed in NTU.

UI Unauthorised Incident.

VOC Volatile organic compounds

For further information on analytical methods, contact a Science Services Manager.

### Bibliography and references

- Blakemore, K (2018): Biomonitoring of the Ngaere Stream in relation to the Waihapa Production Station, September 2018 (KB068).
- Ministry for the Environment. 2018. *Best Practice Guidelines for Compliance, Monitoring and Enforcement under the Resource Management Act 1991*. Wellington: Ministry for the Environment.
- Taranaki Regional Council (2019): *NZEC Deep Well Injection Monitoring Programme Annual Report 2018-2019*. Technical Report 2019-32.
- Taranaki Regional Council (2019): TWN Limited Partnership Waihapa Production Station Monitoring Programme Annual Report 2017-2018. Technical Report 2018-43.
- Taranaki Regional Council (2017): TWN Limited Partnership Waihapa Production Station Monitoring Programme Annual Report 2016-2017. Technical Report 2017-53.
- Taranaki Regional Council (2016): TWN Limited Partnership Waihapa Production Station Monitoring Programme Annual Report 2015-2016. Technical Report 2016-20.
- Taranaki Regional Council (2016): TWN Limited Partnership Waihapa Production Station Monitoring Programme Annual Report 2014-2015. Technical Report 2015-96.
- Taranaki Regional Council (2015): TWN Limited Partnership Waihapa Production Station Monitoring Programme Annual Report 2013-2014. Technical Report 2014-49.
- Taranaki Regional Council (2013): *Origin Energy Resources NZ Ltd Rimu and Waihapa Production Stations Monitoring Programmes Biennial Report 2011-2013*. Technical Report 2013-55.
- Taranaki Regional Council (2011): *Origin Energy Resources NZ Ltd, Rimu and Waihapa Production Stations Monitoring Programmes Annual Report 2010-2011.* Technical Report 2011-77.
- Taranaki Regional Council (2010): *Origin Energy Resources NZ Ltd Rimu and Waihapa Production Stations Monitoring Programmes Annual Report 2009-2010.* Technical Report 2010-94.
- Taranaki Regional Council (2009): *Origin Energy Resources NZ Ltd Rimu and Waihapa Production Stations Monitoring Programmes Annual Report 2008-2009*. Technical Report 2009-29.
- Taranaki Regional Council (2008): Swift Energy NZ Ltd Monitoring Report 2007-2008. Technical Report 08-13.
- Taranaki Regional Council (2007): Swift Energy NZ Ltd Monitoring Report 2006-2007. Technical Report 07-
- Taranaki Regional Council (2006): Swift Energy NZ Ltd Monitoring Report 2005-2006. Technical Report 06-54.
- Taranaki Regional Council (2005): Swift Energy NZ Ltd Monitoring Report 2004-2005. Technical Report 05-58.
- Taranaki Regional Council (2004): Swift Energy NZ Ltd Monitoring Report 2003-2004. Technical Report 04-73.
- Taranaki Regional Council (2003): Swift Energy NZ Ltd Monitoring Report 2002-2003. Technical Report 03-79.
- Taranaki Regional Council (2002): Swift Energy NZ Ltd Monitoring Report 2001-2002. Technical Report 02-66.
- Taranaki Regional Council (2002): Fletcher Challenge Energy Taranaki Ltd Monitoring Programme Annual Report 2001-2002. Technical Report 02-47.
- Taranaki Regional Council (2001): Fletcher Challenge Energy Taranaki Ltd Monitoring Programme Annual Report 2000-2001. Technical Report 01-83.
- Taranaki Regional Council (2000): Fletcher Challenge Energy Taranaki Ltd Monitoring Programme Annual Report 1999-2000. Technical Report 00-24.

- Taranaki Regional Council (1999): Fletcher Challenge Energy Taranaki Ltd Monitoring Programme Annual Report 1998-1999. Technical Report 99-16.
- Taranaki Regional Council (1998): Fletcher Challenge Energy Taranaki Ltd Air and Water Monitoring Report 1997/98. Technical Report 98-61.
- Taranaki Regional Council (1997): Fletcher Challenge Energy Taranaki Ltd Air and Water Monitoring Report 1996/97. Technical Report 97-51.
- Taranaki Regional Council (1996): *Petrocorp Exploration Ltd Air and Water Monitoring Report 1995/96*. Technical Report 96-60.
- Taranaki Regional Council (1995): *Petrocorp Exploration Ltd Air and Water Monitoring Report 1994/95*. Technical Report 95-54.
- Taranaki Regional Council (1994): *Petrocorp Exploration Ltd Air and Water Monitoring Report 1993/94*. Technical Report 94-73.
- Taranaki Regional Council (1993): *Petrocorp Exploration Ltd Air and Water Monitoring Report 1992/93*. Technical Report 93-35A.
- Taranaki Regional Council (1992): *Petrocorp Exploration Ltd Air and Water Monitoring Report 1991/92*. Technical Report 92-25.
- Taranaki Regional Council (1991): *Petrocorp Exploration Ltd Air and Water Monitoring Report 1990/91*. Technical Report 91-25.
- Taranaki Regional Council (1990): *Petrocorp Exploration Ltd Air and Water Monitoring Report 1989/90*. Technical Report 90-14.
- Tkachenko, V (2019): Monitoring of nitrogen oxides (NOx) levels in Taranaki near the NOx emitting sites, year 2018-2019, June 2019.
- Tkachenko, V (2019): Air monitoring survey of hydrocarbon compounds (BTEX) in the Taranaki region 2019, August 2019.
- Tkachenko, V (2019): Ambient Gas (PM10, CO and LEL) Monitoring at Waihapa Production Station during the 2018-2019 monitoring year, November 2019.
- Thomas, B (2019): Biomonitoring of the Ngaere Stream in relation to the Waihapa Production Station, March 2019 (BT104).

# Appendix I

# Resource consents held by TWN Limited Partnership

(For a copy of the signed resource consent please contact the TRC Consents department)

| Consent number | Purpose   | Granted           | Review       | Expires      |  |  |  |  |
|----------------|---|-------------------|--------------|--------------|--|--|--|--|
|                | Water discharge permit  |                   |              |              |  |  |  |  |
| 3457-2         | To discharge treated impounded stormwater [including washdown water and minor quantities of process water subject to potential contamination by hydrocarbons] from the Waihapa Production Station into the Ngaere Stream and to discharge treated stormwater from perimeter drains to land where it may enter the Ngaere Stream | September<br>2009 | June<br>2022 | June<br>2028 |  |  |  |  |
|                | Water abstraction permit  |                   |              |              |  |  |  |  |
| 3767-3         | To take water from the Ngaere Stream for utility and firewater purposes at the Waihapa Production Station   | March 2016        | June<br>2022 | June<br>2034 |  |  |  |  |
|                | Air discharge permit  |                   |              |              |  |  |  |  |
| 4049-3         | To discharge emissions into the air from the flaring of hydrocarbons at the Waihapa Production Station in association with production, processing and maintenance activities and in emergency situations, together with miscellaneous emissions   | October<br>2009   | June<br>2022 | June<br>2028 |  |  |  |  |

### Water abstraction permits

Section 14 of the RMA stipulates that no person may take, use, dam or divert any water, unless the activity is expressly allowed for by a resource consent or a rule in a regional plan, or it falls within some particular categories set out in Section 14. Permits authorising the abstraction of water are issued by the Council under Section 87(d) of the RMA.

### Water discharge permits

Section 15(1)(a) of the RMA stipulates that no person may discharge any contaminant into water, unless the activity is expressly allowed for by a resource consent or a rule in a regional plan, or by national regulations. Permits authorising discharges to water are issued by the Council under Section 87(e) of the RMA.

### Air discharge permits

Section 15(1)(c) of the RMA stipulates that no person may discharge any contaminant from any industrial or trade premises into air, unless the activity is expressly allowed for by a resource consent, a rule in a regional plan, or by national regulations. Permits authorising discharges to air are issued by the Council under Section 87(e) of the RMA.

### Discharges of wastes to land

Sections 15(1)(b) and (d) of the RMA stipulate that no person may discharge any contaminant onto land if it may then enter water, or from any industrial or trade premises onto land under any circumstances, unless the activity is expressly allowed for by a resource consent, a rule in a regional plan, or by national regulations. Permits authorising the discharge of wastes to land are issued by the Council under Section 87(e) of the RMA.

### Land use permits

Section 13(1)(a) of the RMA stipulates that no person may in relation to the bed of any lake or river use, erect, reconstruct, place, alter, extend, remove, or demolish any structure or part of any structure in, on, under, or over the bed, unless the activity is expressly allowed for by a resource consent, a rule in a regional plan, or by national regulations. Land use permits are issued by the Council under Section 87(a) of the RMA.

# Coastal permits

Section 12(1)(b) of the RMA stipulates that no person may erect, reconstruct, place, alter, extend, remove, or demolish any structure that is fixed in, on, under, or over any foreshore or seabed, unless the activity is expressly allowed for by a resource consent, a rule in a regional plan, or by national regulations. Coastal permits are issued by the Council under Section 87(c) of the RMA.

# Discharge Permit Pursuant to the Resource Management Act 1991 a resource consent is hereby granted by the Taranaki Regional Council

Name of TWN Limited Partnership

Consent Holder: P O Box 8440

**NEW PLYMOUTH 4342** 

Decision Date: 27 July 2009

Commencement Date: 27 July 2009

# **Conditions of Consent**

Consent Granted: To discharge treated impounded stormwater [including

washdown water and minor quantities of process water subject to potential contamination by hydrocarbons] from the Waihapa Production Station into the Ngaere Stream and to discharge treated stormwater from perimeter drains to land where it may enter the Ngaere Stream at or

about (NZTM) 1717334E-5642168N

Expiry Date: 1 June 2028

Review Date(s): June 2016, June 2022

Site Location: Waihapa Production Station, Bird Road, Stratford

Legal Description: Sec 10 Blk III Ngaere SD

Catchment: Patea

Tributary: Ngaere

For General, Standard and Special conditions pertaining to this consent please see reverse side of this document

### **General conditions**

- a) On receipt of a requirement from the Chief Executive, Taranaki Regional Council the consent holder shall, within the time specified in the requirement, supply the information required relating to the exercise of this consent.
- b) Unless it is otherwise specified in the conditions of this consent, compliance with any monitoring requirement imposed by this consent must be at the consent holder's own expense.
- c) The consent holder shall pay to the Council all required administrative charges fixed by the Council pursuant to section 36 in relation to:
  - i) the administration, monitoring and supervision of this consent; and
  - ii) charges authorised by regulations.

## **Special conditions**

- 1. Notwithstanding any other condition of this consent, the consent holder shall at all times adopt the best practicable option, as defined in section 2 of the Resource Management Act 1991, to prevent or minimise any actual or likely adverse effect on the environment associated with the discharge of contaminants from the site.
- 2. Stormwater discharged shall be collected from a catchment area of no more than 5 hectares.
- 3. The consent holder shall maintain a contingency plan outlining measures and procedures to be undertaken to prevent spillage or accidental discharge of contaminants not licensed by this consent and measures to avoid, remedy or mitigate the environmental effects of such a spillage or discharge. No changes shall be made to the contingency plan without the prior approval of the Chief Executive, Taranaki Regional Council.
- 4. The management and maintenance of the stormwater treatment system shall be undertaken in general accordance with the information submitted in support of consent application 5217.
- 5. All stormwater and produced water shall be directed for treatment through the stormwater treatment system, identified under condition 4 of this consent, before being discharged.
- 6. Any above ground hazardous substances storage areas shall be bunded with drainage to an appropriate treatment system.

7. Constituents of the discharge shall meet the standards shown in the following table.

| Constituent                    | Standard  |  |  |
|--------------------------------|---|--|--|
| pH                             | Within the range 6.0 to 9.0                         |  |  |
| suspended solids               | Concentration not greater than 100 gm <sup>-3</sup> |  |  |
| total recoverable hydrocarbons | Concentration not greater than 15 gm <sup>-3</sup>  |  |  |
| chloride                       | Concentration not greater than 50 gm <sup>-3</sup>  |  |  |

This condition shall apply before entry of the treated stormwater into the receiving waters of the Ngaere Stream, or onto/into land, at a designated sampling point(s) approved by the Chief Executive, Taranaki Regional Council.

- 8. After allowing for a mixing zone of 25 metres, the discharge shall not give rise to an increase in temperature of more than 2 degrees Celsius within the Ngaere Stream.
- 9. After allowing for a mixing zone of 25 metres, the discharge shall not give rise to any of the following effects in the Ngaere Stream:
  - a) the production of any conspicuous oil or grease films, scums or foams, or floatable or suspended materials;
  - b) any conspicuous change in the colour or visual clarity;
  - c) any emission of objectionable odour;
  - d) the rendering of fresh water unsuitable for consumption by farm animals;
  - e) any significant adverse effects on aquatic life.
- 10. Results of the water samples taken from the firewater pond [undertaken prior to the release of stormwater from the facility] shall be made available to the Chief Executive, Taranaki Regional Council, on request.
- 11. Any erosion, scour or instability of the bed or banks of the Ngaere Stream that is attributable to the discharges authorised by this consent shall be remedied by the consent holder.
- 12. In accordance with section 128 and section 129 of the Resource Management Act 1991, the Taranaki Regional Council may serve notice of its intention to review, amend, delete or add to the conditions of this resource consent by giving notice of review during the month of June 2016 and/or June 2022, for the purpose of ensuring that the conditions are adequate to deal with any adverse effects on the environment arising from the exercise of this resource consent, which were either not foreseen at the time the application was considered or which it was not appropriate to deal with at the time.

Signed at Stratford on 1 November 2013

For and on behalf of Taranaki Regional Council

Director-Resource Management

# Water Permit Pursuant to the Resource Management Act 1991 a resource consent is hereby granted by the Taranaki Regional Council

Name of TWN Limited Partnership

Consent Holder: PO Box 8440

New Plymouth 4342

Decision Date: 17 March 2016

Commencement Date: 17 March 2016

# **Conditions of Consent**

Consent Granted: To take water from the Ngaere Stream for utility and

firewater purposes at the Waihapa Production Station

Expiry Date: 1 June 2034

Review Date(s): June 2019 and 3 yearly thereafter

Site Location: Waihapa Production Station, 593 Bird Road, Stratford

Grid Reference (NZTM) 1717395E-5642260N

Catchment: Patea

Tributary: Ngaere

For General, Standard and Special conditions pertaining to this consent please see reverse side of this document

### **General condition**

a. The consent holder shall pay to the Taranaki Regional Council all the administration, monitoring and supervision costs of this consent, fixed in accordance with section 36 of the Resource Management Act 1991.

# **Special conditions**

- 1. The rate of taking shall not exceed 2.8 litres per second, and the volume taken in any 24 hour period ending at midnight (New Zealand Standard Time) shall not exceed 240 cubic metres.
- 2. Before exercising this consent the consent holder shall install, and thereafter maintain a water meter at the site of taking (or a nearby site in accordance with Regulation 10 of the Resource Management (Measurement and Reporting of Water Takes) Regulations 2010. The water meter shall be tamper-proof and shall measure and record the rate and volume of water taken to an accuracy of  $\pm$  5%.
  - Note: Water meters must be installed, and regularly maintained, in accordance with manufacturer's specifications in order to ensure that they meet the required accuracy. Even with proper maintenance water meters have a limited lifespan.
- 3. The consent holder shall provide the Chief Executive, Taranaki Regional Council with a document from a suitably qualified person certifying that water measuring and recording equipment required by the conditions of this consent ('the equipment'):
  - (a) has been installed and/or maintained in accordance with the manufacturer's specifications; and/or
  - (b) has been tested and shown to be operating to an accuracy of  $\pm 5\%$ .

The documentation shall be provided:

- (i) within 30 days of the installation of a water meter;
- (ii) at other times when reasonable notice is given and the Chief Executive, Taranaki Regional Council has reasonable evidence that the equipment may not be functioning as required by this consent; and
- (iii) no less frequently than once every five years.
- 4. If any measuring or recording equipment breaks down, or for any reason is not operational, the consent holder shall advise the Chief Executive, Taranaki Regional Council immediately. Any repairs or maintenance to this equipment must be undertaken by a suitably qualified person and a maintenance report provided to the Chief Executive, Taranaki Regional Council within 30 days of the work occurring.

### Consent 3767-3.0

- 5. Any water meter shall be accessible to Taranaki Regional Council officers at all reasonable times for inspection and/or data retrieval.
- 6. The records of water taken shall:
  - (a) be in a format that, in the opinion of the Chief Executive, Taranaki Regional Council, is suitable for auditing;
  - (b) be maintained by the consent holder by recording the meter reading and the date of the reading at daily intervals.
  - (c) specifically record the water taken as 'zero' when no water is taken; and
  - (d) for each 12-month period ending on 30 June, be provided to the Chief Executive, Taranaki Regional Council within one month after end of that period.
- 7. No taking shall occur when the flow in the Ngaere Stream/River immediately downstream of the intake point is less than 20 litres per second.
  - *Note:* Taking water required for fire fighting purposes is not restricted by this condition.
- 8. The consent holder shall ensure that the intake is screened to avoid fish (in all stages of their life-cycle) entering the intake or being trapped against the screen.
- 9. A staff gauge shall be installed and a low flow rating curve established and maintained that determines the flow in the Ngaere Stream immediately downstream of the take site. The cost of the installation, and the establishment and maintenance of the rating shall be met by the consent holder.
  - Note: The installation of the staff gauge and establishment of the rating will be undertaken by the Council and included in the monitoring programme.
- 10. This consent shall lapse on 31 March 2021, unless the consent is given effect to before the end of that period or the Taranaki Regional Council fixes a longer period pursuant to section 125(1)(b) of the Resource Management Act 1991.

### Consent 3767-3.0

- 11. In accordance with section 128 and section 129 of the Resource Management Act 1991, the Taranaki Regional Council may serve notice of its intention to review, amend, delete or add to the conditions of this resource consent by giving notice of review during the month of June 2019 and at 3 yearly intervals thereafter for the purposes of:
  - (a) ensuring that the conditions are adequate to deal with any adverse effects on the environment arising from the exercise of this resource consent, which were either not foreseen at the time the application was considered or which it was not appropriate to deal with at the time; and/or
  - (b) requiring continuous measuring and recording of the flow immediately downstream of the take site; and/or
  - (c) requiring any data collected in accordance with the conditions of this consent to be transmitted directly to the Taranaki Regional Council's computer system, in a format suitable for providing a 'real time' record over the internet.

Signed at Stratford on 17 March 2016

For and on behalf of Taranaki Regional Council

\_\_\_\_\_

A D McLay

**Director - Resource Management** 

# Discharge Permit Pursuant to the Resource Management Act 1991 a resource consent is hereby granted by the Taranaki Regional Council

Name of TWN Limited Partnership

Consent Holder: P O Box 8440

**NEW PLYMOUTH 4342** 

Decision Date: 6 October 2009

Commencement Date: 6 October 2009

# **Conditions of Consent**

Consent Granted: To discharge emissions into the air from the flaring of

hydrocarbons at the Waihapa Production Station in

association with production, processing and maintenance activities and in emergency situations, together with

miscellaneous emissions at or about (NZTM)

1717334E-5642168N

Expiry Date: 1 June 2028

Review Date(s): June 2011, June 2016, June 2022

Site Location: Waihapa Production Station, Bird Road, Stratford

Legal Description: Sec 10 Blk III Ngaere SD

For General, Standard and Special conditions pertaining to this consent please see reverse side of this document

### **General conditions**

- a) On receipt of a requirement from the Chief Executive, Taranaki Regional Council the consent holder shall, within the time specified in the requirement, supply the information required relating to the exercise of this consent.
- b) Unless it is otherwise specified in the conditions of this consent, compliance with any monitoring requirement imposed by this consent must be at the consent holder's own expense.
- c) The consent holder shall pay to the Council all required administrative charges fixed by the Council pursuant to section 36 in relation to:
  - i) the administration, monitoring and supervision of this consent; and
  - ii) charges authorised by regulations.

## **Special conditions**

#### **Exercise of consent**

1. The consent holder shall at all times adopt the best practicable option [as defined in section 2 of the Resource Management Act 1991] to prevent or minimise any actual or likely adverse effects on the environment associated with the discharge of contaminants into the environment arising from the emissions to air from the flare.

## Recording and submitting information

- 2. The consent holder shall supply to the Taranaki Regional Council each month a copy of flaring information comprising: the type and amount of material flared [including any gas used to maintain a pilot flame], the date this was flared, the reason why flaring was undertaken, and an indication of whether smoke was produced from such flaring events.
- 3. The consent holder shall provide to the Taranaki Regional Council during May of each year, for the duration of this consent, a report:
  - a) detailing gas combustion at the production station flare, including but not restricted to routine operational flaring and flaring logged in accordance with condition 4;
  - b) detailing any measures that have been undertaken by the consent holder to improve the energy efficiency of the production station;
  - c) detailing any measures to reduce smoke emissions;
  - d) detailing any measures to reduce flaring,
  - e) addressing any other issue relevant to the minimisation or mitigation of emissions from the production station flare; and
  - f) detailing any complaints received and any measures undertaken to address complaints.

- 4. The consent holder shall keep and maintain a log of all continuous flaring incidents lasting longer than 5 minutes and any intermittent flaring lasting for an aggregate of 10 minutes or longer in any 60-minute period. The log shall contain the date, the start and finish times, the quantity and type of material flared, and the reason for flaring. The log shall be made available to the Chief Executive, Taranaki Regional Council, upon request, and summarised annually in the report required under condition 3. Flaring, under normal operation in the low pressure flare, of rich monoethylene glycol degasser vapour, condensate tank vapours, non-condensibles from tri-ethylene glycol/mono-ethylene glycol regeneration and purge gas shall be excluded from this requirement.
- 5. The consent holder shall keep and make available to the Chief Executive, Taranaki Regional Council, upon request, a record of all smoke emitting incidents, noting time, duration and cause. The consent holder shall also keep, and make available to the Chief Executive, upon request, a record of all complaints received as a result of the exercise of this consent.

### Information and notification

- 6. The consent holder shall make available to the Chief Executive, Taranaki Regional Council upon request, an analysis of a typical gas and/or condensate stream from the Waihapa field, covering sulphur compound content and the content of compounds containing six or more carbon atoms in their molecular structure.
- 7. Prior to undertaking any alterations to the plant equipment, processes or operations, which may substantially alter the nature or quantity of flare emissions other than as described in the consent application, the consent holder shall first consult with the Chief Executive, Taranaki Regional Council, and shall obtain any necessary approvals under the Resource Management Act 1991.
- 8. Any incident whereby the discharge of emissions to air has potential or actual adverse environmental effects which has caused or is liable to cause a substantiated complaint, or a hazardous situation beyond the boundary of the property on which the production station flare is located, shall be notified to the Taranaki Regional Council, as soon as possible, followed by a written report to the Chief Executive, Taranaki Regional Council, within one week of the incident, with comment about the measures taken to minimise the impact of the incident and to prevent re-occurrence.
- 9. The consent holder shall notify the Chief Executive, Taranaki Regional Council, as soon as practicable, whenever the continuous flaring of hydrocarbons [other than the flaring of rich mono-ethylene glycol degasser vapour, condensate tank vapours, non-condensibles from tri-ethylene glycol/mono-ethylene glycol regeneration and purge gas] is expected to occur for more than five minutes in duration.

### Preventing and minimising emissions

- 10. The consent holder shall minimise the emissions and impacts of air contaminants discharged from the flare by the selection of the most appropriate process equipment, process control equipment, emission control equipment, methods of control, supervision and operation, and the proper and effective operation, supervision, control and maintenance of all equipment and processes.
- 11. All practicable steps shall be taken to minimise flaring.
- 12. Other than in emergencies, the rate of depressurisation of the plant, or sections of the plant, shall be managed to prevent dense black smoke from being discharged from the flare.
- 13. The discharges authorised by this consent shall not, whether alone or in conjunction with any other emissions from the site arising through the exercise of any other consent, give rise to any levels of odour or dust or smoke that are offensive or obnoxious or objectionable at or beyond the property boundary.
- 14. The consent holder shall not discharge any contaminant to air from the site at a rate or a quantity such that the contaminant, whether alone or in combination with other contaminants, is or is liable to be hazardous or toxic or noxious at or beyond the boundary of the property where the production station is located.
- 15. The consent holder shall control all discharges of carbon monoxide to the atmosphere from the flare, whether alone or in conjunction with any other emissions from the site arising through the exercise of any other consent, in order that the maximum ground level concentration of carbon monoxide arising from the exercise of this consent measured under ambient conditions does not exceed 10 milligrams per cubic metre [eight-hour average exposure], or 30 milligrams per cubic metre [one-hour average exposure] at or beyond the boundary of the property on which the production station flare is located.
- 16. The consent holder shall control all discharges of nitrogen dioxide or its precursors to the atmosphere from the flare, whether alone or in conjunction with any other discharges to the atmosphere from the site arising through the exercise of any other consent, in order that the maximum ground level concentration of nitrogen dioxide arising from the exercise of this consent measured under ambient conditions does not exceed 200 micrograms per cubic metre [one hour average exposure], or 100 micrograms per cubic metre [twenty-four hour average exposure], at or beyond the boundary of the property on which the production station flare is located.

### Consent 4049-3

- 17. The consent holder shall control discharges to the atmosphere from the flare of contaminants other than carbon dioxide, carbon monoxide, and nitrogen oxides, whether alone or in conjunction with any other emissions from the site arising through the exercise of any other consent, in order that the maximum ground level concentration for any particular contaminant arising from the exercise of this consent, measured at or beyond the boundary of the property on which the production station flare is located, is not increased above background levels:
  - a) by more than 1/30th of the relevant Workplace Exposure Standard-Time Weighted Average [exposure averaged over a duration as specified for the Workplace Exposure Standard-Time Weighted Average], or by more than 1/10th of the Workplace Exposure Standard-Short Term Exposure Limit over any short period of time [all terms as defined in Workplace Exposure Standards, 2002, Department of Labour]; or
  - b) if no Short Term Exposure Limit is set, by more than the General Excursion Limit at any time [all terms as defined in Workplace Exposure Standards, 2002, Department of Labour].

#### Review

- 18. In accordance with section 128 and section 129 of the Resource Management Act 1991, the Taranaki Regional Council may serve notice of its intention to review, amend, delete or add to the conditions of this resource consent by giving notice of review during the month of June 2011 and/or June 2016 and/or June 2022, for the purposes of:
  - a) dealing with any significant adverse effect on the environment arising from the exercise of the consent which was not foreseen at the time the application was considered or which it was not appropriate to deal with at the time; and/or
  - b) requiring the consent holder to adopt the best practicable option to remove or reduce any adverse effect on the environment caused by the discharge; and/or
  - c) to alter, add or delete limits on mass discharge quantities or discharge or ambient concentrations of any contaminant or contaminants.

Signed at Stratford on 1 November 2013

For and on behalf of Taranaki Regional Council

**Director-Resource Management**