South Taranaki District Council Opunake Wastewater Treatment System Monitoring Programme Annual Report 2013-2014 Technical Report 2014-17

ISSN: 0114-8184 (Print) ISSN: 1178-1467 (Online) Document:1370527 (Word) Document:1410565 (Pdf)

Taranaki Regional Council Private Bag 713 STRATFORD

October 2014

Executive summary

The South Taranaki District Council operates the Opunake Wastewater Treatment System located to the west of Opunake, in the Heimama catchment, and holds resource consents to allow it to discharge treated wastewater to land and natural water, and a coastal permit to discharge comminuted wastewater via an ocean outfall into the Tasman Sea. The consent to discharge treated wastewater to land allows for a limited discharge to natural water in recognition of improved reticulation to capture highly treated overland flow and discharge this in a controlled manner. The coastal permit was renewed in August 2004 for a period of 14 years. A consent is also held to place and maintain the outfall within the coastal marine area at Middleton Bay. This report for the period July 2013-June 2014 describes the monitoring programme implemented by the Taranaki Regional Council to assess the environmental performance during the period under review, and the results and effects of the consent holder's activities.

South Taranaki District Council holds three resource consents, which include a total of 32 special conditions setting out the requirements that the South Taranaki District Council must satisfy in respect of the Opunake Wastewater Treatment Plant.

The Council's monitoring programme included four inspections, physicochemical and bacteriological sampling of wastewaters, bacteriological surveys of the coastal receiving waters, and recreational bacteriological surveys of the receiving waters of the Tasman Sea (at Opunake Beach and Middleton Bay).

The monitoring showed that no operational problems were associated with this wastewater treatment scheme during the monitoring period. No overland flow from the wetland area and no overflows from the trench disposal system occurred, with the upgraded reticulation from the trench system operating as designed. The trend of a reduction in the use of the ocean outfall continued following sewer system stormwater infiltration reduction and the late 2006 installation of a separation chamber prior to the pump station in the sewerage reticulation, with no overflows to the ocean outfall occurring over the period and only two brief overflow events since 2006. The renewed coastal permit incorporates proposals for a much reduced frequency of usage and involves reticulation upgrades which were completed by late 2006. Therefore, no additional bacteriological coastal water monitoring was required during the period.

The treatment system was well maintained and operated during the period with a high standard of treated wastewater discharged and minimal measurable impacts on coastal receiving waters which only occasionally exceeded shellfish-gathering guidelines. Bacteriological contact recreational water quality at Opunake Beach and Middleton Bay was very high during the summer continuing the trend of the last twenty-one summers at these popular recreational sites. (It may be noted that Opunake Beach is generally the region's 'cleanest' bathing beach in terms of bacteriological quality). The chlorophyll-a levels were indicative of a good microfloral component of the pond-wetland system, typical of a well-performing system, with the exception of late winter when low levels followed wet weather conditions, indicative of stormwater dilution within the system. Overall, the consent holder demonstrated a high level of environmental performance and compliance with the resource consent for the WWTP and a high level of compliance for the ocean outfall consent.

Appropriate monitoring programmes are proposed for both the discharge consent and the coastal permit. There is a requirement for increased bacteriological monitoring of ocean outfall discharges should usage of this outfall occur during the contact recreational season. However, in recognition of completion of the significant reticulation upgrade (to reduce the frequency of usage), and the successful operation of this upgrade, aspects of the programme were lessened in intensity in recent years but have been incorporated within the Council's state of the environment monitoring programme. No reviews of the coastal permit remain prior to expiry in 2018 while a review of the discharge consent (optional in June 2014) was not considered necessary. A requirement for a meeting with interested submitters to the coastal permit was identified for the 2013-2014 period but as was the case with the previous meeting (in 2011-2012), it was unnecessary as no parties had issues relating to the consent which required such a meeting.

Table of contents

			Page
1.	Intro	oduction	1
	1.1	 Compliance monitoring programme reports and the Resource Management Act 1991 1.1.1 Introduction 1.1.2 Structure of this report 1.1.3 The Resource Management Act (1991) and monitoring 1.1.4 Evaluation of environmental performance 	1 1 1 2
	1.2	Resource consents 1.2.1 Water discharge permits	4 4
	1.3	 Treatment plant system 1.3.1 Background 1.3.2 Past operational problems 1.3.3 WWTP refurbishment, 2004 to 2010 	4 4 8 8
	1.4	 Monitoring programme 1.4.1 Introduction 1.4.2 Programme liaison and management 1.4.3 Site inspections 1.4.4 Wastewater and receiving water quality sampling 	9 9 9 9 9
2.	Resu	ılts	10
	2.1 2.2	Inspections of treatment system operation Operational problems 2.2.1 Sewage pumping station overflows 2.2.2 Surface overland flow of wetland treated effluent	10 11 12 13
	2.3	 Results of wastewater treatment plant and receiving water monitoring 2.3.1 Plant performance 2.3.2 Treated wastes disposal 2.3.3 Microflora of the treatment system 	13 14 14 16 17
	2.4	 Results of receiving environment monitoring 2.4.1 Introduction 2.4.2 Tasman Sea mixing zone compliance water quality monitoring 2.4.2.1 2013-2014 programme 2.4.2.2 Summary of impact monitoring on receiving waters 2.4.3 Bacteriological recreational water quality monitoring 2.4.3.1 Background 2.4.3.2 2013- 2014 programme 2.4.3.3 Guidelines for contact recreation 2.4.3.3.1 Background 2.4.3.3.2 2003 Guidelines 2.4.3.3.3 Suitability for recreation grading (SFRG) of sites 2.4.3 Biological receiving water monitoring 	 18 19 19 21 22 25 27 27 27 27 27 28 28 29
	2.5	Erosion surveys	29
	2.6	Investigations, interventions, and incidents	30

	2.7	Stakeholders' meeting	30
3.	Disc	ussion	31
	3.1	Discussion of plant performance	31
	3.2	Environmental effects of exercise of water permits	31
	3.3	Evaluation of performance	32
	3.4	Recommendations from the 2012-2013 Annual Report	33
	3.5	Alterations to the monitoring programme for 2014-2015	34
	3.6	Exercise of optional review of consents	34
4.	Reco	mmendations	36
5.	Ackr	nowledgements	36
Bibli	ograpl	ny	39
App	endix	Resource consents held by South Taranaki District Council	

ii

List of tables

		Page
Table 1	Dissolved oxygen measurements from the Opunake	0
	wastewater treatment system's oxidation pond and	
	combined wetlands	10
Table 2	Results of comparative sampling surveys of the Opunake	
	wastewater treatment system during the 2013-2014 period	14
Table 3	Results of effluent nutrient analyses from the Opunake	
	wastewater treatment system during the 2013-2014 period	15
Table 4	Ranges for results of Opunake wastewater treatment system	
	effluent analyses recorded for the period 1994 to June 2013	15
Table 5	Results of effluent analyses of wetland/trench final effluent	
	from the Opunake wastewater treatment system during the	
	2013-2014 period	16
Table 6	Ranges of results of soakage trench overland flow and	
	controlled wetland trench final effluent discharges recorded	
	for the period 1994 to 2013	17
Table 7	Chlorophyll-a measurements from the surface of the	
	Opunake oxidation pond at the perimeter adjacent to the	
	outlet	18
Table 8	Sampling site locations in relation to the Opunake WWTP	
	soakage trench system discharge	19
Table 9	Results of the receiving waters survey of 21 August 2013	
	(high tide: 0937)	20
Table 10	Results of the receiving waters survey of 21 November 2013	
	(high tide: 1144)	20
Table 11	Results of the receiving waters survey of 27 March 2014	
	(high tide: 0633)	21
Table 12	Summary of faecal coliform bacteria data for the two	
	Tasman Sea sites for the period June 2005 to June 2014	22
Table 13	Suitability for recreation grade for Opunake Beach for the	
	period October 2008 to April 2013	28
Table 14	Summary of previous TRC summer shellfish tissue bacterial	
	sampling performed during between November 1997 and	
	April 2005	29
Table 15	Summary of performance for consent 4248-2: discharge of	
	WWTP treated wastes to land and stream	32
Table 16	Summary of performance for coastal permit 0236-6:	
	intermittent discharge of wastewater to the Tasman Sea	32

List of figures

Figure 1	Location of sampling sites and design of Opunake waste	
	treatment and disposal system as operated throughout the	
	majority of the period	5
Figure 2	Aerial location map of the Opunake wastewater treatment	
	system and sampling sites	6
Figure 3	Coastal monitoring sites in relation to Opunake WWTS	19
Figure 4	Bacteriological (enterococci) counts at the Opunake Beach	
	site during summer 2013-2014	25
Figure 5	Bacteriological median counts at Opunake Beach for	
-	summer surveys since 1993-1994	26
Figure 6	Bacteriological (enterococci) counts at the Middleton Bay	
	site during summer 2013-2014	26

1. Introduction

1.1 Compliance monitoring programme reports and the Resource Management Act 1991

1.1.1 Introduction

This report is the Annual Report for the period July 2013-June 2014 by the Taranaki Regional Council describing the monitoring programme associated with resource consents held by South Taranaki District Council for the Opunake wastewater treatment system.

This report covers the results and findings of the monitoring programme implemented by the Council in respect of the consents held by South Taranaki District Council that relate to discharges of wastes to land and surface water within the Heimama and Otahi catchments and into the Tasman Sea via an ocean outfall. This is the twenty-fifth annual report to be prepared by the Taranaki Regional Council to cover these discharges and their effects.

1.1.2 Structure of this report

Section 1 of this report is a background section. It sets out general information about compliance monitoring under the Resource Management Act and the Council's obligations and general approach to monitoring sites through annual programmes, the resource consents held by South Taranaki District Council between the Heimama and Otahi catchments, the nature of the monitoring programme in place for the period under review, and a description of the activities and operations conducted in the Heimama and Otahi catchments.

Section 2 presents the results of monitoring during the period under review, including scientific and technical data.

Section 3 discusses the results, their interpretation, and their significance for the environment.

Section 4 presents recommendations to be implemented in the 2014-2015 monitoring year.

A glossary of common abbreviations and scientific terms, and a bibliography, are presented at the end of the report.

1.1.3 The Resource Management Act (1991) and monitoring

The Resource Management Act primarily addresses environmental `effects' which are defined as positive or adverse, temporary or permanent, past, present or future, or cumulative. Effects may arise in relation to:

- (a) the neighbourhood or the wider community around a discharger, and may include cultural and socio-economic effects;
- (b) physical effects on the locality, including landscape, amenity and visual effects;
- (c) ecosystems, including effects on plants, animals, or habitats, whether aquatic or terrestrial;

cultural, or aesthetic);(e) risks to the neighbourhood or environment.

In drafting and reviewing conditions on discharge permits, and in implementing monitoring programmes, the Taranaki Regional Council is recognising the comprehensive meaning of `effects' inasmuch as is appropriate for each discharge source. Monitoring programmes are not only based on existing permit conditions, but also on the obligations of the Resource Management Act to assess the effects of the exercise of consents. In accordance with section 35 of the Resource Management Act 1991, the Council undertakes compliance monitoring for consents and rules in regional plans; and maintains an overview of performance of resource users against regional plans and consents. Compliance monitoring, covering both activity and impact monitoring, also enables the Council to continuously assess its own performance in resource management as well as that of resource users particularly consent holders. It further enables the Council to continually re-evaluate its approach and that of consent holders to resource management, and, ultimately, through the refinement of methods, and responsible resource utilisation, to move closer to achieving sustainable development of the region's resources.

1.1.4 Evaluation of environmental performance

Besides discussing the various details of the performance and extent of compliance by the consent holder during the period under review, this report also assigns an overall rating. The categories used by the Council, and their interpretation, are as follows:

- a **high** level of environmental performance and compliance indicates that essentially there were no adverse environmental effects to be concerned about, and no, or inconsequential (such as data supplied after a deadline) noncompliance with conditions.
- a **good** level of environmental performance and compliance indicates that adverse environmental effects of activities during the monitoring period were negligible or minor at most, or, the Council did not record any verified unauthorised incidents involving significant environmental impacts and was not obliged to issue any abatement notices or infringement notices, or, there were perhaps some items noted on inspection notices for attention but these items were not urgent nor critical, and follow-up inspections showed they have been dealt with, and inconsequential non compliances with conditions were resolved positively, cooperatively, and quickly.
- improvement required (environmental) or improvement required (administrative compliance) (as appropriate)indicates that the Council may have been obliged to record a verified unauthorised incident involving measurable environmental impacts, and/or, there were measurable environmental effects arising from activities and intervention by Council staff was required, and there were matters that required urgent intervention, took some time to resolve, or remained unresolved at end of the period under review, and/or there were ongoing issues around meeting resource conditions even in the absence of environmental effects. Abatement notices may have been issued.

- poor performance (environmental) or poor performance (administrative compliance) that the Council may have been obliged to record a verified unauthorised incident involving significant environmental impacts, or, there were material failings to comply with resource consent conditions that required significant intervention by the Council even in the absence of environmental effects. Typically there were grounds for prosecution or an infringement notice

1.2 Resource consents

1.2.1 Water discharge permits

Section 15(1)(a) of the Resource Management Act stipulates that no person may discharge any contaminant into water, unless the activity is expressly allowed for by a resource consent or a rule in a regional plan, or by national regulations.

South Taranaki District Council held water discharge permit **4248** to cover the discharge of treated municipal sewage to land. This permit was issued by the Taranaki Regional Council on 24 March 1993 as a resource consent under Section 87(e) of the Resource Management Act with an expiry date of 1 June 2002. A renewal was granted in June 2003 which provided for land and surface water discharges of treated wastewater, recognising that an improved method of land disposal and surface flow collection would be implemented by the consent holder. This consent now expires in June 2018.

Conditions require proper operation of the WWTP system, provision of a trained operator, maintenance of a management plan, and monitoring to be undertaken. Other conditions relate to limitation of effects in receiving waters and provision for review of conditions.

South Taranaki District Council also holds a coastal permit **0236**, renewed in 2004 by the Minister of Conservation, for the discharge of comminuted sewage into the Tasman Sea until 1 June 2018. This latter permit had been renewed (in July 1997 and in March 2001) in order to enable the consent holder to implement stormwater infiltration improvements and overcome other problems with the sewerage reticulation system. South Taranaki District Council holds a further coastal permit **4577**, which allows for placing and maintaining the outfall structure within the coastal marine area of Middleton Bay. This consent expired on 1 June 2006, but was renewed in December 2005 for a period to June 2018.

Copies of the consents are included as Appendix I. Special conditions attached to these consents require monitoring of impacts on receiving waters, record keeping, and establish reporting procedures in the event of ocean outfall usage and with respect to progressive implementation of the stormwater reduction scheme and upgrading of the pumping system to the WWTP.

1.3 Treatment plant system

1.3.1 Background

Prior to May 1994 untreated wastewater was discharged into the Tasman Sea via an ocean outfall at the base of the Opunake breakwater situated on the point between Middleton Bay and Opunake Beach. During the period from 1985 to 1990, a new wastewater treatment system was developed by a Wastewater Disposal Working Party (comprised of representatives of environmental groups, iwi liaison, Department of Conservation and various local authorities) in conjunction with the South Taranaki District Council's consultants, with the new system constructed and operative by May 1994.

This Opunake Wastewater Treatment Scheme comprises two distinct components. The first is the interception of the town sewage by diverting the terminal sewer into a new pumping station.

This pumping station is located on Lookout Headland adjacent to the terminal sewer leading to the outfall and diverts the sewage to a land-based treatment system located on a headland bounded by State Highway 45 and the Heimama and Otahi Streams.

The second component is a land-based treatment system (Figures 1 and 2) and is comprised of an initial 1.25 hectare primary oxidation pond. Provision for aeration of this pond was made but aeration has not been required to date. After treatment in this pond the effluent initially passed equally to two combined secondary oxidation pond/wetland systems. These have operated in series since December 2004 when the configuration was altered. Final design disposal of the effluent is via a series of soakage trenches, which are backfilled with gravel and permit effluent flow along the trenches and through the side walls into a silty sand layer. This series of trenches has been designed to allow regular spelling of individual trenches. The trenches are located a minimum of 30 metres from the coastal cliff face. Consent TRK934248 was granted for this system with an expiry date of June 2002, and a subsequent renewal of the consent was granted with an expiry date of June 2018.

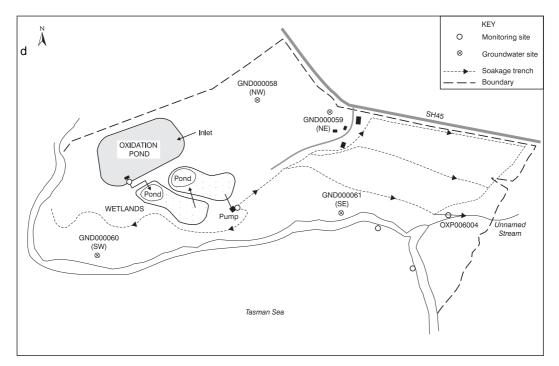


Figure 1 Location of sampling sites and design of Opunake waste treatment and disposal system as operated throughout the majority of the period

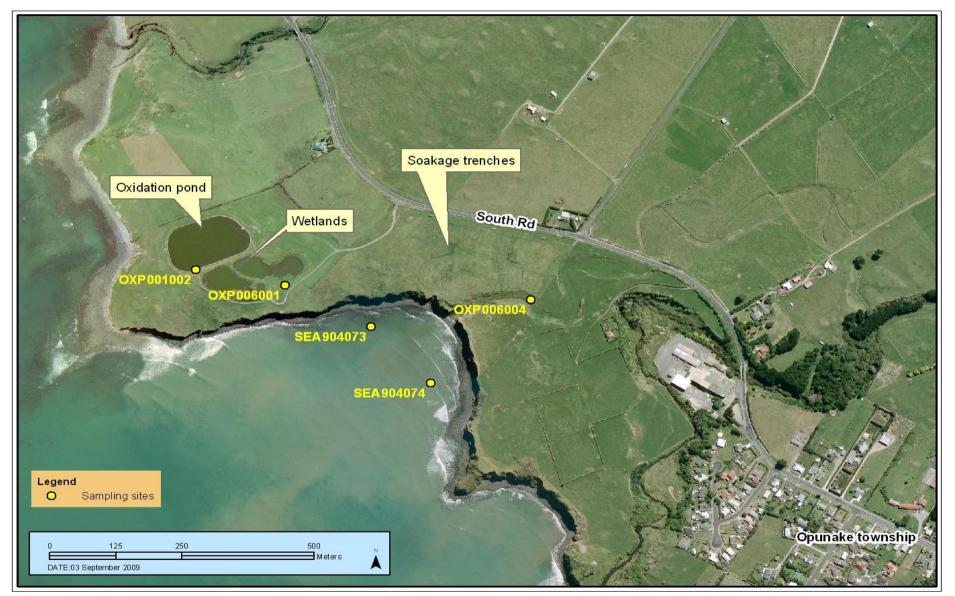


Figure 2 Aerial location map of the Opunake wastewater treatment system and sampling sites

The land-based treatment system was constructed during the 1993-94 period and has been operational during the nineteen subsequent monitoring years. The groundwater monitoring bores were constructed in September 1994 and located as shown in Figure 1.

The Taranaki Regional Council commissioned a video record of the establishment, operation and monitoring of all aspects of the Wastewater Treatment Plant and this video was completed in mid-1999. Copies are held by the Council and the consent holder.

In association with this land based sewage treatment scheme a consent (coastal permit) was granted by the Minister of Conservation in April 1993 to continue the discharge of untreated wastewater via the ocean outfall at Lookout Head. A consent was granted until December 1996 to enable the discharge of wastewater during the period prior to commissioning of the land based treatment scheme and, after commissioning of the plant, to allow for the use of the ocean outfall when storm and groundwater inflows exceed the capacity of the new pump station.

This consent was granted to allow the South Taranaki District Council time to implement improvements in the stormwater system in order to reduce storm and groundwater infiltration into the wastewater treatment system to a level within the design capacity of the new pumping station. Council initially indicated that this could be achieved within two or three years. However, delays resulted in a renewal application, which was granted with an expiry date of 30 June 1999. A further renewal application was processed by the Regional Council and granted by the Minister of Conservation with an expiry date of 1 June 2003 to enable further investigations into the significant reduction in ocean outfall usage.

South Taranaki District Council noted that while the various reticulation works reduced the number of overflows (via the ocean outfall), and further work reduced these events, these works were not sufficient to achieve the overflow reduction to the frequency required by Special Condition 5(1) of the previous coastal permit. Consultants were engaged to address the necessary options to achieve this requirement. It was determined that improvements to the pumping and pipeline system would be implemented to increase the pumped flow to the wastewater treatment pond/wetland system. Installation of storage at the pump station has been provided in the event of power outages, faults or breakdowns in the pumping system. Duplication of the pipeline to the wastewater treatment system was also necessary. The consent holder applied for a subsidy from the Ministry of Health sanitary works subsidy scheme for the upgrade to the pumping system and improvements to the trench land disposal component of the wastewater treatment system. The renewed coastal permit (Appendix I) required this upgrading to be completed by June 2006 but for a number of valid reasons an extension was approved until 30 October 2006. This work was completed as scheduled.

Further historical information relating to the WWTP and ocean outfall is contained in the annual report of 2003-2004 (TRC, 2004).

1.3.2 Past operational problems

A number of problems were experienced with the operation of the treatment system after its establishment. Certain problems were sporadic eg, sewage pumping station malfunctions, while others were ongoing eg, overland effluent flow to the coast. These problems were immediately identified and discussed with the consent holder and corrective measures were investigated where possible, but most of the operational problems required longer term design remediation in conjunction with the consent holders' consultants. These problems are documented in the 2003-2004 Annual Report (TRC, 2004) and have been addressed by WWTP refurbishment and upgrading of the pump station and reticulation required by the renewed coastal consent.

1.3.3 WWTP refurbishment, 2004 to 2010

The consent holder reported further refurbishment of the WWTP, late in 2004, in compliance with the requirements of consent 4248 and to allow for the additional hydraulic loadings to be pumped to the system following the upgrades required by the renewed coastal permit (0236). This included:

- improvements to the disposal pipes in the trench system to prevent ponding in the vicinity of the actuator valves;
- installation of a control valve at the end of the trench disposal lines to regulate throughflow, together with connecting pipes from the disposal lines for use to carry excess effluent for consented discharge into the stream;
- manhole installation in the trench disposal lines for maintenance purposes;
- increased capacity pumps from the wetlands to the trench disposal system;
- changed configuration of the wetlands to allow them to operate in series rather than parallel; and
- raising and reinstatement of the bunds around the wetlands to provide for increased flows after completion of the rising main upgrade from the Hector Place (main) pump station (required by the renewed coastal permit).

More recently, manual valves have replaced the problematic actuated disposal line valves and isolation valves have been installed on the disposal lines for use should it be necessary to remove the disposal line valves for maintenance. An accessible sampling site has been constructed at the end of the disposal trenches.

STDC reported that a sludge survey of the oxidation pond (in January 2006) indicated that at the current rate of accumulation, sludge removal would not be required for another 11 years.

An updated Management Plan (July 2007) was supplied by the consent holder for the Wastewater Treatment Plant (see Appendix II; TRC 2007). This was updated further in May 2008 together with the Management Plan for the Hector Place pumping station. These continue to be reviewed and updated annually.

The Hector Place pump station upgrade (required by consent 0236 conditions) was completed in early November 2006 and the pump station has operated adequately since commissioning of the upgrade in December 2006. One brief overflow (to the holding tank) occurred in early January 2007 due to a power supply outage, but no discharge to coastal water occurred on this occasion. No overflows have been recorded between this date and June 2009.

Two overflow events occurred in the 2009-2010 period; the first due to operational errors and the second due to very heavy rainfall. These events were of two to three days duration (see TRC, 2010). No overflows have occurred since these events.

1.4 Monitoring programme

1.4.1 Introduction

Section 35 of the Resource Management Act sets out an obligation for the Taranaki Regional Council to gather information, monitor, and conduct research on the exercise of resource consents, and the effects arising, within the Taranaki region.

The Taranaki Regional Council may therefore make and record measurements of physical and chemical parameters, take samples for analysis, carry out surveys and inspections, conduct investigations, and seek information from consent holders.

An appropriate monitoring programme was established for the new wastewater treatment system in mid-1993 and covered a three-year period encompassing the construction, initial establishment, and operational phases of the system. Modified annual programmes have continued since mid-1996 and have also incorporated monitoring of the usage and possible impacts of the coastal outfall discharge.

The water quality monitoring programme for the Opunake wastewater disposal sites consisted of three primary components.

1.4.2 Programme liaison and management

There is generally a significant investment of time and resources by the Taranaki Regional Council in ongoing liaison with resource consent holders over consent conditions and their interpretation and application, in discussion over monitoring requirements, preparation for any reviews, renewals, or new consents, advice on the Council's environmental management strategies and the content of regional plans, and consultation on associated matters.

1.4.3 Site inspections

The Opunake wastewater treatment plant site was visited four times during the monitoring period. The main points of interest were plant operation and performance, disposal trenches operation, and the discharges of treated wastewater. The Hector Place pump station was also included in these inspections. Inspections provided for the operation, internal monitoring, and supervision of the plant to be reviewed by the Council.

1.4.4 Wastewater and receiving water quality sampling

The Taranaki Regional Council undertook sampling of wastewater quality and receiving coastal water quality for plant performance and ocean outfall impact assessment purposes. Frequency of sampling and analytical parameters measured varied according to the purpose of monitoring.

Contact recreational bacteriological water quality at the principal Opunake Beach and at Middleton Bay was monitored by the Taranaki Regional Council on twenty and thirteen occasions respectively between early November 2013 and early April 2014.

2. Results

2.1 Inspections of treatment system operation

Four regular scheduled inspections were performed during the monitoring period. No operational problems were experienced during the period. During regular inspections, physical features of the components of the system were recorded, and dissolved oxygen concentrations were measured in the surface wastes adjacent to the oxidation pond outlet and at the combined wetlands' pump well (prior to pumping to the soakage trenches). Results of the dissolved oxygen measurements are summarised in Table 1. Chlorophyll-a samples were also collected from the oxidation pond on each scheduled inspection visit for microfloral comparative assessments of system performance.

oxidation pond and combined wetlands									
		Oxidation	n Pond Ou	tlet	Combined Wetlands' Effluent				
Date	Time	Tomp	Dissolved Oxygen		Time	Tomp	Dissolve	ed Oxygen	
	Time (NZST)	Temp (ºC)	Conc ⁿ (g/m³)	Saturation (%)	Time (NZST)	Temp (ºC)	Conc ⁿ (g/m³)	Saturation (%)	
21 August 2013	0920	12.6	0.6	6	0930	11.4	6.5	59	
21 November 2013	0830	20.7	17.5	194	0840	21.7	15.3	174	
27 March 2014	0820	16.1	1.2	12	0835	15.8	2.5	25	
24 June 2014	0915	11.9	6.7	62	0935	11.7	10.5	96	

 Table 1
 Dissolved oxygen measurements from the Opunake wastewater treatment system's oxidation pond and combined wetlands

Aerobic conditions were recorded on all sampling occasions in the oxidation pond and in the combined wetlands' effluent prior to soakage trench disposal, with a wide range of saturation from 6% to 194% in the oxidation pond, with the one instance of supersaturation found. Biological treatment systems' dissolved oxygen levels vary on both a daily and seasonal basis. A slightly narrower range of saturation levels (25% to 174% saturation) was recorded in the combined wetlands' effluent, although such measurements are not as critical for wetland (polishing) performance.

In mid March 2001 a continuous monitoring dissolved oxygen probe was installed at the pond outlet by the consent holder in order to monitor the dissolved oxygen levels for operational requirements. However, this was removed a few years later due to maintenance problems following many lightning strikes (STDC, pers.comm). Temporary dissolved oxygen monitoring was re-instated in the pond in August 2013 following un-substantiated complaints (to STDC) from a neighbour of disposal trench odours. No complaints were received, nor noticed, by TRC on inspection visits. The consent holder has not considered it necessary to mechanically aerate the pond prior to, or during the current monitoring period, and the aerator has been removed from the oxidation pond. Consideration would need to be given to mechanical aeration only if problems associated with low dissolved oxygen levels arise. The consent holder installed a step-screen on the influent line (see TRC, 2012) prior to the oxidation pond toward the end of the 2011-2012 monitoring period and that was operative on all inspection occasions.

Oxidation pond appearance varied, from relatively clear, pale green (in late winter) to turbid, brown-green (spring and mid-winter), to turbid, dark green (autumn) during the monitoring period. Minimal odours from the pond were recorded and the MOW 'rock' test indicated that any sludge layer was well beneath the pond's surface. The pond surface varied from flat to moderate ripples to choppy, as calm to moderate wind conditions coincided with inspection visits. To date, it has been noticeable at times that the nearby cliffs appeared to deflect certain winds over the pond's surface. Wavebands, surrounds and the effluent outlet were maintained in tidy condition throughout the period with the surrounds grazed by sheep. High numbers of birdlife [mainly mallard and paradise ducks (up to nearly two hundred on occasions), Canadian geese (up to 200 in autumn), and a few black swans] were present on the pond on inspection occasions. No cattle were observed in the vicinity of the pond during the year. The consent holder had previously advised that while cattle grazing would not be permitted in the vicinity of the treatment system, the site was leased for sheep farming for pasture control purposes. All external boundaries were upgraded eight years earlier (STDC, pers comm).

The general wetland wastewater appearance ranged from relatively clear, pale green (in late winter) to turbid, green-brown to turbid, dark green (autumn) during the monitoring period. No odours were recorded in the vicinity of the wetlands. Low birdlife numbers were noted amongst the wetlands during the recent monitoring period. These were only a few scaup, Canadian geese, mallard ducks, and pied stilt on occasions..

The breeding colony of black-backed gulls noted in the areas to the south-west between the treatment system and the cliffs in the past was not recorded in early summer for the tenth year in succession, and none were recorded on the oxidation pond on any occasion. Fencing of this area had been necessary in the past to prevent stock access to the breeding colony. Sheep were noted grazing near the disposal trenches on one occasion (autumn) during the period. No instances of dead sheep were recorded in this area, contrary to occasional records in past years (TRC, 2012).

A sheep-proof fence had been erected during the 2007-2008 period at the southern wetland boundary near the stream gully and this stream margin was planted with riparian vegetation during the 2008-2009 period. The area was only occasionally wet at the surfaces near the trenches after prior wet weather but was generally tidy and dry. No surface water run-off from the area to the coastal cliffs was noted on any occasion. A new platform had been erected by the consent holder during 2007-2008 at the outfall to the stream for sampling access. Estimated effluent discharge rates from the trench system to the stream ranged from 2 L/s (autumn) to 6 L/s (late winter).

2.2 Operational problems

As referenced earlier in Section 1.3, and in past Annual Reports, operational problems were experienced during the establishment phase of the treatment system. Problems which have occurred are described as follows:

2.2.1 Sewage pumping station overflows

Records are required to be supplied by the consent holder documenting discharges which occurred during the monitoring period and telemetered by the South Taranaki District Council for duration, frequency and remedial purposes. Same day advice and summary records are supplied by the STDC in compliance with consent conditions.

Implementation of the stormwater infiltration reduction programme and improvements to the pumping system have reduced the frequency and duration of the usage of the ocean outfall since the installation of the separation chamber prior to the pump station, in September 1997. Generally since then there have been fewer occurrences of recorded discharges, which usually have been of shorter duration compared with previous monitoring years, with the exception of discharges following the intensive storms of July and October 1998, mid winter 1999 and during wet early winter 2000, October 2000, April 2001, late spring 2001, June 2002, mid-late summer 2004, October 2005, June 2006 and in July and October-November 2006. However discharges continued to occur following periods of wet weather and further elimination of illegal stormwater connections has been continued by the consent holder. The consent holder then implemented improvements to the alarm system and pump operational procedures were updated with contractors (STDC, pers comm). The renewed ocean outfall permit (0236) required that upgrades were performed to significantly reduce ocean outfall discharge events (see Special Conditions 3 and 5). This upgrade was completed in late 2006 and subsequently there were no overflows via the ocean outfall between then and June 2009, although one power supply outage resulted in usage of the storage system in 2006-2007. STDC reported sections of sewer pipeline were relined in the township during June 2010 and over the 2011-12 period. There were 266m of pipeline relined in the 2012-2013 period and a further 249m of pipeline re-lined in the 2013-14 period (STDC, pers. comm.). Pump stations at the Middleton Bay toilets and Opunake beach surf club now have overflow alarm systems installed (STDC, pers. comm., 2104).

Two overflow events were reported by the consent holder over the 2009-2010 monitoring period. The first of these was the result of several operational errors. Signage was placed at sites in accordance with the contingency plan. The consent holder subsequently undertook an internal audit of procedural matters and has put in place remedial measures to prevent a similar recurrence. In particular, monitoring and alarm system operation and response matters have been re-addressed (STDC, pers comm). The second overflow event occurred as a result of heavy rain. Signage was erected as necessary but no bacteriological sampling was required over that period. No overflow events occurred during the 2010-2011, 2011-2012, 2012-2013, or current 2013-2014 periods.

Signage is required to be displayed following any ocean outfall discharges at Middleton Bay. A programme of low tide and the normal contact recreational beach bacteriological monitoring was performed as required by the Taranaki Regional Council between early November 2013 and early April 2014. As no ocean outfall discharges occurred during this period, no additional bacteriological monitoring to that normally performed for contact recreational monitoring purposes was required.

2.2.2 Surface overland flow of wetland treated effluent

Bunding of the effluent seepage area to the south of the wetlands, undertaken by the consent holder during earlier monitoring periods, was effective in containing the seepage with no overflows from this area noted at the time of inspections.

No overland flow was recorded from the western area on any inspection occasion as a result of earlier additional maintenance of the reticulation system, which prevented further direct discharges from the end of the piped disposal trench system. The western cut-off trench continued to intercept possible groundwater flow to a neighbouring property.

During the 2000-2001 period the consent holder had taken measures to reduce overland flow including bunding of an area adjacent to the small stream, capping the ends of some irrigation lines and removal of hedges to provide more wind flow drying of the area. The consent holder considered that further improvements would occur with minimisation measures to be taken to control and reduce stormwater infiltration into the sewerage reticulation. Incorporation of soakage holes within the trench disposal system was discounted in a consultant's report commissioned to assist with the operation of the existing trench disposal system. Further investigations were undertaken into improvement of the disposal methods as a component of the consent renewal process. The results of these investigations were incorporated into the plan for upgrading the soakage trenches reticulation as required by conditions attached to the consent renewed in June 2003 and were implemented in late 2004 as described in section 1.2.3.

At the time of the August 2006 inspection some surface water flow from the vicinity of the eastern trench area was found to be discharging toward the cliffs. The consent holder reported that a number of factors involving valves on the disposal line had contributed to overflows in the past. Manhole grouting, as well as manual and isolation valve installation had been performed on the trench disposal system to attempt to overcome this problem. No further overflows occurred through the remainder of the 2006-2007 monitoring period, but wet boggy areas were noted on two of the other three inspection occasions in the vicinity of the eastern trench nearest SH45. Similarly, wet boggy areas were noted on two inspection occasions in the 2007-2008 period and on one occasion in September 2008. Problems with the trench line closest to SH45 were reported by the consent holder in October 2007. After clearance of an internal blockage in the line and ensuring that localised surface ponding was contained, the normal operation of the trench disposal system was re-instated.

Excessive inflow to the treatment system, caused by very wet weather in early August 2008, resulted in overflows from the wetlands to surrounding land and partly over the nearby cliff. The pumps were fully operative and all the trench disposal reticulation was open. The situation returned to normal operation within a few days of dry weather. No other overflows occurred from the trench disposal area during the remainder of the period, nor were there any significant overflows recorded during the 2009-2011 period. There were wet areas recorded in the vicinity of the trenches with some surface water overflow over the cliffs on one occasion in the 2011-2012 period. Some wet areas were noted (late winter and spring) in the 2013-2014 period but these were minor in area and no surface flows over the cliff were apparent on any inspection occasion.

2.3.1 Plant performance

Samples of oxidation pond effluent and combined wetlands' effluent were analysed for comparative assessments of plant performance on three occasions during the monitoring year. These results are summarised in Table 2.

Wastes	Oxidation pond effluent					Wetlands	effluent	Reduction in wastes		
Date		21.8.13	21.11.13	27.3.14	Range	21.8.13 21.11.13 27.3.14 Range		Range	concentration (%)	
Parameter	Unit									
Time	NZST	0920	0830	0820		0930	0840	0835		-
Temperature	С	12.6	20.7	16.1	12.7-20.7	11.4	21.7	15.8	11.4-21.7	-
Dissolved oxygen	g/m³	0.6	17.5	1.2	.6-17.5	6.5	15.3	2.5	2.5-15.3	-
BOD ₅	g/m³	13	25	110	13-110	9	32	92	9-92	0-31
BOD ₅ (filtered)	g/m³	-	-	13	-	-	-	26	-	-
рН		7.2	9.3	7.1	7.1-9.3	7.5	9.8	7.3	7.3-9.8	-
Conductivity @ 20 C	mS/m	46.2	33.9	41.5	33.9-46.2	47.0	31.2	44.0	31.2-47.0	-
Suspended solids	g/m³	7	50	130	7-130	7	92	86	7-92	0-34
Faecal coliforms	nos/100ml	74000	22000	48000	22000-74000	760	120	6800	120-6800	86-99
Enterococci	nos/100ml	13000	5900	-	5900-13000	380	78	-	78-380	-

Table 2Results of comparative sampling surveys of the Opunake wastewater treatment
system during the 2013-2014 period

These results indicated typical ranges in effluent parameters for a single oxidation treatment pond receiving essentially domestic wastes. A decrease in faecal coliform bacterial numbers was apparent in late spring increasing into autumn, with high suspended solids and an elevation in BOD₅ concentration in autumn coincident with higher algal density in the pond. The wide range recorded for suspended solids concentrations was coincident with fluctuations in microfloral populations in the pond. Moderate ranges in faecal coliform bacteria numbers (Table 2) for this single pond system were found in the period. Wetlands treatment provided an improved effluent in comparison with the corresponding pond effluent, particularly in terms of bacterial quality (usually by one to two orders of magnitude) and, to a lesser degree, BOD₅ and suspended solids concentrations, although no BOD₅ reduction through the wetland was apparent on one occasion (in late spring). Moderate ranges for most parameters reflected seasonal variations. However, sampling was influenced by preceding wet weather periods and associated stormwater infiltration into the system on one occasion (late winter) during the 2013-2014 period when very low BOD₅ and suspended solids concentrations were recorded in both the pond and wetland effluents coincident with a very poor pond microfloral component as indicated by a very low chlorophyll-a concentration.

Samples of oxidation pond effluent and the wetlands' effluent were further analysed for selected nutrient species on one occasion (autumn) to provide an assessment of

plant performance in terms of nutrient removal. These results are summarised in Table 3.

Date		27 March 2014			
Dale		27 1010	.11 20 14		
Effluent		Oxidation pond	Wetland		
Parameter	Unit				
Ammonia N	g/m³N	0.068	2.49		
Nitrate + nitrite N	g/m³N	6.64	2.60		
Dissolved reactive phosphorus	g/m³P	3.20	2.97		
Total phosphorus	g/m³P	5.12	4.33		
рН		7.1	7.3		

Table 3Results of effluent nutrient analyses from the Opunake
wastewater treatment system during the 2013-2014 period

This nutrient survey indicated that the wetlands were having limited impacts upon nutrient species on this one occasion in autumn. This was coincident with about 16% reduction in BOD₅ and about 34% reduction in suspended solids concentrations (Table 2) measured through these two components of the system by this autumn survey. The small uptake of both phosphorus species in the wetland (about 15%) continued the trend of most previous monitoring periods, which seems to be typical of the well-established wetland system, whereas increased ammonia nitrogen in the wetland appeared to be due in part to de-nitrification of the relatively high nitrate levels found in the oxidation pond.

A summary of effluents' qualities from previous monitoring surveys is presented in Table 4.

10001			334 to June 20	0.0				
			Oxidation pond	l		Wetland		Reduction in median wastes
Site		No of	Range	Median	No of	Range	Median	concentrations
		samples			samples			(%)
Parameter	Unit							
Dissolved oxygen	g/m³	78	<0.1-19.3	5.3	71	0.8-13.1	5.8	-
BOD ₅	g/m³	71	6-140	29	72	4-80	19	34
BOD ₅ (filtered)	g/m³	37	1.6-17	7.0	37	1.2-24	5.2	26
рН		71	6.7-9.6	7.4	71	6.6-8.9	7.3	-
Conductivity @ 20 C	mS/m	71	31.8-74.3	40.4	72	30.0-52.5	39.0	-
Suspended solids	g/m³	70	3-290	55	71	5-100	32	42
Faecal coliform bacteria	nos/100ml	71	1700-360000	56000	72	7-60000	1550	97
Enterococci bacteria	nos/100ml	71	430-68000	11000	71	8-45000	510	95
Ammonia N	g/m³N	34	0.07-21.7	11.4	35	0.05-18.8	6.42	44
Nitrate + nitrite N	g/m³N	30	<0.01-14.1	0.19	31	<0.01-7.5	0.20	0
Dissolved reactive phosphorus	g/m³P	33	1.25-7.79	4.12	33	1.23-7.75	4.04	2
Total phosphorus	g/m³P	31	2.21-9.7	5.50	32	2.47-8.30	4.76	13
	1			1	1			

Table 4Ranges for results of Opunake wastewater treatment system effluent analyses
recorded for the period 1994 to June 2013

Note + Period covers the initial establishment of the treatment system and change in wetlands configuration (2004)

To date this system has shown very marked wetland polishing in terms of bacterial populations (95 to 97% reduction in median numbers), significant improvements in BOD₅, suspended solids, and ammonia-N concentrations, and some improvement in total phosphorus concentration.

Comparisons of the oxidation pond and wetlands effluents' quality (Tables 2 and 3) with previous monitoring data (Table 4) indicate that results for the 2013-2014 period fell within ranges previously recorded on all occasions for all parameters, although most parameters' results were similar to or slightly below past median levels through the period. The exception was the wetlands autumn BOD₅ level which was slightly higher than the historical maximum. Autumn oxidation pond ammonia level was slightly below the historical minimum concentration with the phosphorus species both below historical median levels.

The oxidation pond bacterial quality was within the range of past results and typical of a primary treatment pond, with wetland effluent bacterial quality markedly better than the oxidation pond effluent. There was improvement in wetland BOD₅ concentrations on two of the three occasions illustrating the value of the wetlands as a tertiary treatment system. Ranges of improvements in wastes loadings in terms of BOD₅ and suspended solids were slightly lower than historical median improvements (Table 4) but bacteriological polishing continued to be very significant.

Bacterial counts in the combined wetlands effluent might be expected to be influenced from time-to-time by high bird numbers present in the wetlands. However, bird numbers generally were low at the time of each inspection during the 2013-2014 period, coincidental with low faecal coliform bacterial numbers on two of the three sampling occasions and moderate numbers in autumn 2014.

2.3.2 Treated wastes disposal

No sampling of the overland wetlands effluent flow (Site: OXP006003) from the eastern soakage trenches was required as no significant run-off occurred during the period. However, the upgraded trench system which had been reticulated to discharge in a controlled manner to the unnamed stream (see section 2.2.2), was sampled for the purposes of coastal receiving bacteriological water quality assessments. These samples of the final wetlands/trench system treated effluent were collected from the discharge point (Site: OXP006004), immediately prior to the stream, on three occasions. A specific structure has been provided for sampling purposes by the consent holder. Results are presented in Table 5 and are compared with overland flow and controlled flow data from previous monitoring periods (presented in Table 6).

Table 5Results of effluent analyses of wetland/trench final effluent from the Opunake
wastewater treatment system during the 2013-2014 period

Site		Controlled final effluent					
Date		21 Aug 2013	21 Nov 2013	27 Mar 2014	2013-2014 range		
Parameter	Unit						
Time	NZST	1015	0900	0900	-		
Conductivity @ 20°C	mS/m	45.9	32.0	45.6	32.0-45.9		
Faecal coliform bacteria	nos/100 ml	380	36	3800	36-3800		

The controlled final effluent wastewater quality continued to be indicative of a welltreated waste flowing out of the soakage trenches to the stream, and similar to the quality of the wetlands polished effluent in terms of conductivity levels (Tables 2 and 4). Faecal coliform bacterial quality was better than the corresponding wetlands effluent on all three occasions (by 44 to 67% reduction in numbers) during the 2013-2014 period.

Site	Overland flow			Controlled final effluent			
Date	1994-2005			2004 - 2013			
Parameter	Unit	No	Range	Median	No	Range	Median
рН		19	6.9-7.6	7.3	5	7.3-7.6	7.4
Conductivity @ 20°C	mS/m	20	34.2-57.7	39.8	26	31.4-49.4	39.4
BOD ₅	g/m ³	19	2.7-24	14	2	15-26	20
Suspended solids	g/m³	20	4-140	30	3	28-44	35
Faecal coliform bacteria	nos/100 ml	22	28-9500	1030	26	14-6100	400
Enterococci bacteria	nos/100 ml	20	82-7300	440	15	2-5800	180

Table 6Ranges of results of soakage trench overland flow and controlled wetland
trench final effluent discharges recorded for the period 1994 to 2013

During the monitoring period, the controlled wetland/trenches final effluent (Table 5) was within the ranges of overland flow wastes parameters measured to date (Table 6). The effluent was also good in terms of bacteriological quality although on one occasion the faecal coliform count was well above the median of previous results, but still better than the corresponding wetland effluent quality (Table 3). Flow rates estimated at the outfall to the stream ranged from 2 to 6 L/sec prior to the rock riprap outfall through which the final effluent discharged into the stream. This effluent varied in appearance from relatively clear to turbid, dark green.

2.3.3 Microflora of the treatment system

Pond microflora are very important for the stability of the symbiotic relation with aerobic bacteria within the facultative pond. These phytoplankton may be used as a bio-indicator of pond conditions e.g. cyanobacteria are often present in under-loaded conditions and chlorophyceae are present in overloaded conditions. To maintain facultative conditions in a pond system there must be an algal community present in the surface layer.

The principal function of algae is the production of oxygen which maintains aerobic conditions while the main nutrients are reduced by biomass consumption. Elevated pH (due to algal photosynthetic activity) and solar radiation combine to reduce faecal bacteria numbers significantly.

Samples of the pond effluent had been collected at the time of most inspections of the Opunake oxidation pond-wetland system for semi-quantitative microfloral assessment prior to curtailment of this component of the programme in the 2012-2013 period. The microflora present in the oxidation pond have been summarised and discussed in recent annual reports and historical data have been provided in a previous annual report (TRC, 2009).

Samples of the pond effluent were collected on all four inspection occasions for chlorophyll-a analyses. Chlorophyll-a concentration can be used as a useful indicator of the algal population present in the system. (Note: Pearson (1996) suggested that a minimum in-pond chlorophyll-a concentration of 300mg/m³ was necessary to maintain stable facultative conditions). However, seasonal changes in algal populations and also dilution by stormwater infiltration might be expected to occur in any wastewater treatment system which together with fluctuations in waste loading would result in chlorophyll-a variability.

The results of pond effluent analyses are provided in Table 7 together with field observations of pond appearance.

Date	Time NZST	Appearance	Chlorophyll-a (mg/m ³)
21 August 2013	0920	rel. clear, pale brown	4
21 November 2013	0830	turbid, dark green-brown	686
27 March 2014	0820	turbid, dark green	1230
24 June 2014	0915	turbid, green	327

Table 7Chlorophyll-a measurements from the surface of the Opunake
oxidation pond at the perimeter adjacent to the outlet

Relatively high chlorophyll-a concentrations (particularly in late spring and autumn) were indicative of good pond microfloral populations (coincident with dissolved oxygen saturation levels of 194% and 12% respectively). A very low concentration coincident with the lowest saturation (6%) followed very wet late winter weather conditions.

2.4 Results of receiving environment monitoring

2.4.1 Introduction

Prior to the 2004-2005 period, monitoring of the impacts of the WWTP wastes disposal system on receiving waters had been confined to contact recreational bacteriological quality of the Tasman Sea at Middleton Bay and Opunake Beach. Before 2001, shallow groundwater quality had been monitored in the immediate vicinity of the WWTP but insufficient recharge, absence of shallow groundwater in some of the bores and no significant impacts illustrated by the remaining monitoring led to a decision in the 2000-2001 period to abandon this component of the receiving environment monitoring.

With the upgrade of the trench disposal system to incorporate a reticulated discharge to the small coastal stream (Figures 1 and 2), consent conditions required monitoring of the receiving waters of the Tasman Sea, beyond the designated mixing zone with the coastal stream (Figure 5; see consent special condition 10). This additional monitoring commenced in June 2005 following completion of the upgrade and has continued to date with monitoring performed on three occasions during the current period.

Coastal bacteriological water quality monitoring at Middleton Bay and Opunake Beach was continued during the summer recreational period with no additional monitoring necessary as there was no usage of the ocean outfall over this period. Shellfish tissue bacteriological monitoring at two sites in the vicinity of the ocean outfall discharge to Middleton Bay (Figure 5) was curtailed during the 2004-2005 monitoring period due to damage to cages, loss of shellfish and difficulty with retrieval of samples, which severely limited the value of this form of monitoring. This action was also consistent with the anticipated very infrequent use of the ocean outfall following the consented requirements for reticulation upgrade which were completed in late 2006.

2.4.2 Tasman Sea mixing zone compliance water quality monitoring

2.4.2.1 2013-2014 programme

Three surveys of the receiving waters of the Tasman Sea were performed to assess compliance with the mixing zone condition of consent 4248 relating to the Tasman Sea in the vicinity of the mouth of the receiving waters of the unnamed tributary stream. The sampling sites are listed in Table 8 and located as illustrated in Figure 3. Sites were established slightly beyond the 50 metre mixing zone in consideration of the wide and meandering nature of the stream mouth.

Table 8 Sampling site locations in relation to the Opunake WWTP soakage trench system discharge								
Site		Location	GPS reference	Site code				
WWTP soaka	ige trench discharge	at outfall to stream	1672357E 5633418N	OXP006004				
Tasman Sea		150m NW of stream mouth	1672055E 5633361N	SEA904073				
Tasman Sea		100m SE of stream mouth	1672167E 5633241N	SEA904074				



Figure 3 Coastal monitoring sites in relation to Opunake WWTS

The sampling surveys were performed within one, two, and four hours of high tide conditions on each occasion. Results are presented and discussed as follows for each of these receiving water surveys.

21 August 2013

A relatively clear, pale green treated effluent (estimated at 6 litres/sec), was discharging to the stream at the time of this survey one hour after high tide when sea conditions were very rough, and relatively clear, turquoise in appearance. Two significant stream freshes had occurred over the nine days prior to this survey. The results of the survey are presented in Table 9.

Site		OXP006004	SEA904073	SEA904074	
		Discharge	Coastal		
Parameter	Unit				
Time	NZST	1015	1040	1055	
Temperature	°C	11.7	12.8	12.8	
Conductivity @ 20°C	mS/m	45.9	4720	4700	
Faecal coliform bacteria nos/100ml		380	1	9	
Appearance		rel. clear, pale green (est 6 L/s)	rel. clear turquise (very rough)	rel. clear, turquoise (very rough)	

 Table 9
 Results of the receiving waters survey of 21 August 2013 (high tide: 0937)

A good bacteriological quality of treated wastewater was being discharged to the small stream at the time of the survey. No visual impact and no effects on the bacteriological quality of the seawater were indicated at the sites either side of the stream mouth where faecal coliform bacteria numbers were within the median shellfish-gathering guideline (14 per 100ml) and also the 10% exceedance value (43 per 100mls) at both sites. These counts reflected no influence of preceding wet weather catchment runoff events at either site and the low bacterial number in the wastewater discharge was more than adequately diluted by the coastal waters.

21 November 2013

A turbid, dark green coloured effluent was being discharged to the stream at an estimated rate of about 2 litres/sec at the time of this survey about two hours before high tide when sea conditions were relatively calm and clean, uncoloured in appearance. Two significant stream freshes had been recorded over the three weeks prior to the survey but none over the previous ten days. The results are presented in Table 10.

Site		OXP006004	SEA904073	SEA904074	
		Discharge	Соа	stal	
Parameter	Unit				
Time	NZST	0900	0935	0920	
Temperature	°C	21.0	19.6	20.0	
Conductivity @ 20°C	mS/m	32.0	4610	4740	
Faecal coliform bacteria	al coliform bacteria nos/100ml		<2	2	
Appearance		turbid, dark green (est 2 L/sec)	clear, uncoloured	clear, uncoloured	

 Table 10
 Results of the receiving waters survey of 21 November 2013 (high tide: 1144)

A very well treated wastewater in terms of bacteriological quality but with a significant phytoplankton component (turbid, dark green) was being discharged to the small stream at an estimated rate of 2 litres/sec at the time of the survey during relatively dry weather. No visual impact or significant effects on the bacteriological quality of the seawater were indicated at the sites either side of the stream mouth where faecal coliform bacteria numbers were well within the recreational shellfish-gathering guidelines in terms of the median seasonal faecal coliform value (14 per 100mls) and within the 10% guideline value (43 per 100 mls) at both sites.

27 March 2014

A turbid, dark green effluent was being discharged to the stream at an estimated rate of 2 litres/sec at the time of this survey about mid tide and slightly choppy sea conditions. The stream was in very low flow at the time of the survey and there had been one fresh nine days before the survey and no other freshes since late January 2014. The results are presented in Table 11.

Site		OXP006004	OXP006004 SEA904073	
		Discharge	Coa	stal
Parameter	Unit			
Time	NZST	0900	0930	0945
Temperature	°C	15.4	18.2	18.3
Conductivity @ 20°C	mS/m	45.6	4730	4740
Faecal coliform bacteria	nos/100ml	3800	<1	<1
Appearance		turbid, dark green	rel.clear, green-grey	rel. clear, green-grey
		(est 2 l/sec)		

 Table 11
 Results of the receiving waters survey of 27 March 2014 (high tide: 0633)

A well treated wastewater in terms of bacteriological quality but with a significant phytoplankton component was being discharged to the small stream at an estimated rate of 2 litres/sec at the time of the survey. No visual impact or effects on the bacteriological quality of the seawater were indicated at the sites either side of the stream mouth. Faecal coliform bacteria numbers were well within the recreational shellfish-gathering guidelines in terms of the median seasonal faecal coliform value (14 per 100mls) and the 10% guideline value (43 per 100 mls) at both sites coincident with a very dry late summer-autumn period.

2.4.2.2 Summary of impact monitoring on receiving waters

No significant effects of the WWTP trench disposal effluent discharge on the receiving waters of the coastal waters of the Tasman Sea were found through the monitoring period, with relatively low bacterial counts measured in the coastal waters on all three occasions, particularly in late summer.

The Ministry for the Environment and Ministry of Health (MfE/MoH, 1998) 'Bacteriological Water Quality Guidelines for Marine and Fresh Water' (subsequently reviewed in 2003) are consistent with international practice and are based on the application of 'maximum acceptable' levels of bacteria for recreational shellfishgathering. Special condition 10 of consent 4248 has adopted the guideline levels for recreational shellfish as a standard for measuring whether compliance of the consent has occurred. The guidelines use 'faecal coliform' indicator bacteria numbers to denote the potential presence of pathogenic bacteria, viruses and protozoa. The prescribed values for recreational shellfish-gathering waters establish a median faecal coliform not in excess of 14 per 100 ml or not more than 10% of samples in exceedance of 43 per 100 ml. The guideline levels themselves do not guarantee that shellfish living in waters of this microbiological quality will be 'safe', rather they are intended as a management tool to measure any changes from those conditions prevailing at the time of assessment. They provide an assessment of the level of risk associated with timing of shellfish-gathering from waters being surveyed.

From the three receiving water surveys performed during the monitoring period there were no occasions when the seawater faecal coliform bacterial levels exceeded the recommended median guideline value for shellfish gathering at either of the sites either side of the stream mouth and therefore no occasions when a site's level exceeded the 10% value. Whilst these results of bacterial monitoring conducted at the two coastal sites either side of the mouth of the stream indicate that this particular element of compliance generally has been achieved, care needs to be exercised in drawing too many inferences from the limited data record gathered to date.

A summary of the seawater bacteriological water quality monitoring data to date is provided in Table 12.

Table 12	Summary of faecal coliform bacteria data for the two Tasman Sea sites for the period
	June 2005 to June 2014

Site	No of samples	Range (nos/100 ml)	Median (nos/100 ml)	% of samples >43/100 mls
SEA904073	A904073 27		2	4
SEA904074	27	<1-80	4	11

The sampling frequency has been relatively limited to date and does not consider other relevant information such as the frequency of usage of these sites for food gathering purposes and natural background seawater bacteriological water quality in the vicinity. For the nine year period to date, both sites' bacteriological quality are within the median guideline. Fewer than 10% of samples have exceeded the upper limit of 43 per 100mls at site SEA904073 and 11% have exceeded this limit at site SEA904074. Longer term compliance with the relevant guidelines will continue to be addressed by the receiving water bacteriological component of the monitoring programme.

2.4.3 Bacteriological recreational water quality monitoring

2.4.3.1 Background

Phase 1 of this programme was performed between December 1993 and February 1994, during the construction phase of the treatment system. This phase 1 survey concluded that seawater sites at Opunake Beach and adjacent to the new wastewater treatment system were well within the existing guideline water quality standards on all sampling occasions. The Middleton Bay site was generally within the existing median water quality standards but exceeded the single sample maximum for a designated bathing beach on three occasions. High bacterial numbers on these occasions were most probably influenced by the discharge of sewage from the ocean outfall with a possible additional impact from the Otahi Stream. Bacterial numbers at freshwater sites were generally higher than at the seawater sites due to the impact of

agricultural run-off in these developed farmland catchments. The Otahi Stream site usually had markedly higher bacterial numbers than the Lake Opunake outlet stream and three seawater sites. The impact of the two freshwater streams on coastal bacterial water quality during this unseasonably low rainfall period was generally minimal.

Phase 2 of this programme, performed from December 1994 to February 1995, coincided with the first period of operation of the new land-based disposal system. This period was also notable for a second consecutive low summer rainfall, generally considered to have been equivalent to at least a 1 in 5 year occurrence. The results of this survey therefore provided data for comparison with phase 1 monitoring of bathing water quality performed during the construction of the new system, in the previous year. Phase 2 coincided with a number of operational problems encountered with the land disposal system and, in particular, pump failures resulting in discharges of raw sewage through the old ocean outfall into the Tasman Sea near Middleton Bay. Therefore, the survey was not fully representative of the impacts of the designed operation of the new treatment system, but provided data for comparative assessment with the previous summer when the ocean outfall sewage discharge was operative.

The phase 2 survey concluded that the bacteriological water quality of the three seawater sites was of a high standard. All of the seawater sites were well within both the water quality bathing guidelines (DOH, 1992) and the old water quality standards (NWASCO, 1981) for median values over the bathing season. On one occasion, high bacteria numbers at Middleton Bay were almost certainly related to the discharge of sewage from the outfall which is situated to the south of this site, but with a possible small influence from the Otahi Stream. These sewage discharges occurred when the pumping system failed due to blockages.

Bacterial numbers continued to be generally higher for river samples than for the seawater samples. Lake Opunake outlet stream bacterial numbers were relatively low for a stream draining agricultural land, but some additional die-off could be expected to have occurred within the lake. Bacterial numbers were much higher for the Otahi Stream site than the three seawater sites. These numbers probably reflected a high level of agricultural run-off into this stream. During the phase 2 survey, the Otahi Stream median bacterial numbers were approximately half those of the previous summer. This was probably the result of very infrequent rainfall and therefore minimal surface run-off from agricultural land during the monitoring period. The bacterial coastal water quality during the 1994-95 bathing season (the first operational period of the new Opunake Wastewater Treatment System) was improved in comparison to the previous bathing period. The water quality achieved both old (NWASCO, 1981) and revised (DOH, 1992) bathing water quality standards and guidelines. The implementation of the Opunake Wastewater Treatment System, despite its documented operational problems, resulted in an improvement of seawater quality in the Opunake area and in particular at Middleton Bay as surveyed by Phase 2 of the programme.

The final phase (Phase 3) of the programme was performed from December 1995 to February 1996. The sampling period coincided with a relatively low summer rainfall, but not as dry as the previous summer. It also coincided with operational problems, which continued at the land-based treatment system. However, in comparison with the previous summer, relatively few instances of raw sewage discharges were recorded via the old ocean outfall into the Tasman Sea near Middleton Bay. The overland flow of combined wetlands treated effluent continued throughout the summer. Although relatively low rates of flow were recorded (less than 5/L sec) this effluent discharged over the cliffs and to the foreshore beneath the treatment system site. Again, the survey was not fully representative of the impacts of the designed operation of the new treatment system, but has provided data for comparison with similar surveys which formed Phase 1 (summer 1993-94) and Phase 2 (summer 1994-95) of the programme.

In summary, the Phase 3 survey concluded that the bacteriological seawater quality was of a high standard at all three sites and well within the new water quality guidelines and old water quality standards for contact recreation throughout the bathing season.

The water quality during the 1995-1996 bathing season was similar to that of the previous bathing period, while that of the 1996-1997 and 1997-1998 periods indicated that the implementation of the Opunake Wastewater Treatment System, despite some operational problems, resulted in the improvement of seawater quality in the Opunake area and in particular at Middleton Bay. This trend continued in the 1998-99 bathing season when very good bacteriological water quality was measured throughout the season with no exceptions. This coincided with minimal usage of the ocean outfall during this period.

The 1999-2000 bacteriological water quality programme concentrated on contact recreational water quality at the Opunake Beach site (SEA904090), a particularly popular recreational area of the western coast of Taranaki. The format of the programme was similar to that of past surveys, with the sampling period covering the months of November to March inclusive, and integrated within the TRC contact recreational water quality component of the region's state of the environment monitoring programme. Very good bacteriological water quality continued to be measured throughout the summer recreational period with few exceptions.

For the 2000-2001 period, the programme was extended to include the nearby Middleton Bay site (SEA904082) and additional low tide sampling was added through the bathing period from mid November 2000 to late March 2001. With few exceptions, coastal bacteriological water quality was consistently very good at both sites throughout the monitoring period. Water quality easily achieved the running median enterococci contact recreation standard at all times, despite four single shortterm ocean outfall discharges of comminuted sewage during the period.

A similar programme in 2001-2002, from early November 2001 to early April 2002, found that with only a few exceptions, bacteriological water quality was consistently very good at both sites. It was well within the running median enterococci standard throughout the period, despite eleven single, short term ocean outfall discharge events during the recreational monitoring months.

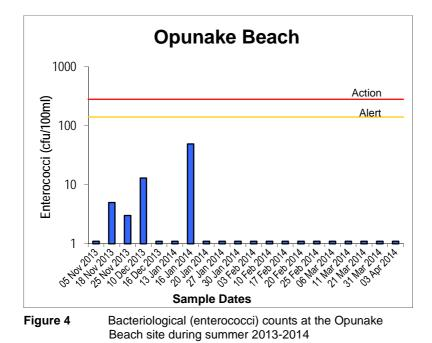
The 2002-2003 programme found very high bacteriological water quality at both sites, well within the running median enterococci standard throughout the 5 month recreational period. No single samples at Opunake Beach exceeded the 'Action' limit

whereas one sample exceeded this limit in late March 2003 at Middleton Bay following a brief ocean outfall discharge event.

Again, very high bacteriological water quality was found at both sites by the contact recreational SEM (high tide) and compliance monitoring (low tide) programmes during each of the annual recreational periods extending from early November 2003 to mid-April 2012. Very few single samples have entered the 'Alert' mode at either of Opunake beach or Middleton Bay over the periods since 2003. The overall seasonal enterococci medians of 1 to 3 per 100 mls at each of the two sites have emphasised the extremely high water quality generally present in these coastal waters over each of these recreational periods.

2.4.3.2 2013- 2014 programme

This programme followed previous formats and was similar to that of the thirteen previous years which included sampling at Middleton Bay, but only included an additional 7 low tide occasions at the Opunake Beach site. Monitoring extended from early November 2013 until early April 2014 and covered a wet spring-early summer and very dry late summer periods. The results for Opunake Beach are illustrated in Figure 4 in relation to the MfE, 2003 guidelines. There was no additional sampling required during the period as there was no usage of the ocean outfall discharge.



The coastal bacteriological water quality at Opunake Beach was extremely good throughout the monitoring period. There was one minor elevation in count in mid-January 2014 but no single sample exceeded the 'Action' limit for recreational activities during the period and no samples entered the 'Alert' mode. This very high water quality was emphasised by a maximum of 49 enterococci per 100 ml and the seasonal median counts of 1 enterococci (per 100 mls), 1 faecal coliform (per 100 mls), and 1 *E. coli* (per 100 mls) bacteria for the 20 samples survey period.

These results may be compared with past bacteriological survey data for Opunake Beach (Figure 5).

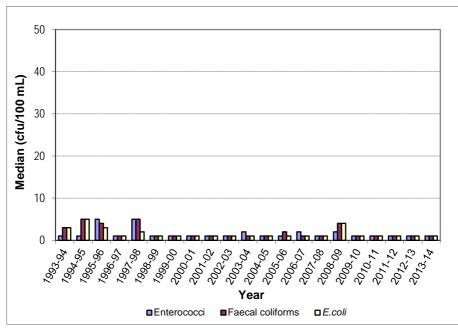


Figure 5 Bacteriological median counts at Opunake Beach for summer surveys since 1993-1994

These results indicate that in terms of median numbers the very high contact recreational bacteriological water quality at this beach site in 2013-2014 was typical of the very narrow range of the median water quality recorded by all twenty past summer survey programmes.

The results for the survey undertaken over the same summer 2013-2014 period at Middleton Bay are illustrated in Figure 6 in relation to the MfE, 2003 guidelines.

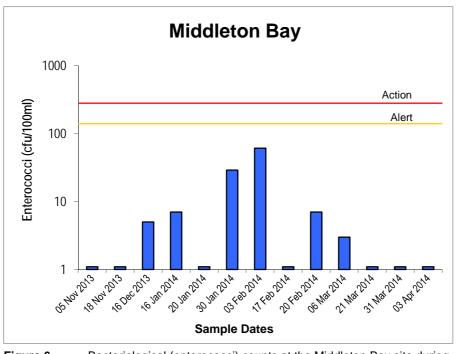


Figure 6 Bacteriological (enterococci) counts at the Middleton Bay site during summer 2013-2014

Although not an intensively used contact recreational area, this site was monitored due to the potential for occasional discharges of untreated domestic sewage (generally following high stormwater infiltration conditions) into the coastal waters from the nearby ocean outfall. However, an increase in local recreational usage was noted during the 2007-2008 period (TRC, 2008) and appears to have continued to date. No additional sampling to the programmed high tide surveys was required as no overflow discharges occurred during the recreational monitoring season. The very high bacteriological water quality was emphasised by only two counts recorded above 10 enterococci per 100 ml (both after wet weather events) and by the seasonal median counts of 1 enterococci (per 100 mls), < 1 faecal coliform (per 100 mls), and < 1 E. *coli* (per 100 mls) bacteria for the 13 samples survey period, very similar to water quality recorded at the nearby Opunake Beach.

2.4.3.3 Guidelines for contact recreation

2.4.3.3.1 Background

Interim guidelines (MfE, 1998), to replace the provisional guidelines (DOH, 1992), were developed by MfE and MoH to assist water managers to implement the Resource Management Act (1991) and Health Act (1956) for the purposes of shellfish-gathering and contact recreation. The guidelines used a combination of seasonal median and single bacteriological samples to assess the safety of contact recreational waters. The framework for safety assessment was a three tier system; clean ('safe'), potentially unclean ('potentially unsafe'), and highly likely to be unclean ('highly likely to be unsafe').

For marine water the preferred indicator was enterococci. The framework in these guidelines used both medians and single sample maxima. Seasonal medians provided the basic means to assess safety. Single samples were used to help water managers determine whether it was likely that the seasonal median set out in the guidelines would be achieved. A running median was also used to assess whether the seasonal median (set out in the guidelines) would be achieved.

2.4.3.3.2 2003 Guidelines

More recently guidelines have been prepared by Ministry for the Environment in conjunction with the Ministry of Health (MfE, 2003). Components of these guidelines include sanitary surveys/inspections together with assessments of historical microbiological data which, when combined, provide an overall suitability for recreation grade, which describes the general condition of a site based on both risk and indicator bacteria counts. Minor changes to the marine enterococci recreational guideline values have been made for the purpose of regularly assessing single sample compliance with suitability for recreation and are now more reflective of New Zealand conditions. 'Alert' and 'Action' guideline levels are used for surveillance throughout the bathing season. They may be summarised as follows:

	Enterococci (nos/100 ml)				
Mode	Acceptable (green)	'Alert' (amber)	'Action' (red)		
Marine	<u><</u> 140	141-280	>280 (2 consecutive samples)		

2.4.3.3.3 Suitability for recreation grading (SFRG) of sites

The 2003 Microbiological Water Quality Guidelines (MfE, 2003) provide for the grading of recreational water bodies utilising Microbiological Assessment Categories (using historical data) and Sanitary Inspection Categories which generate a measure of the susceptibility of water bodies to faecal contamination. This suitability for recreation grade (SFRG) therefore describes the general condition of a site based on both risk and indicator bacteria water quality. A grade is established on the basis of five years' data and recalculation of a grade may be performed annually although grades should be reassessed on a five-yearly basis.

SFRGs are very good, good, fair, poor, and very poor. Sites graded very good will almost always comply with the guideline values for recreation, and there are few sources of faecal contamination in the catchment. Consequently there is a low risk of illness from bathing. Sites graded very poor are in catchments with significant sources of faecal contamination, and they rarely pass the guidelines. The risk of illness from bathing at these sites is high, and swimming is not recommended. For the remaining beaches (good, fair and poor) it is recommended that weekly monitoring be carried out during the bathing season. The public are to be informed when guideline values are exceeded and swimming is not recommended (MfE, 2003).

All of the region's principal coastal recreation sites have been graded according to these criteria, using historical microbiological water quality data extending over the latest five year period (November 2008 to March 2013) preceding the current period (TRC, 2014). The relevant information for Opunake Beach is summarised in Table 14.

	2008 to April 2013							
		Sanitary	Microbiological assessment Enterococci (nos/100 ml)				% of all samples in	
	Site	Inspection Category	95%ile	Number of samples	Category	SFR Grade	compliance (ie: <280 enterococci)	
	Opunake beach	Moderate	47	100	В	Good	100	

Table 13 Suitability for recreation grade for Opunake Beach for the period October

2.4.3.3.4 Discussion of results

All twenty annual surveys at the Opunake Beach site have illustrated very high bacteriological water quality, well within existing guidelines for recreational beaches, including single sample criteria (MfE, 2003). Neither the single sample enterococci 'Alert' nor two sample 'Action' criteria was exceeded during the 2013-2014 bathing season. No exceedances of the two consecutive sample 'Action' mode nor the single sample 'Alert' mode were recorded during this period at nearby Middleton Bay. Coincidentally, there were no discharges of comminuted sewage from the ocean outfall over this period.

During the recreational survey period, Opunake Beach bacteriological water quality data was available (and progressively updated) for all users and interested parties via the TRC web site <u>www.trc.govt.nz</u> for coastal recreational waters and the more recently established Taranaki District Health Board website www.tdnb.org.nz.

2.4.4 Biological receiving water monitoring

No shellfish tissue bacteriological monitoring was programmed for the summer of 2013-2014 in relation to the occasional usage of the ocean outfall at Middleton Bay for the reasons outlined in section 2.4.1. Prior to the 2005-2006 period this programme had comprised deployment of shellfish (mussels) at two sites adjacent to the outfall area (Figure 4) during the summer-autumn period. Live mussels had been placed in suitable cages located at two coastal inter-tidal reef sites (previously monitored) as follows:

Site	Location	GPS Reference	Code
Middleton Bay	west of bay	1672689E 5632566N	SEA904081
Lookout headland	between Opunake Beach and Middleton Bay	1672849E 5631944N	SEA904086

Shellfish tissue faecal coliform bacterial levels provide information relating to longer term bioaccumulation of indicator organisms which may originate from non-point source runoff (particularly into nearby rivers and streams) and/or point source discharges.

The following summary of historical mussel tissue bacteria results (Table 14) is provided for reference purposes.

perfo	rmed during between No	ovember 1997 and Ap	oril 2005	
Parameter		Faecal coliform bacteria		
Unit		(MPN nos/100g)		
Site	No of samples	Range	Median	
SEA904081	29	<20 - 2400	220	

22

Table 14Summary of previous TRC summer shellfish tissue bacterial sampling
performed during between November 1997 and April 2005

These faecal coliform bacterial numbers are considered to have been typical of mussel tissue numbers found along the southern Taranaki coastline where bacteriological water quality is frequently compromised by rainfall run-off to freshwater rivers' and streams' inflows along the coast. The recommended standard for human consumption of shellfish is 230MPN per 100g of tissue. Bacteriological monitoring of the coastal waters in Middleton Bay (site SEA904082), referenced in section 2.4.3.2, showed that faecal coliform bacteria numbers ranged from <1 to 150 nos/100 ml (median of 3 per 100 mls for 13 samples collected between November 2012 and March 2013). This was well in compliance with recommended guidelines for shellfish-gathering waters (MfE, 2003) but not the 10% guideline as 23% of samples (three) were above 43 per 100 mls. Longer term (recreational) bacteriological monitoring at this site (November 2005 to March 2013) has found a median faecal coliform count of 1 nos/100ml but only 8% of (158) samples above 43 per 100 mls; most of these exceedances following recent wet weather events.

<20 - 2400

30

2.5 Erosion surveys

SEA904086

Special Condition 3 of consent 4248 requires that cliff face stability monitoring be undertaken by the consent holder as appropriate. A report received during the 2000-2001 period from the consent holder's consultant, based upon historical data and surveys performed in 1997, 1998, 2000 and 2001, concluded that erosion of the cliffs in the vicinity of the Opunake WWTP and the associated pumping station sites was not significant.

Some very localised erosion was noted at the time of the June 2005 inspection coincident with the unauthorised overflow of soakage trench wastewater via a leaking manhole.

A further survey was undertaken in January 2006, by the consent holder's new consultant (see Appendix II of TRC, 2006). This survey concluded that there had only been one area of significant cliff movement between 1993 and 2006, toward the northwestern boundary adjacent to the oxidation pond. There were also areas where WWTP treated effluent appeared to be discharging through the cliffs (eg adjacent to the wetlands) and while there were minor failures in the upper strata at these locations, these were having no impacts on long-term cliff stability.

No additional surveys have been performed since early 2006.

2.6 Investigations, interventions, and incidents

The monitoring programme for the year was based on what was considered to be an appropriate level of monitoring, review of data, and liaison with the consent holder. During the year matters may arise which require additional activity by the Council eg provision of advice and information, or investigation of potential or actual courses of non-compliance or failure to maintain good practices. A pro-active approach that in the first instance avoids issues occurring is favoured.

The Taranaki Regional Council operates and maintains a register of all complaints or reported and discovered excursions from acceptable limits and practices, including non-compliance with consents, which may damage the environment. The Unauthorised Incident Register (UIR) includes events where the company concerned has itself notified the Council. The register contains details of any investigation and corrective action taken.

Complaints may be alleged to be associated with a particular site. If there is potentially an issue of legal liability, the Council must be able to prove by investigation that the identified company is indeed the source of the incident (or that the allegation cannot be proven).

In the 2013-2014 year, there were no incidents recorded by the Council that were associated with the consent holder's exercise of consent 4248, and no incidents relating to the ocean outfall consent 0236.

2.7 Stakeholders' meeting

Special condition 12 of consent 0236 requires a meeting to be held with interested submitters to the consent at least every two years. The consent holder contacted all parties in March 2012 and again during the 2013-2014 period to arrange meetings but no submitters had issues relating to the emergency use of the ocean outfall and therefore the meetings were not required.

3. Discussion

3.1 Discussion of plant performance

This monitoring programme has documented the twentieth annual period of the operation of the land-based treatment and disposal scheme since commissioning. The system experienced no operational problems during the period. Previously, problems had necessitated that the consent holder, in conjunction with its consultants, address long-term solutions in order that the otherwise well-designed treatment system and adequate disposal system could be operated as intended, and with minimal impacts on receiving waters. This had particular relevance in relation to the renewal of the coastal permit for discharge to the Tasman Sea granted by the Minister of Conservation and conditioned with requirements to implement reticulation upgrades capable of substantial reductions in future ocean outfall usage. These upgrades were completed in late 2006 and few further overflow events have occurred since then, with no overflows during the 2013-2014 period.

Maintenance of the wastewater treatment plant was very good during the period. No overland flow from the soakage trenches was observed and the improved reticulation of the trench system with a common discharge point authorised by the renewed consent functioned properly throughout the period thereafter. Stock access and movement within the WWTP property area in general have been addressed by the consent holder in relation to appropriate good practice and documented in the consent holder's updated management plan of June 2007.

Compliance with consents' conditions was very good including operational procedures associated with the reticulation related to the ocean outfall.

3.2 Environmental effects of exercise of water permits

Monitoring of system performance indicated that a high standard of effluent quality was produced by the oxidation pond and series of two wetlands. Wastewater quality from the wetlands and the overland flow was very good, reflecting the good performance of the WWTP system. Upgrade of the reticulated soakage trench system and incorporation of a single discharge point into the unnamed coastal tributary had no measurable effects on the bacteriological quality of the coastal receiving waters of the Tasman Sea in the vicinity of the stream's mouth which generally have complied with shellfish-gathering bacteriological guidelines. No impacts of wastewater disposal from the WWTP were measured on bacteriological contact recreational water quality surveyed throughout the summer period at the principal coastal recreational area on Opunake Beach and at the nearby Middleton Bay. No exceedances of contact recreational bacteriological criteria occurred during the season at either of these two sites. This continued the trend of very high bacteriological water quality measured at Opunake Beach over the previous eighteen summers. Shellfish-gathering bacteriological water quality standards were not exceeded on any of the three occasions in the coastal waters during the bacteriological monitoring period (adjacent to the WWTP) and the long term median standards have been met at both sites. The shellfish gathering single sample standard was only occasionally exceeded at either of the recreational sites at Opunake Beach or Middleton Bay during the more intensively monitored late spring-summer-early autumn recreational state of the environment monitoring period.

3.3 Evaluation of performance

A tabular summary of the South Taranaki District Council's compliance record for the year under review is set out in Tables 15 and 16.

Condition requirement	Means of monitoring during period under review	Compliance achieved?
1. Design and operation of system requirements	Inspections of system and liaison with consent holder	Yes
2. Adoption of best practical options prevent effects	s to Inspections and receiving water monitoring	Yes
3. Management plan to be impleme	nted Inspections and liaison with consent holder	Yes
4. Use of trained operator	Officer liaised with council	Yes
5. Maintenance of aerobic pond cond	itions DO sampling surveys	Yes
6. Restriction on surface ponding	Inspections of treatment system	Yes
7. Prevention of unauthorised overl flow	and Liaison and inspection	Yes
8. Monitoring provision	Council performed tailored programme	Yes
9. Additional tradewastes provision:	s Liaison with consent holder	N/A
10. Receiving water limits on effects	Inspections and sampling (physicochemical and bacteriological)	Yes
11. Reporting upgrade requirement	Report supplied in 2004	N/A
12. Optional review provision re environmental effects	No further reviews prior to expiry date	N/A
Overall assessment of consent comp	liance and environmental performance	High

Table 15Summary of performance for consent 4248-2: discharge of WWTP treated wastes to
land and stream

N/A = not applicable

Table 16 Summary of performance for coastal permit 0236-6: intermittent discharge of wastewater to the Tasman Sea

Co	ndition requirement	Means of monitoring during period under review	Compliance achieved?
1.	Adoption of best practicable options to prevent effects	Inspections and receiving water bacteriological monitoring (not required; no overflows)	N/A
2.	Provision for documented exercise execution	Inspections	Yes
3.	Upgrade design and implementation	Liaison with consent holder	Yes
4.	Upgrade reporting	Consent holder advised progress & completed upgrade	Yes
5.	Limits upon reasons for discharge	Reporting by consent holder	N/A

Condition requirement	Means of monitoring during period under review	Compliance achieved?
6. Limits on solids discharged	Inspections and reporting by consent holder	N/A
7. Advice of exercise of consent	Consent holder reporting	N/A
8. Annual reporting	Consent holder report	N/A
9. Provision of contingency plan	Consent holder report	Yes
10. Maintenance of signage	Consent holder advice; inspections	N/A
11. Notification to Taranaki Healthcare	Consent holder reporting	N/A
12. Biennial meetings	Liaison with consent holder and submitters	Not required
13. Implementation of infiltration reduction programme	Consent holder report	Yes
14. Receiving water monitoring	Bacteriological sampling programme as required	N/A
15. Optional review of consent	No further review provision	N/A
Overall assessment of consent compliance and environmental performance		High

N/A = not applicable

During the year, the South Taranaki District Council demonstrated a high level of environmental performance and compliance with the resource consent for the WWTP despite continuing stormwater ingress to the reticulation. There was no usage of the ocean outfall discharge facility by the consent holder, following completion of the required pumping reticulation and holding tank system upgrade in late 2006, all aspects of which were in compliance with conditions and the intent of consent 0236.

3.4 Recommendations from the 2012-2013 Annual Report

The previous Annual Report (TRC 2013-18) contained the following recommendations in relation to consents monitoring of the operation of the land treatment and disposal scheme and the ocean outfall system:

- 1. THAT monitoring of the WWTP discharge consent (4248) be continued by way of a similar programme to that performed during the 2012-2013 period, with a minor change to the microfloral component of the inspectorial requirements (see 3.5), and including a contact recreational water quality component integrated with State of the Environment (SEM) programme and coastal receiving water monitoring of the effects of the land-based treatment disposal system.
- 2. THAT monitoring of the renewed coastal permit (0236) be undertaken during the 2013-2014 period by way of an appropriate programme designed to focus on possible impacts upon the bacteriological water quality of Opunake Beach and Middleton Bay, only if ocean outfall usage occurs, particularly during the recreational SEM period.

- 3. THAT the consent holder maintain and supply appropriate records to the Regional Council of each occasion upon which the ocean outfall is utilised for the disposal of wastes as required by Special Conditions 7 and 8 of the recently renewed Coastal Permit 0236. Such advice is required immediately should the ocean outfall discharge occur in the period between 1 November and 31 March.
- 4. THAT the consent holder liaise with the Regional Council with respect to any proposed industrial wastes discharges to the system in order that potential impacts may be addressed and if necessary, additional monitoring requirements formulated.
- 5. THAT the option for a review of permit 4248 in June 2014, as set out in Special Condition 12 of the permit, not be exercised on the grounds that the existing conditions are adequate to deal with adverse environmental effects.
- 6. THAT the consent holder convenes a meeting with any interested submitters as required by Special Condition 12 of coast permit 0236, to discuss any matter relating to the exercise of the permit.

Recommendations 1, 2, 3, and 4 were achieved during the monitoring period. As no usage of the ocean outfall occurred, no additional monitoring (Recommendation 2) was necessary. No connections of additional industrial wastes to the system were advised. All aspects of the monitoring programme were performed, including the additional monitoring of the more recently reticulated soakage trench outfall discharge system. Recommendation 5 was adopted by the Council and the consent holder complied with Recommendation 6 although no meeting was necessary.

3.5 Alterations to the monitoring programme for 2014-2015

In designing and implementing the monitoring programmes for water discharges in the region, the Taranaki Regional Council has taken into account the extent of information made available by previous authorities, its relevance under the Resource Management Act, the obligations of the Act in terms of monitoring discharges and effects, and subsequently reporting to the regional community, the scope of assessments required at the time of renewal of permits, and the need to maintain a sound understanding of municipal treatment processes within Taranaki discharging to the environment.

The variation to the consent to discharge treated wastes from the wetlands to land, to include discharge to an unnamed stream, required additional coastal water quality monitoring in the vicinity of the designated mixing zone. This was added to the 2005-2006 programme, has been continued to date, and will continue to form a component of future programmes. It is proposed for the 2014-2015 period that the monitoring continue at the same level as that in the 2013-2014 period.

3.6 Exercise of optional review of consents

Coastal permit 0236 provided for an optional review of the consent in June 2012 (which was not considered necessary) and there are no further review options. Consent 4248 provided for an optional review of the permit in June 2014 which was also not considered necessary, based on the results of previous years as set out in annual compliance monitoring reports, as it was considered that there were no grounds that required a review to be pursued.

4. Recommendations

A comprehensive monitoring programme is proposed for the twenty-first year of the system's operation and will continue to incorporate the summer bacteriological survey at the principal bathing beach site and adjacent Middleton Bay site in order to assess receiving water quality in conjunction with the fully operational land-based treatment and disposal system. Additional bacteriological coastal water monitoring of the renewed coastal permit associated with the occasional use of the ocean outfall will occur only if discharges of comminuted sewage are recorded. This programme will focus on bacteriological water quality at the sites in Middleton Bay and at Opunake Beach and will also incorporate coastal receiving water bacteriological monitoring of the effects of the land-based treatment plant disposal system.

As a result of the 2013-2014 monitoring programme for the Opunake waste treatment and disposal system it is recommended:

- 1. THAT monitoring of the WWTP discharge consent (4248) be continued by way of a similar programme to that performed during the 2013-2014 period, and including a contact recreational water quality component integrated with the State of the Environment (SEM) programme and coastal receiving water monitoring of the effects of the land-based treatment disposal system.
- 2. THAT monitoring of the renewed coastal permit (0236) be undertaken during the 2014-2015 period by way of an appropriate programme designed to focus on possible impacts upon the bacteriological water quality of Opunake Beach and Middleton Bay, only if usage of the ocean outfall occurs, particularly during the recreational SEM period.
- 3. THAT the consent holder maintain and supply appropriate records to the Regional Council of each occasion upon which the ocean outfall is utilised for the disposal of wastes as required by Special Conditions 7 and 8 of the Coastal Permit 0236. Such advice is required immediately should the ocean outfall discharge occur in the period between 1 November and 31 March.
- 4. THAT the consent holder liaises with the Regional Council with respect to any proposed industrial wastes discharges to the system in order that potential impacts may be addressed and if necessary, additional monitoring requirements formulated.

5. Acknowledgements

The Job Manager for the programme was Chris Fowles (Scientific Officer) who was the author of this Annual Report. Field inspections and sampling surveys were undertaken by Ray Harris (Technical Officer) with physicochemical water and wastewater analyses performed by the Taranaki Regional Council ISO-9000 accredited laboratory.

Glossary of common terms and abbreviations

The following abbreviations and terms are used within this report:

BOD	biochemical oxygen demand. A measure of the presence of degradable organic matter, taking into account the biological conversion of ammonia to nitrate
BODF	biochemical oxygen demand of a filtered sample
bund	a wall around a tank to contain its contents in the case of a leak
condy	Conductivity, an indication of the level of dissolved salts in a sample,
condy	usually measured at 20°C and expressed in mS/m
Cumec	volumetric flow measure - 1 cubic metre per second (m ³ s ⁻¹)
DO	dissolved oxygen
DRP	dissolved reactive phosphorus
E.coli	<i>Escherichia coli,</i> an indicator of the possible presence of faecal material and
L.con	pathological micro-organisms. Usually expressed as the number of colonies per 100 ml
Ent	Enterococci, an indicator of the possible presence of faecal material and pathological micro-organisms. Usually expressed as the number of
	colonies per 100 ml
FC	Faecal coliforms, an indicator of the possible presence of faecal material
	and pathological micro-organisms. Usually expressed as the number of colonies per 100 ml
fresh	elevated flow in a stream, such as after heavy rainfall
g/m ³	grammes per cubic metre, and equivalent to milligrammes per litre
6/	(mg/L). In water, this is also equivalent to parts per million (ppm), but the same does not apply to gaseous mixtures
l/s	litres per second
MfCI	microflora community index; a numerical indication of the state of treatment pond biological life which takes into account the sensitivity of floral taxa to wastewater quality
	1 <i>2</i>
MOW 'rock' test	appearance of the plume generated by a solid object lobbed into the pond
mS/m	millisiemens per metre
mixing zone	the zone below a discharge point where the discharge is not fully mixed with the receiving environment. For a stream, conventionally taken as a length equivalent to 7 times the width of the stream at the discharge point.
NH ₄	ammoniacal nitrogen, normally expressed in terms of the mass of nitrogen (N)
NH ₃	unionised ammonia nitrogen, normally expressed in terms of the mass of nitrogen (N)
NO ₃	nitrate, normally expressed in terms of the mass of nitrogen (N)
NTU	Nephelometric Turbidity Unit, a measure of the turbidity of water
pH	a numerical system for measuring acidity in solutions, with 7 as neutral.
P11	Numbers lower than 7 are increasingly acidic and higher than 7 are
	increasingly alkaline. The scale is logarithmic i.e. a change of 1 represents a ten-fold change in strength. For example, a pH of 4 is ten times more acidic than a pH of 5.

physicochemical	measurement of both physical properties (e.g. temperature, clarity, density) and chemical determinants (e.g. metals and nutrients) to characterise the state of an environment
resource consent	refer Section 87 of the RMA. Resource consents include land use consents (refer Sections 9 and 13 of the RMA), coastal permits (Sections 12, 14 and 15), water permits (Section 14) and discharge permits (Section 15)
RMA	Resource Management Act 1991 and subsequent amendments
SS	suspended solids,
temp	temperature, measured in °C
turb	turbidity, expressed in NTU
UI	Unauthorised Incident
UIR	Unauthorised Incident Register – contains a list of events recorded by the
	Council on the basis that they may have potential or actual environmental consequences that may represent a breach of a consent or provision in a
	Regional Plan

Bibliography

- Department of Health, 1992: 'Provisional microbiological water quality guidelines for recreational and shellfish gathering waters in New Zealand'. Public Health Services, Department of Health, Wellington.
- MfE, 1998: 'Bacteriological water quality guidelines for marine and fresh water: Guidelines for the management of recreational and marine shellfish-gathering waters'. Ministry for the Environment publication.
- MfE, 2003: 'Microbiological water quality guidelines for marine and freshwater recreational areas'. Ministry for the Environment publication.
- Resource & Environment, 2000: 'Assessment of environmental effects for the renewal of coastal permit TRK970236, the occasional discharge of wastewater to Middleton Bay'. Report to South Taranaki District Council.
- South Taranaki District Council 2007: 'Management Plan for Opunake Wastewater Plant'. STDC report 10pp.
- Taranaki Regional Council 1993: 'South Taranaki District Council Municipal Oxidation Ponds Systems Monitoring Programmes Annual Report 1992-93'. TRC Technical Report 93-21.
- Taranaki Regional Council 1994: 'South Taranaki District Council Municipal Oxidation Ponds Systems Monitoring Programme Annual Report 1993-94'. TRC Technical Report 94-9.
- Taranaki Regional Council 1995: 'South Taranaki District Council Municipal Oxidation Ponds Systems Monitoring Programme Annual Report 1994-95'. TRC Technical Report 95-46.
- Taranaki Regional Council 1996: 'South Taranaki District Council Municipal Oxidation Ponds Systems Monitoring Programme Annual Report 1995-96'. TRC Technical Report 96-43.
- Taranaki Regional Council 1997: 'South Taranaki District Council Opunake Wastewater Treatment System Monitoring Programme Annual Report 1996-97'. TRC Technical Report 97-62.
- Taranaki Regional Council 1998a: 'South Taranaki District Council Opunake Wastewater Treatment System Monitoring Programme Annual Report 1997-98'. TRC Technical Report 98-40.
- Taranaki Regional Council 1998b: 'South Taranaki District Council: Hawera Municipal Wastewater Treatment System Monitoring Programme Annual report 1997-98'. TRC Technical Report 98-44.
- Taranaki Regional Council 1999: 'South Taranaki District Council Opunake Wastewater Treatment System Monitoring Programme Annual Report 1998-99'. TRC Technical Report 99-66.

- Taranaki Regional Council 2000: 'South Taranaki District Council Opunake Wastewater Treatment System Monitoring Programme Annual Report 1999-2000. TRC Technical Report 2000-26.
- Taranaki Regional Council 2001: 'South Taranaki District Council Opunake Wastewater Treatment System Monitoring Programme Annual Report 2000-2001. TRC Technical Report 2001-53.
- Taranaki Regional Council 2002: 'South Taranaki District Council Opunake Wastewater Treatment System Monitoring Programme Annual Report 2001-2002. TRC Technical Report 2002-12.
- Taranaki Regional Council 2003: 'South Taranaki District Council Opunake Wastewater Treatment System Monitoring Programme Annual Report 2002-2003. TRC Technical Report 2003-42.
- Taranaki Regional Council 2004: 'South Taranaki District Council Opunake Wastewater Treatment System Monitoring Programme Annual Report 2003-2004. TRC Technical Report 2004-33.
- Taranaki Regional Council 2005: 'South Taranaki District Council Opunake Wastewater Treatment System Monitoring Programme Annual Report 2004-2005. TRC Technical Report 2005-53.
- Taranaki Regional Council 2006: 'South Taranaki District Council Opunake Wastewater Treatment System Monitoring Programme Annual Report 2005-2006. TRC Technical Report 2006-71.
- Taranaki Regional Council 2007: 'South Taranaki District Council Opunake Wastewater Treatment System Monitoring Programme Annual Report 2006-2007. TRC Technical Report 2007-67.
- Taranaki Regional Council 2008: 'South Taranaki District Council Opunake Wastewater Treatment System Monitoring Programme Annual Report 2007-2008. TRC Technical Report 2008-55.
- Taranaki Regional Council 2008a: 'Recreational use of coast, rivers and lakes in Taranaki 2007-2008'. TRC Report.
- Taranaki Regional Council 2009: 'South Taranaki District Council Opunake Wastewater Treatment System Monitoring Programme Annual Report 2008-2009. TRC Technical Report 2009-48.
- Taranaki Regional Council 2010: 'South Taranaki District Council Opunake Wastewater Treatment System Monitoring Programme Annual Report 2009-2010. TRC Technical Report 2010-19.
- Taranaki Regional Council 2011: 'South Taranaki District Council Opunake Wastewater Treatment System Monitoring Programme Annual Report 2010-2011. TRC Technical Report 2011-14.

- Taranaki Regional Council 2012: 'South Taranaki District Council Opunake Wastewater Treatment System Monitoring Programme Annual Report 2011-2012. TRC Technical Report 2012-17.
- Taranaki Regional Council 2013: 'South Taranaki District Council Opunake Wastewater Treatment System Monitoring Programme Annual Report 2012-2013. TRC Technical Report 2013-18.
- Taranaki Regional Council 2014: 'State of the Environment Monitoring Report. Bathing Beach Water Quality 2013-2014. TRC Technical Report 2014-13.

Appendix I

Resource consents held by South Taranaki District Council



Discharge Permit Pursuant to the Resource Management Act 1991 a resource consent is hereby granted by the Taranaki Regional Council

CHIEF EXECUTIVE PRIVATE BAG 713 47 CLOTEN ROAD STRATFORD NEW ZEALAND PHONE 06-765 7127 FAX 06-765 5097

Please quote our file number on all correspondence

Name of Consent Holder: South Taranaki District Council Private Bag 902 HAWERA

Consent Granted Date:

11 June 2003

Conditions of Consent

Consent Granted:

To discharge up to 2,074 cubic metres per day of treated municipal wastewater from the Opunake municipal oxidation pond and wetlands treatment system onto and into land and into an unnamed stream between the Otahi Stream and the Heimama Stream at or about GR: P20:819-953

Expiry Date: 1 June 2018

Review Date(s): June 2004, June 2007, June 2010, June 2014

Site Location: Headland bounded by State Highway 45 and the Heimama and Otahi Streams, Opunake

Legal Description: Ngatitamarongo 20, 21, 22A, 22B Blk IX Opounake SD

Catchment:

Heimama

Otahi

For General, Standard and Special conditions pertaining to this consent please see reverse side of this document

www.trc.govt.nz

General conditions

- a) On receipt of a requirement from the Chief Executive, Taranaki Regional Council (hereinafter the Chief Executive), the consent holder shall, within the time specified in the requirement, supply the information required relating to the exercise of this consent.
- b) Unless it is otherwise specified in the conditions of this consent, compliance with any monitoring requirement imposed by this consent must be at the consent holder's own expense.
- c) The consent holder shall pay to the Council all required administrative charges fixed by the Council pursuant to section 36 in relation to:
 - i) the administration, monitoring and supervision of this consent; and
 - ii) charges authorised by regulations.

Special conditions

- 1. The design, implementation and operation of the Opunake Wastewater Disposal System shall be undertaken in accordance with the information provided in support of applications 355 and 1650.
- 2. Notwithstanding any conditions within this consent, the consent holder shall at all times adopt the best practicable option or options [as defined in section 2 of the Resource Management Act 1991] to prevent or minimise any actual or potential effect on the environment arising from any discharge at the site.
- 3. The consent holder shall implement and maintain a management plan which shall include operating procedures to avoid, remedy or mitigate against potential adverse effects arising from:
 - i) operation of the wastewater treatment plant operation, including discharge via the soakage trenches;
 - ii) plant failure; and
 - iii) pipeline collapse.
- 4. The consent holder shall use a suitably trained operator to ensure proper and efficient operation and maintenance of the wastewater treatment system including the soakage trenches, to the satisfaction of the Chief Executive, Taranaki Regional Council.
- 5. The oxidation pond shall be maintained in an aerobic condition at all times.
- 6. The consent holder shall ensure that after 31 March 2005 the discharge authorised by this consent shall not result in ponding on the land surface that remains for more than three hours.
- 7. The consent holder shall ensure that after 31 March 2005 the discharge authorised by this consent shall not result in overland flow of wastewater other than as authorised by this consent.
- 8. Appropriate monitoring, including cliff face stability and physicochemical, bacteriological and ecological monitoring of the wastewater treatment system and receiving waters shall be undertaken through the term of the consent, as deemed necessary by the Chief Executive, Taranaki Regional Council, subject to section 35(2)(d) and section 36 of the Resource Management Act 1991.
- 9. The consent holder shall undertake to advise and consult with the Taranaki Regional Council prior to accepting new trade wastes, which may contain toxic or hazardous wastes, into the consent holder's wastewater system.

- 10. Allowing for a mixing zone of 50 metres extending either side of the mouth of the receiving stream the discharge shall not give rise to all or any of the following effects in the coastal waters of the Tasman Sea:
 - i) any conspicuous change in the colour or visual clarity; and
 - ii) any significant adverse effects on aquatic life, habitats, or marine ecology; and
 - iii) exceedance of the guideline for shellfish gathering waters, as specified in the document 'Microbiological Water Quality Guidelines for Marine and Freshwater Recreational Areas' [Ministry for the Environment, 2002].
- 11. The consent holder shall provide to the Chief Executive, Taranaki Regional Council in December 2003, June 2004 and December 2004, a report outlining progress towards achieving:
 - i) No ponding on the land surface that remains for more than three hours as authorised by this consent; and
 - ii) No overland flow other than as authorised by this consent.
- 12. In accordance with section 128 and section 129 of the Resource Management Act 1991, the Taranaki Regional Council may serve notice of its intention to review, amend, delete or add to the conditions of this resource consent by giving notice of review during the month of June 2004 and/or June 2007 and/or June 2010 and/or June 2014, for the purpose of ensuring that the conditions are adequate to deal with any adverse effects on the environment arising from the exercise of this resource consent, which were either not foreseen at the time the application was considered or which it was not appropriate to deal with at the time.

Signed at Stratford on 11 June 2003

For and on behalf of Taranaki Regional Council

Chief Executive

Consent 0236-6



CHIEF EXECUTIVE PRIVATE BAG 713 47 CLOTEN ROAD STRATFORD NEW ZEALAND PHONE: 06-765 7127 FAX: 06-765 5097 www.trc.govt.nz

Please quote our file number on all correspondence

Name of Consent Holder: South Taranaki District Council Private Bag 902 HAWERA 4800

Coastal Permit

Pursuant to the Resource Management Act 1991

a resource consent is hereby granted by the

Taranaki Regional Council

Change To Conditions Date: 7 April 2006

06 [Granted by the Minister of Conservation: 31 August 2004]

Conditions of Consent

Consent Granted:

To intermittently discharge up to 4666 cubic metres/day of comminuted wastewater, from an ocean outfall in Middleton Bay, Opunake, Taranaki, to the Tasman Sea at or about GR: P20:831-939

Expiry Date: 1 June 2018

Review Date(s): June 2006, June 2008, June 2012

Site Location: Lookout Headland outfall, Hector Place, Opunake

Legal Description: Lot 2 DP 9250 Pt Sub 1 Borough of Opunake

Catchment:

Tasman Sea

For General, Standard and Special conditions pertaining to this consent please see reverse side of this document

www.trc.govt.nz

Doc# 159248-v1

General conditions

- a) On receipt of a requirement from the Chief Executive, Taranaki Regional Council the consent holder shall, within the time specified in the requirement, supply the information required relating to the exercise of this consent.
- b) Unless it is otherwise specified in the conditions of this consent, compliance with any monitoring requirement imposed by this consent must be at the consent holder's own expense.
- c) The consent holder shall pay to the Council all required administrative charges fixed by the Council pursuant to section 36 in relation to:
 - i) the administration, monitoring and supervision of this consent; and
 - ii) charges authorised by regulations.

Special conditions

Conditions 1 and 2 [no change]

- 1. The consent holder shall at all times adopt the best practicable option, as defined in section 2 of the Resource Management Act 1991, to prevent or minimise any adverse effects on the environment from the exercise of this resource consent.
- 2. The exercise of this resource consent shall be undertaken generally in accordance with the documentation submitted in support of application 4157. In the case of any contradiction between the documentation submitted in support of application 4157 and the conditions of this resource consent, the conditions of this resource consent shall prevail.



Condition 3 [Changed]

3. The sewage conveyance system shall be upgraded, substantially in accordance with recommended Option 3 contained in the document supporting application 4157 entitled 'Opunake Sewage Conveyance System Overflow Minimisation: Study of Options [Harrison Grierson Consultants Limited], June 2003. Implementation of this upgrade shall be completed by 30 October 2006.

Conditions 4 to 15 [no change]

4. The consent holder shall supply a progress report, on implementation under special condition 3, by June 2006 to the Chief Executive, Taranaki Regional Council.

- 5. Following compliance with special condition 3, the intermittent discharge of comminuted wastewater through a marine outfall structure into the Tasman Sea shall only occur when:
 - i) storm and groundwater inflows to the system are such that the capacity of the Opunake wastewater treatment system pump station and upgraded conveyancing system is exceeded; or
 - ii) pump or power failure at the pump station occurs.
- 6. There shall be no discharge of undisintegrated solids though the outfall.
- 7. The consent holder shall immediately notify the Chief Executive, Taranaki Regional Council, following any discharge under this permit, including the time, reason(s), duration and volume of wastewater discharged and remedial measures implemented.
- 8. The consent holder shall forward records relating to special condition 7 at annual intervals to the Chief Executive, Taranaki Regional Council.
- 9. The consent holder shall prepare and maintain a contingency plan for pump or power failure, or other emergency, at the pump station, to the satisfaction of the Chief Executive, Taranaki Regional Council. The initial plan shall be provided within three months of the granting of this consent.
- 10. The consent holder shall install and maintain suitable signage advising the public of the health risk on each and every occasion that an ocean outfall discharge occurs.
- 11. The consent holder shall immediately notify Taranaki Healthcare Limited following any discharge under this permit, in order to enable any measures necessary for the protection of public health to be undertaken.
- 12. The consent holder and staff of the Taranaki Regional Council shall meet as appropriate, and at least every two years, with interested submitters to the consent to discuss any matter relating to the exercise of this consent.
- 13. The consent holder shall continue to implement a stormwater/groundwater infiltration reduction programme, and shall carry out all practicable actions to ensure that all unauthorised stormwater connections to the sewage reticulation system are removed and remain disconnected. The consent holder shall report on progress under this condition to the Chief Executive, Taranaki Regional Council, by 30 June 2005 and each subsequent year.
- 14. The consent holder shall undertake bacteriological monitoring of the receiving water for contact recreational and shellfish-gathering purposes, and feral shellfish. The monitoring programme shall be consistent with the provisions of the 'Microbiological Water Quality Guidelines for Marine and Freshwater recreational area' (Ministry for the Environment and Ministry of Health, 2003), and shall also be directed towards major discharge events and shall be reported to the Chief Executive, Taranaki Regional Council, on an annual basis.

15. In accordance with section 128 and section 129 of the Resource Management Act 1991, the Taranaki Regional Council may serve notice of its intention to review, amend, delete or add to the conditions of this resource consent by giving notice of review during the month of June 2006 and/or June 2008 and/or June 2012, for the purpose of ensuring that the conditions are adequate to deal with any adverse effects on the environment arising from the exercise of this resource consent, which were either not foreseen at the time the application was considered or which it was not appropriate to deal with at the time.

Signed at Stratford on 7 April 2006

For and on behalf of Taranaki Regional Council

Director-Resource Management