



HAVE YOUR SAY

On the future of transport in Taranaki



## Help us shape the future of active and public transport

Public consultation on the two documents that make up the Better Travel Choices for Taranaki is taking place from Monday 18 September to Sunday 29 October 2023.

Better Travel Choices for Taranaki sets out a series of ideas and options that respond to "The Road Ahead" regional transport conversation earlier this year. We want to have more people travelling by options other than the private car for more of their journeys and to succeed we must:

- Support an active (walking, cycling and other active travel) and public transport system that provides safe, healthy and environmentally sustainable options for a range of journeys.
- Deliver a bus network that you can rely on, and which gives additional choice for more people, for a wider range of journeys.
- Provide a public transport system that is well-integrated with other modes of transport.

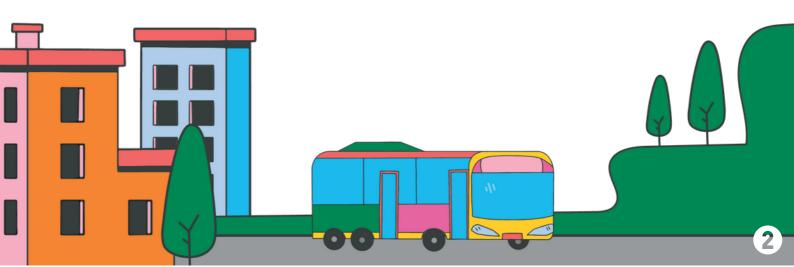
Therefore, we need your assistance and are asking for feedback on the proposed Regional Public Transport Plan, including possible improvements to the bus network.

We also want your feedback on the proposed Better Travel Choices for Taranaki strategy, around proposals to improve safe journeys for all pedestrians, cyclists and public transport users.

The full plan documents are available on our website trc.govt.nz.

Please feel free to respond to the questions and give us your feedback as your views are crucial to shaping the future of active and public transport in our region.

THE EASIEST WAY TO HAVE YOUR SAY IS ONLINE AT TRC.GOVT.NZ/TRANSPORT



#### We hear you Taranaki

Things we heard during the March 2023 "The Road Ahead" consultation:

- 76% of responses were supportive of a goal to reduce the number of car journeys by 25% by 2033.
- More bus routes and services ranked as the highest single desired transport improvement, with better road surfaces second and improved cycling options third.
- 80% of respondents would like to travel more actively (through walking, cycling etc) as part of their daily lives.
- There's a concern about road safety in the region, and many people are willing to trade off faster travel journey times for improved levels of safety.
- Many people would start using the bus, or use it more, if timetable frequencies were improved.
- Many people were in favour of further investigation into a future passenger rail service and inter-regional bus services.

Whilst we have many great bus routes and services around Taranaki, there are still several barriers to active and shared travel:

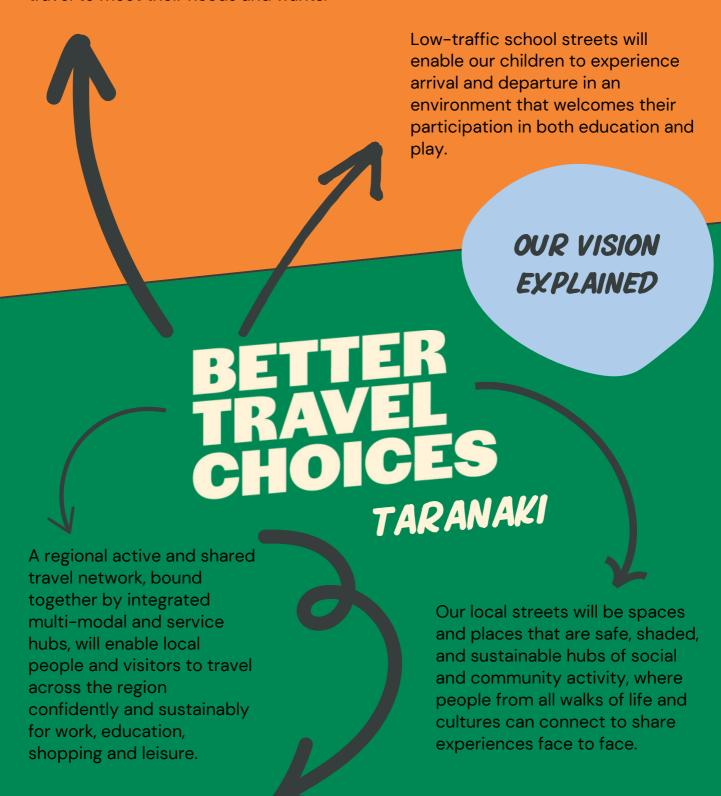
- Concerns about road safety, especially at busy intersections.
- Lack of joined-up routes, with missing links.
- Challenges for those with mobility and accessibility issues.
- Poor accessibility to bus stops.
- Infrequent bus routes which are coverage-based and don't always go where people need them to.

# environmental nunities, by enabling atly travel by vel.

#### **OUR VISION**


To increase the wellbeing and environmental sustainability of Taranaki communities, by enabling people to safely and conveniently travel by public transport and active travel.

Every member of society, irrespective of their personal circumstances and level of mobility, will be able to safely travel to meet their needs and wants.



An accessible, integrated and customer-focused public transport system that enhances our wellbeing and environment, and becomes the preferred mode of transport within and between urban areas.

#### **Our objectives**



#### Public transport - bus network

- Improve public transport accessibility and equity
- Improve customer experience of the public transport system
- Improve environmental and economic performance
- Deliver affordable and value for money services
- Manage service improvements optimally



#### Active travel - walking & wheeling

- Improve personal safety
- Deliver high quality networks
- Improve physical and mental health
- Support economic development through tourism



#### Mode shift - from cars to active and public transport

- Increase use of active, public and shared transport
- Reduce Greenhouse Gas emissions
- Improve local air quality
- Reduce car traffic and congestion

## How we can change our bus services

Make timetables more regular and easier to understand.

Ensure buses run on-time, not early or late.

Increase frequency of services, so people have less time to wait.

Make some routes more direct, for faster journeys.

gaps in rural areas.

Introduce new routes and enable more convenient transfers between routes.

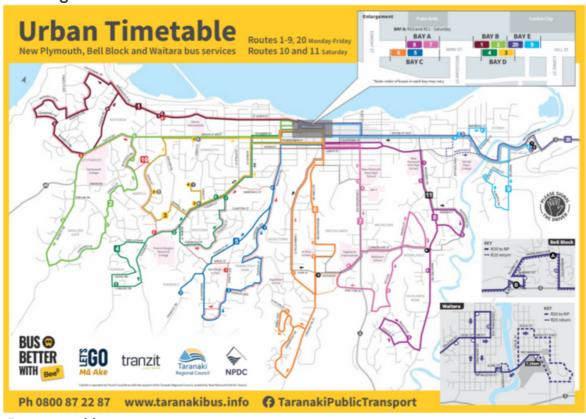
Run buses for more hours in the day, weekends and public holidays so that people's varying needs are covered.



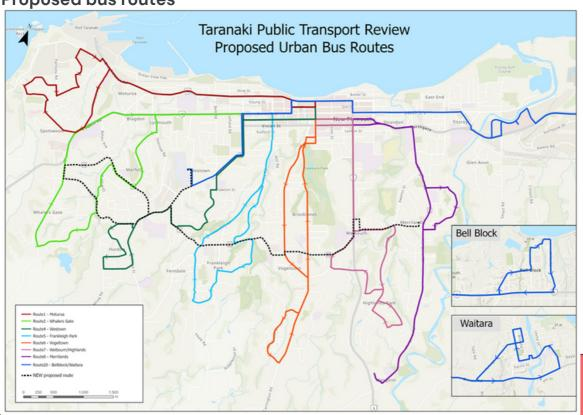
Fill transport

# Short-term options (up to 2025)

**Existing bus routes** 



#### Proposed bus routes



# **Short-term options** (up to 2025)

#### New Plymouth bus services

ROUTES	EXISTING	PROPOSED
1-9	Routes 1 to 9 weekdays, a bus every 30 to 80 minutes, depending on time of day.	Hourly weekday service 7am-6pm on all routes, except no. 5 (7 round trips per day). Some changes to low patronage routes, inlcluding Glen Avon.
20	Route 20 weekdays, bus every two hours which all serve Bell Block and Waitara from city centre.	Start and finish all journeys at Base Hospital. Hourly to Valley Mega Centre via city centre and then alternate hours to Bell Block and Waitara as an "express" service.
10 and 11	Saturday routes run two journeys per day.	Two hourly Saturday service (5 or 6 journeys per day), on all weekday routes, except number 5.

PROPOSED FREQUENCY		
Weekday	Weekend	
Hourly	2-hourly	

# **Short-term options** (up to 2025)

### Regional bus services

ROUTES	EXISTING	PROPOSED
Connector (Hāwera - NP)	4 return journeys per day	No change to service or frequency. Timetable changes to improve punctuality. All inbound services run via New Plymouth city centre and then Base Hospital. All services run via Hāwera Hospital in both directions.
Southlink (Waverley - Hāwera, Ōpunake - New Plymouth snd Ōpunake - New Plymouth (via Kaponga, Manaia and Ōhawe)	Three return journeys per week (Tuesday, Thursday and Friday)	Ōpunake to New Plymouth service to run Monday - Friday, 2 return journeys per day (SH45). Thursday service from Waverley/ Pātea re-timed to enable transfer to/ from the Connector service to New Plymouth.

# Long-term improvements (2025 onwards) A RANGE OF POTENTIAL OPTIONS

#### New Plymouth services

- More services on routes 1-9, and 20:
  - Minimum half hourly weekday services.
  - o Hourly Saturday services.
  - New Sunday and Public Holiday services.
  - New evening services.
- Cross-town links (avoiding city centre).
- Airport to city centre link.

Community

transport

• More routes to the Base Hospital.

## Multi-modal transport


- For rural areas with infrequent or no fixed route service.
- Bookable car or van to nearest township or larger urban centre.
- Wheelchair accessible.
- Operated by charitable trusts, including volunteer staff.
- Ironside Vehicle Society already runs in New Plymouth.
- Partially funded through targeted rate.

#### Connector and Southlink services

- Increase weekday Hāwera Stratford New Plymouth service to hourly.
- Last weekday services to run later (depart around 6pm).
- Increase service frequencies to Ōpunake,
   Pātea and Waverley.
- Introduce weekend / Public Holiday services.
- Introduce new weekday service to Whanganui.
- Joins all modes of transportation; cars, public transport, bicycles, and pedestrians, into a convenient hub.
- Make easier for commuters to use multiple modes of transport.

and service hubs

 Attract users through design elements such as: cafes and restaurants, adequate and attractive walkways, bike facilities, sufficient vehicle access and parking, and appropriate bus facilities.



# Consultation process and next steps



The draft Better Travel Choices Strategy can be found at trc.govt.nz.

You can use the online survey to submit your feedback to us at trc.govt.nz/transport or fill in the hard copy survey and return to us here at council or email them to transport@trc.govt.nz

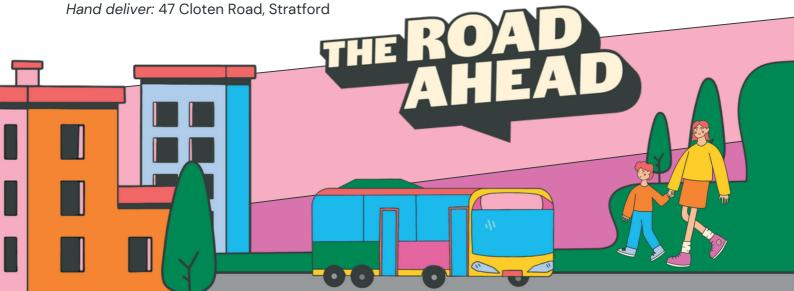
You can also request to attend the public hearings on 4 December 2023 to give a short summary of your views.

Following the hearings, the Regional Council will make suitable changes to the Better Travel Choices Strategy and service improvement proposals. It is proposed to adopt the strategy in 2024. More detailed public consultation on proposed service changes will take place next year.

If you have any questions, or require further assistance please contact info@trc.govt.nz or call 0800 736 222.

#### **Submissions close Sunday 29 October 2023**

Online: trc.govt.nz/transport
Email: transport@trc.govt.nz
Post: Taranaki Regional Council,
Private Bag 713, Stratford 4352



## Consultation questions

Yes - regularly

You are welcome to comment on any aspect of this proposal. There are some key questions we would like feedback on:

We want buses faster, more frequent and more direct. They will go where people want them to go, when they need them. We would like to ask:

These bus service improvements are subject to funding and therefore we'd like your

assistance with prioritisation. Please rank (1-4) what you think is the most important with number 1 what you think is the most important: Higher weekday frequency on existing services; please specify which one(s): ..... New services; please specify which one(s): More evening weekday services; please specify which ones(s): Higher frequency or new weekend / public holiday services; please specify which one(s): We propose to trial changes to the current Citylink service - Route 20 with a 'Waitara Express' service. Would you use this service? Yes - occasionally Yes - regularly We propose to trial changes to the current Southlink service - Opunake to New Plymouth (SH45), offering a peak hour morning and evening timetable. Would you use this service? Yes - occasionally Yes - regularly We have set out our proposed 2025 - 2030 Citylink (New Plymouth) bus route improvements. Please tell us what you think of the proposed routes, and more specifically if the changes have benefits or drawbacks to your travel plans. If buses were more frequent, would this prompt you to start using public transport or use it more?

Yes - occasionally

# **Consultation questions**

Would	d you use a Citylir	ık (New Plymouth) weeke	end service?
\ \ \	Yes - regularly	Yes - occasionally	No
If yes,	please let us know	which routes or list the d	estination/suburb(s) you would use.
Would	d you use public t	ransport on public holida	ys?
\ \ \ \ \	es - regularly	Yes - occasionally	No
If yes,	please let us know	which routes or list the d	estination/suburb(s) you would use.
	d you use the prop	posed addition of a week	end service on the Connector (Hāwera to
\ \ \ \ \	es - regularly	Yes - occasionally	No
Would	d you use any of t	he proposed four new se	rvices? - please tick all that apply
	Cross-town links (a	voiding city centre)	
A	irport to city cent	re link	
M	Nore routes to Tara	naki Base Hospital	
_ v	Vaitara Express		
Are th	nere any other rou	te changes you would lik	e us to consider?
	re was a frequent port or use it more		rould this prompt you to start using public
\ \ \ \ \	res - regularly	Yes - occasionally	No
-		-	ng to establish and coordinate community- e bus services aren't feasible?
<u> </u>	/es	No	

# Consultation questions

Do you like the idea of multi-modal transport and service hubs? If so, what services and facilities would motivate you to use the hub? Are there particular townships that you think would be a priority for these? Are there any other initiatives you would like us to consider? We want to enable people to safely and conveniently travel by active and shared travel. We would like to ask: Where in Taranaki would you like to see new or improved active travel routes created? If new improved active travel routes were built, would you use them? How do you think new active travel routes would benefit either you personally or the wider Taranaki community? In order to improve active travel modes (walking, cycling etc) on some roads, more space would be needed for things like dedicated cycling lanes, or widened footpaths to become shared pathways. Please identify any areas you would like to see more road space given over to active travel modes. If you have mobility issues, please identify areas you would like to see more road space given over to improve how you travel?

# **Consultation questions**

levels?
If a car is used for the school-run (either being dropped off or driving your child to school), what are the challenges to switching from using a vehicle to active travel?
What can be done to address those challenges and make active travel a viable option?
If you use a car to commute all or part-way to work, what are the challenges in switching to active travel?
What would enable you to make more journeys to work using active travel?
Would you like to see schools and work places developing transport plans that help enable staff to switch from using cars to active travel modes?
There are a number of ways to share your views with us on this proposal. Please read the Better Travel Choices for Taranaki document before having your say. Thanks for taking the time to get involved.
First name: Last name:
Email:Address:
Do you wish to present your submission to the Regional Council at a hearing on 4 December 2023?
Yes No
If yes, please provide contact number and/ or email address:

Are there any neighbourhoods which you think would benefit from reductions in traffic

**Privacy Statement -** Submissions are public information. Your name and feedback will be included in public documents as part of the decision-making process. All other personal details will remain private. This information will be held by Taranaki Regional Council but only for the purpose of this feedback process.





The easiest way to have your say is online at trc.govt.nz/transport

